Federal Energy Regulatory Commission



Office of Energy Projects Washington, DC 20426

# Texas LNG Project Final Environmental Impact Statement Volume II - Appendices



Texas LNG Brownsville, LLC

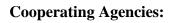
March 2019 Docket No. CP16-116-000 FERC/EIS-0288F



U.S. Environmental Protection Agency



U.S. Fish and Wildlife Service





U.S. Coast Guard



U.S. Department

of Transportation

Federal Aviation Administration



U.S. Department of Energy



National Park Service



U.S. Army Corps of Engineers



e National Oceanic Atmospheric Administration -National Marine Fisheries Service

APPENDIX A

**DISTRIBUTION LIST** 

# **APPENDIX A**

# DISTRIBUTION FOR THE NOTICE OF AVAILABILITY

#### **Federal Government Agencies**

- Federal Emergency Management Administration, Mr. Tony Robinson, TX
- National Oceanic and Atmospheric Administration, National Marine Fisheries Service, Mr. Miles Croom, FL
- National Oceanic and Atmospheric Administration, National Marine Fisheries Service, Mr. Russell Swafford, TX
- National Oceanic and Atmospheric Administration. National Marine Fisheries Service, Dr. Roy Crabtree, FL
- Natural Resource Conservation Service, Mr. Salvador Salinas, TX
- Natural Resource Conservation Service, Cameron County, Mr. Osvaldo Longoria, Jr., TX
- Pipeline and Hazardous Materials Safety Administration; Engineering and Research Division PHP-80, Mr. Buddy Secor, Jr., P.E., DC
- U.S. Army Corps of Engineers, Galveston District, Col. Richard P. Pannell, TX
- U.S. Army Corps of Engineers, Galveston District, Dr. Edmond J. Russo Jr., TX
- U.S. Army Corps of Engineers, Galveston District, Lt. Col. Jared Erickson, TX
- U.S. Army Corps of Engineers, Regulatory Division, Mr. Dwayne Johnson, TX
- U.S. Army Corps of Engineers, Regulatory Division, Mr. Jayson Hudson, TX

- U.S. Army Corps of Engineers, Regulatory Division, Ms. Janet Thomas Botello, TX
- U.S. Coast Guard, Lt. John Robertson, TX
- U.S. Coast Guard, Corpus Christi, Lt. Cmdr. Russell Pickering, TX
- U.S. Coast Guard, Sector / Air Station Corpus Christi, Captain Michael S. Antonellis, TX
- U.S. Coast Guard, Sector / Air Station Corpus Christi, Captain Samuel R. Creech Jr., TX
- U.S. Coast Guard, Sector / Air Station Corpus Christi, Commander Lance C. Belben, TX
- U.S. Coast Guard, Sector / Air Station Corpus Christi, Master Chief Ian S. Lee, TX
- U.S. Department of Energy, Mr. John Anderson, DC
- U.S. Department of Transportation, Mr. Timothy P. Butters, DC
- U.S. Environmental Protection Agency, Region 7, Mr. Rob Lawrence, TX
- U.S. Fish and Wildlife Service, Dr. Benjamin Tuggle, NM
- U.S. Fish and Wildlife Service, Mr. Boyd Blihovde, TX
- U.S. Fish and Wildlife Service, Mr. Ernesto Reyes, TX
- U.S. Fish and Wildlife Service, Ms. Dawn Gardiner, TX
- U.S. Fish and Wildlife Service, Ms. Pat Clements, TX
- U.S. Environmental Protection Agency, Region 6, Mr. Bill Honker, TX

U.S. Environmental Protection Agency, Region 6, Mr. John Blevins, TX

U.S Environmental Protection Agency, Region 6, Mr. Ron Curry, TX

U.S. Army Corps of Engineers, Galveston District, Ms. Denise Sloan, TX

National Park Service, Intermountain Region Environmental Quality, Mr. David Hurd, CO

National Park Service, Intermountain Region Environmental Quality, Ms. Melissa Trenchik, CO

National Park Service, Heritage Partnerships Programs, Ms. Christine Whitacre, CO

National Park Service, Heritage Partnerships Programs, Mr. Tom Keohan, CO

National Park Service, American Battlefield Protection Program, Mr. Patrick Jennings, D.C.

National Park Service, Palo Alto Battlefield National Historical Park, Mr. Mark Spier, TX

National Park Service, Palo Alto Battlefield National Historical Park, Mr. Rolando Garza, TX

Office for Oil and Gas Global Security and Supply, Office of Fossil Energy, Kyle Moorman, DC

Office for Oil and Gas Global Security and Supply, Office of Fossil Energy, Brian Lavoie, DC

Senate Energy and Natural Resources Committee, Lisa Murkowski, DC

Army Corps of Engineers, Planning and Policy Division, Attn: CECW-P, DC

Bureau of Indian Affairs, DOI, Terry L McClung, DC

Bureau of Indian Affairs, DOI, BJ Howerton, VA U.S. Bureau of Land Management, DOI, US Department of Interior, DC

Bureau of Ocean Energy Management, DOI, Dr. Jill Lewandowski, VA

Bureau of Safety and Environmental Enforcement, DOI, David Fish, VA

National Park Service, DOI, Patrick Walsh, CO

Bureau of Oceans & International Environmental & Scientific Affairs, DOS, Alexander Yuan, DC

Council on Environmental Quality, Edward Boling, DC

U.S. Department of Health and Human Services, Mr. Everett Bole, CHMM, DC

Environment and Natural Resources Division, DOJ, US Department of Justice, DC

Environmental Protection Agency, Lawrence Starfield, DC

Environmental Protection Agency, Jerome Blackman, DC

Environmental Protection Agency, Susan E Bromm, DC

National Center for Environmental Health, CDC, HHS, Sharunda Buchanan, GA

USDA Forest Service-Ecosystem Management Coordination, Joe Carbone, DC

Natural Resources Conservation Service, USDA, Andree DuVarney, DC

Conservation and Environmental Program Division, FSA, USDA, Nell Fuller, DC

NOAA National Marine Fisheries Service, Dept. of Commerce, NOAA National Marine Fisheries Service, MD Office of Environment and Energy, HUD, Danielle Schopp, DC

- Office of Environmental Management, DOE, Mark Whitney, DC
- US Department of Energy, John Anderson, DC
- Office of NEPA Policy and Compliance, DOE, Brian Costner, DC
- Office of Federal Programs, Advisory Council on Historic Preservation, Charlene D Vaughn, DC
- Surface Transportation Board, USDOT, Victoria Rutson, DC
- Office of Assistant Secretary for Transportation Policy, USDOT, Camille Mittelholtz, DC
- Office of Assistant Secretary for Transportation Policy, USDOT, Helen Serassio, DC
- Pipeline & Hazardous Materials Safety Administration USDOT, William Schoonover, DC
- Pipeline & Hazardous Materials Safety Administration, Office of Pipeline Safety, USDOT, Karen Lynch, DC
- Office of Pipeline Safety USDOT PHMSA, Kenneth Y Lee, DC
- Office of Pipeline Safety USDOT PHMSA, Melanie Stevens, DC
- Office of Pipeline Safety USDOT PHMSA, Ahuva Battams, DC
- US Geological Survey, Esther Eng, VA
- US Customs and Border Protection Dept. of Homeland Security, Christopher Oh, DC
- DoD Siting Clearinghouse, Steve Sample, DC
- Office of the Deputy Under Secretary of Defense (Installations &

Environment), ATTN: Chief, Mission Evaluation Branch, DC

- Office of the Deputy Assistant Secretary of the Army (Energy & Sustainability), ATTN: Liaison, DoD Siting Clearinghouse, DC
- Office of the Assistant Secretary of the Army for Civil Works, Assistant for Environment, Tribal & Regulatory Affairs, DC
- Office of the Assistant Secretary of the Navy (Energy, Installations and Environment), DC
- Office of the Deputy Assistant Secretary of the Air Force (Installations), ATTN: Liaison, DoD Siting Clearinghouse, DC
- Commandant (CG-OES-4) Chief (Acting), Deepwater Ports Standards Division, U.S. Coast Guard, Curtis E. Borland, DC

#### **Federal Senators and Representatives**

- Office of U.S. House of Representative Filemon Vela, Ms. Perry Brody, TX
- Office of U.S. House of Representative Filemon Vela, Ms. Marisela Cortez, TX
- Office of U.S. Senator John Cornyn, Ms. Ana Garcia, TX
- Office of U.S. Senator Ted Cruz, Ms. Casandra Garcia, TX
- U.S. House of Representatives, The Honorable Filemon Vela Jr., DC
- U.S. Senate, The Honorable John Cornyn, DC
- U.S. Senate, The Honorable Ted Cruz, DC

#### **State Government Agencies**

Texas Parks and Wildlife Department, Mr. Willy Cupit, TX Railroad Commission of Texas, Mr. David Porter, TX

Railroad Commission of Texas, Mr. Ryan Sitton, TX

Railroad Commission of Texas, Ms. Christi Craddick, TX

Railroad Commission of Texas, Ms. Leslie Savage, TX

Texas Commission on Environmental Quality, Mr. David Galindo, TX

Texas Commission on Environmental Quality, Mr. Erik Hendrickson, P.E., TX

Texas Commission on Environmental Quality, Mr. Steve Hagle, TX

Texas Commission on Environmental Quality, Ms. Kate Stinchcomb, TX

Texas Commission on Environmental Quality, Ms. Ruth Alvirez, TX

Texas General Land Office, Mr. George P. Bush, TX

Texas General Land Office, Mr. Tony Williams, TX

Texas Historical Commission, Mr. David Camarena, TX

Texas Historical Commission, Mr. Mark Wolfe, TX

Texas Parks and Wildlife Department, Cameron County, Mr. David Veale, TX

Texas Parks and Wildlife Department, Ms. Julie Wicker, TX

Texas Parks and Wildlife Department, Robin Riechers, TX

# **State Officials**

State of Texas, The Honorable Eddie Lucio Jr., TX State of Texas, The Honorable Ken Paxton, TX

State of Texas, The Honorable Dan Patrick, TX

State of Texas, The Honorable Greg Abbott, TX

State of Texas, Secretary Carlos Cascos, TX

# **State Senators and Representatives**

Office of Representative Eddie Lucio, III, Mr. Ruben O'Bell, TX

Office of Representative Rene Oliveira, Mr. JJ Garza, TX

Office of Senator Eddie Lucio, Jr., Mr. Louie Sanchez, TX

State of Texas, Representative Eddie Lucio III, TX

State of Texas, Representative René O. Oliveira, TX

#### **Local Government Agencies**

Brownsville Chamber of Commerce, Ms. Andrea Figueroa Benton, TX

Brownsville Independent School District, Dr. Esperanza Zendejas, TX

Brownsville Independent School District, Mr. Cesar Lopez, TX

Brownsville Independent School District, Mr. Jose Hector Chirinos, TX

Brownsville Independent School District, Ms. Minerva M. Pena, TX

Cameron County, Mr. Alex Dominguez, TX

Cameron County, Mr. Armando Lucio, TX

Cameron County, Mr. Bennie Ochoa, TX

Cameron County, Mr. Charles "Chuck" D. Hoskins, TX

Cameron County, Mr. Dan Sanchez, TX

- Cameron County, Mr. David A. Betancourt, TX
- Cameron County, Mr. David A. Garza, TX
- Cameron County, Mr. David Garcia, TX
- Cameron County, Mr. David Hanawa, TX
- Cameron County, Mr. Frutoso Gomez, TX
- Cameron County, Mr. Gus Reyna Jr., TX
- Cameron County, Mr. Humberto Barrera, TX
- Cameron County, Mr. Joe E. Vega, TX
- Cameron County, Mr. Luis V. Saenz, TX
- Cameron County, Mr. Omar Lucio, TX
- Cameron County, Mr. Pete Sepulveda Jr., TX
- Cameron County, Mr. David Garcia, TX
- Cameron County, Mr. Tony Yzaguirre, Jr., TX
- Cameron County, Ms. Martha Galarza, TX
- Cameron County, Ms. Sofia C. Benavides, TX
- Chamber of Commerce Port Isabel, Ms. Betty Wells, TX
- Chamber of Commerce South Padre Island, Ms. Roxanne Guenzel, TX
- City of Brownsville, Dr. Rose M.Z. Gowen, TX
- City of Brownsville, Mr. Charlie Cabler, TX
- City of Brownsville, Mr. Damaris McGlone, TX
- City of Brownsville, Mr. Joe Chavez, TX
- City of Brownsville, Mr. John Villarreal, TX
- City of Brownsville, Mr. Leonardo Perez, TX
- City of Brownsville, Mr. Michael Warrix, TX
- City of Brownsville, Mr. Odee A. Leal, TX

- City of Brownsville, Mr. Orlando Rodriguez, TX
- City of Brownsville, Mr. Pete Gonzalez, TX
- City of Brownsville, Mr. Ricardo Longoria Jr., TX
- City of Brownsville, Mr. Robert Esparza, TX
- City of Brownsville, Mr. Santana Torres, TX
- City of Brownsville, Ms. Deborah Portillo, TX
- City of Brownsville, Ms. Jessica Tetreau-Kalifa, TX
- City of Brownsville, The Honorable Tony Martinez, TX
- City of Brownsville, Mr. Cesar de Leon, TX
- City of Port Isabel, Mr. Charlie Wood, TX
- City of Port Isabel, Mr. Daniel Marchan, TX
- City of Port Isabel, Mr. Jared Hockema, TX
- City of Port Isabel, Mr. Gually Gonzalez, TX
- City of Port Isabel, Mr. Jeffery David Martinez, TX
- City of Port Isabel, Mr. Juan Jose Zamora, TX
- City of Port Isabel, Mr. Martin C. Cantu, TX
- City of Port Isabel, Mr. Rodrigo Garcia, TX
- City of Port Isabel, Ms. Maria de Jesus Garza, TX
- City of Port Isabel, Mr. Joe E. Vega, TX
- City of San Benito, Mr. Manuel Lara, TX
- City of South Padre Island, Mr. Alex Avalos, TX
- City of South Padre Island, Mr. Bill DiLibero, TX
- City of South Padre Island, Mr. Dennis Stahl, TX

City of South Padre Island, Mr. Marcus Smith, TX

- City of South Padre Island, Mr. Randy Smith, TX
- City of South Padre Island, Mr. Sam Listi, TX
- City of South Padre Island, Ms. Alita Bagley, TX
- City of South Padre Island, Ms. Julee LaMure, TX
- Laguna Madre Water District, Mr. Jeff Keplinger, TX
- Laguna Madre Water District, Mr. Rick Wells, TX
- Laguna Madre Water District, Mr. Scott D. Friedman, TX
- Los Fresnos, Mr. Mark Milum, TX
- Point Isabel Independent School District, Dr. Lisa Garcia, TX
- Point Isabel Independent School District, Mr. Henry LeVrier, TX
- Point Isabel Independent School District, Mr. Joseph Furcron, TX
- Point Isabel Independent School District, Mr. Jimmy Vela, TX
- Point Isabel Independent School District, Ms. Bertha Zamora, TX
- Point Isabel Independent School District, Ms. Cecilia Castillo, TX
- Point Isabel Independent School District, Ms. Diane O'Leary, TX
- Point Isabel Independent School District, Ms. Jennifer Pinkerton, TX
- Point Isabel Independent School District, Ms. Olga Vega-Carter, TX
- Port Isabel Chamber of Commerce, Ms. Betty P. Wells, TX

Port Isabel Chamber of Commerce, Ms. Ramona Kantack, TX

- Rio South Texas Economic Council, Ms. Alma Puente Colleli, TX
- South Padre Island, The Honorable Barry Patel, TX
- Town of Laguna Vista, Ms. Susie Houston, TX
- Town of Laguna Vista, Mr. Mike Carter, TX
- Town of Laguna Vista, Ms. Wanda Reyes-Rice, TX
- Town of Laguna Vista, Mr. Frank T. Davalos Jr., TX
- Town of Laguna Vista, Ms. Leti Martinez Keplinger, TX
- Town of Laguna Vista, Mr. Gary Meschi, TX
- Town of Laguna Vista, Mr. Richard Hinojosa, TX
- Town of Laguna Vista, Mr. Ronaldo Vela, TX
- Town of Laguna Vista, Mr. Anthony Alan David, TX
- Town of Laguna Vista, Mr. Robert McGinnis, TX

# **Native American Groups**

- Alabama-Coushatta Tribe of Texas, Mr. Bryant Celestine, TX
- Alabama-Coushatta Tribe of Texas, Mr. Ronnie Thomas, TX
- Apache Tribe of Oklahoma, Mr. Lyman Guy, OK
- Comanche Nation, Oklahoma, Mr. Jimmy Arterberry, NM
- Comanche Nation, Oklahoma, Mr. Wallace Coffey, OK
- Jicarilla Apache Nation, Mr. Jeffery Blythe, TX

Jicarilla Apache Nation, Mr. Ty Vincenti, NM

Kickapoo Traditional Tribe of Texas, Mr. Juan Garza, Jr., OK

Kiowa Tribe of Oklahoma, Ms. Amber Toppah, NM

Mescalero Apache Tribe, Mr. Danny H. Breuninger, Jr., NM

Mescalero Apache Tribe, Ms. Holly Houghten, TX

Tonkawa Tribe of Oklahoma, Mr. Donald L. Platterson, OK

Ysleta Del Sur Pueblo of Texas, Mr. Frank K. Paiz, TX

# Libraries

Brownsville Public Library System, Ms. Brenda Trevino, TX

Brownsville Public Library System, Ms. Corinna Galvan, TX

Port Isabel Public Library, Ms. Janie Villarreal, TX

# **Companies and Organizations**

710 KURV, Mr. Davis Rankin, TX

Ambiotech Engineering, Dr. Carlos Marin, TX

Audubon Texas , Mr. Pete Moore, TX

Brazos Santiago Pilots Association, Captain Grant S. Wilson, TX

Brownsville Downtown Lions Club, Ms. Tina Ruiz, TX

Brownsville Economic Development Council, Mr. Gilbert Salinas, TX

Brownsville Economic Development Council, Mr. Jason Hilts, TX

Brownsville Economic Development Council, Ms. Lizzy de la Garza Putegnat, TX Brownsville Historical Association, Ms. Tera Putenga, TX

Brownsville Nite Lions, Mr. Jesse Gonzales, TX

Brownsville Public Utilities Board, Mr. Murith Galonsky, TX

Brownsville Public Utilities Board, Mr. Fernando Saenz, TX

Brownsville Public Utilities Board, Mr. John Bruciak, TX

Brownsville Public Utilities Board, Mr. Rafael Vela, TX

Brownsville Public Utilities Board, Ms. Edna Oceguera, TX

Brownsville Rotary Club, Mr. Nick Tipton, TX

Cameron County Historical Commission, Ms. Betty Agado, TX

Economic Development Corporation, South Padre Island, Ms. Darla Lapeyre, TX

Gladys Porter Zoo, Dr. Patrick M. Burchfield, TX

Gladys Porter Zoo, Ms. Cynthia Garza Galvan, TX

Gobar Systems Inc., Mr. Rolando Gonzalez Barron, TX

International Bank of Commerce, Brownsville, Mr. Fred Rusteberg, TX

Island Services Realty, Mr. Robert Pinkerton Jr., TX

KGBT, Mr. Tom Keeler, TX

KGBT, Ms. Roni Silva, TX

KGBT, Ms. Tiffany Huertas, TX

KRGV, Ms. Shelley Childers, TX

KVEO, Ms. Marty Watson, TX

Leadership Brownsville, Mr. Eddie Sikes, TX Lower Laguna Madre Coastal Conservation Association, Mr. Oscar Garcia, TX

Lower Laguna Madre Coastal Conservation Association, Mr. Travis Flanagan, TX

Lower Laguna Madre Coastal Conservation Association, Mr. Wes Hudson, TX

Lower Rio Grande Valley Development Council, Mayor Chris Boswell, TX

Lower Rio Grande Valley Development Council, Mr. Terrie G. Salina, TX

Port Isabel - San Benito Navigation District, Mr. Steven B. Bearden, TX

Port Isabel Economic Development Corporation, Mr. Scott Friedman, TX

"Port Isabel Economic Development Corporation, Mr. Inocente

Zurita, TX"

Port Isabel Economic Development Corporation, Mr. Jimmy Vela, TX

Port Isabel Economic Development Corporation, Mr. Larry Ellis, TX

Port Isabel Rotary Club, Ms. Jacqui Dempsey, TX

Port Isabel South Padre Press, Ms. Dina Arevalo, TX

Port Isabel/San Benito Navigation District, Mr. Steve Bearden, TX

Port of Brownsville, Mr. Ariel Chavez, TX

Port of Brownsville, Mr. Carlos Garcia, TX

Port of Brownsville, Mr. Carlos R. Masso, TX

Port of Brownsville, Mr. Eduardo A. Campirano, TX

Port of Brownsville, Mr. Eduardo Campirano, TX

Port of Brownsville, Mr. John Reed, TX

Port of Brownsville, Mr. John Wood, TX

Port of Brownsville, Mr. Mario Esquivel, TX

Port of Brownsville, Mr. Ralph Cowen, TX

Port of Brownsville, Mr. Sergio "Tito" Lopez, TX

Port of Brownsville, Ms. Beatrice G. Rosenbaum, TX

Port of Brownsville, Ms. Donna Eymard, TX

Rio Grande Valley Partnership, Mr. Julian Alvarez, TX

Rio Grande Valley Partnership, Ms. Deborah Cordova, TX

Rio Grande Guardian, Mr. Joey Gomez, TX

Rio Grande Guardian, Mr. Steve Tyler, TX

San Benito News, Mr. Jacob Lopez, TX

Texas Economic Development Corporation, Ms. Romina Black, TX

- Texas Economic Development Council, Mr. Carlton Schwab, TX
- Texas Rio Grande Legal Aid, Mr. Robert Duggett, TX

Texas Southmost College, Dr. Lily F. Tercero, TX

Texas Southmost College, Dr. Reynaldo Garcia, TX

Texas Southmost College, Mr. Art Rendon, TX

Texas Southmost College, Mr. Ed Rivera, TX

Texas Southmost College, Mr. Francisco (Kiko) Rendon, TX

Texas Southmost College, Mr. Ramon Hinojosa, TX

Texas Southmost College, Mr. Trey Mendez, TX Texas Southmost College, Ms. Adela Garza, TX Texas State Technical College, Dr. Stella Garcia, TX The Brownsville Herald, Mr. Ryan Henry, TX The Brownsville Herald, Mr. Steve Clark, TΧ The Brownsville Herald, Mr. Ty Johnson, ΤX The Monitor, Mr. Carlos Sanchez, TX University of Texas Rio Grande Valley, Dr. Guy Bailey, TX United Brownsville, Mr. Mike Gonzalez, TΧ University of Texas at Brownsville, Dr. Jude Benavides. TX University of Texas Brownsville, Dr. William R. Fannin, TX University of Texas Brownsville, Mr. Irv Downing, TX Valley Morning Star, Ms. Marci Caltabiano-Ponce, TX Valley Regional Medical Center, Mr. Jim Tipton, TX Valley Regional Medical Center, Mr. Steven Hoelscher, TX Valley Regional Medical Center, Ms. Susan Andrews, TX Workforce Solutions, Mr. Pat Hobbs, TX Defenders of Wildlife, Mr. Jason C. Rylander, DC **Individuals** Mr. Gene N. Washburn, TX Mr. Rob Nixon, TX Ms. Edna Goette, TX Ms. Helen O. Delgadilli, TX

Ms. Rhiannan Bates, TX Mr. Rafael Salazar, TX Ms. Lucila Martinez, TX Mr. Gal Salazar, TX Mr. Chris Watenpool, TX Ms. Mary Lewis, TX Mr. Stan O. Sterba, TX Mr. Tommie Bucher, TX Ms. Nancy Patterson, TX Dr. John E. Kriller, TX Mr. Philip Lawhon, TX Mr. Sergio A. Saline, TX Ms. Juliet Vallejo, TX Ms. Viola Galvan, TX Ms. Rebecca Hasse, TX Ms. Maria Galasso, TX Ms. Angie Gamez, TX Mr. G Uhles, TX Mr. Alex Dominguez, TX Ms. Kristen Kline, TX Ms. Ida Trevino, TX Mr. Reyes Martinez, Jr., TX Ms. Dora E. Lopez, TX Mr. Julian Martinez, TX Mr. Rico Roser, TX Mr. Willy Cupit, TX Ms. Laurel Steinberg, TX Mr. Dutch Fisher, TX Ms. Deborah Ruralcaba, TX Ms. Stefanie Herweck, TX Mr. Jim Chapman, TX Mr. Pete Sepulueda, TX Ms. Beatrice Martinez, TX

Ms. Diana Muzquiz, TX Ms. Marisela Cortez, TX Ms. Alma G. Leal, TX Ms. Karen Boward, TX Mr. Glenn Boward, TX Mr. Ronaldo Garcia, TX Ms. Diane Teter, TX Mr. Rick Teter, TX Mr. Faiz Rahman, TX Mr. Raul Garza, TX Mr. Jorge Rodarte, TX Dr. John E. Keller, TX Mr. Sergio Trevino, TX Mr. Tereace Garrett, TX Mr. Steve Mclaughlin, TX Ms. Karin Hall, TX Mr. Carlos Galvan, TX Ms. Kate Cervone, TX Ms. Cecilia Garrett, TX Mr. Don Hockaday, TX Mr. Marcos Munoz, TX Mr. Greg Heig, TX Ms. Lauren Heig, TX Mr. Black Schroeder, TX J.A. Escamille, TX Ms. Charlotte A. Barker, TX Ms. Nicole Ckstrom, TX Ms. Cynthia Garza, TX Ms. Norma Saenz, TX S. Merril, TX Ms. Margie Recio, TX Mr. Oscar Garcia, TX Ms. Gayle Hood, TX

Mr. Gary Snyder, TX Ms. Cecelia DeMello, TX Ms. Ann Banks, TX Dr. John Keller, TX Mr. Gary Tate, TX Mr. Ken Rosevelt, TX Ms. Linda Rosevelt, TX Mr. David Suissa, TX Ms. Laurie Howell, TX Mr. Bill Hoenes, TX Ms. Juliet Vallejo, TX Mr. Josh Ballenso, TX Mr. Kevin Horton, TX Mr. Charles Irvine, TX Ms. Debbie Bechulh, TX Mr. Dennis Stahl, TX Mr. Tom Davis, NM Mr. Sean Oneil, TX Ms. Debora Oneil, TX Ms. Alice Bay, TX Mr. Remmic Lewis, TX Ms. LaVina Jo Meyer, TX Ms. Sandra Vallejo, TX Ms. Pat Younger, TX Ms. Mel Torres, TX Ms. Hilary Swarts, TX Ms. Greta Daniels, TX Ms. Julie Reardon, TX Ms. Evelyn Merz, TX Ms. Christine Rakestraw, TX Mr. Michael Cateona, TX Mr. Chalres Schmidt, TX Mr. Guillermo Rico, TX

Ms. Susan Geery, TX Mr. Ed McBride, TX Ms. Jennifer Favela, TX **APPENDIX B** 

**PROJECT-SPECIFIC ENVIRONMENTAL CONSTRUCTION PLAN** 



# **Environmental Construction Plan**

# Prepared by



an ERM Group company

September 2016

# TEXAS LNG BROWNSVILLE LLC TEXAS LNG PROJECT ENVIRONMENTAL CONSTRUCTION PLAN

# TABLE OF CONTENTS

1.0	INTR	INTRODUCTION2		
2.0	SUPERVISION AND INSPECTION			
	2.1	RESPONSIBILITIES OF ENVIRONMENTAL INSPECTORS	3	
3.0	CONSTRUCTION		4	
	3.1	APPROVED AREAS OF DISTURBANCE	4	
	3.2	CONSTRUCTION WORK AREA ACCESS	4	
	3.3	CLEARING		
	3.4	TEMPORARY EROSION AND SEDIMENT CONTROLS	5	
	3.5	GRADING	6	
		3.5.1 Topsoil Segregation	6	
	3.6	EXCAVATION		
		3.6.1 Temporary Trench Plugs	6	
		3.6.2 Permanent Trench Breakers	6	
	3.7	BACKFILLING		
	3.8	CLEANUP AND GRADING		
	3.9	ROUGH GRADING, CLEANUP, AND TEMPORARY RESTORATION		
	3.10	WET WEATHER SHUTDOWN		
4.0	WETLAND AND WATERBODY CONSTRUCTION PROCEDURES			
	4.1	WATERBODY CONSTRUCTION PROCEDURES		
	4.2	WETLAND CONSTRUCTION PROCEDURES		
5.0	CONSTRUCTION DEWATERING			
	5.1	DUST CONTROL		
6.0		ER APPROPRIATION		
7.0		ROSTATIC TEST DISCHARGES		
8.0		<b>FROLLING SPREAD OF UNDESIRABLE SPECIES</b>		
9.0		_ PREVENTION		
10.0		TE MANAGEMENT		
	10.1	HAZARDOUS WASTES		
	10.2	CONCRETE WASHOUT		
11.0	REVEGETATION		14	
	11.1	PROJECT SEED SPECIFICATIONS		
	11.2	TEMPORARY REVEGETATION		
	11.3	PERMANENT REVEGETATION.		
	11.4	SEED BED PREPARATION AND SEEDING PROCEDURES		
	11.5	MULCH.		
	11.6	POST CONSTRUCTION MONITORING AND MAINTENANCE		
	11.7	RECORD KEEPING	18	

i

#### 1.0 INTRODUCTION

Texas LNG Brownsville LLC ("Texas LNG" or "Company") proposes to build, own, and operate the Texas LNG Project ("Project"). The Project involves the proposed development of a liquefied natural gas ("LNG") production, storage, and export facility on an approximately 625-acre leased parcel located on the Brownsville Ship Channel in Cameron County, Texas. The leased parcel and the dredging necessary to connect the parcel to the Brownsville Ship Channel are referred to as the "Project Site." The proposed Project will include two LNG trains with a total export capacity of 4 million tonnes per annum ("MTA"). The trains will be installed in two phases. Phase 1 will consist of the construction of a single 2 MTA LNG train, one approximately 210,000 cubic meter single containment LNG storage tank, and an LNG carrier loading berth with a dredged slip connected to the Brownsville Ship Channel.

The *Environmental Construction Plan* ("ECP") was developed for implementation during the construction of the Project located in Brownsville, Texas. This plan is applicable to all areas which may be disturbed by construction activities as a result of the Project including those areas which may be dredged, or be used for placement of dredged material including existing offsite confined dredged material placement areas.

This ECP was developed using best management practices ("BMP") of the oil and gas industry as well as the Federal Energy Regulatory Commission's ("FERC") Upland Erosion Control, Revegetation, and Maintenance Plan and Wetland and Waterbody Construction and Mitigation Procedures. The ECP is intended to meet or exceed applicable federal, Texas, and local environmental protection and erosion control specifications and practices.

Alternative construction procedures implemented in lieu of this ECP must provide an equal or greater level of protection to the environment, and must be approved in writing by a designated representative of Texas LNG. In addition, deviations from this plan may also require approval from FERC in advance of implementation.

Unless otherwise specified, the Construction Contractor ("Contractor") is responsible for implementing the requirements of this ECP. Texas LNG will make the requirements of the ECP and applicable environmental permits known to the Contractor. If the Contractor has questions concerning these environmental requirements, the Contractor will contact a Texas LNG representative. Unless otherwise noted within this ECP or in other contractual documents, Texas LNG will obtain the necessary permits for the construction of the Project.

# 2.0 SUPERVISION AND INSPECTION

Texas LNG will provide appropriate construction oversight to confirm Company and Contractor compliance with the measures of this ECP and requirements of applicable federal, state, and local permits. Texas LNG's Environmental Inspectors ("Environmental Inspector") will assist the Contractor in interpreting and implementing the requirements of the ECP, and verify compliance with these procedures for the Company. The Environmental Inspector will be expected to use judgment in the field to interpret environmental conditions and requirements, but will not be authorized to make major modifications or changes without the prior written approval of the Texas LNG representative and or FERC. The Environmental Inspector, in consultation with Texas LNG Environmental staff, will have the authority to stop activities and order corrective mitigation for actions that are not in compliance with the measures in this ECP or environmental permit requirements. The Environmental Inspector will maintain appropriate records to document compliance with these and other applicable environmental permit conditions.

At least one Environmental Inspector is required for the Project during construction and restoration. The number and experience of Environmental Inspectors assigned to the Project shall be appropriate for the types of activities being conducted. Environmental Inspectors shall have peer status with all other activity inspectors and shall have the authority to stop activities that violate the environmental conditions of FERC's Authorization, stipulations of other environmental permits or approvals, and to order appropriate corrective action.

# 2.1 RESPONSIBILITIES OF ENVIRONMENTAL INSPECTORS

At a minimum, the Environmental Inspector(s) shall be responsible for:

- Inspecting construction activities for compliance with the requirements of this Plan, the environmental conditions of FERC's Authorizations, the mitigation measures proposed by Texas LNG (as approved and/or modified by the Authorization), other environmental permits and approvals.
- Identifying, documenting, and overseeing corrective actions, as necessary to bring an activity back into compliance;
- Verifying that the limits of authorized construction work areas and locations of access roads are visibly marked before clearing, and maintained throughout construction;
- Verifying the location of signs and highly visible flagging marking the boundaries of sensitive resource areas, waterbodies, wetlands, or areas with special requirements along the construction work area;
- Identifying erosion/sediment control and soil stabilization needs in all areas;
- Verifying that dewatering activities are properly monitored and do not result in the deposition of sand, silt, and/or sediment into sensitive environmental resource areas, including wetlands, waterbodies, and sensitive species habitats; stopping dewatering activities if such deposition is occurring and ensuring the design of the discharge is changed to prevent reoccurrence; and verifying that dewatering structures are removed after completion of dewatering activities;
- Ensuring that erosion control devices are properly installed to prevent sediment flow into sensitive environmental resource areas (e.g., wetlands, waterbodies, cultural resource sites, and sensitive species habitats) and onto roads, and determining the need for additional erosion control devices;
- Inspecting and ensuring the maintenance of temporary erosion control measures at least:
  - o on a daily basis in areas of active construction or equipment operation;
  - on a weekly basis in areas with no construction or equipment operation; and
  - within 24 hours of each 0.5 inch of rainfall;
- Ensuring the repair of all ineffective temporary erosion control measures within 24 hours of identification, or as soon as conditions allow if compliance with this time frame would result in greater environmental impacts;

- Keeping records of compliance with the environmental conditions of FERC's Authorizations, and the mitigation measures proposed by the Texas LNG in the application submitted to FERC, and other federal or state environmental permits during active construction and restoration;
- Identifying areas that should be given special attention to ensure stabilization and restoration after the construction phase; and
- Verifying that locations for any disposal of excess construction materials for beneficial reuse do not result in adverse environmental impact and is subject to compliance with all applicable environmental survey and permit requirements.

# 3.0 CONSTRUCTION

# 3.1 APPROVED AREAS OF DISTURBANCE

Project-related ground disturbance shall be limited to the approved Project Site, temporary work space areas, borrow and disposal areas, access roads, and other areas approved in FERC's Authorization. Any Project-related ground disturbing activities outside these areas will require prior approval from Texas LNG and FERC. This requirement does not apply to activities needed to comply with this plan (e.g., dewatering structures) that do not affect sensitive environmental resource areas. All construction or restoration activities outside of authorized areas may be subject to environmental survey requirements and approval by Texas LNG and/or FERC. The construction site shall not exceed that described in the FERC application unless otherwise modified by FERC Authorization.

All construction equipment and vehicles will be confined to the approved permanent or temporary work areas. Prior to commencement of clearing or ground disturbing operations, the outer limits of the construction work area, wetlands, and waterbodies will be marked with distinctive stakes and flagging by Texas LNG. Construction will require temporary workspace adjacent to and contiguous with the permanent Project footprint. Approved temporary workspace will be identified on the construction plan. All temporary workspace must be identified by distinctive staking of the approved construction limits prior to clearing and grading. Construction activities are restricted to the approved designated areas.

Use of unauthorized workspace is prohibited without Texas LNG and FERC's approval. In all cases, the size of workspaces will be kept to the minimum necessary to safely conduct work. All approved workspace locations will be depicted on the construction plans.

#### 3.2 CONSTRUCTION WORK AREA ACCESS

Texas LNG and its contractors will plan for safe and accessible conditions at all roadway access points during construction, restoration, and operation of the facility. Access to the construction work area will be from public roadways. Vehicle tracking of soil from the construction site will be minimized by installation and implementation of BMPs such as stone pads, timber mats, or the equivalent. Installation of stone or timber mat access pads must be in accordance with applicable permits. If such BMPs are not adequate to prevent sediment from being tracked onto public roads, street sweeping, or other equivalent means of collecting sediment, must be used.

If soil is tracked onto a roadway, the Contractor must remove accumulated material from the road and deposit the material in an upland area within the approved construction workspace as soon as possible, but in no circumstances more than 24 hours after discovery. In addition, soil on roadways cannot be broomed and/or graded into the road ditch or onto the shoulder.

# 3.3 CLEARING

The initial stage of construction will involve the clearing of brush, trees, and tall herbaceous vegetation from the Project site. Clearing may be accomplished with chainsaws, mowers, or hydraulic tree-cutting equipment. Unless otherwise directed by Texas LNG, timber and slash will be disposed of by mowing, chipping, grinding, and/or hauling off site to an approved disposal facility or used in stabilizing erodible slopes or construction entrances. Burning of woody debris may occur in upland in accordance with local regulations and with the proper permits to be obtained by the Contractor. No chips, mulch, or mechanically cut woody debris will be stockpiled in a wetland and no upland woody debris will be disposed of in a wetland.

# 3.4 TEMPORARY EROSION AND SEDIMENT CONTROLS

Temporary erosion and sediment control devices ("ECD") include, but are not limited to, sediment barriers (i.e., silt fence, straw bales, biologs, etc.), stormwater diversions, mulch, and revegetation. The purpose of installing ECDs is to minimize erosion onsite, and prevent construction-related sediment from migrating offsite into sensitive resource areas such as waterbodies, wetlands, or drainage ditches (dry or flowing).

Sediment barriers are intended to stop the flow of sediments and to prevent the deposition of sediments beyond approved workspaces or into sensitive resources. Sediment barriers may be constructed of materials such as silt fence, staked straw bales, compacted earth (e.g., driveable berms across travelways), sand bags, or other appropriate materials.

In disturbed areas, the Contractor will install and maintain temporary sediment barriers at the base of slopes greater than 5 percent where the base of the slope is less than 50 feet from a waterbody, wetland, or road until revegetation is successful as defined in this ECP or in accordance with permit requirements. Adequate room between the base of the slope and the sediment barrier will be provided to accommodate ponding of water and sediment deposition.

Where wetlands or waterbodies are adjacent to and downslope of construction work areas, sediment barriers will be installed along the edge of these areas, as necessary to prevent sediment flow into the wetland or waterbody. If sediment barriers are in use, when the depth of sediment reaches about one-third of the height, the sediment must be removed.

The Contractor must, at all times, maintain erosion and sediment control structures as required in the Project construction documents and as required by all applicable permits. Non-functional erosion and sediment control features must be repaired, replaced, or supplemented with functional materials within 24 hours after discovery, or as otherwise specified in the Project permits.

ECDs must be installed after initial clearing but before disturbance of the soil, and must be replaced by permanent erosion controls as restoration is completed. If temporary ECDs are removed during the day to allow equipment access, they must be reinstalled at the end of the day. Temporary ECDs will be removed when permanent ECDs are installed or revegetation has been successful.

#### 3.5 GRADING

Grading generally follows clearing and involves leveling and smoothing the approved construction work areas as necessary to create a safe, even working surface for equipment and vehicles. Grading will be conducted to the elevations identified in the approved grading plans. Any deviations from the approved grading plans must be reviewed and approved by Texas LNG on a site-specific basis.

#### 3.5.1 **Topsoil Segregation**

Topsoil segregation will be directed by Texas LNG based on the area to be graded (based on soil type and location within permanent footprint, temporary, workspace, etc.) and the revegetation potential of the topsoil. Excess topsoil or topsoil with limited potential to facilitate revegetation may be removed from the Project Site. Topsoil with greatest potential for use during restoration will be stored in designated areas for later use during restoration of areas temporarily disturbed by construction activities. All soil will be placed at least 10 feet from the edge of a wetland or waterbody.

Topsoil that is not suitable for restoration or that will not be used for restoration will be reused as fill or disposed of off-site. The Contractor will stabilize topsoil piles and minimize loss due to wind and water erosion with use of sediment barriers, mulch, temporary seeding, tackifiers, or functional equivalents, where necessary.

#### 3.6 **EXCAVATION**

Excavation is typically accomplished with a backhoe excavator at the Project Site. Excavated material will be stockpiled within approved construction work area and stored such that the area subject to erosion is minimized.

#### 3.6.1 **Temporary Trench Plugs**

Temporary trench plugs are intended to segment a continuous open trench prior to backfill. Temporary trench plugs may consist of unexcavated portions of the trench, compacted subsoil, sandbags, or some functional equivalent. Position temporary trench plugs, as necessary, to reduce trenchline erosion and minimize the volume and velocity of trench water flow at the base of slopes.

#### 3.6.2 **Permanent Trench Breakers**

Trench breakers are intended to slow the flow of subsurface water along trenches. Trench breakers may be constructed of materials such as sand bags or polyurethane foam. An engineer or similarly qualified professional shall determine the need for and spacing of trench breakers. At a minimum, install a trench breaker within trenches near the base of slopes greater than 5 percent where the base of the slope is less than 50 feet from a waterbody or wetland.

#### 3.7 BACKFILLING

Backfilling of excavated areas consists of replacing the material excavated from the construction work area or use of suitable backfill material that meets design specifications for other structures (e.g., buildings, foundations, etc.). In areas to be revegetated, subsoil will be replaced first, and topsoil will be spread uniformly over the area.

### 3.8 CLEANUP AND GRADING

All waste materials, including litter generated by construction crews, are to be disposed of daily by the Contractor. Cleanup involves removing construction debris (including litter generated by construction crews and excess rock). In areas to be restored following construction, final grading includes restoring disturbed areas as near as practicable to preconstruction conditions, placing topsoil where revegetation is planned, preparing a seedbed (where applicable) for permanent seeding, installing or repairing temporary erosion control measures, and installing permanent erosion controls. Grading also includes establishing final design elevations, construction of containment berms, stormwater drainage conveyances and/or collection ponds, access roads or other Project designed features which can differ from preconstruction contours. All disturbed areas will be stabilized with proper erosion controls, seeded or graveled in accordance with final design specifications.

Remove construction debris from all construction work areas unless Texas LNG approves leaving materials onsite for beneficial reuse, stabilization, or habitat restoration. Remove temporary sediment barriers when replaced by permanent erosion control measures or when revegetation is successful.

# 3.9 ROUGH GRADING, CLEANUP, AND TEMPORARY RESTORATION

Cleanup and grading activities may take place simultaneously. Cleanup will involve removing construction debris and grading will include restoring and the site to its intended contours and installing or repairing temporary erosion control measures. Cleanup and rough grading (including installation of temporary erosion control measures) will begin as soon as practical after backfilling, weather permitting.

Erosion control blankets, such as sewn straw mats, jute mats, coconut erosion control blankets, or biodegradable synthetic erosion control blankets, as approved by Texas LNG, will be used as directed by Texas LNG and according to the manufacturer's recommendations as to weight and material for the specific application. Erosion control blankets will be anchored according to the manufacturer's recommendations.

#### 3.10 WET WEATHER SHUTDOWN

During construction, certain activities may be suspended in wet soil conditions, based on consideration of the following factors:

- extent of surface ponding;
- extent and depth of rutting and mixing of soil horizons in areas where the disturbance is temporary;
- aerial extent and location of potential rutting and compaction (i.e., can traffic be rerouted around wet area); and
- type of equipment and nature of the construction operations proposed for that day.

If adverse wet weather construction impacts cannot be minimized to the satisfaction of Texas LNG, the Contractor must cease work in the applicable area until Texas LNG determines that site conditions are such that work may continue.

# 4.0 WETLAND AND WATERBODY CONSTRUCTION PROCEDURES

All work within wetlands and waterbodies will comply with the conditions set forth in permits issued by federal, state, and local agencies and the FERC Authorization. Prior to work within a waterbody or wetland Texas LNG will provide written notification to federal, state, and local agencies as specified in applicable permits. Texas LNG will construct the Project in accordance with timing windows, workspace, and methods as approved by federal, state, and local permits and FERC Authorization.

# 4.1 WATERBODY CONSTRUCTION PROCEDURES

The Project will require dredging to create the LNG carrier maneuvering basin and provide a connection to the Brownsville Ship Channel. Construction activities will include the construction of a dock and jetty for mooring of LNG carriers. A material offloading facility will also be constructed. Detailed plans depicting the construction of the marine facilities have been filed with FERC. All marine construction activities will comply with the final plans approved by the U.S. Army Corps of Engineers, other federal, state, and local agencies and approved in the final FERC Authorization. The marine facilities will be constructed within the Brownsville Ship Channel and adjacent tidal flats, there are no other waterbodies within the Project Site meeting FERC's definitions that would be disturbed by construction activities.

# 4.2 WETLAND CONSTRUCTION PROCEDURES

The procedures in this section apply to wetlands that will be affected by the Project and restored. These procedures do not apply to wetland areas that will be permanently impacted by construction of the Project. These procedures require that judgment be applied in the field and will be implemented under the supervision of Texas LNG and its Environmental Inspector. The intent of these procedures is to minimize construction-related disturbance and sedimentation of wetlands and to restore wetlands used as temporary workspace as nearly as possible to pre-existing conditions.

Clearing the Project site in wetlands will be similar to clearing in uplands. For construction to proceed, obstructions (e.g., trees, brush, and logs) need to be removed. Complete removal of woody debris may be required in situations where permanent wetland impacts are approved by the respective federal and state agencies for construction of above ground facilities.

Grading in a wetland must be conducted in a manner consistent with applicable federal, state, and local permits. For installation of facility piping or utilities, grading activities must be minimized to the extent practicable. In areas to be permanently converted from wetland, the Project-specific design plans must be followed to minimize overall wetland disturbance, in accordance with Project permit conditions and/or approvals.

ECDs must be installed across the wetland-upland boundary at the edge of the approved construction workspace, where necessary, to prevent sediment flow into the wetland. Where wetlands are adjacent to the construction workspace and the workspace slopes toward the wetlands, ECDs must be installed along the edge of the construction workspace as necessary to prevent sediment flow into the wetlands. ECDs must also be installed along the edge of the construction workspace as necessary to contain spoil and sediment within the approved workspace through wetlands.

ECDs must be maintained in proper working order to prevent the flow of sediment into wetlands from spoil piles or sloped approaches that are adjacent to wetlands. When the depth of sediment reaches one-third of the height of a sediment barrier, the barrier will be replaced and/or the sediment removed. Non-functional sediment-control measures will be repaired, replaced, or supplemented with functional features as soon as field conditions allow, but no later than 24 hours after discovery.

The Contractor shall restore disturbed wetlands as near as practicable to preconstruction conditions following construction of the Project. During backfilling of wetland areas, subsoil material removed during construction will be replaced so that the material is not mounded above the adjacent ground surface. Subsoil that exceeds the elevation of the ground will be removed from the wetland and disposed of in an upland area. After the construction work area has been backfilled with subsoil, previously segregated topsoil will be spread over the construction work area. In wetland areas where the proper permits have been obtained to allow permanent fill for facility modifications, the area will be restored in accordance with Projectspecific design plans.

For any workspace used within a wetland, Texas LNG and the Contractor will:

- Limit construction equipment operating in wetland areas to that needed to complete installation of the facility.
- Cut vegetation just above ground level, leaving existing root systems in place, and remove it from the wetland for disposal.
- Leave stumps or root systems in place within wetlands unless the Chief Inspector and Environmental Inspector determine that safety-related construction constraints require grading or the removal of tree stumps.
- If excavations in wetlands are necessary, segregate the top 1 foot of topsoil from the area disturbed by trenching, except in areas where standing water is present or soils are saturated. Immediately after backfilling is complete, restore the segregated topsoil to its original location.
- Do not use rock, soil imported from outside the wetland, tree stumps, or brush riprap to support equipment within wetlands.
- If standing water or saturated soils are present, or if construction equipment causes ruts or mixing of the topsoil and subsoil in wetlands, use low-ground-weight construction equipment, or operate normal equipment on timber riprap, prefabricated equipment mats, or terra mats.
- Remove all Project-related material used to support equipment within wetlands upon completion of construction.
- Trench breakers will be installed near wetland boundaries where necessary maintain the original wetland hydrology.
- Restore pre-construction wetland contours to maintain the original wetland hydrology.

- Revegetate temporary workspace with a Texas LNG approved temporary seed mix. Do not use fertilizer, lime, or mulch.
- Ensure that all disturbed areas successfully revegetate with wetland herbaceous and/or woody plant species.
- Remove temporary sediment barriers located at the boundary between wetland and adjacent upland areas after revegetation and stabilization of adjacent upland areas are judged to be successful.

Wetland revegetation shall be considered successful if all of the following criteria are satisfied:

- the affected wetland satisfies the current federal definition for a wetland (i.e., soils, hydrology, and vegetation);
- vegetation is at least 80 percent of either the cover documented for the wetland prior to construction, or at least 80 percent of the cover in adjacent wetland areas that were not disturbed by construction;
- if natural rather than active revegetation was used, the plant species composition is consistent with early successional wetland plant communities in the affected ecoregion; and
- invasive species and noxious weeds are absent, unless they are abundant in adjacent areas that were not disturbed by construction.

# 5.0 CONSTRUCTION DEWATERING

Construction site dewatering will be conducted in a manner that does not cause erosion and does not result in silt-laden water flowing into any wetland or waterbody. Dewatering structures will be removed as soon as practicable after dewatering activities are completed.

#### 5.1 DUST CONTROL

The Contractor will take all reasonable steps to minimize dust generated by construction activities. Control practices may include wetting the work area/spoil piles/access roads, limiting working hours, reestablishment of vegetation and/or additional measures as appropriate based on site-specific conditions. Texas LNG has prepared a Fugitive Dust Control Plan which outlines additional measures to be implemented to comply with state requirements.

#### 6.0 WATER APPROPRIATION

Water may be drawn from local sources, waterbodies, or private or municipal wells for construction activities such as dust control and hydrostatic testing. The Project will follow applicable permit conditions for the appropriation of water.

Water will only be withdrawn from sources approved by Texas LNG and in accordance with applicable permits. Where water is appropriated from waterbodies, the intake hose will be suspended off of the waterbed bottom and equipped with a screen with less than one-inch diameter openings, or equivalent device, to prevent fish uptake. During withdrawal, adequate

waterbody flow rates and volumes will be maintained to protect aquatic life and allow for downstream uses. The volume and rate of withdrawal will be monitored to comply with applicable permit conditions. No additives to the water are permitted unless written approval is received from Texas LNG and applicable permits authorize such additives.

At no time will the withdrawal rate for the water source exceed the rate specified in the applicable permits. The Contractor must measure the withdrawal rate and total volume of water appropriated with a method approved by Texas LNG and provide the data to Texas LNG, as required by the applicable permits. Where required by permit conditions, Texas LNG will sample the water during appropriation. The Contractor will assist Texas LNG in obtaining these samples. If pumps used for hydrostatic testing are within 100 feet of any waterbody or wetland, the pumps will be placed in secondary containment as described in the *Spill Prevention and Response Plan* ("SPRP") and refueling of these pumps will occur in accordance with the SPRP.

Texas LNG will notify appropriate agencies in advance of appropriations if required by permits. Reports regarding the volume and quality of the water withdrawn will be submitted to Texas LNG if required by the applicable permits.

#### 7.0 HYDROSTATIC TEST DISCHARGES

Hydrostatic testing involves filling the new storage tanks, piping segments, and other equipment with water acquired in accordance with applicable permits, raising the internal pressure level, and holding that pressure for a specific period of time per U.S. Department of Transportation specifications. Hydrostatic testing will be done to verify that there are no flaws in the pipe or welds. Water used for hydrostatic testing will be discharged back to the waterbody it was appropriated from or to a Texas LNG-approved discharge location. After the hydrostatic test is completed, the tested systems will be depressurized and the water expelled. During withdrawal and discharge, the water will be sampled as required by permits. Water volumes must be measured and recorded.

Hydrostatic test water will be discharged in accordance with federal, state, and local permits obtained by Texas LNG. Texas LNG will provide agency notification in advance of discharges in accordance with permit conditions. Water discharged from hydrostatic tests will be sampled as required by Texas LNG issued appropriation or discharge permits. Hydrostatic water discharges will comply with permit limitations as required. If required, the Contractor will assist Texas LNG in obtaining these samples and will be responsible for complying with the permit requirements.

Prior to hydrostatic testing, the Contractor will prepare the storage tanks, piping segments, and other equipment by removing accumulated construction debris, dirt, and dust using applicable tools. The debris will be collected in a temporary receiver and shall be properly disposed of by the Contractor. Rinse water, if used, will be treated and disposed of in accordance with applicable permit conditions.

Discharge of hydrostatic test water into wetlands or waterbodies must be approved by Texas LNG and be conducted in accordance with the appropriate federal, state, and local permits. The Contractor must regulate discharge rate, use energy dissipation device(s), and install sediment barriers, as necessary, to prevent erosion, streambed scour, suspension of sediments, or excessive streamflow. At no time will the discharge rate exceed the applicable discharge rates specified in the discharge permits. In the event no maximum discharge rate is identified, discharges shall be monitored and adjusted as necessary to avoid scouring, erosion, or sediment transport from the discharge location.

To minimize the potential for introduction and/or spread of invasive species due to hydrostatic testing activities, Texas LNG will discharge water to the same source location from which it was appropriated, where approved by permits. Municipal water will be discharged in accordance with permit conditions. Test water will not be discharged to a waterbody other than the appropriation source, unless permitted through the applicable agencies.

If required by permit, Texas LNG will determine the total volume of discharged water and ensure the total volume of water discharged does not exceed the maximum volume specified in the applicable permit.

#### 8.0 CONTROLLING SPREAD OF UNDESIRABLE SPECIES

Texas LNG will require that construction equipment be cleaned before arriving on site to prevent the introduction of undesirable species to the Project Area. It is Texas LNG's intent to minimize the potential introduction and/or spread of invasive species at its Project site. Texas LNG has prepared a *Noxious Weed and Invasive Species Control Plan* which outlines additional measures to be implemented to minimize the spread of noxious weeds and invasive plants.

#### 9.0 SPILL PREVENTION

No storage of hazardous materials, chemicals, fuels, and lubricating oils, and no concrete washout activities will be permitted in, or within 100 feet of, any wetland unless special provisions have been implemented in accordance with Texas LNG's SPRP and prior approval is obtained from the Environmental Inspector. Vehicles and equipment left on site overnight must be parked at least 100 feet from a delineated wetland unless special provisions have been implemented in accordance with Texas LNG's SPRP, secondary containment structures are functional and properly placed, and prior approval is obtained from the Environmental Inspector.

In the event of a spill, Texas LNG will coordinate with the appropriate local, state, and federal agencies as outlined in the SPRP an initiate prompt and effective cleanup of spills of fuel and other hazardous materials. The SPRP provides additional detail regarding Texas LNG's spill prevention and response procedures.

#### 10.0 WASTE MANAGEMENT

Proper handling and management of solid and hazardous wastes and materials are an important aspect of every job. The Contractor must properly handle, store, and dispose of all solid and hazardous materials and wastes that are used or generated by the Contractor as a result of the Project. The Contractor must determine if the materials and wastes associated with the Project are classified as hazardous materials and/or wastes in accordance with applicable federal and/or state criteria. Upon request by Texas LNG, the Contractor must provide documentation to Texas LNG to substantiate findings of the regulatory status of materials and/or wastes used and/or generated as a result of the Project.

All waste materials are to be collected daily by the Contractor. Wastes must be collected in suitable or approved containers (i.e., labeled and meeting any relevant regulatory requirements) provided by the Contractor. On a routine basis, the Contractor must remove the containers of waste from the site and properly dispose of them. Continuously throughout the duration of the Project, the Contractor must cleanup areas to the satisfaction of Texas LNG. The Contractor is responsible for proper off-site disposal of all wastes generated during the Project. No wastes are to be left on Texas LNG property, or buried in an excavation or otherwise disposed of on Texas LNG property.

Any used oil or other waste liquids generated by the Contractor as a result of maintaining its equipment during the course of the Project shall be the responsibility of the Contractor to handle in accordance with all applicable regulations and Texas LNG policies. Used oil and all other waste liquids must be stored in approved storage containers in good condition. The containers must be properly labeled. The Contractor is responsible for disposing of waste liquids in accordance with all applicable regulations.

Disposal of materials for beneficial reuse must not result in adverse environmental impact and is subject to compliance with all applicable survey, landowner or land management agency approval, and permit requirements.

#### 10.1 HAZARDOUS WASTES

It is the responsibility of the Contractor to ensure that all workers are properly trained in the proper storage, handling and disposal of hazardous wastes generated during the Project. The Contractor must ensure that wastes classified as hazardous by federal and state regulations are properly labeled and, if liquid, stored on-site with secondary containment and in accordance with all regulatory requirements. Wastes may not be placed, spilled, or poured on or into the ground. If this should occur, the Contractor is responsible for evaluation and cleanup of contaminated soils and associated costs. The Contractor is responsible for immediately reporting the spill to Texas LNG.

If a Contractor generates a hazardous waste from materials they have brought on-site (e.g., paint clean-up solvents, waste paints, etc.), then the Contractor is responsible for proper waste collection, storage and disposal in accordance with all applicable regulations. If a Contractor generates a waste classified as hazardous as a direct result of the constituents coming from equipment, then Texas LNG will coordinate proper waste collection, storage and disposal with the Contractor. The Contractor remains responsible for the proper handling, storage and disposal of the hazardous waste. Any release of the hazardous waste as a result of the handling, storage or disposal by the Contractor in this instance is the responsibility of the Contractor to rectify to the satisfaction of Texas LNG and all applicable regulatory agencies.

#### 10.2 CONCRETE WASHOUT

The location of any and all concrete washouts must be approved by Texas LNG in advance of construction and cannot be located near storm drains, wetlands, ditches or waterbodies. All liquid and solid wastes generated by concrete washout operations must be contained in a leak-proof containment facility or impermeable liner. A compacted clay liner that does not allow washout liquids to enter ground water is considered an impermeable liner. Concrete washouts must be sized to handle solids, wash water, and rainfall. The liquid and solid wastes must not contact the ground, and there must not be runoff from the concrete washout operations or areas. Liquid and solid wastes must be disposed of properly and in compliance with applicable Texas and/or federal regulations. The Contractor must inspect the concrete washout on a daily basis when in use.

# 11.0 REVEGETATION

This section was developed in conjunction with Natural Resources Conservation Service ("NRCS") guidelines and consultations performed by Texas LNG. If it is found that any conditions or requirements of this section or any other supporting documents are not in compliance with any governmental law or ordinance, the applicable law or ordinance will take precedent, but will not nullify other portions of this section or supporting documentation. In addition, Project-specific permit conditions for specific seed mixes take precedence over this section. This section applies specifically to temporary workspaces used for the construction of the Project.

Records will be maintained that identify restoration activities including method of seed application. Application rate, type of seed or mulch, type of fertilizer or modifying agent, dates of seeding and identified problems areas and how they were addressed.

# 11.1 PROJECT SEED SPECIFICATIONS

Seed used will be purchased on a "Pure Live Seed" ("PLS") basis for seeding (both temporary and permanent) revegetation areas. Seed tags will identify:

- purity;
- germination;
- date tested;
- total weight and PLS weight;
- weed seed content; and
- seed supplier's name and business information.

Seed will be used within 12 months of testing as required by applicable state rules and regulations. The seed tags on the seed sacks will also certify that the seed is "Noxious Weed Free". Seed rates used on the Project will be based on PLS rate, not actual weight basis. Therefore, to determine the correct application rate if not indicated on the seed tag, a correction calculation must be performed based the purity and germination. For example, a seed mix that has a specified 10 pounds PLS per acre, 95 percent germination rate, and is 80 percent pure needs to be applied at the following rate:

(95% germination × 80% purity) /100 = 76% PLS

10 pounds PLS per acre/76% PLS = 13.2 pounds per acre actual seeding rate

The species components of individual mixes are subject to availability at the time of purchase. Grass species may be substituted with alternative native or non-invasive species based on availability and subject to approval by Texas LNG.

Seed tags must be collected by the Contractor and provided to Texas LNG during seeding activities. The tags will be reviewed by Texas LNG prior to installation to ensure that the seed mix complies with Texas LNG's specifications and that it is being applied to the correct location. If bulk delivery of seed is made, the above information will still be made available to Texas LNG. Off-loading/on- loading of seed will not be performed in a designated wetland area.

Legume seed (if used) will be treated with an inoculant specific to the species and in accordance with the manufacturer's recommended rate of inoculant appropriate for the seeding method (broadcast, drill, or hydroseeding). When hydroseeding, four times the manufacturer's recommended rate of inoculant will be used.

The Contractor's proposed seed sources must be submitted to Texas LNG for review and approval prior to construction. The Contractor must also arrange for appropriate storage of the seed.

# 11.2 TEMPORARY REVEGETATION

The primary focus of Texas LNG's temporary revegetation measures is to quickly establish ground cover vegetation, minimize potential soil erosion, and minimize noxious weed establishment. Texas LNG's temporary seed mix was developed based on recommendations from the NRCS and/or other regulatory agencies. Unless specifically required by permit condition, Texas LNG does not intend to establish temporary vegetation in areas that will be permanently stabilized using gravel or other final non-vegetated surface material.

Temporary revegetation will be established in construction work areas where 14 days or more will elapse between the completion of final grading at a site and the establishment of permanent vegetation; and/or, where there is a high risk of erosion due to site-specific soil conditions and topography. Texas LNG may require the Contractor to conduct temporary seeding sooner than 14 days at site- specific locations near sensitive resource areas and/or areas prone to wind/water erosion.

Non-standing water wetlands will be seeded with annual ryegrass at a rate of 40 pounds per acre to provide temporary cover and allowed to revegetate naturally. The natural revegetation process will be encouraged by the seeds and rhizomes in the topsoil spread back over the construction work area. No fertilizer, lime, or mulch will be applied in wetlands.

#### 11.3 PERMANENT REVEGETATION

Permanent reseeding will be conducted in areas disturbed within the construction work area except in wetlands and areas to be restored to non-vegetation (e.g., gravel or similar). The seed mixes for permanent seeding include native seed varieties commonly found and/or available from local seed distributors. Texas LNG's seed mixes are selected to augment revegetation via natural recruitment from native seed stock in the topsoil and are not intended to change the natural species composition. Rates provided are assumed for a drill application and must be adjusted as discussed in Section 11-1.

In consulting with the NRCS and other agencies, Texas LNG developed a standard upland seed mix for restoring disturbed areas affected by the Project. The mix includes species that will provide for effective erosion control and revegetation of the Project Site. This seed mix will be used by Texas LNG as the standard upland mix unless an alternate seed mix is specified. This seed mix is to be used in areas that will not be stabilized using gravel or similar material.

# 11.4 SEED BED PREPARATION AND SEEDING PROCEDURES

In areas to be revegetated, deep tillage will be performed following final grading to relieve soil compaction and promote root penetration. The soil will then be tilled to a minimum depth of 4 inches with a disc or chisel plow (or equivalent) to prepare a seedbed, breaking up large clods and firm the soil surface. The resulting seedbed must be soft enough to permit seed to be covered and mulch to be anchored, yet firm enough to support the weight of an adult plant without sinking into the soil more than about 0.5 inch. Tillage and equipment operations related to seeding and mulching will be performed parallel to ground contours as much as practicable. Fertilizer and other soil amendments will be incorporated into the soil during seedbed preparation as specified by Texas LNG. No soil amendments will be applied in wetlands.

Seed will be applied uniformly at specified rates across the prepared Project Site area by drilling, broadcasting, or hydroseeding. Seeding activities will be suspended if conditions are such that equipment will cause rutting of the surface in the designated seeding areas. Texas LNG will continue to monitor the Project site to resume seeding activities as site conditions improve and according to the general seeding timing restrictions. Seeding equipment will be capable of uniformly distributing the seed and sowing it at the required depth. Drills will be equipped with a feeding mechanism that will provide a uniform flow of seed at the desired application rate. Double-disc furrow openers equipped with depth bands and packer wheels to firm the soil over the seed will be used where practicable.

Broadcast seeding rate will be <u>double</u> the drill-seeding rate. Seed will be uniformly distributed by a mechanical or hand operated seeder. Following seeding, a cultipacker, harrow, or hand rake will be used to cover the seeds and firm the seedbed as is appropriate for the area.

Hydro-seeding rate will be <u>double</u> the drill seeding rate, or the same as broadcast seeding rate. Seed will be applied alone or in a seed, fertilizer, and/or hydro-mulch slurry. If seeding is applied alone, the amount of hydro-mulch material will be adjusted to the seed slurry to show where seeding has taken place. Hydro-seeders must provide continuous agitation and be capable of supplying a continuous, non-fluctuating flow of slurry. Hydro-seed slurry will not be held in the tank more than one hour before use. All hydro-mulch products used must be pre-approved by Texas LNG and be on the Texas Department of Transportation product list.

Upon final grading and upon the restoration of wetland and waterways, seeding and restoration/stabilization will occur within 48 hours. Other methods of stabilization will be used if temporary seeding is not appropriate (e.g., mulch, erosion control matting). Seeding will be performed within dates recommended by the NRCS during consultations with Texas LNG. If seeding cannot occur during those dates, temporary ECDs will be used until the next seeding season.

The Contractor will begin restoration of the side slopes associated with raised permanent footprint as soon as construction is complete. Restoration will consist of permanent seeding and stabilizing the slopes as directed by Texas LNG and/or permit conditions.

# 11.5 MULCH

Apply mulch on all slopes concurrent with or immediately after seeding, where necessary to stabilize the soil surface and to reduce wind and water erosion. Spread mulch uniformly over the area to cover at least 75 percent of the ground surface at a rate of 2 tons/acre of straw or its equivalent, unless Texas LNG approves otherwise in writing.

Mulch will be free of noxious weeds as listed in applicable state laws. The Contractor will be responsible for identifying and acquiring sources of weed-free and/or certified weed-free mulch. Sources must be approved by Texas LNG prior to purchase and copies of the applicable documentation must be provided to Texas LNG.

Mulch all disturbed upland areas before seeding if:

- final grading and installation of permanent erosion control measures will not be completed in an area within 20 days or otherwise specified by permit condition; or
- construction or restoration activity is interrupted for extended periods, such as when seeding cannot be completed due to seeding period restrictions.

If mulching before seeding, increase mulch application on all slopes within 100 feet of waterbodies and wetlands to a rate of 3 tons/acre of straw or equivalent. If wood chips are used as mulch, do not use more than 1 ton/acre and add the equivalent of 11 pounds/acre available nitrogen (at least 50 percent of which is slow release).

Ensure that mulch is adequately anchored to minimize loss due to wind and water. When anchoring with liquid mulch binders, use rates recommended by the manufacturer. Do not use liquid mulch binders within 100 feet of wetlands or waterbodies, except where the product is certified environmentally non-toxic by the appropriate state or federal agency or independent standards-setting organization.

Mulch used in conjunction with temporary revegetation efforts will be applied at a rate of 2 tons per acre unless otherwise stipulated by permit conditions. Mulch will be uniformly distributed by a mechanical mulch blower, or by hand in areas not accessible to the mulch blower. Strands of mulch will be a minimum of 8 inches in length to allow proper anchoring. Mulch will be anchored/crimped to a depth of 2-3 inches using a mulch-anchoring tool or disc set in the straight position to minimize loss by wind and water, as site conditions allow. Additional erosion control measures (e.g., silt fence, erosion control blankets, hydromulch) may also be applied.

Erosion control fabric may be used in lieu of mulch where appropriate. Erosion control fabrics with synthetic monofilament mesh/may not be used in areas designated as sensitive wildlife habitat, unless the product is specifically designed to minimize harm to wildlife. Anchor erosion control fabric with staples or other appropriate devices. Straw mulch may be used to help stabilize areas during the establishment of temporary vegetation. The Contractor will apply mulch during the establishment of temporary vegetation in areas as requested by Texas LNG or required by permit condition.

# 11.6 POST CONSTRUCTION MONITORING AND MAINTENANCE

Environmental Inspectors will conduct follow-up inspections of all disturbed areas, as necessary, to determine the success of revegetation. At a minimum, inspections after the first and second growing seasons will be conducted. Revegetation shall be considered successful if upon visual survey the density and cover of non-nuisance vegetation are similar in density and cover to adjacent undisturbed lands. Revegetation efforts will continue until revegetation is successful.

Restoration shall be considered successful if the Project area surface condition is similar to adjacent undisturbed lands, construction debris is removed (unless otherwise approved by Texas LNG), revegetation is successful, and proper drainage has been restored.

Routine vegetation mowing will occur regularly within landscaped turfgrass areas within the Project site (e.g., areas surrounding administration building and permanent parking lots). Periodic vegetation mowing or clearing along fence lines, within utility corridors, and other areas within the permanent operational footprint of the facility will be conducted outside of April 15 and August 1 to minimize potential impacts on migratory birds. Texas LNG will use herbicides as necessary to maintain vegetation on site, including around fences. In areas where herbicide use is within 100 feet of wetland or waterbody, the Contractor will use only herbicides approved by Texas LNG.

# 11.7 RECORD KEEPING

The Contractor shall maintain records pertaining to the restoration of areas with the Project site disturbed by construction activities. These records must be provided to Texas LNG and identify:

- method of application, application rate, and type of fertilizer, pH modifying agent, seed, and mulch used;
- acreage treated;
- dates of backfilling and seeding;
- special seeding treatment and a description of the follow-up actions;
- the location of any subsurface drainage repairs or improvements made during restoration; and
- any problem areas and how they were addressed.

# APPENDIX C

# TEXAS LNG PROJECT BIOLOGICAL ASSESSMENT

(Revised)

# BIOLOGICAL ASSESSMENT FOR TEXAS LNG BROWNSVILLE, LLC TEXAS LNG PROJECT FERC DOCKET NO. CP16-116-000

**Revised March 2019** 

This page intentionally left blank.

	TABLE	OF	CONTENTS
--	-------	----	----------

EXE	CUTIV	E SUMN	/IARY	VI
1.0	INTF	RODUCT	ΓΙΟΝ	1
1.0	1.1		OSE OF THE BIOLOGICAL ASSESSMENT	
	1.2		OSED ACTION	
	1.3		TERMS	
	1.4		VCY COORDINATION AND COMMUNICATION	
	1.5		ECT SETTING	
	1.6		IES CONSIDERED	
2.0	DES	CRIPTI	ON OF THE PROPOSED ACTION	11
2.0	2.1		ECT FACILITIES	
		2.1.1	Gas Gate Station and Interconnect Facility	
		2.1.2	LNG Terminal.	
		2.1.2	LNG Storage	
		2.1.3	LNG Carrier Loading	
		2.1.5	Buildings and Facility Roads	
		2.1.5	Water, Power, and Communications	
		2.1.7	Ancillary Facilities	
		2.1.8	Non-Jurisdictional Facilities	
	2.2		WATER ACCESS TO THE GULF OF MEXICO	
	2.2		D REQUIRMENTS	
	2.5	2.3.1	Project Facilities	
		2.3.1	Dredge Material Placement	
	2.4		STRUCTION SCHEDULE AND PROCEDURES	
	2.4	2.4.1	Construction Schedule	
		2.4.1	Construction Procedures	
		2.4.2	Site Access and Traffic	
		2.4.5		
	2.5		Post-construction Revegetation and Monitoring	
	2.3			
		2.5.1	Operations and Maintenance	
	2.6	2.5.2	Safety	
	2.6		ERNATIVES ANALYSIS	
		2.6.1	No Action Alternative	
		2.6.2	System Alternatives	
		2.6.3	Site Alternatives	
		2.6.4	Power Generation Alternatives	
		2.6.5	Flaring Systems	
3.0			CIES AND DESIGNATED CRITICAL HABITATS	
	3.1		RVIEW OF HABITAT TYPES AND CONDITIONS IN THE PROJECT ARE	EA.47
	3.2		RVIEW OF FEDERALLY LISTED SPECIES AND CRITICAL HABITATS	
			INTIALLY PRESENT WITHIN THE ACTION AREA	
	3.3		AILED SPECIES ACCOUNTS	
		3.3.1	Birds	
		3.3.2	Mammals	
		3.3.3	Flowering Plants	
		3.3.4	Sea Turtles	81
4.0	EFFI	ECT AN	ALYSIS	88

	4.1	BIRDS		)
		4.1.1	Northern Aplomado Falcon	)
		4.1.2	Piping Plover	
		4.1.3	Red Knot	
		4.1.4	Whooping Crane	)
		4.1.5	Eastern Black Rail 101	Į
	4.2	MAMN	103 AALS	3
		4.2.1	Ocelot	3
		4.2.2	Gulf Coast Jaguarundi 107	1
		4.2.3	Sperm Whale 108	3
		4.2.4	Fin Whale109	)
		4.2.5	Sei Whale109	)
		4.2.6	Blue Whale 110	)
		4.2.7	Gulf of Mexico Bryde's Whale	
		4.2.8	West Indian Manatee 110	)
	4.3	FLOW	ERING PLANTS112	
		4.3.1	South Texas Ambrosia	
		4.3.2	Texas Ayenia 113	
	4.4		URTLES 113	
		4.4.1	Species 113	
		4.4.2	Designated Critical Habitat	3
5.0	SUMN	ARY O	F EFFECT DETERMINATIONS119	)
6.0	CUM	ULATIV	E IMPACTS	)
	6.1	MAMN	/IALS	)
		6.1.1	West Indian Manatee	)
		6.1.2	Whales	)
		6.1.3	Ocelot and Jaguarundi	Į
	6.2	BIRDS		3
		6.2.1	Northern Aplomado Falcon	
		6.2.2	Shorebirds, Marsh Birds, and Wading Birds 134	ŀ
	6.3	SEA T	URTLES 135	
7.0	FERC	REQUI	REMENTS	3
8.0	REFE	RENCE	S	)

# LIST OF TABLES

TABLE 1.6-1 Federally Listed and Proposed Species Identified in Cameron County	10
TABLE 2.3-1 Land Requirements for the Texas LNG Project	
TABLE 3.1-1 Texas LNG Project	52
TABLE 4.0-1 Impacts on Habitat Types Within the Project Site	
TABLE 4.4-1 Underwater Sound Thresholds for Sea Turtles	. 115
TABLE 4.4-2 Calculated Distances to Underwater Noise Thresholds for Sea Turtles from Dredging	
and Mitigated In-water Pile Driving Texas LNG Project	116
TABLE 5.0-1 Texas LNG Project Summary of Effect Determination	. 120

# LIST OF FIGURES

Figure 1.2-1	Project Overview Map	ł
1 15ul 0 1.2 1		r

Figure 1.3-1	Proposed Project Site	6
Figure 1.3-2	Action Area	7
Figure 2.1-1	LNG Terminal Site Plan (Aerial Map)	. 14
Figure 2.1-2	Proposed Facilities at Project Site (Topographic Map)	. 15
Figure 2.1-3	Non-Jurisdictional Facilities.	
Figure 2.2-1	LNG Carrier Transit Route	. 24
Figure 2.3-1	Land Requirements	. 26
Figure 2.3-2	Dredge Placement Area 5A	. 29
Figure 2.4-1	Final Site Elevations	
Figure 2.6-1	Sites Considered During Tier 1 Alternative Analysis	. 42
Figure 2.6-2	COE Recommended Sites Considered During Alternatives Analysis	. 43
Figure 2.6-3	Sites Considered During Tier 2 Alternative Analysis	. 44
Figure 3.1-1	Existing Conditions in the Vicinity of the Project Site	. 48
Figure 3.3-1	Suitable Foraging Habitat for the Northern Aplomado Falcon Within the Project	
-	Site	. 59
Figure 3.3-2	Suitable Wintering Habitat for the Piping Plover and Red Knot Within the	
-	Project Site	. 62
Figure 3.3-3	Federal and State-Managed Lands Containing Suitable Habitat for the Ocelot	
	and Gulf Coast Jaguarundi	. 69
Figure 3.3-4	Ocelot Habitat in the Vicinity of the Project	. 70
Figure 3.3-5	Suitable Habitat for the Ocelot and Gulf Coast Jaguarundi Within the Project	
	Site	. 71
Figure 3.3-6	Suitable Habitat for the West Indian Manatee in the Vicinity of the Project	. 77
Figure 3.3-7	Suitable Habitat for the South Texas Ayenia Within the Project Site	. 80
Figure 3.3-8	Designated Critical Habitat for the Loggerhead Sea Turtle Along the Vessel	
	Transit Route	. 87
Figure 4.1-1	Impacts on Suitable Foraging Habitat for the Northern Aplomado Falcon Within	
	the Project Site	. 91
Figure 4.1-2	Potential Impacts on Suitable Habitat for the Piping Plover and Red Knot	
	Within the Project Site	. 97
Figure 4.2-1	Impacts on Suitable Habitat for the Ocelot and Gulf Coast Jaguarundi Within	
	the Project Site	106

## ACRONYMS

AEP	American Electric Power
APCI	Air Products and Chemicals, Inc.
API	American Petroleum Institute
BA	Biological Assessment
BND	Brownsville Navigation District
BO	Biological Opinion
C3MR	propane precooled mixed refrigerant
Certificate	Certificate of Public Convenience and Necessity
CFR	Code of Federal Regulations
Coast Guard	United States Coast Guard
$CO_2$	carbon dioxide
COE	United States Army Corps of Engineers
Commission	Federal Energy Regulatory Commission
DDT	dichlorodiphenyltrichloroethane
DFE	Design Flood Elevation
DOT	United States Department of Transportation
DOE	Department of Energy
DPS	distinct population segments
ECP	Environmental Construction Plan
EEZ	U.S. Exclusive Economic Zone
EI	environmental inspector
EIS	Environmental Impact Statement
EPA	United States Environmental Protection Agency
FERC	Federal Energy Regulatory Commission
FR	Federal Register
FWS	United States Fish and Wildlife Service
HUC	Hydrologic Unit Code
IPaC System	Information, Planning, and Conservation System
LNG	liquefied natural gas
MLLW	mean low low water
MMPA	Marine Mammal Protection Act
MOF	Materials Offloading Facility
MTPA	million tonnes per annum
NAVD 88	North American Vertical Datum of 1988

NEPA	National Environmental Policy Act
NFPA	National Fire Protection Association
NMFS	National Oceanic and Atmospheric Administration National Marine Fisheries Service
NPS	National Park Service
NRCS	Natural Resources Conservation Service
NRG	Natural Resource Group, LLC
NWR	National Wildlife Refuge
ODMDS	ocean dredge material disposal site
PA	Placement Area
PCE	primary constituent elements
PHMSA	Pipeline and Hazardous Materials Safety Administration
Plan	Upland Erosion Control, Revegetation, and Maintenance Plan
Procedures	Wetland and Waterbody Construction and Mitigation Procedures
Project	Texas LNG Project
PUCT	Public Utility Commission of Texas
SH	State Highway
SMMP	Site Management and Monitoring Plan
SOPEP	Shipboard Oil Pollution Emergency Plan
SPRP	Spill Prevention and Response Plan
SWPPP	Stormwater Pollution Prevention Plan
Texas LNG	Texas LNG Brownsville, LLC
TPWD	Texas Parks and Wildlife Department
TSS	total suspended solids
TXDOT	Texas Department of Transportation
WSA	Waterway Suitability Assessment

# **EXECUTIVE SUMMARY**

The purpose of this Biological Assessment (BA) is to evaluate the effects of construction and operation of the proposed Texas LNG Project (Project) on federally listed species protected under the Endangered Species Act (ESA). The Project is a proposed liquefied natural gas (LNG) production, storage, and export facility at a site located on the Brownsville Ship Channel in Cameron County, Texas. In order for construction to begin, the Project would require authorization from the Federal Energy Regulatory Commission (FERC) pursuant to Section 3 of the Natural Gas Act. This federal authorization triggers the consultation requirements of Section 7 of the ESA. Other federal permitting requirements include the Clean Water Act, Clean Air Act, and the National Historic Preservation Act. We initially submitted our BA in October 2018 along with a request for concurrence with our determinations of effect for federally listed threatened and endangered species to the U.S. Fish and Wildlife Service (FWS) and National Marine Fisheries Service (NMFS). We received a response from the FWS on February 8, 2019 concurring with our effect determinations for species under its jurisdiction, with the exception of the northern aplomado falcon and ocelot. This BA has been revised, as indicated by the vertical bar in the left margin, to address comments from the FWS.

This BA is being submitted to the U.S. Fish and Wildlife Service (FWS) and National Marine Fisheries Service (NMFS) in compliance with requirements of Section 7 of the ESA. It evaluates the effects of the Project on 18 species listed as threatened or endangered, including seven mammals, four birds, five reptiles, and two plants, and two species proposed for listing (one mammal and one bird). Specifically, the BA evaluates effects on the northern aplomado falcon (*Falco femoralis septentrionalis*), piping plover (*Charadrius melodus*), red knot (*Calidris canutus rufa*), whooping crane (*Grus Americana*), eastern black rail (*Laterallus jamaicensis jamaicensis*), Gulf Coast jaguarundi (*Herpailurus (=felis) yagouaroundi cacomitli*), ocelot (*Leopardus (=felis) pardalis*), sperm whale (*Physeter macrophalus*), fin whale, (*Balaenoptera physalus*), sei whale (*Balaenoptera borealis*), blue whale (*Balaenoptera musculus*), Gulf of Mexico's Bryde's whale (*Balaenoptera edeni*), West Indian manatee (*Trichechus manatus*), green sea turtle (*Chelonia mydas*), hawksbill sea turtle (*Cremochelys imbricate*), Kemp's ridley sea turtle (*Lepidochelys kempii*), leatherback sea turtle (*Dermochelys coriacea*), loggerhead sea turtle (*Caretta caretta*), South Texas ambrosia (*Ambrosia cheiranthifolia*), and Texas ayenia (*Ayenia limitaris*).

The purpose of the Project is to convert domestically produced natural gas to LNG for storage and export. Texas LNG would develop the Project to produce up to 4 million tonnes per annum of LNG. This BA includes information regarding the construction, operation, and maintenance of the Project.

**Impacts on Federally Listed Bird Species.** The Project would be located within the range of the federally endangered northern aplomado falcon and whooping crane, the federally threatened piping plover (including its designated critical habitat) and red knot, and the species proposed for listing, the eastern black rail.

Based on the results from the effects analysis, we<sup>1</sup> expect that northern aplomado falcons foraging within the Project Site could be affected by impacts on foraging habitat as well as increased noise, lighting, and human activity during construction and operation of the Project. However, in a letter dated February 8, 2019, the FWS indicated that take of the northern aplomado falcon is already covered under a 99-year Safe Harbor Agreement for developments associated with the Port of Brownsville.

Whooping cranes within the Project Site could be affected by modification of wintering habitats within the Project Site; increased noise, flaring and artificial lighting, and human activity; mortality due to interaction with construction equipment; accidental spills or leaks of hazardous materials; and the

<sup>&</sup>lt;sup>1</sup> "We," "us," and "our" refer to the environmental staff of FERC's Office of Energy Projects.

introduction of invasive species due to ballast water discharges. However, abundant suitable habitat exists in the Project area, such as that present in the Laguna Atascosa NWR. Therefore, we conclude that the Project *is not likely to adversely affect* the whooping crane. The FWS concurred with this determination in a letter dated February 8, 2019.

Based on the results from the effects analysis, we expect that piping plovers within the Action Area could be affected by modification of wintering habitat within the Project Site; increased noise, flaring and artificial lighting, and human activity; and the introduction of invasive species due to ballast water discharges. However, given that the piping plover was not observed within the Project Site during surveys in 2015 and 2016, that suitable wintering habitat impacted by construction of the Project is abundant in the region, and that 120.6 acres of suitable wintering habitat would be undisturbed within the Project Site, impacts from the Project are not expected to have a measurable effect on the species. Therefore, we conclude that the Project *is not likely to adversely affect* the piping plover. The FWS concurred with this determination in a letter dated February 8, 2019.

In addition, because designated critical habitat along the Brownsville Ship Channel has been modified by previous and ongoing use for dredged material placement, construction and operation of the Project would result in *no adverse modification of designated critical habitat* for the piping plover. The FWS concurred with this determination in a letter dated February 8, 2019.

Based on the results from the effects analysis, we expect that red knots within the Action Area could be affected by modifications to migratory stopover and wintering habitats within the Project Site; increased noise, flaring and artificial lighting, and human activity; accidental spills or leaks of hazardous materials; and the introduction of invasive species due to ballast water discharges. However, given that the red knot was not observed within the Project Site during surveys in 2015 and 2016, that suitable wintering habitat impacted by construction of the Project is common in the region, and that 120.6 acres of suitable wintering habitat would be undisturbed within the Project Site, impacts from the Project are not expected to have a measurable effect on the species. Therefore, we conclude that the Project *is not likely to adversely affect* the red knot. The FWS concurred with this determination in a letter dated February 8, 2019.

<u>Impacts on the Ocelot and Gulf Coast Jaguarundi.</u> The Project would be located within potentially suitable foraging/transient habitat for the federally endangered ocelot and Gulf Coast jaguarundi.

Based on the result from the effects analysis, if present within the Action Area, the ocelot and Gulf Coast jaguarundi could be affected by a reduction in foraging/transient habitats within the Project Site, increased noise and human activity, and mortality due to increased interaction with roadway traffic. However, while the ocelot may occur within the Project Site, it is likely rare and limited to transient individuals. In our initial BA submitted to the FWS in October 2018, we determined that the Project would be *not likely to adversely affect* the ocelot and jaguarundi. However, in a letter dated February 8, 2019, the FWS concurred with our determination for the jaguarundi, but did not concur with our determination for the ocelot. The FWS asserts that the significant cumulative impact on the ocelot as a result of the other projects in the region, would result in a likely to adversely affect determination, as discussed further in section 6.0. Therefore, we have revised this BA to determine that the Project would be *likely to adversely affect the ocelot*.

Impacts on Listed Whale Species and Whale Species Proposed for Listing. The Project would be within the range of the federally endangered sperm whale, fin whale, sei whale, blue whale, and the Gulf of Mexico Bryde's whale (proposed for listing).

Based on the results from the effects analysis, we expect the listed whale species and the Gulf of Mexico Bryde's whale could be susceptible to the effects of spills either by direct encounter or ingestion of

contaminated prey. Additionally, it is possible that a vessel could strike a whale resulting in injury or mortality. However, based on the limited occurrence of the listed whale species and the Gulf of Mexico Bryde's whale in the Gulf of Mexico waters along the Texas coast, the implementation of *Vessel Strike Avoidance Measures and Reporting for Mariners*, and maintenance of a Shipboard Oil Pollution Emergency Plan (SOPEP) on each LNG carrier, we conclude that the Project *is not likely to adversely affect* the listed whale species and *is not likely to jeopardize the continued existence of* the Gulf of Mexico Bryde's whale.

**Impacts on the West Indian Manatee.** The Project would be within the range of the federally threatened West Indian manatee.

Based on the results from the effects analysis, we expect the West Indian manatee could be susceptible to the effects of spills either by direct encounter or ingestion of contaminated seagrass. Additionally, barges, support vessels, and LNG carriers would call on the LNG terminal, increasing ship traffic within the Brownsville Ship Channel and Gulf of Mexico, resulting in increased potential for vessel strikes. However, based on the limited and transient occurrence of West Indian manatees in Texas coastal waters, the lack of suitable seagrass habitat within the Action Area, and with the implementation of the *Vessel Strike Avoidance Measures and Reporting for Mariners* and maintenance of a SOPEP on each LNG carrier, the likelihood of construction or operation of the Project impacting the manatee is negligible. Therefore, we conclude that the Project *is not likely to adversely affect* the West Indian manatee. The FWS concurred with this determination in a letter dated February 8, 2019.

**Impacts on Listed Sea Turtles.** The Project would be within the range of the federally threatened green and loggerhead sea turtles and the federally endangered hawksbill, Kemp's ridley, and leatherback sea turtles.

Based on the results of the effects analysis, we expect the Project could directly affect sea turtles as a result of dredging, pile driving, and LNG carrier transit. In addition, we expect that Project-related noise, lighting, and human activity could result in disturbance and/or displacement of sea turtles. However, given the rarity of sea turtles to be present within the Project Site as well as the implementation of avoidance and minimization measures both during Project construction and operation of the LNG carriers, we conclude that the Project *is not likely to adversely affect* the listed sea turtles while in the marine environment. Further, based on habitat present at the Project Site, as well as known nesting locations for these species, we conclude that the Project would have *no effect* on nesting sea turtles.

Consultations with NMFS also indicated that there is potential for vessels to divide floating *Sargassum* designated as critical habitat for loggerhead sea turtles in the Gulf of Mexico; however, this would not affect the primary constituent elements (Designated Critical Habitat Unit LOGG-S-02). Further, given the temporary nature of potential damage and maintenance of a SOPEP, vessel transit through designated critical habitat is expected to have negligible impacts on *Sargassum* habitat. Therefore, we conclude that the Project would result in *no adverse modification of designated critical habitat* for the loggerhead sea turtle.

<u>Impacts on Listed Plant Species.</u> The Project would be within potentially suitable habitat for the federally endangered South Texas ambrosia and Texas ayenia.

Based on the results of the effects analysis, if present within the Project Site, we expect the listed plant species could be affected by clearing associated with construction activities, stormwater discharges, and spills or leaks of hazardous materials. Species-specific surveys were conducted for the South Texas ambrosia and the Texas ayenia during the species' flowering season. Neither of the listed plant species were documented during the survey efforts. Therefore, we conclude that the Project would result in *no effect* on the listed plant species.

# **1.0 INTRODUCTION**

#### 1.1 PURPOSE OF THE BIOLOGICAL ASSESSMENT

The purpose of this Biological Assessment (BA) is to evaluate the effects of construction and operation of the proposed Texas LNG Project (Project) on federally listed species protected under the Endangered Species Act (ESA). Texas LNG Brownsville, LLC (Texas LNG) is seeking authorization from the Federal Energy Regulatory Commission (FERC or Commission) authorizing Texas LNG to site, construct, and operate facilities necessary to liquefy natural gas at a proposed site located on the Brownsville Ship Channel in Cameron County, Texas.

The FERC is the lead federal agency responsible for implementation of the National Environmental Policy Act (NEPA) review. We prepared the Environmental Impact Statement (EIS) for the Texas LNG Project in cooperation with the Department of Energy (DOE), United States Coast Guard (Coast Guard), United States Army Corps of Engineers (COE), United States Department of Transportation's (DOT) Pipeline and Hazardous Materials Safety Administration (PHMSA), United States Fish and Wildlife Service (FWS), United States Environmental Protection Agency (EPA), National Park Service (NPS), National Marine Fisheries Service (NMFS), and Federal Aviation Administration as the "cooperating agencies" under NEPA. Cooperating agencies have jurisdiction by law or provide special expertise with respect to environmental impacts involved with a proposal. The final EIS includes a general summary of this BA and presents our findings of effects for each federally listed species that may be affected by the Project.

Federal action agencies are required to consult with the FWS and/or the NMFS to determine whether federally listed threatened or endangered species or designated critical habitat are found in the vicinity of the proposed project, and to determine the proposed action's potential effects on those species or critical habitats. For actions involving major construction activities with the potential to affect listed species or designated critical habitat, the federal agency must prepare its BA for those species that may be affected. FERC must submit its BA to the FWS and/or NMFS and, if it is determined that the action would be likely to adversely affect the listed species, the federal agency must submit a request for formal consultation to comply with Section 7 of the ESA. In response, the FWS and/or NMFS would issue a Biological Opinion as to whether or not the federal action would likely jeopardize the continued existence of a listed species, or result in the destruction or adverse modification of designated critical habitat. Only after a determination is made that the Project would not adversely modify designated critical habitat in consideration of all efforts to avoid, minimize, and mitigate potential impacts, would the other federal or federally-delegated agencies be able to proceed with issuance of a permit or other authorization to allow the Project to proceed.

We initially submitted our BA for the Project in October 2018 along with a request for concurrence with our determinations of effect for federally listed threatened and endangered species to the FWS and NMFS. We received a response from the FWS on February 8, 2019 concurring with our effect determinations for species under its jurisdiction, with the exception of the northern aplomado falcon and ocelot. This BA has been revised, as indicated by the vertical bar in the left margin, to address comments from the FWS. As of the writing of this revised BA, NMFS has not provided comments on the BA or concurred with our determinations.

The vertical line in the margin identifies text that is new or modified in this revised BA and differs materially from corresponding text in the draft BA. Changes were made to address comments from the cooperating agencies and other stakeholders on the draft BA; incorporate modifications to the project proposed by Texas LNG after publication of the draft BA; and incorporate information filed by Texas LNG in response to our recommendations in the draft BA.

#### **1.2 PROPOSED ACTION**

Texas LNG proposes to build, own, and operate a liquefied natural gas (LNG) production, storage, and export facility at a site located on the Brownsville Ship Channel in Cameron County, Texas (figure 1.2-1). As described in further detail in section 2 of this BA, the Project would be constructed on approximately 285 acres (including temporary workspace) of a 625-acre parcel of land leased from the Brownsville Navigation District (BND), with an additional 26.5 acres outside of the 625-acre parcel necessary to provide deep water access to the Brownsville Ship Channel. The Project would be located approximately 2.5 miles southwest of the Town of Port Isabel, Texas and 19 miles northeast of the City of Brownsville, Texas population center. The Project would be constructed in two phases with Phase 1 expected to begin operating in 2023. Phase 2 would only be constructed if a customer for production of LNG enters into an agreement sufficient to finance the Phase 2 construction cost. Each phase would produce approximately 2 million tonnes per annum (MTPA) of LNG for a total of 4 MTPA. Additional details regarding the Project can be found in the final EIS.

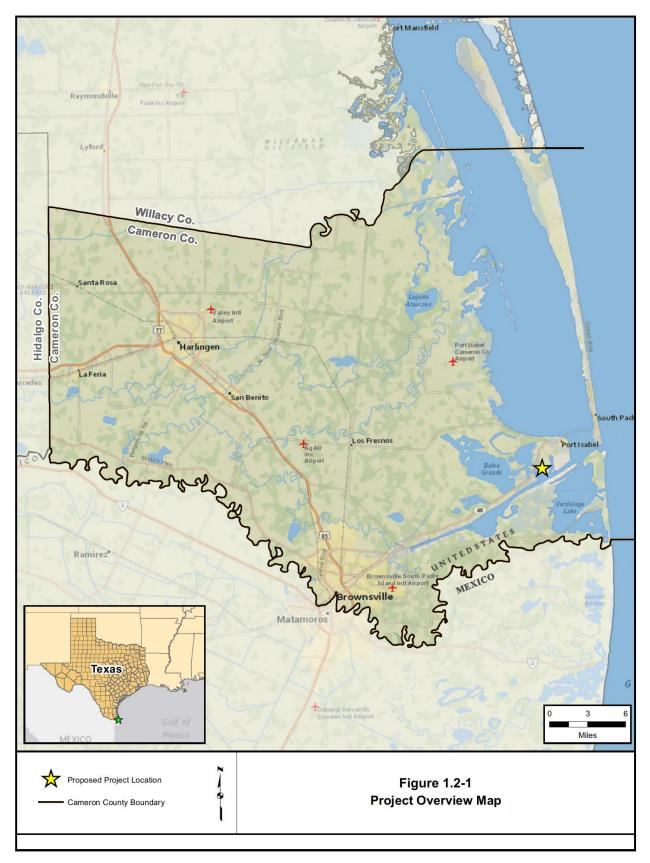
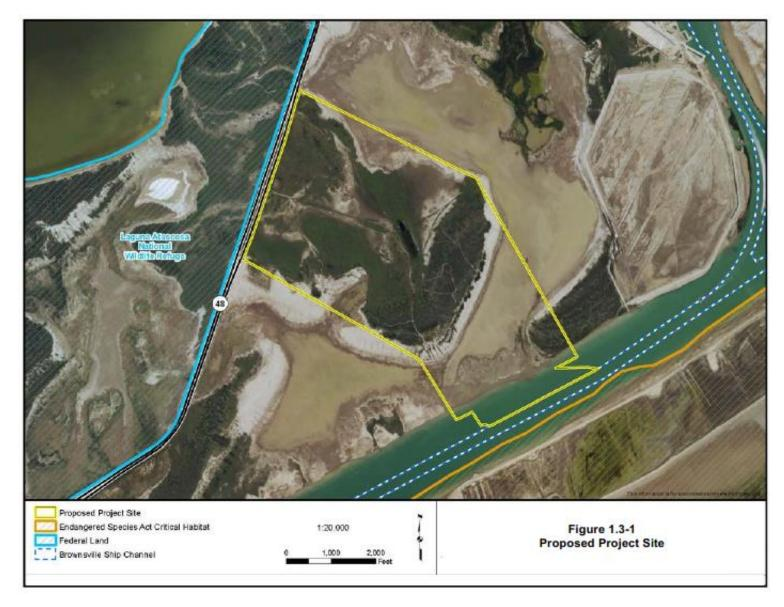


Figure 1.2-1 Project Overview Map

#### 1.3 KEY TERMS

The key terms used throughout this BA are presented below. Some terms are defined in Title 50 of the Code of Federal Regulations (CFR) Section 402.02 and some are defined in the Consultation Handbook issued by the FWS and NMFS (FWS and NMFS, 1998). Terms are grouped according to subject rather than listed alphabetically. These definitions apply only to analysis associated with Section 7 of the ESA and should not be confused with the terms when used in relation to NEPA or other environmental laws.

- Project Site. The 651.5-acre area encompassing facilities and activities related to the Texas LNG Project, including the 625-acre leased parcel and the 26.5-acre portion of the maneuvering basin within the Brownsville Ship Channel (see figure 1.3-1).
- Action Area. The Action Area (as defined in Section 7(a)(2) of the ESA) considered in this BA includes the following areas that could be directly or indirectly affected by the Project, which are depicted on figure 1.3-2:
  - Project Site (defined above).
  - Project Site Buffer. Areas beyond the footprint of the Project Site that could be affected by Project activities (e.g., resuspension and/or deposition of sediments outside of the Project Site due to construction activities, elevated noise and/or lighting levels in the vicinity of the LNG terminal). It is anticipated that elevated noise levels would extend furthest from the Project Site; therefore, the buffer includes the area where sound levels would be greater than 55 decibels on the Aweighted scale (the noise threshold adopted by FERC) during construction of the Project.
  - Vessel Transit Routes. Waterways through which barges, support vessels, and LNG carriers would transit to or from the LNG terminal, including the Brownsville Ship Channel, Intracoastal Waterway, and portions of the Gulf of Mexico within the U.S. Exclusive Economic Zone (EEZ). Although the specific vessel transit routes are unknown, vessel transit within the EEZ (up to 200 nautical miles from the Gulf Coast) was also considered part of the Action Area.
  - Dredged Material Placement Areas. Material dredged from the maneuvering basin would be placed into an offsite, existing Confined Dredge Disposal Facility, located south of the Brownsville Ship Channel. The preferred disposal site is Placement Area (PA) 5A (owned by the BND).
- Direct Effects. Effects on a listed species or its habitat that are caused by or would occur during construction and/or operation of the Project.
- Indirect Effects. Effects on a listed species or its habitat caused by or resulting from the Project that are later in time, but still reasonably certain to occur.





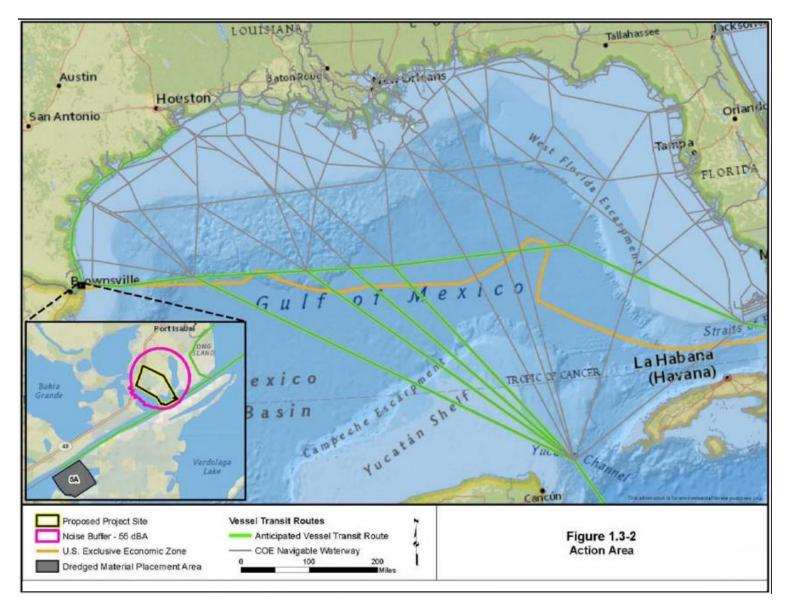


Figure 1.3-2 Act

Action Area

- Determination of Effect. Based on the analysis of potential direct and indirect effects from the Project, a determination is provided for each species and designated critical habitat. One of the following three determinations would apply for listed species (*determinations for designated critical habitat are provided in italics*):
  - No effect (*no adverse modification*). The determination that the Project would have no impacts, positive or negative, on species or designated critical habitat. Generally, this means that the species or critical habitat would not be exposed to the Project and its environmental consequences.
  - May affect, but is not likely to adversely affect (may affect, but is not likely to adversely modify critical habitat). The determination that the Project would have discountable, insignificant, or completely beneficial impacts on species or critical habitat. Discountable effects are extremely unlikely to occur. Insignificant effects relate to the size of the impact and would not reach the scale where take of a listed species occurs.<sup>2</sup> Beneficial effects are contemporaneous positive effects without any adverse effects to the species. Based on best judgment, a person would not: (1) be able to meaningfully measure, detect, or evaluate insignificant effects; or (2) expect discountable effects to occur.
  - May affect, and is likely to adversely affect (*may affect, and is likely to adversely modify critical habitat*). The determination that the Project would result in any adverse effect on species or critical habitat. In the event the overall Project would have beneficial effects on listed species or critical habitat, but is also likely to cause some adverse effects, then the Project may affect, and is likely to adversely affect the listed species.

## 1.4 AGENCY COORDINATION AND COMMUNICATION

In January 2015, Texas LNG sent a letter to the FWS notifying them of intent to participate in FERC's pre-filing process and offering the FWS the opportunity to participate. Since sending the introductory letter to the FWS, Texas LNG has engaged the FWS in early coordination regarding the Project, which included an initial meeting at the Laguna Atascosa National Wildlife Refuge (NWR), three field visits to the Project Site (in May and September 2015 and February 2016), one conference call, and several written exchanges. In addition, the FWS participated in the FERC pre-file process and preparation of the EIS as a cooperating agency. As such, FERC has similarly participated in several conference calls, site visits, and written exchanges with the FWS throughout the FERC process. Through consultations with Texas LNG, the FWS assigned the Project the Consultation Reference Number 02ETCC00-2015-TA-0369.

In April 2015, Texas LNG sent a letter to the NMFS, Protected Resources Division notifying them of the intent to participate in FERC's pre-filing process and offering the NMFS the opportunity to provide preliminary comments on the Project. Since sending the introductory letter to the NMFS, Texas LNG has engaged the NMFS in early coordination regarding the Project, which has included a conference call to discuss potential Project impacts on the sperm whale, sea turtles, and designated critical habitat for the loggerhead sea turtle. Similar to the FWS, the NMFS is a cooperating agency that participated in the FERC pre-file process and assisted in the preparation of the EIS.

As required by Section 7 of the ESA, we prepared a BA for the Project, which was provided to the FWS as part of the draft EIS and a letter requesting concurrence with our determinations of effect for

<sup>&</sup>lt;sup>2</sup> The term "take" is defined under the ESA as to harass, harm, pursue, hunt, shoot, wound, kill, trap, capture, or collect or attempt to engage in any such conduct.

federally listed species on October 25, 2018. In a letter dated February 8, 2019, the FWS concurred with our determination of *not likely to adversely affect* for all species except the ocelot and northern aplomado falcon. In this letter, as well as a letter dated December 17, 2018, the FWS indicated that the cumulative impact of the proposed Project when combined with other projects in the area, including other federal projects such as the Rio Grande LNG Project and Annova LNG Project, would result in significant cumulative impacts on the ocelot due to habitat loss. We agree. However, we note that per the FWS's March 1998 Endangered Species Consultation Handbook: Procedures for Conducting Consultation and Conference Activities Under Section 7 of the Endangered Species Act, other projects with a federal nexus are not normally considered in the cumulative impact analysis used to make an effect determination for the purposes of Section 7 consultations because they require separate consultation pursuant to section 7 of the ESA; thus we did not include these facilities in our initial BA .

Based on the significant cumulative impact conclusion, the FWS asserts that the proposed Project is *likely to adversely affect* the ocelot. In accordance with the FWS determination, we have revised our determination of effect for the ocelot to *likely to adversely affect*. Similarly, the FWS did not concur with our determination of *not likely to adversely affect* for the northern aplomado falcon; however, the FWS notes that there is a 99-year Safe Harbor Agreement that authorizes "take" on property owned by the BND. In addition, the eastern black rail was recently proposed to be listed as threatened. We have determined that the proposed Project is *not likely to jeopardize the continued existence* of the eastern black rail.

## **1.5 PROJECT SETTING**

The Project is located along the Brownsville Ship Channel, approximately 5 miles southwest of the Gulf of Mexico and approximately 19 miles northeast of the City of Brownsville, Texas population center on State Highway (SH) 48 in Cameron County, Texas (see figure 1.1-1). The Project Site (or Site), as defined in section 1.3 of this BA, is located on the north side of the Brownsville Ship Channel.

Uniformly distributed annual rainfall, along with warm and humid temperatures, allows the growing season to extend to more than 300 days per year (Texas Parks and Wildlife Department [TPWD], 2018). The Project is located entirely within the Laguna Madre Barrier Islands and Coastal Marshes Level IV Ecoregion within the larger Western Gulf Coastal Plain (Handley et al., 2007). This ecoregion is distinguished by its hypersaline lagoon system, seagrass meadows, tidal mud flats, and a narrow barrier island with a number of washover fans (Griffith et al., 2007). The lagoon system of this region is naturally hypersaline from the lack of streams draining into the area and high evaporation rates as compared to precipitation. Combined with the Laguna Madre just south in Mexico, it is one of the largest hypersaline systems in the world (Griffith et al., 2007).

The TPWD recently completed its Ecological Systems Classification Project, which describes vegetation types in support of the Texas Comprehensive Wildlife Conservation Strategy. Based upon a combination of satellite, Soil Survey Geographic Database soils data, and other parameters, as well as limited field verification, the TPWD produced a land classification distribution map and detailed descriptions of the ecological systems, or vegetative cover types present within Texas (TPWD, 2018; TPWD, 2010). The TPWD indicates that accuracy of its land classification distribution map is lower in the vicinity of the Project Site because of the wide variety of cover types and the difficulty of differentiating deciduous and evergreen shrublands remotely (TPWD, 2010). Previous field visits to the Project Site by staff from Natural Resource Group, LLC, an ERM Group Company (NRG) (representing Texas LNG) and the FWS indicated that the mapped land classifications were not accurate for the site. Therefore, a habitat assessment was conducted in October 2015, which classified and mapped vegetation communities within the Site using Ecological Systems defined by the TPWD. In addition, habitat quality was ranked from poor to high quality based on the level of human disturbance, fire suppression, and species diversity. Vegetation communities present within the Project Site include salt and brackish high tidal marsh, sea ox-eye daisy flat, tidal flat, salty prairie, loma deciduous shrublands, loma evergreen shrublands, and loma grasslands.

#### **1.6 SPECIES CONSIDERED**

Early coordination with the FWS' Corpus Christi Ecological Services Field Office and the NMFS' Protected Resources Division, as well as review of the FWS' Information, Planning, and Conservation System (IPaC System), identified a total of 18 federally listed species and two species proposed for listing, potentially present within Cameron County, Texas.<sup>3</sup> In addition, critical habitat has been designated for two species within or off the Gulf Coast of Cameron County, Texas. Table 1.6-1 provides the species status and indicates whether suitable habitat for the species is present within the Action Area.

TABLE 1.6-1 Federally Listed and Proposed Species Identified in Cameron County				
Common Name Scientific Name	Listing Status	Agency Jurisdiction	Suitable Habitat Present within the Action Area (Yes/No)	
Birds				
Northern aplomado falcon Falco femoralis septentrionalis	Endangered	FWS	Yes	
Piping plover Charadrius melodus	Threatened Designated Critical Habitat	FWS	Yes	
Red knot Calidris canutus rufa	Threatened	FWS	Yes	
Whooping crane Grus americana	Endangered	FWS	Yes	
Eastern black rail Laterallus jamaicensis jamaicensis	Proposed	FWS	Yes	
Mammals				
Gulf Coast jaguarundi Herpailurus (=felis) yagouaroundi cacomitli	Endangered	FWS	Yes	
Ocelot Leopardus (=felis) pardalis	Endangered	FWS	Yes	
Sperm whale Physeter macrophalus	Endangered	NMFS	Yes	
Fin whale Balaenoptera physalus	Endangered	NMFS	Yes	
Sei whale Balaenoptera borealis	Endangered	NMFS	Yes	
Blue whale Balaenoptera musculus	Endangered	NMFS	Yes	
Gulf of Mexico Bryde's whale Balaenoptera edeni	Proposed	NMFS	Yes	
West Indian manatee <sup>b</sup> <i>Trichechus manatus</i>	Threatened	FWS	Yes	
Reptiles				
Green sea turtle <i>Chelonia mydas</i>	Threatened	FWS/NMFS <sup>a</sup>	Yes	

<sup>&</sup>lt;sup>3</sup> The IPaC System identifies the interior least tern (*Sterna antillarum*) as a conditionally protected species within Cameron County, Texas. This species only needs to be considered for wind-related projects that are within the migratory route. Therefore, the interior least tern is omitted from further discussion in this BA.

	Federally Listed and Proposed Species Identified in Cameron County					
Common Name Scientific Name	Listing Status	Agency Jurisdiction	Suitable Habitat Present within the Action Area (Yes/No)			
Hawksbill sea turtle Eretmochelys imbricata	Endangered	FWS/NMFS <sup>a</sup>	Yes			
Kemp's ridley sea turtle <i>Lepidochelys kempii</i>	Endangered	FWS/NMFS <sup>a</sup>	Yes			
Leatherback sea turtle Dermochelys coriacea	Endangered	FWS/NMFS <sup>a</sup>	Yes			
Loggerhead sea turtle <i>Caretta caretta</i>	Threatened Designated Critical Habitat	FWS/NMFS*	Yes			
Plants						
South Texas ambrosia Ambrosia cheiranthifolia	Endangered	FWS	Yes			
Texas ayenia Ayenia limitaris	Endangered	FWS	Yes			

# 2.0 DESCRIPTION OF THE PROPOSED ACTION

This section provides a summary of the proposed Project, including description of the Project components; deepwater access to the Gulf of Mexico; land requirements; construction schedule and procedures; operations, maintenance, and safety; and an alternatives analysis.

The Project would be constructed within a 651.5-acre area, which includes a 625-acre parcel available through a long-term lease with the BND and 26.5 acres within the Brownsville Ship Channel. This area, referred to as the Project Site, is located on the north side of the Brownsville Ship Channel, approximately 5 miles southwest of the Gulf of Mexico in Cameron County, Texas. The Project Site is located 19 miles northeast of the City of Brownsville, Texas population center on SH 48 and extends for approximately 3,000 feet along the Brownsville Ship Channel. The property is located between SH 48 and the channel; the coordinates are  $26^{\circ}02'27''$  N and  $97^{\circ}13'57''$  W (see figures 1.3-1 and 1.3-2).

The Project would be constructed in two phases. Texas LNG plans to initiate construction of Phase 1 upon receipt of all required authorizations and Phase 2 would be constructed when a customer for the production enters into a long-term tolling agreement that is sufficient to support the financing of the Phase 2 construction cost. Each phase is designed to produce 2 MTPA of LNG for export. Phase 1 and Phase 2 each would include a single liquefaction train and a full containment storage tank with a capacity of approximately 210,000 cubic meters (m<sup>3</sup>) of LNG.

## 2.1 **PROJECT FACILITIES**

All of Texas LNG's proposed Project components would be sited, constructed, operated, and maintained in accordance with all applicable federal and state regulations. The following facilities, discussed in greater detail below, would be constructed as part of the Project:

- gas gate station and interconnect facility;
- pretreatment facility to remove water, carbon dioxide, hydrogen sulfide, mercury, and heavier (pentane and above);

- Liquefaction Facility consisting of two (2) liquefaction trains utilizing Air Products and Chemicals, Inc. (APCI) propane precooled mixed refrigerant (C3MR) technology and ancillary support facilities;
- two (2) approximately 210,000 m<sup>3</sup>LNG aboveground full containment LNG storage tanks with cryogenic pipeline connections to the Liquefaction Facility and berthing dock;
- LNG carrier berthing dock and recessed berthing area capable of receiving LNG carriers between approximately 130,000 m<sup>3</sup> and approximately 180,000 m<sup>3</sup> capacity;
- Materials Offloading Facility (MOF) to allow waterborne deliveries of equipment and material during construction and mooring tug boats while an LNG carrier is at berth;
- maneuvering basin extending into the Brownsville Ship Channel with deepwater access to the above referenced LNG berthing dock;
- warm wet flare, cold dry flare, spare flare, acid gas flare (all mounted on a single main flare), marine flare, and thermal oxidizer; and
- administration, control, maintenance, and warehouse buildings and related parking lots; electrical transmission line and substation, water pipeline, septic system, natural gas pipeline, and stormwater facilities/outfalls.

The proposed Project facilities are illustrated on figures 2.1-1 (aerial map) and 2.1-2 (U.S. Geological Survey 7.5-minute series topographic map).

## 2.1.1 Gas Gate Station and Interconnect Facility

The Project would receive natural gas from a non-jurisdictional intrastate natural gas pipeline at the gas gate station, which would be constructed onsite near the north central part of the Project Site (see figure 2.1-1). The gas gate station would contain pipeline equipment, a connection for a pig receiver a filter/separator, custody transfer meters, an emergency shut down valve, and a gas analyzer. The Interconnect Facility located at the LNG terminal end of the gas gate station would include a tie-in to the inlet flange of the LNG terminal meter, an emergency shutdown valve, a flange insulating kit, and a gas analyzer.

## 2.1.2 LNG Terminal

The main process components and associated support facilities of the LNG terminal include a gas pretreatment facility necessary to remove unwanted gas components from the supply gas stream, and LNG liquefaction trains using the APCI C3MR propane precooled mixed refrigerant technology, as further described below. These facilities are collectively referred to as the "LNG Terminal." The design of the LNG Terminal is based on a feed gas delivery pressure of approximately 615 pounds per square inch gauge, for both the Phase 1 and Phase 2 facility at the inlet of the gas gate station.

## 2.1.2.1 Pretreatment Process

Pipeline-quality feed gas arriving at the LNG terminal would require the removal of various constituents ahead of the liquefaction process, including mercury, carbon dioxide ( $CO_2$ ), water, and heavy hydrocarbons (pentane and heavier [C5+]). The natural gas delivered to the LNG terminal would be composed primarily of methane (between 91 and 98 percent), but would also contain other gas components; ethane, propane, butane, and other heavy end hydrocarbons (between 2 and 9 percent), in addition to small quantities of nitrogen, oxygen,  $CO_2$ , and water. Pipeline-quality natural gas typically contains very small quantities of these constituents, the presence of which has no significant effect on operational efficiency when the gas is used as an energy source for domestic, commercial, or industrial applications. However, these constituents can negatively affect liquefaction equipment when the same gas is used as feed stock for

LNG production. The pretreatment process is designed to remove a range of unwanted components from the feed gas to enable the liquefaction process to operate reliably.

The pretreatment process involves five sequential steps:

- 1. inlet facilities to remove pipeline debris (dirt, scale, dust, and oil);
- 2. treatment to remove mercury in mercury guard bed;
- 3. treatment to remove  $CO_2$  in an amine acid gas removal system;
- 4. treatment to remove water in molecular sieve dehydration vessels; and
- 5. treatment to remove heavy hydrocarbons in a heavy hydrocarbon removal system.

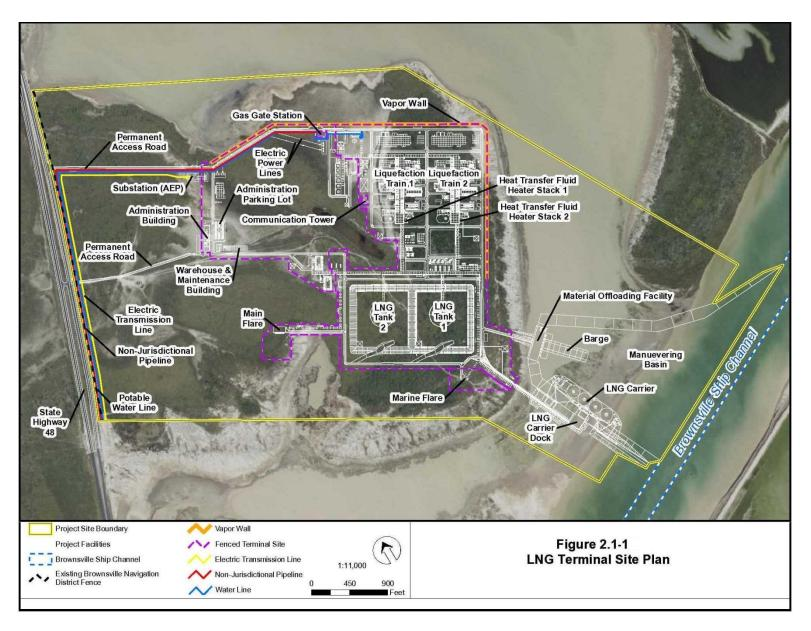
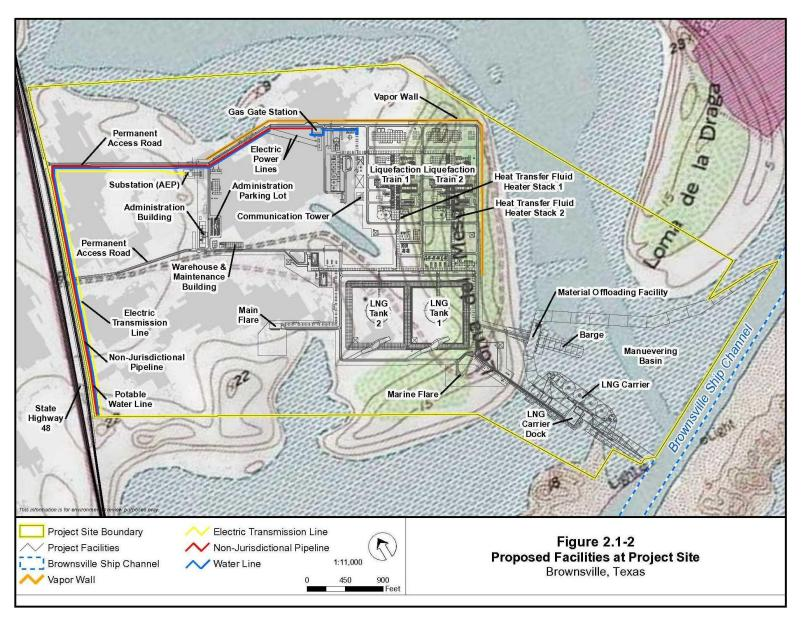


Figure 2.1-1 LNG Terminal Site Plan (Aerial Map)





## 2.1.2.2 Liquefaction

Following pretreatment and heavy hydrocarbon removal, the natural gas would be condensed into a liquid at close to atmospheric pressure by cooling it to -260 degrees Fahrenheit utilizing APCI C3MR technology. To achieve this, treated gas pressure would be boosted as necessary by an electric motor-driven residue gas compressor to achieve the necessary operating pressure at the inlet to the liquefaction system. Air-cooled heat exchangers would cool the gas to remove the heat of compression. In each liquefaction train, gas leaving the residue gas compressor would be processed to produce LNG. Once both phases of the Project are operational, the average production rate would be 4 MTPA of LNG.

## 2.1.3 LNG Storage

The LNG storage tanks would be approximately 290 feet in outer tank diameter and 190 feet in height from grade to the top of the dome roof, with a net usable capacity of approximately 210,000 m<sup>3</sup> of LNG. The tanks would be a full containment design featuring a 9 percent nickel inner tank surrounded with a reinforced concrete outer tank to contain the LNG vapors. The outer reinforced concrete container of a full containment LNG tank is capable of containing the LNG in the event that the 9 percent nickel steel inner container fails. The tanks would be placed within earthen berms that would provide additional containment in the event of a spill. The storage tanks, like all of the facilities at the LNG terminal, would be built to the requirements of the National Fire Protection Association (NFPA) Standard 59A, DOT regulations at 49 CFR Part 193, and all other applicable regulations, codes, and standards. Prior to being placed in service, the LNG storage tanks would be hydrostatically tested in accordance with the requirements of American Petroleum Institute (API) Standard 620, Q8.3. Hydrostatic testing is further discussed in section 2.4.2.2.

## 2.1.4 LNG Carrier Loading

As indicated on figures 2.1-1 and 2.1-2, the LNG carrier maneuvering basin would be recessed into the shoreline of the Brownsville Ship Channel. To create the recessed maneuvering basin and berth access from the Brownsville Ship Channel, excavation and dredging would be required. Dredge material volumes and placement is further discussed in section 2.3.2.

The LNG carrier maneuvering basin would be dredged and maintained to -43 feet mean low low water (MLLW) with a 2-foot allowable over depth to accommodate LNG carriers with capacities up to approximately 180,000 m<sup>3</sup> of LNG. The maneuvering basin would be dredged with sidewalls sloped to a 3 to 1 ratio in order to match the sidewall slope of the Brownsville Ship Channel. Portions of the slopes would be armored with riprap to prevent erosion or slumping of the slopes during operation of vessels.

The LNG carrier maneuvering basin would feature a 140-foot by 150-foot concrete jetty head platform, which would be supported on piles. The platform would support three loading arms and one vapor return arm to allow LNG transfer to berthed LNG carriers. During LNG carrier loading, LNG would be pumped from the LNG storage tank(s) to the LNG carrier berthing dock using in-tank pumps, where it would be transferred to ocean-going carriers and exported. The LNG carrier berthing dock would also include four breasting dolphins (each with 48-inch battered piles) and six mooring dolphins (each with 48-inch battered piles) and six mooring dolphins (each with 48-inch battered piles) to secure the LNG carrier while docked. The LNG carrier would be at the loading dock for approximately 24 hours depending on the size of the LNG carrier. Regardless of the size of the LNG carrier, the LNG transfer rate to the LNG carrier would not exceed 12,000 m<sup>3</sup> per hour.

Texas LNG's current projections indicate that one LNG carrier per 10 to 11 days would make port calls at the LNG terminal when operating at the completion of Phase 1 and twice that frequency at the completion of Phase 2. The actual number of port calls would depend on the export volume and the capacity

of the specific vessels. The maximum number of vessel calls per year is expected to be 74 130,000  $m^3$  ships when the facility is producing 4 MTPA of LNG.

The MOF would be designed to receive ocean going barges and larger vessels such as heavy load carriers. During construction, the MOF would be used for delivery of a portion of the materials, equipment, and modular plant components necessary for the Project via barge or other ocean-going vessels. During operation, the MOF would be maintained to import large replacement parts for ongoing facility maintenance and would serve as the tug berth while an LNG carrier is docked. The MOF would consist of a 400-foot-long and 122-foot-wide, rectangular platform. The barges and other vessels would dock along the 400-foot side, which would face the Brownsville Ship Channel.

The MOF would also support the backup seawater pumps for the firewater system. The system would be composed of five pumps with separate suction intakes. Construction of Phase 1 of the Project would include installation of two pumps, each with a maximum pumping rate of 3,000 gallons per minute using an intake approximately 12 inches in diameter. During Phase 2, three additional pumps would be installed, each with a maximum pumping rate of 4,500 gallons per minute utilizing an intake of approximately 16 inches. The intakes would include screens with mesh sizes ranging from 0.25 to 1.0 inch to prevent entrainment of fish and other aquatic life. Further, the intake pipes would be placed a minimum of 5 feet below the water surface.

During operation, LNG carriers require water for cooling of the main engine/condenser, diesel generators, and fire main auxiliary and hotel services. To do this, LNG carriers take on water from the surrounding area, transfer heat from the equipment to the water, and discharge the water back to the surrounding area. LNG carriers calling on the LNG terminal are anticipated to conduct cooling water uptakes and discharges while in the maneuvering basin. Texas LNG estimates that a 174,000 m<sup>3</sup> LNG carrier would discharge an estimated 972,500 gallons of cooling water per hour, approximately 0.1 percent of the total volume of the maneuvering basin. In addition to cooling water discharges, the LNG carrier would discharge approximately 15 million gallons of ballast water while at the LNG terminal.

The Coast Guard's ballast water management regulations (33 CFR 151.2025 and 46 CFR 162) established a standard for the allowable concentration of living organisms in ships' ballast water discharged into waters of the U.S. The Coast Guard also established engineering requirements and an approval process for ballast water treatment systems installed on ships. All ships calling on U.S. ports must either carry out open sea exchange of ballast water or ballast water treatment, in addition to fouling and sediment management. In addition, the International Maritime Organization has adopted this regulation and requires each vessel to install and operate a ballast water management system (as defined in 33 CFR 151.2026).

# 2.1.5 Buildings and Facility Roads

The LNG terminal would include separate permanent buildings for administration, control room, warehousing, and maintenance shop functions. The administration building, warehouse, and maintenance shop would be located near the center of the LNG terminal, as shown on figure 2.3-1.

Access to the LNG terminal during construction and operation would be via SH 48. Because there are no existing roads within the LNG terminal site, internal roads would be constructed, including roads providing ingress and egress routes to the LNG terminal. As shown on figure 2.3-1, the westernmost facility road would be the primary permanent road providing access to the administration area as well as the LNG facilities (e.g., liquefaction trains, LNG storage tanks, and LNG carrier berthing dock). The easternmost facility road would provide access to the utility areas on site as well as provide secondary access to the LNG facilities. Both access points would be controlled with a security gate.

#### 2.1.6 Water, Power, and Communications

Texas LNG anticipates that water supply during construction would be imported from off-site and sanitary waste would be handled by self-contained portable facilities. Water necessary for industrial processes and domestic water supply would be supplied by the BND via a water supply line. To provide potable water to the LNG terminal, the BND would install an approximately 7.4-mile-long, 6-inch-diameter potable water line from an existing potable water line near Fishing Harbor, west of the Project Site. The entirety of the potable water line would be constructed parallel to and within the construction corridor of, the intrastate natural gas pipeline, on the south side of SH 48.

Sanitary waste water would be treated by an onsite septic system. The septic system would be constructed to the requirements of the Texas Commission on Environmental Quality and Cameron County. A freshwater fire tank would be used to charge the firewater main and would be used as first response in the event firewater is needed. The firewater tank is designed to provide firewater at the design supply rate for at least two hours. A seawater firewater back-up system is also included in the design and would automatically activate on detection of a low water level in the freshwater firewater tank.

Electric power for the Project would be supplied by American Electric Power [AEP] connected to the local electric transmission grid. AEP would construct a substation within the LNG terminal (see figure 2.1-1). The main power load would be the electric motor drivers coupled to refrigeration compressors. Other primary plant electrical loads would include: in-tank LNG pumps, boil-off gas compressors and residue compressors, and the multiple fin-fan motors that would be used for air cooling of the process during liquefaction.

The telecommunications systems for the Project would include a telephone connection, internet connection, operations very high frequency radio system, marine very high frequency radio system, operation back-up communication (phone), computer network, plant telecommunications network, and closed-circuit television system. There would be an approximately 150-foot-high radio communication tower near the main control building. In addition, marine band very high frequency radios would facilitate communication with the LNG carriers.

#### 2.1.7 Ancillary Facilities

Ancillary facilities and structures at the LNG terminal would include the following:

- firewater system;
- process and marine flares (discussed in further detail below);
- flare knock-out drums
- thermal oxidizer;
- boil-of gas compressors;
- control rooms;
- heat transfer fluid heaters;
- instrument air system;
- truck loading and unloading;
- substation;
- oily water treatment unit;
- miscellaneous piping, racks, sumps, and spill containment system;

The process flares would be infrequently used for start-up, shutdown, and non-routine venting of excess pressure. The warm wet flare, cold dry flare, acid gas flare, and spare flare would all be mounted

on one, 315-foot-high structure called the main flare (see figure 2.1-1). A second 180-foot-high flare structure, the marine flare, would be located southwest of the LNG storage tanks (see figure 2.1-1).

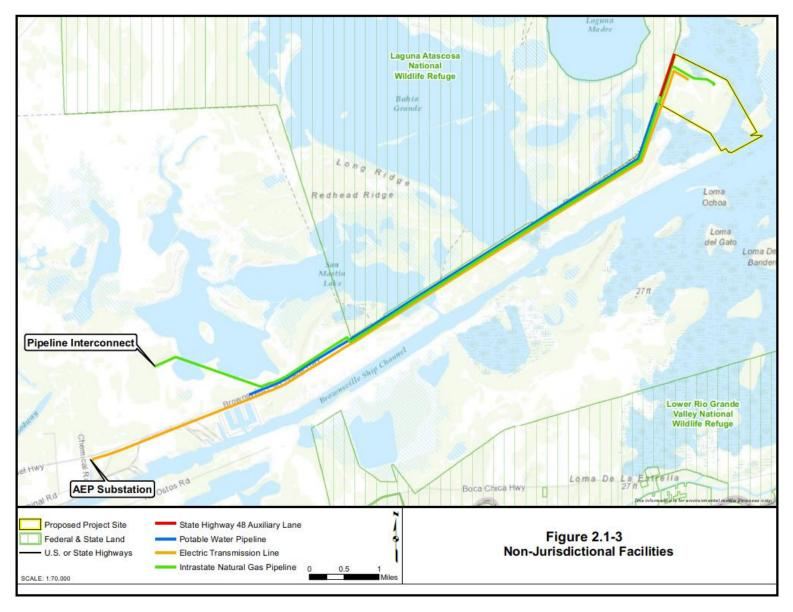
## 2.1.8 Non-Jurisdictional Facilities

Under the provisions of the Natural Gas Act, FERC is required to consider, as part of a decision to authorize FERC-jurisdictional facilities, all facilities that are directly related to a proposed project where there is sufficient federal control and responsibility to warrant environmental analysis as part of the NEPA environmental review for the proposed Project. Some proposed projects have associated facilities that do not come under the jurisdiction of the Commission. These "non-jurisdictional" facilities may be integral to the need for the proposed facilities, or they may be merely associated as minor components of the jurisdictional facilities that would be constructed and operated as a result of authorization of the proposed facilities.

The following non-jurisdictional actions were identified in association with the Project:

- construction of an intrastate natural gas pipeline from an interconnect with another intrastate natural gas pipeline (Valley Crossing Pipeline) to the Project Site;
- construction of an electric transmission line from the existing AEP Union Carbide Substation to the Project Site;
- construction of a potable water line from the BND's existing Fishing Harbor potable water line to the Project Site; and
- construction of an auxiliary lane off of SH 48 to facilitate management of traffic during construction and operation of the Project.

Because FERC has no jurisdiction over these facilities, we do not have authority to initiate consultations under Section 7 of the ESA. Nevertheless, these facilities are described below and depicted in figure 2.1-3. Non-jurisdictional facilities are also addressed in our cumulative impacts analysis in section 6.0 of this BA. Due to the proximity of the non-jurisdictional facilities to the proposed Project site, as well as the similarity of habitat, we anticipate that the same species that are listed as potentially occurring in the Project area, could occur in and around the non-jurisdictional facilities, with the exception of the marine species.





#### 2.1.8.1 Intrastate Natural Gas Pipeline

Natural gas would be delivered to the Texas LNG Project Site via a non-jurisdictional intrastate natural gas pipeline that would be constructed, owned, and operated by a third party, separate from Texas LNG. Texas LNG anticipates that the 30-inch-diameter pipeline would be approximately 10.2 miles long (1.3 miles of which would be within the Project Site) and would interconnect with the Valley Crossing Pipeline. Texas LNG also anticipates that an additional 15,000 horsepower of compression would be needed to move the incremental gas destined for Texas LNG near the Agua Dulce Hub in Kleberg County, Texas at a compressor station constructed for the Valley Crossing Pipeline. Texas LNG also estimates that an additional 50,000 horsepower compression would be needed about halfway between the Agua Dulce Hub and Brownsville. As of the writing of this BA, Texas LNG has not identified the third-party company that would be contracted to construct and operate the intrastate natural gas pipeline. Drawings of the proposed intrastate natural gas pipeline are provided in appendix H of the EIS.

Construction of the 10.2-mile-long, 30-inch-diameter intrastate natural gas pipeline would likely require a 100-foot-wide construction right-of-way and would be primarily collocated with other non-jurisdictional facilities associated with the proposed Project, and just south of SH 48. The pipeline would then deviate to the northwest near the Brownsville Fishing Harbor for approximately 1.5 miles, traversing just west of San Martin Lake before turning southwest to connect with the Valley Crossing Pipeline. Construction of the intrastate natural gas pipeline would impact an estimated 108.3 acres outside of the Project Site, including 56.3 acres of wetland impacts. In addition, the intrastate natural gas pipeline would cross a portion of San Martin Lake as well as one other waterbody.

Texas LNG anticipates that construction on the intrastate natural gas pipeline would take three months to complete and would be in-service by the proposed LNG terminal in-service date of 2023. The Railroad Commission of Texas is the lead state agency for permitting construction and operation of intrastate oil and gas facilities. In addition to required Railroad Commission of Texas permits, the third-party company selected to construct and operate the intrastate natural gas pipeline would be required to obtain all other applicable permits including those pertaining to the Clean Water Act, threatened and endangered species, cultural resources, and impacts on state or federal lands.

## 2.1.8.2 Electric Transmission Line

To provide electrical power to the LNG terminal, AEP would install a new, approximately 11-milelong electric transmission line from the existing AEP Union Carbide Substation west of the Project site and south of SH 48. Each phase of the Project would require at least 120 megawatts of power; therefore, following the completion of Phase 2, a 240 megawatts electric transmission line would be necessary to provide power to the LNG terminal. The new transmission line would be placed on single pole structures within a 100-foot-wide permanent right-of-way that would be constructed primarily adjacent to SH 48. Each pole structure would require construction workspace measuring 100 feet by 400 feet and would be spaced every 500 to 1,000 feet.

Impacts associated with the electric transmission line would primarily result from the placement of the pole structures and the clearing of trees and shrubs along the right-of-way. The electric transmission line right-of-way would impact approximately 120.6 acres outside of the Project site, including 48.3 acres of wetlands. Additionally, the electric transmission line would cross four waterbodies, including the coastline.

Siting of the electric transmission line would be regulated by the Public Utilities Commission of Texas (PUCT). AEP would submit an application to the PUCT for a Certificate of Convenience and Necessity to construct, own, operate, and maintain the electric transmission line. AEP would conduct the

necessary consultations and obtain applicable permits and approvals for the electric transmission line including Clean Water Act authorization, threatened and endangered species consultations, and cultural resources consultations. AEP expects to begin construction of the new electric transmission line in 2019.

## 2.1.8.3 Potable Water Line

To provide potable water to the LNG terminal, the BND would install an approximately 7.4-milelong, 6-inch-diameter potable water line from an existing potable water line near Fishing Harbor, west of the Project site. The entirety of the potable water line would be constructed parallel to and within the construction corridor of the intrastate natural gas pipeline on the south side of SH 48. Texas LNG anticipates that the potable water line would be installed concurrently with the intrastate natural gas pipeline. The Port of Brownsville would own, operate, and maintain the potable water line as part of its existing water distribution system. Because the water line would be constructed within the anticipated 50foot-wide permanent easement for the intrastate natural gas pipeline and construction would be concurrent, no additional environmental impacts to those already discussed for the intrastate natural gas pipeline would occur as a result of the construction and operation of the potable water line.

Similar to the electric transmission line, the potable water line would be subject to the jurisdiction of the PUCT and the BND would be required to obtain a Certificate of Convenience and Necessity from the PUCT, in addition to all other applicable permits and approvals. According to Texas LNG, the potable water line would begin construction concurrent with the intrastate natural gas pipeline.

# 2.1.8.4 State Highway 48 Auxiliary Lane

Texas LNG commissioned a traffic impact analysis to determine potential Project-related impacts on road use and traffic on SH 48. The traffic impact analysis also provided recommendations for highway improvement, based on current and anticipated vehicular volumes. Those recommendations included the following modifications:

- An auxiliary lane with deceleration, storage, and taper on the SH 48 northbound approach to the main driveway at the Project site. The auxiliary lane would be 6 feet-wide, and would consist of a 150-foot taper, 830 feet of deceleration length, and 100 feet of storage area.
- The auxiliary lane would be continued to approximately 1,100 feet north of the northern proposed driveway to provide for acceleration of vehicles exiting the Project site.

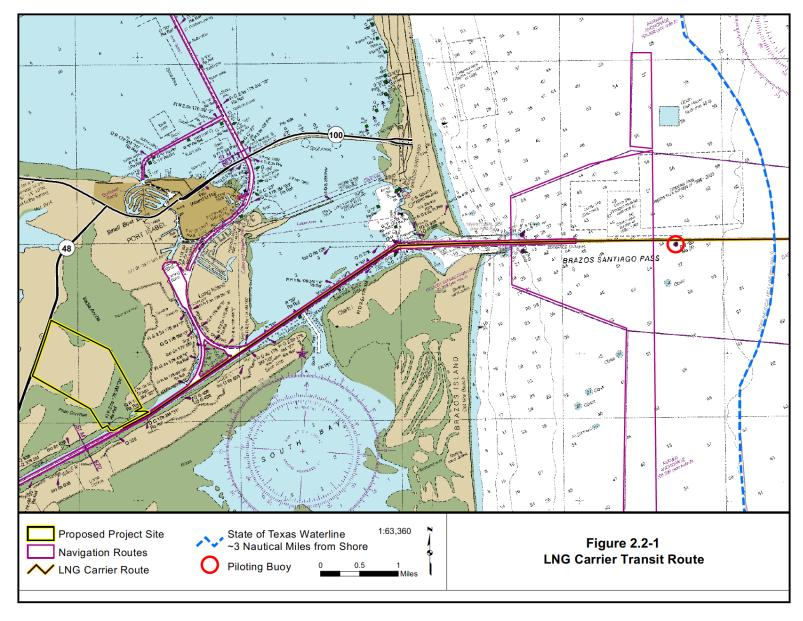
Texas LNG would construct, own, and operate the auxiliary lane on SH 48 in coordination with Texas Department of Transportation (TXDOT). Construction of the auxiliary lane would impact approximately 0.5 acre of previously disturbed areas within the existing road easement. Texas LNG would obtain a Permit to Construct Access Driveway Facilities on Highway Right-of-Way from TXDOT prior to initiating construction activities. Construction of the SH 48 auxiliary lane is anticipated to begin and be completed in 2019.

# 2.2 DEEPWATER ACCESS TO THE GULF OF MEXICO

LNG carriers would access the LNG terminal from the Gulf of Mexico through the Brownsville Ship Channel. The Brownsville Ship Channel is currently maintained to a depth of 42 feet MLLW and width of 250 feet. The channel is essentially a straight waterway with no bridges or other air-draft obstructions for its entire 19-mile length. Due to its width, the channel is operated for single-lane, one-way traffic, with vessel traffic managed by the BND.

In a letter dated February 16, 2015, Texas LNG submitted its Letter of Intent and preliminary Waterway Suitability Assessment (WSA) to the Coast Guard as required by 33 CFR 127.007. The Coast Guard requested additional information and a follow-on WSA was submitted by Texas LNG February 25, 2016. In a letter dated February 14, 2018, the Coast Guard issued the LOR for the Project, which stated that the Brownsville Ship Channel is considered suitable for LNG marine traffic in accordance with the guidance in the Coast Guard Navigation and Vessel Inspection Circular 01-2011.

Federal and state statutes require that all large commercial vessels be directed and controlled by a licensed marine pilot while underway in the navigable waters of the U.S. The LNG carriers would navigate from their point of origin to the pilot station near the sea buoy just outside the jetties protecting the entrance to the Brownsville Ship Channel. A pilot from the Brazos Santiago Pilots Association would navigate the LNG carrier from the sea buoy, through the Brazos Santiago Pass, into the Brownsville Ship Channel. When an LNG carrier enters the Brownsville Ship Channel, the Coast Guard would establish a safety zone around the vessel. As a safety and security precaution, no vessels are allowed to meet, cross, or overtake LNG carriers in transit or otherwise enter the security zone without the express permission of the Coast Guard. At its discretion, the Coast Guard may elect to provide escort to boats during LNG carrier transits to enforce the moving security zone. Figure 2.2-1 identifies the LNG carrier route between the Gulf of Mexico and the LNG terminal.





LNG carriers calling on the LNG terminal would utilize the maneuvering basin so that while moored at the LNG carrier berthing dock, the LNG carrier bow would be facing toward the channel. The Project would be designed to accommodate LNG carriers with capacities of up to 180,000 m<sup>3</sup>. These design vessels have a draft of approximately 39 feet when loaded with LNG, maximum beam of 165 feet, and length of approximately 1,000 feet. Three tractor tugs would be required to turn the LNG carrier and maneuver it to berth. After the LNG carrier is berthed, at least one of the tugs would remain nearby at the MOF.

# 2.3 LAND REQUIRMENTS

# 2.3.1 Project Facilities

The LNG terminal would be constructed on a 625-acre parcel owned by the BND, with an additional 26.5 acres necessary outside of the parcel to allow for deep water access to the Brownsville Ship Channel (collectively referred to as the Project Site) (see figure 2.3-1). In total, construction of the Project would require 311.5 acres, with 282.0 acres permanently maintained for operation of the LNG terminal (referred to herein as the Project footprint). The remaining 340.0 acres of the Project Site would be undisturbed, although approximately 36 acres (including approximately 7 acres of temporary workspace) would be enclosed within the Project fence (see figure 2.1-1). In addition to the land requirements at the Project Site, Texas LNG would utilize the existing 704-acre placement area 5A (PA 5A) for disposal of dredge material associated with construction of the Project, as further discussed in section 2.3.2. Land requirements for the Project are summarized in table 2.3-1.

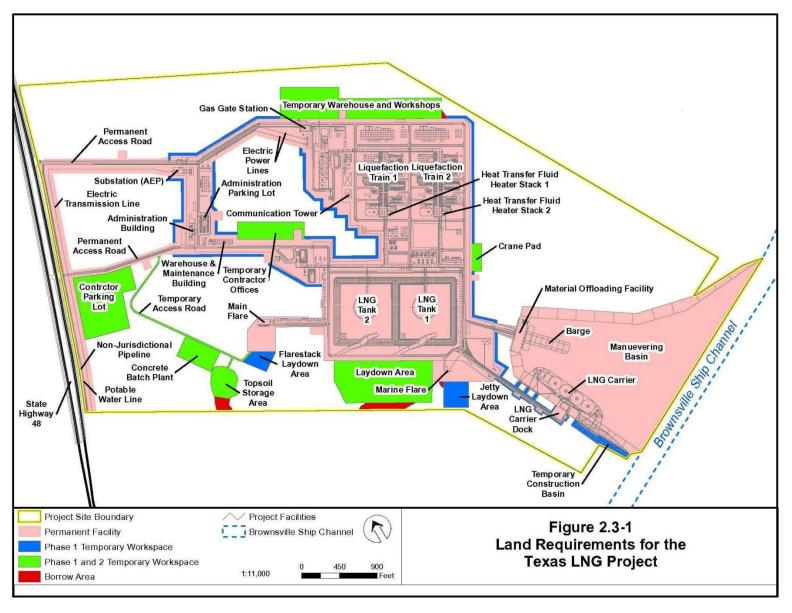


Figure 2.3-1 Land Requirements

acility	Land Required for Construction (acres)	Land Required for Operation (acres)	
PERMANENT FACILITIES			
Liquefaction Process Area and LNG Storage Tanks <sup>a</sup>	156.6	156.6	
Maneuvering Basin <sup>b</sup>	72.0	72.0	
LNG Carrier Berthing Dock	1.5	1.5	
Permanent Access Road	6.7	6.7	
Non-jurisdictional Facilities within the Project Site $^{\circ}$	11.4	11.4	
Permanent Facilities Subtotal	248.2	248.2	
EMPORARY WORKSPACE AND LAYDOWN AREAS d			
Phase 1 Temporary Workspace			
Temporary Construction Basin	1.5	0.0	
Jetty and Flarestack Laydown Areas	3.4	0.2	
LNG Carrier Berthing Dock	1.0	0.0	
Site Preparation Temporary Workspace	9.0	0.0	
Borrow Areas	2.0	2.0	
Phase I Temporary Workspace Subtotal	16.9	2.2	
Phase 1 and 2 Temporary Workspace			
Concrete Batch Plant	2.7	0.0	
Warehouse and Workshops	12.8	12.8	
Laydown Areas	12.9	12.9	
Contractor Offices	3.5	3.5	
Contractor Parking Lot	10.0	0.0	
Crane Pad	1.0	0.0	
Topsoil Storage Area	2.4	2.4	
Temporary Access Road	1.1	0.0	
Phase I and 2 Temporary Workspace Subtotal	46.4	31.6	
PROJECT SITE TOTAL	311.5	282.0	
DREDGE MATERIAL PLACEMENT AREA			
PA 5A	704.0	704.0	

not limited to the administration building, gas gate station, utility substation, and communication tower.

<sup>b</sup> Includes the acreage associated with the MOF.

<sup>c</sup> Includes the portions of the non-jurisdictional natural gas pipeline, electric transmission line, and potable water line located within the Project Site.

<sup>d</sup> Impacts presented in the "Operation" column under "Temporary Workspace and Laydown Areas" represent areas used for construction in which contours would not be restored. Following construction in these areas, all temporary buildings and equipment would be removed and the area would be revegetated; however, contours would not be restored, resulting in a permanent impact.

#### 2.3.2 Dredge Material Placement

Texas LNG plans to utilize the existing dredge material PA 5A located approximately 4 miles southwest of the Project Site on the south side of the Brownsville Ship Channel for disposal of dredge material (see figure 2.3-2). As depicted in figure 2.3-2, Texas LNG would utilize an existing road to access PA 5A. Texas LNG has not proposed any modifications or improvements to this road; therefore, no direct impacts as a result of the road usage are anticipated. Additionally, Texas LNG anticipates using up to 10 percent of the estimated 3.9 million cubic yards of dredge material as general site fill, accounting for about a third of the estimated 1.22 million cubic yards of imported fill required for the site. PA 5A is an existing confined dredge material disposal facility owned by the BND and operated under an easement agreement by the COE.

The berms surrounding PA 5A are currently 9 feet North American Vertical Datum of 1988 (NAVD 88).<sup>4</sup> Texas LNG estimates that in order to contain the dredge material from the Project, the berms would need to be raised by 5 feet to a total of 14 feet NAVD 88. Texas LNG would raise the berms by excavating existing materials from within the placement area for placement on top of the existing berms; therefore, the overall footprint of PA 5A would remain unchanged (see figure 2.3-2).

<sup>&</sup>lt;sup>4</sup> A vertical datum is an elevation of "0 feet" that is used as a reference point so that heights of other points can be assigned using a consistent system of measurement. NAVD 88 is the official vertical datum for the conterminous United States and Alaska (National Geodetic Survey, 2014).



Figure 2.3-2 Dredge Placen

## 2.4 CONSTRUCTION SCHEDULE AND PROCEDURES

### 2.4.1 Construction Schedule

Texas LNG plans to begin construction of Phase 1 of the Project in 2019 and begin production in 2023. Phase 2 construction schedule would be dependent upon future customer needs; however, Phase 2 construction is anticipated to take 43 months and could begin as soon as 18 months after the start of Phase 1 construction.

## 2.4.2 Construction Procedures

## 2.4.2.1 Environmental Compliance, Training, and Inspection

All facilities would be designed, installed, tested, operated, and maintained in accordance with applicable laws, regulations, and standards that are intended to prevent facility accidents and failures, ensure public safety, and protect the environment. Texas LNG plans to utilize a Project-specific Environmental Construction Plan (ECP) (see appendix B of the final EIS). The ECP details the measures that would be implemented during construction by Texas LNG and/or its contractor to minimize environmental impacts.

During construction, the potential exists for spills of hazardous materials, such as hydraulic fluid and diesel fuel for equipment and vehicles. To address these concerns, Texas LNG has developed and would adhere to a Spill Prevention and Response Plan (SPRP) during construction of the facility. Texas LNG would also prepare a Spill Prevention, Containment, and Countermeasure Plan, as consistent with applicable regulations and permit requirements prior to operation of the facility.

Due to the ground disturbance, the increase in impervious surface, and changes in topography resulting from construction of the Project, there is potential for increased stormwater runoff from the Project Site during construction and operation of the Project to carry unconfined debris or materials into adjacent portions of the Action Area. In accordance with the Construction General Permit (to be issued by the EPA, Texas LNG would implement its Stormwater Pollution Prevention Plan (SWPPP) to minimize erosion and sediment transport during construction and restoration of the Project. Erosion control devices would be installed as necessary and maintained in accordance with the applicable permit conditions after initial clearing but before disturbance of the soil. Temporary erosion and sediment control devices would include, but are not limited to sediment barriers, storm water diversions, trench breakers, mulch, and revegetation. The goal of erosion control devices is to minimize wind and water erosion onsite, and to prevent construction-related sediment from migrating offsite into sensitive resource areas (e.g. open water, tidal flats, tidal marsh). In addition, erosion and sediment control structures would be maintained at all times as required in the Project construction documents and as required by applicable permits.

For purposes of quality assurance and to support regulatory compliance, Texas LNG would employ at least one environmental inspector (EI) to monitor construction activities at the LNG terminal during all phases of construction, including clean-up and restoration. The responsibilities of the EI employed by Texas LNG are outlined in its Project-specific ECP (included in appendix B of the final EIS). The ECP is based on the 2013 FERC Upland Erosion Control, Revegetation, and Maintenance Plan (Plan) and Wetland and Waterbody Construction and Mitigation Procedures (Procedures),<sup>5</sup> which are a set of construction and mitigation measures developed in collaboration with other federal and state agencies and the natural gas industry to minimize the potential environmental impacts of the construction of natural gas projects, in general.

<sup>&</sup>lt;sup>5</sup> The FERC Plan and Procedures can be viewed on the FERC website at http://www.ferc.gov/industries/gas/enviro/plan.pdf and http://www.ferc.gov/industries/gas/enviro/procedures.pdf.

The EI's responsibilities would include verifying that environmental obligations, conditions, and other requirements of permits and authorizations are met. Texas LNG has requested deviations from the FERC Plan and Procedures, as described in section 4.4.3 of the final EIS. Although adequate justification has been provided for these alternative measures, Texas LNG would be required to otherwise comply with the requirements of the Plan and Procedures. The EI would inspect construction and mitigation activities to verify environmental compliance.

The EI would have authority to stop work or require other corrective action(s) to achieve environmental compliance. In addition to monitoring compliance, the EIs would assist with environmental training for Project personnel and report compliance status on the required basis as defined in the ECP. The environmental training program would be designed to ensure that all individuals receive training before beginning onsite work. Adequate training records would be maintained and refresher training provided, as necessary.

## 2.4.2.2 Project Site

## Site Preparation

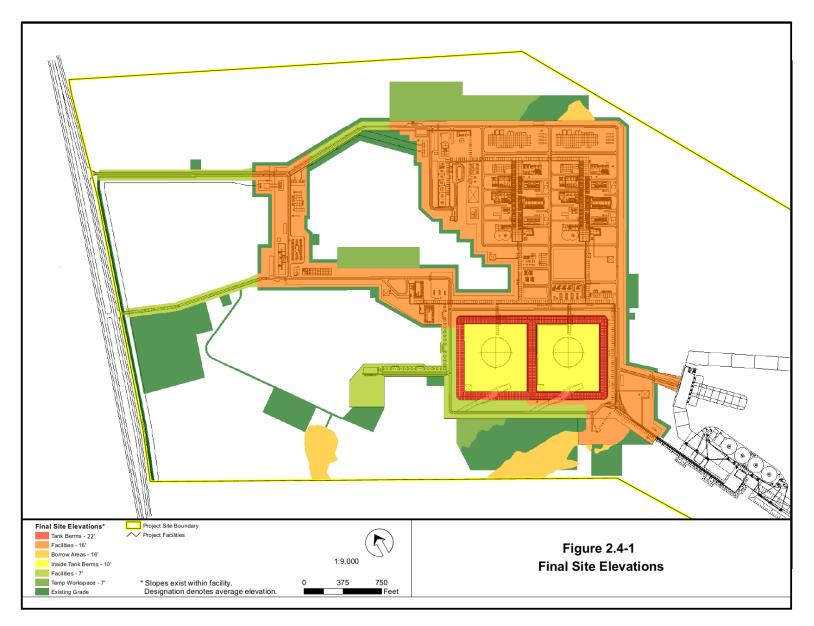
The proposed Project Site would require significant site preparation work, including clearing, grubbing, grading, soil stabilization, and filling to increase ground elevation, some of which must be performed prior to foundation development and terminal construction. Most of the LNG facility components (e.g., storage tanks, liquefaction trains) would be located on the highest portion of the site, which currently has elevations ranging between 2 and 25 feet NAVD 88. As part of the site preparation, the portion of the site on which the LNG facilities would be constructed would be modified by cut and fill activities to an elevation of 16 feet NAVD 88. The LNG storage tank area would be at an elevation of 10 feet NAVD 88, but would have secondary containment berms at 22 feet NAVD 88. Non-critical components of the LNG terminal, such as access roads, would be constructed at 7 feet NAVD 88. Figure 2.4-1 identifies the final grade of facilities located within the Project Site. Prior to grading, Texas LNG would remove topsoil from the locations where permanent facilities would be installed. Much of the topsoil located within the Project Site has limited potential for restoration due to high salinity (Natural Resources Conservation Service [NRCS], 2017). Texas LNG plans to segregate topsoil from areas within the Project workspace with the greatest potential for successful revegetation of disturbed areas following construction. Stockpiled topsoil not suitable for reuse on the site would be disposed of at an approved off-site disposal facility in compliance with local requirements.

Texas LNG estimates that 1.22 million cubic yards of fill would be required to achieve the intended elevations. Additionally, soils would require improvement and stabilization to provide a load-bearing surface suitable for construction. Commonly used stabilizers include portland cement and hydrated lime. The source of fill material to be used on site includes local commercial sources, material to be excavated from the maneuvering basin, and borrow areas located within the Project Site (see figure 2.4-1). Texas LNG would borrow from areas on site that are above 16 feet NAVD 88 and anticipates using up to 10 percent of dredge material for reuse on site. The use of dredge material for general construction is limited by structural requirements. Texas LNG has not yet completed geotechnical studies of the proposed maneuvering basin, necessary to further evaluate the extent that dredge material would be used on site. Aggregate materials such as gravel, shells, and/or crushed stone sourced from regional commercial operations on geotextile layers would be delivered to the site by truck and would be used to level and finish temporary workspace and operational areas, as necessary. Texas LNG's Noxious Weed and Invasive Plant Species Management Plan describes methods to prevent and minimize the introduction or spread of noxious weeds and invasive plant species during construction of the Project.

Temporary workspace that contains temporary workshops, contractor offices, etc. would be graded to an elevation of 7 feet NAVD 88. Temporary site roads and parking areas would be constructed at existing grade and would be stabilized and compacted for heavy load traffic. The final grade for these areas is shown on figure 2.4-1.

Grading of the site would be conducted so as to ensure efficient and environmentally protective stormwater drainage in accordance with Section 402 of the Clean Water Act. Texas LNG would slope the site to direct stormwater discharges towards perimeter outfalls through a system of ditches and filtration devices during construction to prevent high sediment loads from reaching receiving waterbodies. Stormwater controls would be installed as necessary.

During operation, stormwater from areas that do not have a potential for contamination would be conducted directly to an outfall located on the pilings on the LNG carrier loading dock. Stormwater conveyance from areas that have potential for oil contamination or amine contamination would be designed to prevent untreated stormwater from flowing to the environment. The oil-contaminated water would flow to the oily water treatment system. Areas with potential for oil contamination include oil storage tanks; areas containing compressors using lubricating oil; water from the flare knock-out drum; and water from the plant air compressor. If the stormwater is contaminated with amine, the water would drain to the amine contaminated stormwater tank, the source of the amine leak would be repaired, and the amine contaminated water would be trucked off-site by a licensed contractor and disposed of in accordance with applicable federal, state, and local regulations.





Following the cutting, filling, and soil stabilization activities described above, Texas LNG would install temporary fencing to isolate construction areas from other areas of the Project Site that would not be disturbed. The temporary site roads would generally follow the anticipated layout of the permanent facility roads and would be paved with asphalt, shell, or gravel depending on anticipated traffic loads. Texas LNG would also install any electrical, communications, and water systems needed during construction at this time.

## **Facility Foundations**

The Liquefaction Facility foundation construction would begin with the installation of piles to provide a firm base for the structures supporting the liquefaction trains. Pile specifications would be based on guidance in FERC's 2007 *Draft Seismic Design Guidelines and Data Submittal Requirements for LNG Facilities* and Section 7.2.2 of the NFPA Standard 59A.

Most structures (e.g., pretreatment equipment, liquefaction trains, LNG storage tanks) would be supported by 18-inch-square precast concrete piles; the LNG loading platform, breasting dolphins, and mooring dolphins would be supported by op-ended steel pipe piles with 42- and 48-inch diameter. The piles would be delivered to the site by barge or other ocean-going vessel, and/or truck. Pile driving activities would occur between the hours of 7:00 a.m. and 5:00 p.m. for up to 6 days per week as a worst-case scenario (pile driving would typically occur Monday through Friday, although pile driving may also occur on Saturdays). Onshore piles would be driven by impact pile drivers. Marine piles would be driven by vibratory pile drivers and finished with impact pile drivers, which may include both land-based and floating rigs. For each phase, pile driving operations would take place over approximately 13 months, but peak pile driving would occur over about 4 months. After the piles have been positioned, using pre-drilled holes and/or pile-driving, caps would be installed and the concrete pad poured.

## Liquefaction Facility

The liquefaction systems would be interconnected with the gas gate station and LNG storage tanks by buried and aboveground piping interconnects; the latter on steel-framed support racks. Pipe spools would be primarily fabricated off-site and delivered to the site by truck or barge. Pipe sections would be painted, coated, or insulated, as necessary. Coatings and insulation, if required, would be applied to welds after welds have been tested in accordance with applicable codes.

Certain larger equipment units, such as pretreatment systems and liquefaction and refrigerant compressors, would be assembled as modules in prefabrication yards. This off-site modular approach allows equipment assembly in a more controlled environment than that encountered under the on-site "stick-built" approach, facilitating final hook-up and testing. Larger modular units would be transported to the MOF, offloaded, and transported to their respective foundations. Other equipment would be shipped to the site by truck or barge. All equipment would undergo quality assurance/quality control inspection and testing at its place of origin and upon installation at the Project Site.

Once foundations have been set, work on the liquefaction trains, piping interconnects, and associated utility systems can occur within the same general timeframe, but would be coordinated such that various inter-dependent systems (e.g., electrical and instrumentation) can be installed and tested according to an appropriately sequenced schedule. After the equipment and piping has been set in place, cable systems would be installed. Ultimately, road paving, final site grading, seeding, and clean-up would be completed. Temporary construction facilities would be left in place for Phase 2 construction. After Phase 2, these temporary construction facilities would be disassembled and removed when they are no longer needed.

Prior to being placed into service, natural gas pipelines, piping, equipment and storage tanks would be tested to ensure structural integrity. The cryogenic piping would be pneumatically tested and the non-cryogenic piping would be hydrostatically tested. The LNG storage tanks would require hydrostatic testing, which would involve filling the tanks with water meeting the requirements of American Petroleum Institute 620, Q.8.3. Prior to hydrostatic testing, Texas LNG would prepare the equipment to be tested by removing accumulated construction debris, dirt, and dust, as appropriate.

Texas LNG would withdraw water from the Brownsville Ship Channel for hydrostatic testing of the LNG storage tanks and municipal water from the BND would be used for hydrostatic testing of piping and other storage tanks. Texas LNG estimates that a total of approximately 73,327,654 gallons of water would be used for hydrostatic testing. Table 2.4-1 summarizes the source and volume of water anticipated to be used for hydrostatic testing of each Project phase and component.

Phase/Project Component	Water Source	Volume of Discharge (gallons)
Phase 1		
LNG Storage Tank	Seawater <sup>a</sup>	35,405,174
Other Storage Tanks	Potable water <sup>b</sup>	1,231,723
Plant Piping	Potable water <sup>b</sup>	1,017,583
Phase 1 Subt	37,654,480	
Phase 2 Temporary Workspace		
LNG Storage Tank	Seawater <sup>a</sup>	35,405,174
Other Storage Tanks	Potable water <sup>b</sup>	73,169
Plant Piping	Potable water <sup>b</sup>	194,831
Phase 2 Subt	35,673,174	
PROJECT TOTAL		73,327,654

Seawater used for hydrostatic testing would be sourced from permanent water intake structures located on the MOF or by using temporary pumps appropriated directly from the channel. The permanent intake structures would be screened and are intended to be used as part of the back-up fire suppression system; however, they would be installed during construction of the MOF and available for use for water withdrawals for hydrostatic testing. Each pump used for water withdrawals would be capable of withdrawing water at a rate of 3,000 to 4,500 gallons per minute; however, Texas LNG anticipates a maximum rate of 3,000 gallons per minute to be utilized for withdrawals. Multiple pumps may be utilized at once to minimize the duration of withdrawal activities. Texas LNG anticipates that the total combined water withdrawal rates for hydrostatic testing would be between 6,000 and 12,000 gallons per minute.

To limit bacteria and other components that can be corrosive, chemical additives may be required during the hydrostatic test process where seawater is used. Before returning the water to the Brownsville Ship Channel, Texas LNG would filter the water to remove suspended solids and neutralize or biodegrade the chemical additives into non-hazardous materials. Texas LNG has indicated that it would seek authorization from the EPA to use additives and would provide specific additives and the intended concentrations prior to construction.

Potable water would be used to test piping and other storage tanks (i.e., not the LNG storage tanks). Small quantities of potable water (quantities that are not anticipated to reach a surface waterbody or wetland) used for hydrostatic testing may be discharged directly to the ground at a rate not to exceed 1,000 gallons per minute. Larger quantities of potable water used for hydrostatic testing would be discharged directly to the Brownsville Ship Channel or onsite, in accordance with EPA and Railroad Commission of Texas hydrostatic test discharge permits at a rate up to 10,300 gallons per minute. To minimize the potential for erosion and scour at the discharge locations, Texas LNG would use pumps, energy dissipation devices, sediment barriers, and other erosion and sediment control methods, as applicable. Refer to the Project-specific ECP in appendix B of the final EIS for additional mitigation measures to be implemented during hydrostatic testing.

## Berth/Dock/Material Offloading Facility

Approximately 1,400 feet of an abandoned, underground, 4.5-inch-diameter natural gas gathering pipeline is located parallel and adjacent to the Brownsville Ship Channel, crossing the proposed maneuvering basin. The pipeline is located within the proposed dredge footprint and would need to be removed prior to commencing dredging activities.

As discussed in further detail in section 2.1.4, excavation and dredging at the Project Site and within the Brownsville Ship Channel dredge area would be required for construction of the LNG carrier maneuvering basin. Dredging would be completed over a period of 11 months, working 7 days a week and 24 hours a day. Texas LNG expects to use a barge-mounted hydraulic cutterhead for dredging activities. Because the speed can be adjusted to match the sediment properties (e.g., stiff clay to silt), the use of hydraulic cutterhead reduces the turbidity levels associated with dredging activities. As the cutterhead cuts into the material, the hydraulic suction dredge removes the material, which is then moved through the temporary pipeline to a disposal area. Texas LNG anticipates the dredged material would be transported through the temporary pipeline to existing PA 5A.

Over time, the dredged maneuvering basin would be subject to accretion of material from the natural movement of sediments within the Brownsville Ship Channel and the surrounding area. Texas LNG estimates that the rate of accretion would be up to 100,000 cubic yards annually or 2.5 million cubic yards over 25 years. This volume equates to approximately 1 foot per year of average deposition; however, the distribution of shoaling would reduce the available underkeel clearance and would determine the frequency of maintenance dredging. Maintenance dredging would be conducted via hydraulic cutterhead dredge and dredge material would be placed in an approved placement area in accordance with all applicable authorizations from the BND and COE, as necessary. Texas LNG anticipates that maintenance dredging would be necessary every 3 to 5 years. Texas LNG would seek authorizations to conduct maintenance dredging, as needed.

During construction, Texas LNG anticipates that a portion of materials, equipment, and modular plant components would be brought to the site by barge or other ocean-going vessel. This would require development of a separate MOF to allow deliveries during construction.

During operation, the MOF would be maintained to import large replacement parts for ongoing maintenance of the facility. When an LNG carrier is docked, the tugs would remain close. While in the maneuvering basin, the tugs would tie up to the MOF. When there is no LNG carrier at the berth, the tugs would go back to the tug service provider and would not reside at the MOF. The MOF is not designed to accept deliveries from barges or other vessels while an LNG carrier is present.

### Site Drainage

During site preparation, topographic grading plans would be designed to ensure efficient and environmentally protective stormwater drainage. The Project Site would be sloped to direct discharges towards perimeter outfalls through a system of ditches and filtration devices during construction to preclude high sediment loads from reaching receiving waters. Stormwater controls (including placement of gravel or other suitable material to provide a stable, well-drained surface) would be installed.

Stormwater from areas that do not have potential for contamination would be carried directly to outfalls. Stormwater from areas that have potential for oil contamination would flow to the oily water treatment system for treatment prior to discharge. Portions of the Project Site where the topography remains unchanged would retain their natural drainage. In accordance with the Construction General Permit (to be issued by the EPA), Texas LNG would implement its SWPPP to minimize erosion and sediment transport during construction and restoration of the Project.

The design and operation of all stormwater discharge and treatment facilities would be in accordance with applicable regulations and permits, including the EPA's National Pollution Discharge Elimination System regulations under the Clean Water Act and Federal Emergency Management Agency regulations which embody the local requirements of Cameron County, Texas. Throughout construction, Texas LNG would follow the erosion and sedimentation control procedures described in its ECP and SWPPP.

# Vapor Wall

To meet safety requirements, the eastern and southern boundary of the LNG terminal would be surrounded by a 20-foot-tall vapor wall that is designed to limit the spread of hydrocarbon vapor in the unlikely event of a spill. The vapor wall would be 4,945 feet long and made from prefabricated concrete supported by 990, 40-foot-long concrete piles. Construction would commence in incremental sections from uplands in order to drive the piles into position. Crane assemblies would then lower the wall panels, which would be attached to the concrete piles.

# 2.4.3 Site Access and Traffic

The LNG terminal would be accessed from SH 48 during both construction and operation of the facility via two proposed ingress/egress routes as shown on figure 2.1-1. Permanent access roads would be constructed to an elevation of 7 feet NAVD 88 and width of 26 feet. Texas LNG would install culverts under the roads, where necessary, to maintain drainage and hydrologic connection between wetlands and tidal flats. Temporary access roads would be used during construction to provide additional access to the main flare and temporary workspace areas, including the temporary concrete batch plant (see figure 2.1-1). The temporary access road to PA 5A (see figure 2.3-2) is used by the Port of Brownsville and its contractors. Texas LNG does not anticipate that any improvements would be necessary to this road and has not proposed any improvements to date.

Texas LNG estimates that the total number of vehicles arriving and departing the facility per day during peak construction of Phase 1 and Phase 2 would be 1,220 and 1,000, respectively. During the Peak Impact Scenario, an estimated 1,454 vehicles would arrive and depart the facility per day during construction. The majority of these vehicle trips would be associated with the construction workforce, which is estimated to arrive at the Project Site prior to 7 am and depart after 5 pm, outside of peak traffic hours. During operation, Texas LNG estimates that there would be 65 vehicle trips per day during peak traffic hours.

### 2.4.4 Post-construction Revegetation and Monitoring

Implementation of the ECP during construction and post-construction monitoring at the Project Site and within the facility workspace would help ensure that ground disturbance and restoration activities are managed in an environmentally protective manner. To ensure proper functioning, Texas LNG's EI would inspect temporary erosion control devices on a regular basis and after each rainfall event of 0.5 inch or greater, as specified in the EPA's General Permit for Construction Stormwater Discharge for Construction Activities. Following completion of construction, areas that would not be paved, graveled, or occupied by aboveground facilities would be stabilized by the re-establishment of vegetative cover in accordance with the ECP. Temporary erosion control devices would be maintained until the construction workspace is successfully revegetated or otherwise stabilized. All temporary erosion and sedimentation control devices (e.g., silt fences, straw bales, matting) would be removed when vegetation is successfully established. The EI would conduct follow-up inspections of all disturbed areas, as necessary, to determine the success of revegetation. At a minimum, inspections after the first and second growing seasons would be conducted. Revegetation are similar in density and cover to adjacent undisturbed lands. Revegetation efforts would continue until revegetation is successful.

During construction, Texas LNG and its contractor would periodically monitor areas disturbed during construction of the Project to allow for early detection of weed and invasive plant infestations in accordance with its Noxious Weed and Invasive Plan Species Management Plan<sup>6</sup>. Appropriate control measures would be implemented in an attempt to minimize the spread of weeds and invasive plants.

Following construction, weeds and invasive plants would be monitored as part of Texas LNG's restoration monitoring activities and in accordance with permit requirements. Texas LNG's operations staff would monitor and treat weeds as a part of its normal operations and maintenance activities. To prevent the introduction of weeds and invasive plants to the Project Site, Texas LNG would require that all construction equipment, including timber mats, be cleaned prior to arriving on site. Texas LNG would also implement best management practices in construction areas to minimize the time that bare soil is exposed, minimizing the opportunity for weeds or invasive plants to become established. In areas to be revegetated, Texas LNG would utilize certified invasive plant and weed-free, native seed mix developed through consultation with the local NRCS. In addition, all imported fill and topsoil used in areas to be revegetated would be obtained from commercial sources and be free of weeds and invasive plants. Mulch or straw bales used for erosion control, would be similarly free of weeds and invasive plants.

## 2.5 OPERATIONS, MAINTENANCE, AND SAFETY

## 2.5.1 Operations and Maintenance

All facilities would be operated and maintained in accordance with government safety standards and regulations that are intended to ensure adequate protection for the public and to prevent facility accidents and failures including 49 CFR 193, 33 CFR 127, NFPA 59A, Executive Order 10173, and the Railroad Commission of Texas Chapter 14, *Regulations for Liquefied Natural Gas*. Operating procedures for the facility would be prepared after the final design is completed.

Comprehensive training would be provided to ensure that all facility personnel are familiar with the fundamental science, safety procedures, operating procedures, and maintenance procedures utilized at the LNG terminal. The training program would be conducted by professional instructors with expertise in

<sup>&</sup>lt;sup>6</sup> The Noxious Weed and Invasive Plant Plan is publicly available on the FERC's website under Docket No. CP16-116-000 (Accession Number 20160331-5064).

their particular area of responsibility. The training program would include testing to demonstrate that the personnel are competent to perform their assigned duties. These procedures would address safe start-up, shutdown, cool down, purging, upset response, and routine operation and monitoring. A process training simulator would be developed to train operators. During emergency response training, coordination with and involvement of appropriate local emergency responders would be undertaken to ensure effective integration with local communication and emergency response systems.

## 2.5.2 Safety

The Project would contain many complementary layers of safety, hazard prevention, and mitigation systems and controls. These layers, as described below, include: 1) primary containment of the LNG; 2) secondary containment in the event of a leak; 3) control systems, operational integrity and protocols, operator knowledge, training, and experience; 4) safeguard systems and separation distances; and 5) firefighting contingency planning and exercises and emergency response.

The Project has been designed to withstand a hurricane and to resume operations soon after it passes through the area. Many design features built into the facility make it possible to withstand the wind and floodwaters associated with hurricanes. The guiding design parameters for wind are found in 49 CFR §193.2067, which states that LNG facilities must be designed to withstand, without loss of structural or functional integrity, a sustained wind velocity of not less than 150 miles per hour. FERC guidance requires that LNG facilities be constructed above the 500-year flood level, which is calculated to be 15.9 feet NAVD 88 and is the Design Flood Elevation (DFE). The Liquefaction Facility, LNG storage tank berm crests, marine berth deck level, main buildings, and utilities would be constructed at an elevation above the DFE, to reasonably assure the structural and functional integrity of the facilities. Primary internal access roads, but not all roads, would also be above the DFE to ensure the movement of personnel and equipment around the Project facilities for the control of fire or during other emergencies. The Emergency Response Plan and Hurricane Preparedness would be incorporated into the Standard Operating Procedures as part of the normal response to any threat or recovery due to a hurricane, regardless of severity.

# 2.6 ALTERNATIVES ANALYSIS

Texas LNG completed an alternatives analysis that evaluated the No Action Alternative as well as the following focus areas: Energy Source Alternatives; System Alternatives; Location, Site, and Facility Alternatives; Process Alternatives; Site Layout Alternatives; and Dredged Material Placement Alternatives. The alternatives analysis is discussed in further detail in section 3.0 of the Environmental Impact Statement. The following sections provide an overview of that detailed assessment.

# 2.6.1 No Action Alternative

The No Action Alternative would result in the Project not being constructed. This would not meet the Project purpose, which is to convert domestically produced natural gas to LNG for storage and export.

This alternative was eliminated from further consideration, as it does not meet the purpose of the Project.

# 2.6.2 System Alternatives

System alternatives are alternatives to the Project that would make use of other existing or proposed LNG production, storage, and export systems, with or without modifications, to meet the Project purpose. Texas LNG identified proposed and planned LNG export projects in the vicinity of the Project and the Gulf Coast region, including proposed expansions at existing LNG terminals to determine if the LNG production

rate of the Project (i.e., 4 MTPA of LNG for export) could be accommodated within one of those systems. Collectively, projects at 16 existing, proposed, or planned LNG terminals were reviewed for the purposes of that study (see final EIS) and determined not to be viable system alternatives. In general, those projects have already been approved to export to FTA and/or Non-FTA countries. To accommodate the additional volume approved by the DOE for Texas LNG to export to FTA countries, additional facilities similar to those of the proposed Project would be required. Any such project would require review and authorization of the additional facilities and would likely not result in a significant environmental advantage. Therefore, this system alternative was not evaluated further.

## 2.6.3 Site Alternatives

Based in part on the information provided by Texas LNG, we evaluated site alternatives in the general area of the proposed Project Site. In order to meet the stated objectives of the Texas LNG Project, we applied screening criteria to identify sites that would be reasonable and most likely to provide some environmental advantage over the proposed Project Site. The screening criteria included two tiers of site alternatives, Tier 1, were those sites located within port areas including: Calhoun Port, Port of Port Arthur, Port of Brownsville, and Port of Corpus Christi in Texas; and six various sites identified by the COE as potential alternative sites that should be assessed: Port Aransas (Harbor Island and Brown and Root), Berry Island, Navy Electromagnetic Roll Facility, Naval Station Ingleside, and the Navy Unused Site in Port of Corpus Christi (see figures 2.6-1 and 2.6-2). In addition to location, alternative onshore sites were evaluated based off the safety requirements of the FERC, Coast Guard, and the DOT. In addition to safety requirements, we also evaluated the overall area to determine the optimum location for siting an LNG facility based upon size and configuration requirements. The screening included the following criteria:

- <u>Land Availability</u> Siting an LNG facility requires a suitable amount of land for all project components, be available to lease or purchase, and to meet safety requirements (a minimum of 300 acres for the proposed Project). The proximity to a deepwater channel was also analyzed, as water depths greater than 40 feet below mean sea level are required to allow access for LNG carriers.
- <u>Natural Gas Pipelines and Transmission Lines</u> When compared to other sites evaluated, sites located closer to natural gas sources capable of supplying natural gas for up to 25 years were considered preferable.
- <u>Population Centers/Residences</u> Sites that are not in proximity to population centers or residences were considered preferable in order to meet the regulatory requirement for LNG vapor dispersion and thermal radiation exclusion zones. In general, a distance of at least 2,000 feet was determined to be necessary.

Using the Tier 1 screening criteria described above, we evaluated ten potential development areas to determine the least environmentally damaging practicable alternative port for the Project (four port sites and six additional COE-identified sites depicted in figures 2.6-1 and 2.6-2, respectively). Based on the screening criteria, all of the sites meet the land lease/purchase availability criteria, were near deepwater channels, and near natural gas pipelines. However, only five of the ten identified areas were located at least 2,000 feet from residential areas, which removed the Bean Tract - Calhoun Port Authority, Port of Corpus Christi, Port of Port Arthur, Naval Station Ingleside, and Berry Island from further consideration. Of the ten sites, only two (with the exception of the Port of Brownsville) meet the land size requirements, Naval Station Ingleside and Navy Unused Sites; however, each of those sites were removed from consideration as one is adjacent to a residential area, and the other does not have adequate water frontage. Therefore, it was determined that the Port of Brownsville was the only area evaluated that had available land that met all of the Tier 1 siting criteria outlined above. We then used the following Tier 2, criteria to identify sites in the Port of Brownsville area that would be reasonable and most likely to provide an environmental advantage over the proposed Project Site. The screening included the following criteria:

- <u>Land Availability</u> Siting an LNG facility requires a suitable amount of land for all project components. Based on the information provided by Texas LNG it was determined that approximately 300 acres would be required for the Project. This site size would also ensure that all safety requirements are met. There would also need to be a 2,400 foot minimum length of shoreline at the site to allow construction of a recessed marine berth.
- <u>Population Centers/Residences</u> Sites that are not in proximity to population centers or residences (at least 2,000 feet away) were considered preferable in order to meet the regulatory requirement for LNG vapor dispersion and thermal radiation exclusion zones (distances for dispersion and thermal radiation exclusion zones differ based on topography).
- <u>Waterfront Access</u> In addition to the required shoreline, proximity to the Gulf of Mexico was considered preferable to allow for deepwater access for LNG carriers.
- <u>Elevation</u> Areas that are naturally elevated were preferred to minimize the required fill that would be needed to meet DFE. Due to the limited amount of dredge material that can be used as structural fill, smaller volumes of fill are considered preferable as it would limit the amount of imported fill that would be needed. The desired elevation for the LNG terminal is 16 feet NAVD 88.
- <u>Wetlands</u> Sites that do not contain wetlands (as indicated by the FWS NWI database) were considered preferable.
- <u>Endangered Species Habitat</u> Potential habitat for the threatened and endangered ocelot and jaguarundi is in the area. Sites that would result in minimal disturbance of suitable habitat and/or are located at a greater distance from the existing FWS wildlife corridor (see figure 2.6-3) were considered preferable.

Using the screening criteria described above, we evaluated three alternative sites for the LNG terminal (Alternative Sites 1, 2, and 3), in addition to the proposed site. The general locations of the three alternatives and the proposed site are shown in figure 2.6-3. While Texas LNG identified Alternative Sites 1 and 3 as potential alternative sites, they do not contain the minimum acreage necessary to be considered a feasible alternative site. Therefore, Alternative Sites 1 and 3 were removed from consideration and are not further discussed. A comparison of each alternative site to the proposed site is presented in table 2.6-1 and discussed below.

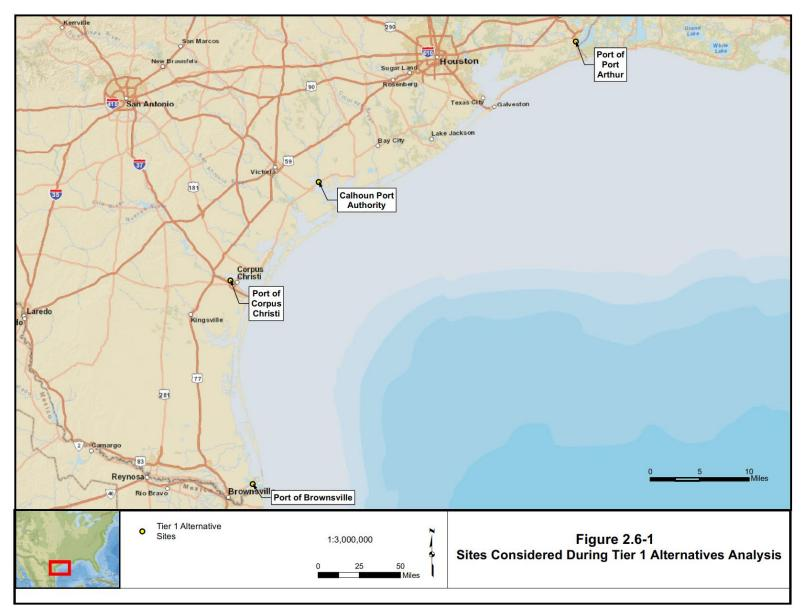


Figure 2.6-1 Sites Considered During Tier 1 Alternative Analysis

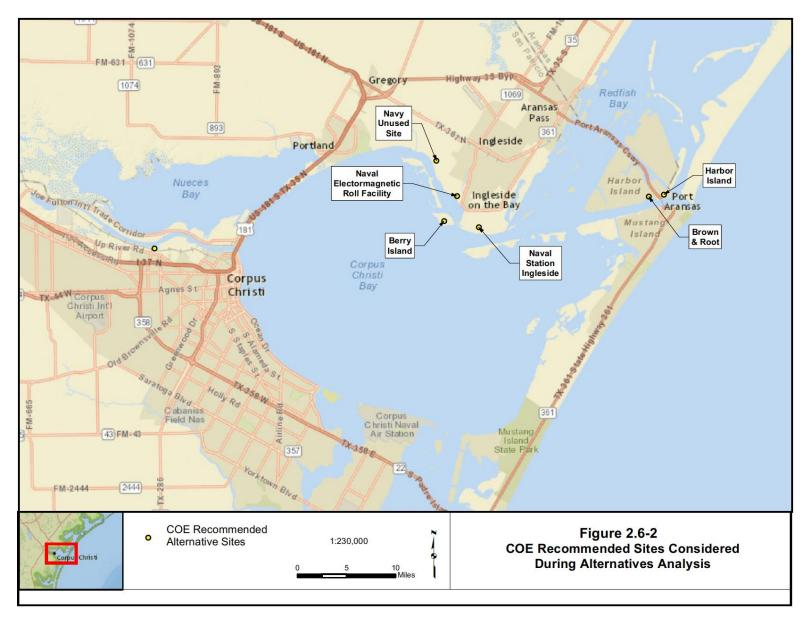






Figure 2.6-3 Sites Considered During Tier 2 Alternative Analysis

TABLE 2.6-1 Comparison of Alternative Sites for the LNG Terminal						
Site	1	2	3	4 (Proposed)		
Screening Criteria						
Available Acreage (acres)	111.5	500.0	205.0	625.0		
Approximate channel frontage (feet)	2,200	6,000	5,500	3,000		
Dredging volumes (cubic feet)	13,591,620	9,028,719	14,950,782	3,900,000		
Distance to nearest population area (miles)	5.0	2.3	5.4	1.7		
Distance from Gulf of Mexico (miles)	8.7	5.8	9.6	4.8		
Natural average elevation above sea level (feet)	+2.1	+8.0	+5.5	+13.2		
Wetlands and tidal areas (acres)	17.1	270.8	80.0	248.1		
Potential Ocelot and Jaguarundi habitat present	Yes	Yes	Yes	Yes		

#### 2.6.3.1 Proposed Site (Alternative 4)

The proposed site is approximately 625 acres and is along the Brownsville Ship Channel, approximately 5.0 miles from the Gulf of Mexico. This site has 3,000 feet of water frontage on the Brownsville Ship Channel. This location has the greatest natural average elevation above sea level and would require the least amount of fill of the alternatives considered. The proposed site would also accommodate a recessed maneuvering basin that would allow for the desired diameter for turning and a berthing dock.

The proposed site is within wetland habitat and potential ocelot and jaguarundi habitat; however, the site is proposed 3.5 miles east of the FWS and BND established wildlife corridor which connects suitable ocelot and jaguarundi habitat. This wildlife corridor is designed to allow threatened and endangered species to move between large tracts of suitable habitat (FWS, 2015a). This location would provide the recommended land area for safety of the maneuvering basin, LNG facilities, and the shortest distance to the Gulf of Mexico. While this site includes a large number of wetlands, the overall impacts from dredging and fill that would be needed for constructing the Project components (see section 4.4.2) are less than the other alternative sites.

#### 2.6.3.2 Alternative Site 2

Alternative Site 2 is adjacent to the southwestern portion of the proposed site and consists of 500 acres, with 6,000 feet of waterfront access along the Brownsville Ship Channel. The northern border of the site is SH 48, and the southern border is the Brownsville Ship Channel. Based off of FWS NWI data, over half of the site is considered tidal wetlands (approximately 270.8 acres). The location of this alternative provides adequate water frontage to accommodate LNG carriers, and provides sufficient land for development of both phases of the Project. The location would also provide enough area to accommodate the maneuvering basin and berth.

Alternative Site 2 is approximately 8.0 feet above sea level and would require more dredge material and/or imported fill to raise the site elevation than the proposed site. In addition, Alternative Site 2 would result in significantly more dredge material than the proposed site. This alternative site is approximately 2.3 miles southwest of the nearest population area. Alternative Site 2 is approximately 2.5 miles northeast of the existing FWS wildlife corridor for ocelot and jaguarundi habitat. While Alternative Site 2 would have an adequate amount of land available for construction of the LNG terminal, it would require a greater amount of fill to raise the site elevation, would require a greater amount of dredging for the turning basin, and would result in greater impacts on wetlands. Due to the reasons listed above, we do not consider Alternative Site 2 to provide a significant environmental advantage to the proposed Project.

#### 2.6.3.3 Conclusion

We conclude that the alternative sites considered do not provide a significant environmental advantage when compared to the proposed site. The proposed site, while having the most land, would require the least amount of fill material to increase the site elevation. The proposed site is located away from residences, with the closest residence located approximately 1.7 miles away. While the proposed site contains a greater amount of NWI-mapped wetlands than two of the other alternative sites considered, Texas LNG has sited its proposed facilities to minimize these impacts to less than the alternative sites (see section 3.3.1 and 4.4). The ability to configure facilities to avoid or minimize impacts would be more limited on the smaller sites considered, thus the impacts on wetlands would likely be greater than the proposed site.

#### 2.6.4 Power Generation Alternatives

Texas LNG considered using gas turbines and electric motors as drivers for the refrigeration compressors. While the use of gas turbines results in greater air impacts, additional electric transmission facilities are typically required to power electric motors. The non-jurisdictional electric transmission line that would be constructed for the Project (see section 2.1.8) would be necessary to deliver power to the LNG terminal regardless of the type of refrigeration compressors that are used. However, the use of gas turbines would result in greater operation emissions. Texas LNG ultimately decided to use electric motors because they would provide the required power and reduce air emissions compared to gas turbines at the facility. Therefore, the use of gas turbines would not provide a significant environmental advantage over the proposed electric motors.

#### 2.6.5 Flaring Systems

The use of ground flares as an alternative to the proposed elevated flares was also examined for the Project. Due to the location of the site, Texas LNG considered the prevailing winds, which for two thirds of the year, travel south to north and come off the Gulf of Mexico to travel further landward. Additionally, for a ground flare to have the proper distance from potential vapor sources, a larger area would be required. Alternatively, an elevated flare would minimize the potential for ignition of released vapor and would require less land. However, elevated flares result in greater impacts on visual resources; therefore, there would not be a significant environmental advantage to either flare system.

# 3.0 LISTED SPECIES AND DESIGNATED CRITICAL HABITATS

### 3.1 OVERVIEW OF HABITAT TYPES AND CONDITIONS IN THE PROJECT AREA

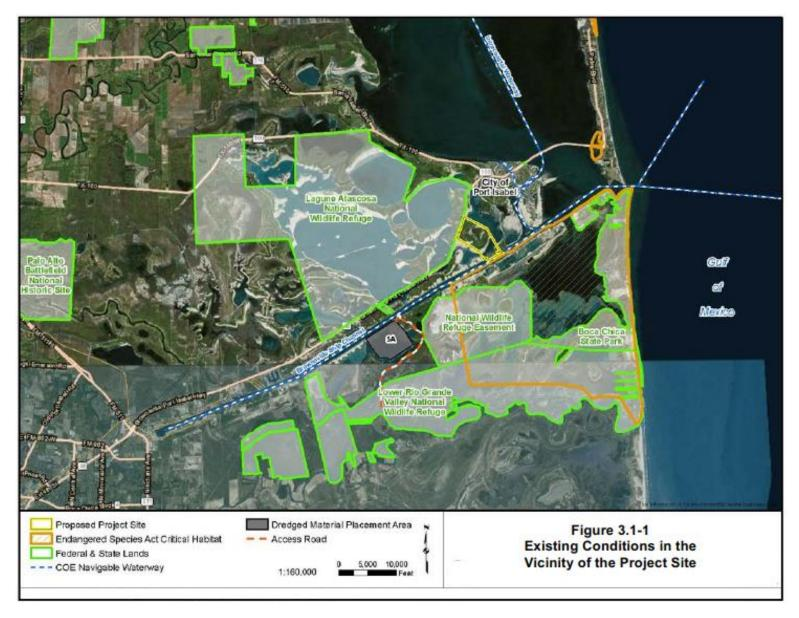
The Project facilities would be constructed within a 651.5-acre area located between SH 48 and the Brownsville Ship Channel, approximately 5 miles southwest of the Gulf of Mexico in Cameron County, Texas. The Project is located entirely within the Laguna Madre Barrier Islands and Coastal Marshes Level IV Ecoregion within the larger Western Gulf Coastal Plain. The lagoon system of this region is hypersaline from the lack of streams draining into the area, and combined with the Laguna Madre, is one of the largest hypersaline systems in the world (Griffith et al., 2007). Uniformly distributed annual rainfall of the region, along with warm and humid temperatures, allow the growing season to extend to more than 300 days per year (TPWD, 2018).

The area immediately surrounding the Project Site includes the Laguna Atascosa NWR to the north and west across SH 48, undeveloped land owned by the BND to the west, and dredged material PAs to the east and to the south across the Brownsville Ship Channel (see figure 3.1-1).<sup>7</sup> Beyond the immediate area, the City of Port Isabel is 1.7 miles east of the Project Site and a NWR leased area is approximately 1 mile south of the Site, which borders the Lower Rio Grande Valley NWR (depicted on figure 3.3-1). The Laguna Atascosa NWR and Lower Rio Grande Valley NWR are part of the FWS-managed South Texas Refuges Complex that also includes the Santa Ana NWR. This refuge complex encompasses approximately 180,000 acres and provides important habitat for many species that can only be found in the southern-most extremities of Texas.

The Brownsville Ship Channel is an artificial, man-made channel that was constructed in the 1930s to facilitate deepwater vessel access to the Port of Brownsville (Texas State Historical Association, 2018). The channel is currently maintained to a depth of 42 feet (MLLW) and width of 250 feet; however, the COE recently authorized deepening the channel to 52 feet (2014). The existing channel has no bridges or other obstructions for its entire 19-mile length, from the Gulf of Mexico, upstream to the Port of Brownsville. A series of construction projects modified the topography surrounding the channel in the 1930s and 1950s, placing dredged material along the banks of the Brownsville Ship Channel, which cut off the natural tidal flow between Bahia Grande and the Laguna Madre. Visible today are the dredged spoil banks that were deposited along the banks of the Brownsville Ship Channel, which separate it from the surrounding bays and estuaries. The spoil banks severed natural tidal flow to adjacent bays and estuaries, causing large areas of tidal mudflats and wetlands to dry up (COE, 2014).

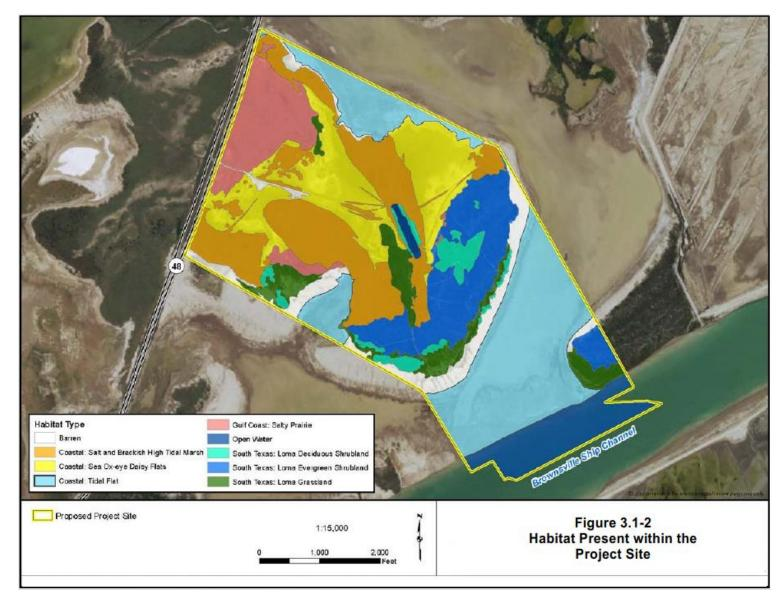
Texas LNG is currently negotiating with the COE and BND to use PA 5A as its preferred location for placement of dredged material generated by the Project. PA 5A is an existing confined PA owned by the BND and located adjacent to the Brownsville Ship Channel, about 4 miles west of the Project Site. The PA occupies 704 acres, which is filled with relic hydric soil (previously placed dredged material), which does not meet the criteria of a wetland. PA 5A is bounded to the north by the Brownsville Ship Channel and to the west, south, and east by undeveloped land, as depicted in figure 3.1-3.

<sup>&</sup>lt;sup>7</sup> Dredged material PAs south of the proposed Site, across the Brownsville Ship Channel, are within Designated Critical Habitat Unit TX-1 for the piping plover. This designated critical habitat unit is discussed in detail in section 3.3.1.2.





As described in detail in table 3.1-1, habitat types present within the Project Site were defined using the TPWD's Ecological Systems Classification Project, which describes vegetation types in support of the Texas Comprehensive Wildlife Conservation Strategy. The TPWD (2018) indicated that the accuracy of its land classification distribution map is lower in the vicinity of the Project Site and because of the wide variety of cover types and the difficulty of differentiating deciduous and evergreen shrublands remotely. Therefore, field surveys were conducted in October 2015 that included a habitat assessment, which classified and mapped nine vegetation communities, or habitats, within the Site using the Ecological Systems defined by the TPWD. In addition, habitat quality was ranked from poor to high quality based on the level of human disturbance, fire suppression, and species diversity. Table 3.1-1 summarizes these habitats and identifies the acreage occupied by each within the Project Site. Figures 3.1-2 and 3.1-3 depict the distribution and the extent of the habitats at the Project Site and PA 5A, respectfully.





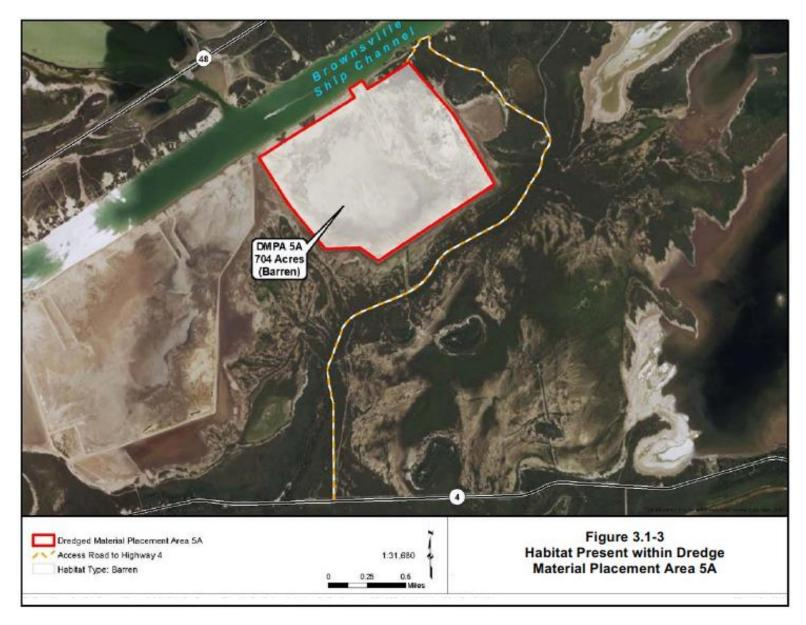




TABLE 3.1-1 Texas LNG Project						
Texas LNG Project Habitat Types Documented within the Project Site						
Habitat Type	Acreage	Quality	Habitat Description			
Barren	743.8 <sup>a</sup>	Poor to Moderate	Barren habitat includes the windblown unvegetated slopes of the lomas on the Project Site as well as areas that have been cleared and not revegetated previously. Barren areas are either of poor quality (continuous disturbance) or of moderate quality (undisturbed but little value to wildlife).			
Coastal						
Tidal Flat	164.4	Moderate	Tidal flats are unvegetated mud flats that are frequently inundated by water. Inundation events may be caused by tides or rain events. Within the Project Site, these areas are of moderate quality with evidence of a reduced hydrologic connection to tides.			
Salt and Brackish High Tidal Marsh	119.6	Moderate	Salt and brackish high tidal marsh consists of large areas dominated almost exclusively by cordgrass ( <i>Spartina</i> spp.). Within the Project Site, these areas are not currently connected to high tides, but may be occasionally flooded by storm and other rain events. There is some encroachment of woody species that may suggest an altered hydrologic connection to tides and fire suppression.			
Sea Ox-eye Daisy Flats	98.5	Moderate	Sea ox-eye daisy flats consist of large areas dominated by sea ox-eye daisies ( <i>Borrichia frutescens</i> ) with glasswort ( <i>Salicornia bigelovii</i> ) and annual seepweed ( <i>Suaeda linearisI</i> ) throughout. Sea ox-eye daisy flats within the Project Site are of moderate quality due to changes to the hydrologic connection to tides and some ditching that presumably drains water from the habitats.			
Gulf Coast						
Salty Prairie	51.1	Moderate	Salty prairie contains dense stands of cordgrass with areas of other grasses such as switchgrass ( <i>Panicum virgatum</i> ), shoregrass ( <i>Monanthochloe</i> <i>littoralis</i> ), and bushy bluestem ( <i>Andropogon glomeratus</i> ) in areas with higher elevation. This community dominates the western third of the Project Site. Shrub encroachment is common throughout the salty prairie, with honey mesquite ( <i>Prosopis glandulosa</i> ), Spanish dagger ( <i>Yucca teculeana</i> ), and screwbean mesquite ( <i>Prosopis pubescens</i> ) dominating the shrub layer. Salty prairie habitats at the Project Site are of moderate quality due to the encroachment of woody species.			
Open Water	45.7	Moderate	Open water habitat within the Project Site includes the Brownsville Ship channel and one pond. The pond is not a natural waterbody and is of moderate quality.			
South Texas						
Loma Evergreen Shrubland	73.3	High	Loma evergreen shrubland is composed mainly of dense, relatively short thornscrub with areas of open grassland intermixed. Dominant shrub species include spiny hackberry ( <i>Celits pallida</i> ), lotebush ( <i>Ziziphus</i> <i>obtusifolia</i> ), fiddlewood ( <i>Citharexylum berlandieri</i> ), and creeping mesquite ( <i>Prosperis strombulifera</i> ). The herbaceous layer is composed of Texas snakeweed ( <i>Gutierrezia texana</i> ), blue boneset ( <i>Tamaulipa azurea</i> ), giant cutgrass ( <i>Zizaniopsis maliacia</i> ), and mangle duce ( <i>Maytenus</i> <i>phyllanthoides</i> ). The loma evergreen shrublands at the Project Site are high quality with high species diversity and limited areas of non-native species encroachment.			

TABLE 3.1-1 Texas LNG Project Habitat Types Documented within the Project Site						
Habitat Type Acreage Quality Habitat Description						
Loma Grassland	39.1	High	Loma grasslands within the Project Site contain buffalo grass, shoregrass, giant cutgrass, and in some areas, the non-native buffelgrass. Lindheimer pricklypear also occurs throughout this community at the Project Site. The loma grasslands within the Project Site are high quality with high species diversity and limited areas of non-native species encroachment.			
Loma Deciduous Shrubland	20.1	High	Loma deciduous shrublands within the Project Site are composed of a dense impenetrable ticket of honey mesquite, Texas ebony ( <i>Ebenopsis ebano</i> ), brazilwood ( <i>Caesalpinia echinata</i> ), and lime pricklyash ( <i>Zanthoxylum fagara</i> ). Very little understory is present. The loma deciduous shrublands at the Project Site are high quality with high species diversity and limited areas of non-native species encroachment.			
a Includes all 704	acres associated v	vith PA 5A.				

# **3.2** OVERVIEW OF FEDERALLY LISTED SPECIES AND CRITICAL HABITATS POTENTIALLY PRESENT WITHIN THE ACTION AREA

As described in section 1.4, early coordination with the FWS' Corpus Christi Ecological Services Field Office and the NMFS's Protected Resources Division as well as review of the IPaC System identified a total of 18 federally listed species and two species proposed for listing potentially present within Cameron County, Texas. In addition, critical habitat has been designated for two species within or off the Gulf Coast of Cameron County, Texas. Table 3.2-1 summarizes key information regarding the federally listed species with potential to occur within the Action Area. As described in section 1.3, the Action Area is defined as the area encompassed by the Project Site as well as the Project Site Buffer (the area where sound levels may be greater than 55 decibels on the A-weighted scale during construction), dredged material PA 5A, and the marine vessel transit route through the Brownsville Ship Channel and portions of the Gulf of Mexico within the EEZ.

Section 7 of the ESA only applies to federally listed or proposed species; therefore, candidate species are not required to be included in this BA. Further, given the absence of potentially suitable habitat for one candidate species (red-crowned parrot) within the Action Area, this species is not assessed in this BA. The remaining 20 species are discussed in additional detail in section 3.3.

Federally List	TABLE 3.2-1 Federally Listed Species and Species Proposed for Listing with Potential to Occur Within the Action Area					
Common Name Scientific Name	Listing Status	Critical Habitat Designated (Yes/No)	Range and Distribution	Seasonality and Habitat Association	Suitable Habitat Within the Project Site	
Birds						
Northern aplomado falcon Falco femoralis septentrionalis	E	No	Breeds in southeastern Arizona, southern New Mexico, and southern Texas south through Mexico. Within Texas, documented breeding occurs in Cameron and Duval Counties.	Occurs in Texas year- round. Habitat includes open rangeland, savanna, and semiarid grasslands that contain scattered trees and shrubs.	Salty prairie, salt and brackish high tidal marsh, sea ox-eye daisy flats, loma grassland	
Piping plover Charadrius melodus	т	Yes	Breeds in the U.S. and Canada, generally in the northern Great Plains region, with approximately 35 percent of the total breeding population wintering along the Gulf Coast from Florida to Texas. The current known species distribution covers 12 counties in Texas, including Cameron County.	Occurs in Texas during the winter. Wintering habitat includes beaches, mud flats, sand flats, algal flats, and washover passes.	Tidal flats and adjacent upland habitats.	
Red knot <i>Calidris canutus</i> <i>rufa</i>	т	No	Breeds in the central Canadian arctic but can be found on the Texas coast during migration and winter. Occurs in 13 of the southernmost counties in Texas, including Cameron County.	Occurs in Texas during migration and winter. Foraging habitat includes beaches, oyster reefs, and exposed bay bottoms. Winter roosting habitat includes high sand flats, reefs, and other sites protected from high tides.	Tidal flats	

Federally List	ted Speci	es and Species F	TABLE 3.2-1 Proposed for Listing with Potential	to Occur Within the Ac	tion Area
Common Name Scientific Name	Listing Status	Critical Habitat Designated (Yes/No)	Range and Distribution	Seasonality and Habitat Association	Suitable Habitat Within the Project Site
Whooping Crane Grus americana	E	Yes; however, none in Action Area	Migrates from nesting habitat in Wood Buffalo National Park in Canada to wintering habitat along the Texas coast primarily in the Aransas NWR located approximately 145 miles north of the Project Site	Occurs in Texas during winter. Foraging habitat includes salt flats, brackish bays, and marshes along the coastal mainland and on barrier islands	Tidal flats, salty prairie, salt and brackish high tidal marsh, and sea ox-eye daisy flats
Eastern black rail Laterallus jamaicensis jamaicensis	Ρ	No	The northern most portion of the population migrates to the southern breeding grounds along the Texas coast. The remainder of the population are year-round residents of the Texas coast.	Occurs in Texas year- round. Habitat along migratory route includes wet sedge meadows and shallow wetlands dominated by cattails. Wintering and breeding habitat include saltgrass marshes.	PEM wetland in center of Site (characterized as open water), salt and brackish high tidal marsh
Mammals					
Gulf Coast jaguarundi Herpailurus (=felis) yagouaroundi cacomitli	E	No	Lower Rio Grande Valley in south Texas and eastern Mexico.	Occurs in Texas year- round in dense brush and thorny shrublands that are located near water.	Lomas (deciduous shrubland, evergreen shrubland, and grasslands)
Ocelot Leopardus (=felis) pardalis	E	No	Extreme south Texas, northeastern Mexico, and every country south of the United States except Chile.	Occurs in Texas year- round in dense, thorny shrublands.	Lomas (deciduous shrubland, evergreen shrubland, and grasslands)
West Indian manatee Trichechus manatus	Eª	Yes; however, none in Texas	Tropical and subtropical Western Atlantic coastal zone.	Can occur in Texas year-round in shallow, slow moving estuaries, bays, rivers, and lakes near the water surface.	Vessel transit routes
Sperm whale Physeter macrophalus	E	No	Circumglobal	Inhabits all oceans of the world, occurring from the edge of pack ice in both hemispheres to the equator, especially in the Pacific. Prefers deep waters.	Vessel transit routes
Fin whale Balaenoptera physalus	Е	No	Circumglobal	Inhabits all oceans of the world. Commonly occur in the Northern Atlantic, from the Gulf of Mexico and Mediterranean Sea, extending northward to the arctic. Prefer deep, open waters, primarily within the temperate and polar latitudes.	Vessel transit routes
Sei whale Balaenoptera borealis	E	No	Circumglobal	Inhabits all oceans of the world. Prefers deep waters near the continental shelf edge, far from the coast.	Vessel transit routes

Common Name Scientific Name	Listing Status	Critical Habitat Designated (Yes/No)	Range and Distribution	Seasonality and Habitat Association	Suitable Habita Within the Project Site
Blue whale Balaenoptera musculus	E	No	Circumglobal	Inhabits open oceans throughout the world. Primarily occurs offshore.	Vessel transit routes
Gulf of Mexico Bryde's whale Balaenoptera edeni (GOM subspecies)	Ρ	No	Gulf of Mexico	Inhabits the Gulf of Mexico year-round. Consistently present in northeastern Gulf of Mexico and prefers waters less than 1,600 feet deep.	Vessel transit routes
Flowering Plants					
South Texas ambrosia <i>Ambrosia</i> cheiranthifolia	E	No	Kleberg and Nueces Counties. Last documented in Cameron County in 1940.	Upland, terrestrial grasslands and prairies. May also occur on mesquite- dominated shrublands.	Lomas (deciduous shrubland, evergreen shrubland, and grasslands)
Texas ayenia Ayenia limitaris	E	No	Three southernmost counties in Texas, including Cameron County	Upland, terrestrial grasslands and prairies. May also occur on mesquite- dominated shrublands.	Lomas (deciduous shrubland, evergreen shrubland, and grasslands)
Sea Turtles					
Green sea turtle Chelonia mydas	т	Yes; however, none in Action Area	Circumglobal	Could occur in Texas year-round within marine and estuarine habitats. Nests on sandy coastal beaches.	Vessel transit routes
Hawksbill sea turtle Eretmochelys imbricate	E	Yes; however, none in Action Area	Circumglobal	Could occur in Texas year-round within marine and estuarine habitats. Nests on sandy coastal beaches.	Vessel transit routes
Kemp's ridley sea turtle Lepidochelys kempii	E	No	Circumglobal	Could occur in Texas year-round within marine and estuarine habitats. Nests on sandy coastal beaches.	Vessel transit routes
Loggerhead sea turtle <i>Caretta caretta</i>	т	Yes	Circumglobal	Could occur in Texas year-round within marine and estuarine habitats. Nests on sandy coastal beaches.	Vessel transit routes
Leatherback sea turtle Dermochelys coriácea	E	Yes; however, none in Action Area	Circumglobal	Could occur in Texas year-round within marine habitats (open ocean). Nests on sandy coastal beaches.	Vessel transit routes

#### **3.3 DETAILED SPECIES ACCOUNTS**

The following sections provide detailed information on the species identified in table 3.2-1, including their population status, range and distribution, habitat requirements, threats, and known or potential occurrence within the Project Site. Also included for each species is a description of designated critical habitat, if any, and a summary of elements of recovery plans or other ongoing conservation activities that are relevant to this BA. The information contained herein was derived from publicly available or agency-provided data; scientific resources; technical documents; consultation with the FWS and NMFS and other species experts; and field surveys. Site visits were conducted in May and September 2015, and field surveys were conducted by the Natural Resources Group, LLC (NRG) on behalf of Texas LNG in October 2015.

#### 3.3.1 Birds

## 3.3.1.1 Northern Aplomado Falcon

#### Status, Distribution, Habitat Requirements, and Threats

The northern aplomado falcon was federally listed as endangered in 1986 and is also state listed as endangered. Historically, it was found throughout southeastern Arizona, southern New Mexico, and southern Texas south into Mexico. Within the Lower Rio Grande Valley, northern aplomado falcons primarily occurred on the salt prairies between Brownsville and Port Isabel (FWS, 2014a). U.S. populations declined in the early to mid-1900s and the species was considered extirpated from the U.S. by the 1950s (FWS, 2007). In an effort to re-establish the population in Texas, a reintroduction program was initiated in 1978 to release captive-bred young into the historical range (FWS, 2014a). As of 2018, the FWS lists 24 counties in Texas where the species is known or believed to occur and two counties where breeding has been confirmed, including Cameron County (FWS, 2018a). The nearest documented occurrence of a nesting pair to the Project Site is 1.4 miles west within the Laguna Atascosa NWR (FWS, 2015b).

Northern aplomado falcons are year-round residents of the Lower Rio Grande Valley and utilize open grassland habitat with scattered islands of shrubs or trees, or woodland and forest edge habitat (Campbell, 2003). Preferred nesting habitat includes yucca-covered sand ridges in coastal prairies, riparian woodlands in grasslands, and desert grasslands with sporadic mesquite and yucca (FWS, 2014a). Northern aplomado falcons utilize abandoned stick nests made by other raptor or corvid (e.g., crows) species, rather than building their own nests (FWS, 2015b).

Northern aplomado falcons are sensitive to human disturbance, particularly during the breeding season when they are securing nest sites, incubating eggs, and rearing young (TPWD, 2016b). They are less sensitive during foraging activities and forage widely within suitable habitats (Keddy-Hector, 2000). The greatest threat to the northern aplomado falcon is the loss of suitable nesting and foraging habitats through natural succession of grassland habitats (shrub encroachment), conversion of habitat to agriculture, and long-term drought, all of which can also adversely affect prey populations. Population increases of the primary predator of northern aplomado falcons, the great horned owl (*Bubo virginianus*), is another threat to recovery of the species (FWS, 2007).

Lastly, because the northern aplomado falcon is an upper trophic level predator, toxins in the environment may bioaccumulate and have deleterious effects on individuals that ingest contaminated prey. Nesting pairs were present in the United States and Mexico during the dichlorodiphenyltrichloroethane (DDT) era of pesticide application and bioaccumulation of DDT in the food chain likely caused a reduction in the nesting success of this species. Because of the preponderance of agriculture in south Texas, the use of organophosphate insecticides is a threat to falcons because insects and small insectivorous birds are the

species' preferred prey. Large-scale agricultural applications of organophosphate pesticides have been linked to waterfowl, raptor, and other bird deaths in Mexico and the United States (Keddy-Hector, 2000).

#### **Critical Habitat and Recovery Plans**

Critical habitat has not been designated for the northern aplomado falcon. The FWS developed a recovery plan for the northern aplomado falcon in 1990 (FWS, 1990). No updates to that plan have been published, but a five-year review for the species was conducted by the FWS in 2014 (FWS, 2014b). The five-year review and recovery plan both identified six conservation initiatives intended to increase the recovery of the species: evaluate, monitor, and minimize all threats including pesticides and contaminants to extant populations; identify, maintain, and improve habitat; reestablish sufficient, self-sustaining populations in the United States and Mexico; study habitat requirements, physiological ecology, and behavior of wild populations; enhance public support for recovery through education programs; and encourage national and international cooperation in the recovery of northern aplomado falcons (FWS, 1990, 2014).

As part of the implementation of northern aplomado falcon recovery efforts, the Laguna Atascosa NWR's Bahia Grande Unit has been and continues to be active in habitat restoration activities targeting the species. Habitat restoration for this species focuses on maintenance of early successional open prairie habitats through prescribed fire and shrub removal. In fall and winter, NWR-managed prairie is burned and herbicides are applied to manage invasive brush (FWS, 2014b). Recent brush removal projects at the refuge's Bahia Grande Unit have restored nearly 3,000 acres of coastal prairie habitat. The refuge intends to continue restoration efforts over the next few years and restore an additional 1,000 to 1,500 acres of coastal prairie in the Bahia Grande area. The Laguna Atascosa NWR also conducts ongoing monitoring for aplomado falcons within the refuge to document population size, nesting and fledging success, and contaminant levels.

#### **Species Occurrence Within the Project Site**

Potentially suitable foraging habitat for the northern aplomado falcon within the Project Site includes salty prairie, salt and brackish high tidal marsh, sea ox-eye daisy flats, and loma grassland (see figure 3.3-1). During a visit to the Project Site in September 2015, FWS noted that yucca within the site could provide nesting habitat for this species, and recommended that in lieu of species-specific surveys for the northern aplomado falcon, an effort should be made during field surveys to record the presence of existing stick nests within the Project Site, as these may indicate potentially suitable nesting habitat for this species.

Based on this recommendation, Texas LNG conducted field surveys in October 2015 included targeted habitat surveys within salty prairies for the northern aplomado falcon, and any raptor or corvid stick nests observed within the Project Site were recorded. In addition, wintering bird surveys were conducted at the Project Site in March 2016. Neither the northern aplomado falcon nor suitable stick nests were observed within the Project Site during surveys (see appendices A and B of this BA).

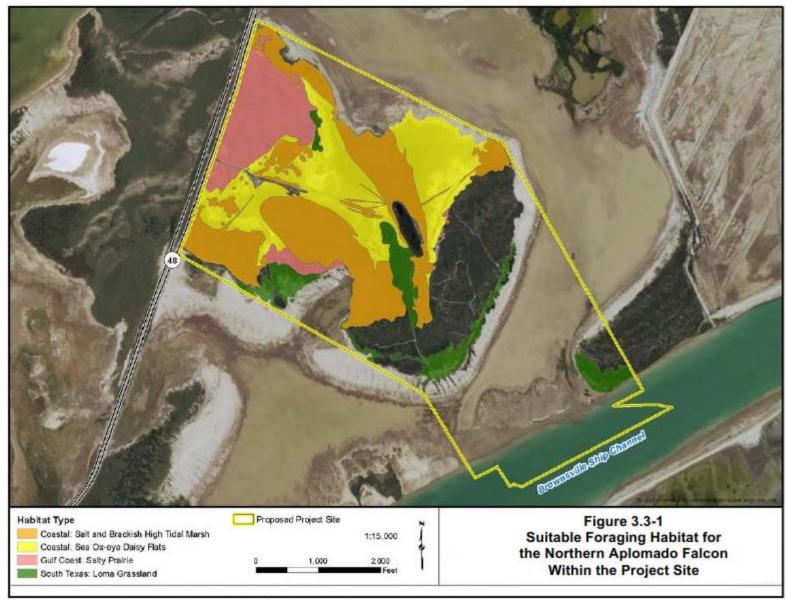


Figure 3.3-1 Suitable Foraging Habitat for the Northern Aplomado Falcon Within the Project Site

#### 3.3.1.2 Piping Plover

#### Status, Distribution, Habitat Requirements, and Threats

The piping plover was federally listed as threatened in 1985 with critical habitat designated for the wintering population in south Texas in 2001. The species breeds in the United States and Canada, generally in the northern Great Plains region, with approximately 35 percent of the total breeding population wintering along the Gulf Coast from Florida to Texas. Results of the 1991, 1996, 2001, and 2006 International Piping Plover Winter Census indicate that roughly 2,000 piping plovers winter in Texas, distributed over 12 counties, including Cameron County (Haig et al., 2005; Elliott-Smith et al., 2009; FWS, 2009). Piping plovers begin arriving on wintering grounds in July, with some late nesting birds arriving in September. Although individuals may occur on the wintering grounds throughout the year, sightings are rare in late May, June, and early July (FWS, 2001). Behavioral observation of piping plovers on wintering grounds suggests that they spend the majority of their time foraging for marine worms, crustaceans, insects, and mollusks.

Piping plovers exhibit a high degree of fidelity to wintering areas, which often include several suitable areas located in close proximity (FWS, 2001, 2009, 2012). Wintering habitats typically include beaches, mud flats, sand flats, algal flats, and washover passes (areas where breaks in the sand dunes result in an inlet). Wintering piping plovers use intertidal flats for foraging and adjacent sparsely vegetated mud, sand, or algal flats above the high tide line for roosting and sheltering. Wrack (organic material including seagrass debris, seashells, driftwood, and other materials deposited on beaches by tidal action) is an important component of winter roost habitat. Piping plover wintering habitat use patterns in Texas are complex, with individuals moving among different nearby habitat types depending on tides, weather conditions, and other factors. Washover passes are commonly used by piping plovers during periods of high bayshore tides, while exposed seagrass beds and oyster reefs are often used during seasonal low water periods (FWS, 2009).

The FWS' Five-Year Review (2009) states that the key threats to the species within the winter range include shoreline development; beach maintenance, clearing (wrack removal), nourishment, and stabilization; inlet dredging; and creation of artificial structures such as jetties and groins; all of which alter naturally dynamic coastal processes and thus affect habitat conditions for wintering plovers. The spread of coastal invasive plants into suitable piping plover habitat, recreational disturbance, exposure to contaminants, and loss of habitat from climate change induced sea level rise are also threats to the species on both wintering and breeding grounds.

#### **Critical Habitat and Recovery Plans**

Critical habitat for the wintering population of piping plover was designated within Texas in 2001 (66 Federal Register [FR] 36038-36086). Suitable foraging and mapped designated critical wintering habitat (Unit TX-1-South Bay and Boca Chica Complex) for the piping plover occur approximately 950 feet south of the Project Site (figure 3.3-2).

In designating areas of critical habitat, the FWS defines primary constituent elements, which are features essential to the conservation of a given species and that may require special management considerations or protection. The primary constituent elements (PCEs) of designated critical habitat for wintering piping plovers are those habitat components that are essential for foraging, sheltering, and roosting, which include intertidal flats that are unvegetated or very sparsely vegetated. In some cases, these flats may be covered or partially covered by a mat of blue-green algae. Adjacent unvegetated or sparsely vegetated sand, mud, or algal flats above the high tide line are also important components for piping plover critical wintering habitat (66 FR 36075). Important components of the beach/dune ecosystem include surf-

cast algae for feeding of prey animals, sparsely vegetated beach areas for roosting and refuge during storms, spits (a small point of land, especially sand, running into water) for feeding and roosting, and salterns and washover areas for feeding and roosting. Several of these components (sparse vegetation, little or no topographic relief) are mimicked in artificial habitat types used less commonly by piping plovers, but that are considered critical habitat (e.g., dredged material PAs) (66 FR 36137).

Within Designated Critical Habitat Unit TX-1 (South Bay and Boca Chica Complex), critical habitat includes those areas containing the PCEs described above, but does not include areas of dense vegetation (66 FR 36075). Based on communication with the FWS during the September 2015 site visit, the dredge material PAs along the south side of the Brownsville Ship Channel, no longer contain the PCEs for wintering piping plover habitat because the dredge material has raised the ground level and effectively cut off water flow that is required for a tidal flat. Although the PAs no longer function as critical habitat for the piping plover, sparsely vegetated areas provide suitable wintering habitat that may be used by the species.

The FWS published a revised recovery plan for the piping plover in 1996, which identified multiple conservation efforts that have been established since the species was first listed, including numerous protective federal and state regulatory mechanisms, the protection and management of breeding sites and wintering locations, and the coordination and cooperation between federal and state regulatory and management partners. The most recent five-year review published by FWS (2009) outlined multiple conservation efforts focused on piping plover wintering grounds to increase the recovery potential of this species including the need to develop the following: 1) a comprehensive conservation plan for the species; 2) management plans for designated critical habitat; and 3) a consistent approach towards conservation and management recommendations in relation to Section 7 ESA consultations and Coastal Barrier Resources Act reviews.

#### Species Occurrence Within the Project Site and at the Dredged Material Placement Area

Within the Project Site, suitable foraging, roosting, and sheltering habitats for wintering piping plovers occur within the tidal flats and adjacent upland areas. Habitat suitability surveys conducted in October 2015 determined that tidal flats within the Project Site are of moderate quality due to evidence of a reduced hydrologic connection to tides as a result of the construction and maintenance of the Brownsville Ship Channel (as described in section 3.1). Per FWS recommendations, Texas LNG conducted wintering bird surveys in March 2016 to determine if the Project Site is used by piping plovers; however, no individuals were observed.

As discussed above, the piping plover may utilize sparsely vegetated areas following dredged material placement activities. However, because the tidal flats are no longer present in the dredged material PAs on the south side of the Brownsville Ship Channel, this area is considered marginally suitable for the piping plover.



Figure 3.3-2 Suitable Wintering Habitat for the Piping Plover and Red Knot Within the Project Site

## 3.3.1.3 Red Knot

#### Status, Distribution, Habitat Requirements, and Threats

The red knot was federally listed as threatened in 2015. The red knot breeds in the Canadian arctic and winters along shorelines of the southern U.S., Caribbean, and South America. During migration, the red knot primarily uses stopover habitat along the Atlantic Coast, but is occasionally documented along the Gulf Coast of Texas. The red knot is known or believed to occur in 13 of the southernmost counties in Texas, including Cameron County (Baker et al., 2013).

Observations along the Gulf Coast of Texas indicate that red knots forage on beaches, oyster reefs, and exposed bay bottoms, and they roost on high sand flats, reefs, and other sites protected from high tides. Within wintering habitat, the red knot commonly forages on bivalves, gastropods, and crustaceans. Coquina clams (*Donax varibilis*), a frequent and important food source for red knots, are common along many Texas beaches (Baker et al., 2013).

The red knot faces multiple threats, including habitat loss and degradation resulting from the overfishing of horseshoe crabs (FWS, 2011a; Baker et al., 2013). The red knot is threatened by the loss of suitable habitat from the conversion of available coastal habitat to other land uses and development. Red knot feed almost exclusively on horseshoe crab (*Limulus polyphemus*) eggs during the spring migration. For this reason, overharvesting of horseshoe crabs has led to a drastic reduction of the available food sources for the red knot during spring migration. Additional threats include invasive species and global climate change; however, these secondary threats are of a lesser concern than the lack of available food and the loss of suitable habitat (FWS, 2011a).

#### **Critical Habitat and Recovery Plans**

There is currently no critical habitat designated for the red knot. Additionally, no recovery plan has been issued for the red knot.

#### Species Occurrence Within the Project Site and at the Dredged Material Placement Area

Suitable foraging, roosting, and sheltering habitats for migrating and wintering red knots occur within the tidal flat habitats at the Project Site (see figure 3.3-2). Tidal flats are located in three areas along the north, south, and east boundaries of the Project Site; the largest of these forms the boundary between the Brownsville Ship Channel and upland portions of the Project Site. Surveys conducted during October 2015 determined that tidal flats within the Project Site are of moderate quality due to evidence of a reduced hydrologic connection to tides as a result of construction projects in the 1930s and 1950s (as described in section 3.1). Although suitable habitat for the red knot is present within the Project Site, this species was not observed during field visits conducted in May, September, and October 2015. Based on a request from the FWS, Texas LNG conducted wintering bird surveys at the Site in March 2016 to establish a baseline of seasonal habitat use. There were no red knots observed during these surveys. As described above for the piping plover, suitable habitat may also be present within PA 5A in sparsely vegetated areas. However, because the PA has been elevated, which removed the tidal flats that were once present, this area is considered marginally suitable for the red knot.

#### 3.3.1.4 Whooping Crane

#### Status, Distribution, Habitat Requirements, and Threats

The whooping crane is federally listed as endangered. Whooping cranes winter along the Texas coast, primarily in the Aransas NWR located approximately 145 miles north of the Project Site; however, there have been documented sightings within Cameron County as recent as 2015 (eBird, 2018). Whooping cranes arrive on their wintering grounds October to mid-November; however, some individuals do not arrive until December. Wintering habitat for whooping cranes includes coastal marshes and estuaries dominated by saltgrass (*Distichlis spicata*), saltwort (*Batis maritima*), smooth cordgrass (*Spartina alterniflora*), glasswort (*Salicornia* spp.), and sea ox-eye (*Borrichia frutescens*). Although the whooping crane is omnivorous, consuming a variety of insects, berries, minnows, and frogs during the summer and migration, during the winter, their diet primarily consists if blue crab (*Callinectes sapidus*). Whooping cranes forage in salt flats, brackish bays, and marshes along the coastal mainland and on barrier islands (FWS, 2006).

As of 2011 there are an estimated 279 wild whooping cranes, not including experimental reintroductions (FWS, 2012). The historic decline in whooping crane populations were the result of hunting, habitat loss, and displacement by human activities. Currently, the greatest threats to whooping crane recovery include low genetic diversity, loss of migratory stopover habitat, degradation of coastal marshes, construction of powerlines, and chemical spills (FWS, 2006).

#### **Critical Habitat and Recovery Plans**

Critical habitat for the whooping crane was designated in 1978 (43 FR 20938-942). Designated critical habitat of wintering grounds for whooping cranes occurs in the Aransas NWR, approximately 145 miles north of the Project Site. The designation of this critical habitat was crucial in the protection of suitable habitat for the whooping crane along the Gulf Intracoastal Waterway (FWS, 2006).

The FWS developed a recovery plan under the ESA in 1973 and published the most recent revision to the recovery plan in 2007. The whooping crane recovery plan identifies two primary objectives aimed at the recovery of whooping crane populations and subsequent downlisting of the species: establish and maintain self-sustaining populations of genetically stable, resilient whooping cranes in the wild; maintain a genetically stable captive population to ensure against extinction of the species. The FWS anticipates new threats to arise that could challenge the recovery. In addition, due to the status and biology of this species, a considerable amount of time and information is needed to justify downlisting the whooping crane. For example, more information is needed to determine the effective population size in order to maintain genetic viability to overcome catastrophic events or new threats (FWS, 2006).

#### **Species Occurrence Within the Project Site**

Suitable wintering habitat is present at the Project Site within the salt and brackish high tidal marsh, sea ox-eye daisy flats, tidal flat, and salty prairie. Whooping cranes have been observed within the Laguna Atascosa NWR (approximately 0.5 miles west of the Project Site).

#### 3.3.1.5 Eastern Black Rail

#### Status, Distribution, Habitat Requirements, and Threats

The eastern black rail (*Laterallus jamaicensis jamaicensis*) is one of four subspecies within the Americas. It is partially migratory, with the northern most portion of the population migrating to the

southern breeding grounds for the winter (FWS, 2018b). The eastern black rail inhabits marshes that can range in salinity from salt to fresh, and be tidally or non-tidally influenced. Along the migratory routes, the eastern black rail can be found in wet sedge meadows and shallow wetlands dominated by cattails (*Typha* spp.) (FWS, 2018c). A year-round resident of the Texas coast, the eastern black rail utilizes saltgrass marshes for breeding, feeding, and sheltering. Historically found along the Atlantic Coast, only Texas and Florida remain as population strongholds, with recent surveys indicating a population of around 1,300 individuals along the upper Texas Coast (FWS, 2018b).

In October 2018, the FWS proposed the eastern black rail for listing as threatened under the ESA, with no critical habitat. Threats to the species include invasive species, fire suppression, sea-level rise, and human modification of habitat (FWS, 2018c).

## **Critical Habitat and Recovery Plans**

There is currently no critical habitat designated for the eastern black rail. Additionally, no recovery plan has been issued for the eastern black rail.

## **Species Occurrence Within the Project Site**

Within the Project Site, suitable foraging, breeding, and sheltering habitats for wintering and resident eastern black rails occur within the salt and brackish high tidal marsh. In addition, suitable habitat occurs within a portion of the PEM wetland in the center of the Project Site (see section 4.4 of the EIS) characterized as open water habitat according to the TPWD Ecological Systems Classification System. Based on a request from the FWS, Texas LNG conducted wintering bird surveys at the Site in March 2016 to establish a baseline of seasonal habitat use. There were no eastern black rails observed during these surveys.

#### 3.3.2 Mammals

#### 3.3.2.1 Ocelot

## Status, Distribution, Habitat Requirements, and Threats

The ocelot was federally listed as endangered in 1972. The species' range covers a vast region from southern Texas and southern Arizona through central and South America to northern Argentina and Uruguay (FWS, 2010a). The United States contains a very small proportion of the species' range and the ocelot population in Texas is very small. In the 2010 recovery plan, the FWS estimated that the Texas population of ocelots consisted of fewer than 25 individuals, included two populations in the southern part of the state: one located in and around the Laguna Atascosa NWR in Cameron County and the other located approximately 20 miles north on private land in Willacy and Kennedy Counties (FWS, 2010a). More recent data suggest that the two populations contain approximately 55 ocelots; there are currently 17 ocelots with tracking collars in the Laguna Atascosa NWR population (FWS, 2016). Both populations occupy remnant habitat fragments and are isolated from each other by roughly 20 miles. No evidence of breeding between the two populations exists, although the possibility cannot be excluded because at least one male ocelot has been documented moving back and forth between the two populations (FWS, 2010a).

In Texas, dense vegetation, including canopy cover of at least 75 percent and 95 percent cover in the shrub layer are key elements of suitable habitat (FWS, 2010a). In addition, ocelots require contiguous dense brush habitat for home range consisting of 100 acres or 75-acre areas interconnected with other habitat tracts by dense brush corridors. Smaller tracts of at least 5 acres may also be used by ocelots, if they are adjacent to larger suitable habitat areas. Small passages such as roads, waterbodies, and rights-of-

way are not barriers to ocelot movement (TPWD, 2017a); however, road mortality is considered to be a leading cause of mortality for the ocelot, with natural causes of mortality being second (Haines et al., 2005b). Additionally, the ocelot is known to swim across relatively narrow bodies of water, including the Brownsville Ship Channel. Ocelots normally begin their activities at dusk, foraging for prey, including rabbits, rodents, birds, and lizards (FWS, 2010a).

The mean home range size for ocelots has been estimated from between 2.5 square miles to 5 square miles (Navarro-Lopez, 1985; Tewes, 1986; Laack, 1991) with males typically travelling farther than females. Studies at the Laguna Atascosa NWR documented that the ocelot's home range was significantly larger during winter than summer (FWS, 1990). Radio telemetry studies of a single adult female during 1992 and 1993 and again in 1995 and 1996 estimated the home range of that individual to be 3 square miles (Fisher and Tewes, 1996). The FWS estimated that the amount of suitable ocelot habitat available in the Laguna Atascosa NWR and the surrounding area (within a 13.7-mile buffer around the refuge, which includes the Project Site) is 19,200 acres (FWS, 2010a).

The primary threats to ocelot are habitat loss and fragmentation, and vehicle collisions. In south Texas, more than 95 percent of the dense thornscrub habitat in the Lower Rio Grande Valley has been converted to agriculture, rangelands, or urban land uses. Border security activities (e.g., erection of lighting, development of roads and fences, brush clearing, and human activity) have also contributed to the loss, degradation, and fragmentation of ocelot habitat. The two populations of ocelot within Texas face a growing threat of genetic inbreeding due to the small population size and genetic isolation (including genetic isolation between the two populations in Texas, as well as from nearby ocelot populations in Mexico) due to habitat fragmentation and loss of connectivity. Moreover, the construction of roads through suitable ocelot habitat has resulted in high rates of road mortality, further inhibiting population growth and connectivity with adjacent populations (FWS, 2010a).

#### **Critical Habitat and Recovery Plans**

Critical habitat has not been designated for the ocelot. The strategy described in the FWS' draft recovery plan (2010) includes the assessment, protection, reconnection, and restoration of sufficient habitat to support viable ocelot populations in the United States and Mexico.

As described above, efforts have been underway for decades to create a habitat corridor along the Laguna Madre coast into Mexico, connecting the Lower Rio Grande Valley NWR, the Laguna Atascosa NWR, and areas of suitable habitat in Mexico (FWS, 2015a). The Laguna Atascosa NWR and Lower Rio Grande Valley NWR have active programs focused on restoring native thornscrub habitat, including the Ocelot Habitat Restoration Plan and the Burned Area Emergency Response program (FWS, 2013). The FWS is also working with its counterparts in Mexico to connect the portions of the habitat corridor in south Texas with suitable habitat in Mexico (FWS, 2015a).

In 1998, an ocelot was captured, radio-collared, and tracked to determine movement patterns and habitat utilization. During tracking, the ocelot spent most days on lomas along SH 4, located south of the Brownsville Ship Channel. Tracking data indicated that the ocelot used an area approximately 3 miles southwest of the Project Site to cross to the south side of the Brownsville Ship Channel. As part of the effort to create a habitat corridor for the ocelot, the FWS and BND established a wildlife corridor between SH 48 and the Brownsville Ship Channel (see figure 3.3-4) (FWS, 2015c). This wildlife corridor connects areas of suitable ocelot and jaguarundi (see discussion below) habitat within the Laguna Atascosa NWR with suitable habitat south of the Brownsville Ship Channel. The FWS is also working with TXDOT to reduce road mortality by installing underpasses under roads (see discussion below) where ocelots are known to frequently cross. To date, one underpass has been installed beneath SH 48 and four have been installed beneath SH 100. Based on consultations between Texas LNG and the FWS, it is anticipated that additional

underpasses will be installed beneath roadways in the Laguna Atascosa NWR including Highway 77 and Interstate 69 within the next few years.

## **Species Occurrence Within the Project Site**

Potentially suitable habitat for the ocelot within the Project Site includes loma deciduous shrubland, loma evergreen shrubland, and loma grassland vegetation communities. Although suitable loma habitats within the Project Site are high quality ocelot habitat, they are fragmented and isolated from nearby large blocks of intact habitats on all sides by SH 48, tidal flats, dredge material PAs, and the Brownsville Ship Channel. During consultations with Texas LNG, the FWS confirmed that the Project Site is likely too small to support a reproducing pair of ocelots; however, dense thornscrub habitat within the Project Site could provide habitat for a transient ocelots.

Ocelots have not been documented within the Project Site; however, during field surveys conducted in October 2015, Texas LNG documented feline tracks typical of an ocelot, based on the shape of a metacarpal pad and overstep. Positive identification of the tracks was not possible due to the condition of the tracks and known occurrence of bobcats in the area, which have similar tracks. Given that the ocelot has been documented in the vicinity of the Project Site, the mobility of the species, and presence of potentially suitable loma habitat, it is anticipated that ocelots may utilize the Project Site for foraging and movement between preferred habitats. The Project Site is not contiguous with other tracts of suitable habitat or connected to other suitable habitat by brush corridors; therefore, use of the Project Site by ocelots would be rare and limited to transient individuals.

## 3.3.2.2 Gulf Coast Jaguarundi

## Status, Distribution, Habitat Requirements, and Threats

The Gulf Coast jaguarundi was federally listed as endangered in 1976. The species historically occurred from the Lower Rio Grande Valley in south Texas through eastern Mexico in the states of Coahuila, Nuevo Leon, Tamaulipas, San Luis Potosi, and Veracruz (FWS, 2013a). The closest, most recent documented occurrences of the jaguarundi to the Project Site are approximately 100 miles southwest in Nuevo Leon, Mexico where the jaguarundi was documented in 2000 (Carvajal et al., 2004; FWS, 2013a). The Gulf Coast jaguarundi was last documented in the United States in 1986 (FWS, 2013a), although unconfirmed sightings of the species within the Laguna Atascosa NWR have occurred more recently. Camera traps and live traps have been used within the South Texas Refuge Complex, including the Laguna Atascosa NWR, since 1982, resulting in data from over 96,000 camera trap-nights and over 36,000 live trap-nights, none of which have documented the presence of Gulf Coast jaguarundi. Similar camera trap efforts in Mexico have documented individuals from the Nuevo Leon population near Tamaulipas, Mexico as recently as 2012. Based on successful documentation of this species using camera traps in Mexico, if a population of jaguarundi were present in south Texas, it likely would have been documented using camera traps and/or live traps. Therefore, although the Gulf Coast jaguarundi may occur in the vicinity of the Project Site, it is expected to be extremely rare.

Similar to the ocelot, the jaguarundi prefers dense brush and thorny shrublands that are located near water. Tracts of at least 100 acres of isolated dense brush or 75 acres of brush interconnected with other brush habitats by brush corridors are considered important habitat for this species (Campbell, 2003). Their home range size varies considerably, from as low as 3.3 square miles to over 38 square miles (FWS, 2013a). In contrast to the ocelot, the jaguarundi is primarily active during the day. However, they hunt similar prey as the ocelot such as birds, rabbits, reptiles, and small rodents (TPWD, 2015b). The primary threat to the recovery of the jaguarundi is the loss of habitat through destruction, degradation, and fragmentation typically associated with conversion of natural habitats to agriculture and urban development and border

security activities involving erection of lighting, development of roads and fences, brush clearing, and human activity (FWS, 2013a). Other threats include competition with bobcats (*Lynx rufus*) in the northern portion of the species' range and habitat-related impacts from climate change.

## **Critical Habitat and Recovery Plans**

Critical habitat has not been designated for the Gulf Coast jaguarundi. The current recovery strategy for this species centers on the need for assessing, protecting, restoring, and reconnecting sufficient suitable habitats to support a viable United States breeding population of the jaguarundi (FWS, 2013a). Other efforts described in the recovery plan include evaluating the merits of reintroductions, using adaptive management strategies, reducing the risk of road mortality, conducting in-depth studies of the existing population within the United States, and studying the interrelationships between jaguarundi and bobcats, coyotes (*Canis latrans*), and ocelots.

The Lower Rio Grande Valley NWR and partners in both the United States and Mexico have been collaborating since 1979 to create a habitat corridor along the Laguna Madre coast into Mexico, connecting the Lower Rio Grande Valley NWR, the Laguna Atascosa NWR, and areas of suitable habitat within Mexico as shown on figure 3.3-3. The habitat corridor is not yet complete and efforts to incorporate more lands into the corridor and to restore degraded lands within the corridor are ongoing (FWS, 2015f). As part of this habitat corridor initiative, the FWS and BND have worked together to establish an approximately 1,000-foot-wide habitat corridor between SH 48 and the Brownsville Ship Channel, which is 3.8 miles west of the Project Site (figure 3.3-4). To further facilitate safe movement of the jaguarundi and ocelot between areas of suitable habitat, underpasses have been constructed under SH 48 and SH 100 to connect the 100-foot-wide wildlife corridor to the Laguna Atascosa NWR.

## **Species Occurrence Within the Project Site**

Potentially suitable habitat for the Gulf Coast jaguarundi within the Project Site includes loma deciduous shrubland, loma evergreen shrubland, and loma grassland habitats (see figure 3.3-5). Based on the presence of high quality loma habitats at the Project Site, unconfirmed sightings of the jaguarundi within the Laguna Atascosa NWR, and confirmed presence of the ocelot (which has a similar life history and utilizes similar habitat, see section 3.3.2.1) in the vicinity, there is potential for the Gulf Coast jaguarundi to occur within the Project Site. However, given the overall rarity of the species and the lack of contiguous habitat or habitat connected by brush corridors, use of the Project Site by the Gulf Coast jaguarundi would likely be very rare and limited to transient individuals.



Figure 3.3-3 Federal and State-Managed Lands Containing Suitable Habitat for the Ocelot and Gulf Coast Jaguarundi







Figure 3.3-5 Suitable Habitat for the Ocelot and Gulf Coast Jaguarundi Within the Project Site

#### 3.3.2.3 Sperm Whale

#### Status, Distribution, Habitat Requirements, and Threats

The sperm whale was federally listed as endangered in 1970 under the law that preceded the ESA and is also protected under the Marine Mammal Protection Act (MMPA). Sperm whales have a global distribution and can be found within the Atlantic, Indian, and Pacific Oceans, as well as partially enclosed seas. Sperm whales are deep divers and have the ability to use the entire water column for feeding. In the Gulf of Mexico, the sperm whale is typically found in waters along and seaward of the 3,000-foot-depth contour, as its occurrence correlates with the Loop Current eddies that locally increase prey availability (NMFS, 2010). In the north-central portion of the Gulf of Mexico, sperm whales inhabit the Mississippi Canyon year-round, which is an area south of mouth of the Mississippi River off the coast of Louisiana. The primary threats to sperm whales are entanglement in fishing gear, particularly gillnets and long-line gear, and collisions with vessels. Other threats include ingestion of marine debris and noise resulting in short-term behavioral effects (NMFS, 2018a).

#### **Critical Habitat and Recovery Plans**

Critical habitat has not been designated for the sperm whale. The most recent sperm whale recovery plan identified the following nine actions needed to achieve recovery of the species: 1) coordinate with state, federal, and international actions to implement recovery action and maintain international regulation of whaling for sperm whales; 2) develop and apply methods to estimate population size and trends in abundance; 3) determine population discreteness and population structure of the species; 4) conduct risk analysis; 5) identify, characterize, protect, and monitor habitat important to sperm whale populations; 6) investigate causes of and reduce the frequency and severity of human-caused injury and mortality; 7) determine and minimize any detrimental effects of anthropogenic noise in the oceans; 8) maximize efforts to acquire scientific information from dead, stranded, and entangled sperm whales; and 9) develop a post-delisting monitoring plan (NMFS, 2010).

#### **Species Occurrence Along the Vessel Transit Routes**

Between 1994 and 2014, there were several sperm whale sightings off the coast of South Padre Island, Texas in locations with depths greater than 2,000 feet (Hodne, 2015). Although sperm whales occur regularly within oceanic portions of the Gulf of Mexico, this species is less frequently documented within the EEZ, and the most recent sightings within waters off the Texas coast were located along the continental slope or seaward (i.e., greater than 50 miles from shore) (Jefferson et al., 2008; NMFS, 2015; Hodne, 2015).

## 3.3.2.4 Fin Whale

## Status, Distribution, Habitat Requirements, and Threats

The fin whale was federally listed as endangered in 1970 under the law that preceded the ESA and is also protected under the MMPA. Fin whales have a global distribution; however, their occurrence is most extensive in the Northern Atlantic, from the Gulf of Mexico and Mediterranean Sea, extending northward to the arctic. Fin whales are a migratory species and prefer deep, open waters, primarily within the temperate and polar latitudes. This species generally migrates from the Arctic and Antarctic in the summer to subtropical and tropical areas in the winter (NMFS, 2010b). Fin whales are baleen whales, considered fast swimmers, and are commonly found in groups of two to seven whales. The primary threat to fin whales is injury or mortality resulting from inadvertent vessel strikes. Other threats include reduced prey abundance due to overfishing and climate change, entanglement in various fishing gear types, such as traps or gillnets, and underwater low-frequency noise (NMFS, 2018b).

#### **Critical Habitat and Recovery Plans**

Critical habitat has not been designated for the fin whale. The most recent fin whale recovery plan identified the same nine actions needed to achieve recovery of the sperm whale, outlined in section 3.3.2.3.

## **Species Occurrence Along the Vessel Transit Routes**

While fin whales have a global distribution, their occurrence within the Gulf of Mexico is rare. The only recorded Texas sighting occurred in 1951 where one young individual was stranded on the beach in Chambers County (The Mammals of Texas – Online Edition, 2018).

## 3.3.2.5 Sei Whale

## Status, Distribution, Habitat Requirements, and Threats

The sei whale was federally listed as endangered in 1970 under the law that preceded the ESA and is also protected under the MMPA. Similar to the sperm and fin whales, sei whales have a global distribution, and can be found in the Atlantic, Indian, and Pacific oceans. This species prefers deep waters near the continental shelf edge, far from the coast. During the summer months, sei whales generally migrate to higher latitudes, in areas such as western North Atlantic. Sei whales and fin whales are generally found within the same regions and have a close resemblance in appearance. These similarities create ambiguity in establishing and distinguishing the entire distribution and migratory patterns of the two species. This species tends to unpredictably occur in a certain area, sometimes in large groups (NMFS, 2011; Schmidly and Bradley, 2016). However, sei whales usually appear alone or in small groups of two to five. Sei whales are also baleen whales and commonly feed on plankton, cephalopods (such as squid), and small schooling fish. The primary threats to sei whales are injury or mortality resulting from inadvertent vessel strikes and entanglement in fishing traps (NMFS, 2011).

## **Critical Habitat and Recovery Plans**

Critical habitat has not been designated for the sei whale. The most recent sei whale recovery plan identified an adaptive management strategy that divides recovery actions into three tiers (NMFS, 2011). Tier I involves: 1) continued international regulation of whaling (i.e., a moratorium on commercial sei whaling); 2) determining population size, trends, and structure using opportunistic data collection in conjunction with passive acoustic monitoring, if determined to be feasible; and 3) continued stranding response and associated data collection. Following 10 years of implementation of these actions under Tier I, NMFS will reevaluate these actions to ensure they are still providing the most sufficient data, or if other actions are warranted, to accurately assess recovery of the sei whale. Tier I methods are considered sufficient if they provide the appropriate information to estimate population size, trends, and structure in order clearly identify factors that are limiting the recovery of the species (NMFS, 2011).

Once the appropriate data is collected in Tier I, NMFS will move on to Tier II, which is an extensive, comprehensive approach to determining abundance and distribution of the sei whale. Some Tier I actions may occur simultaneously with Tier II. Tier III recovery actions are dependent upon the data collected in tiers I and II, and will be carried out as feasible (NMFS, 2011).

#### **Species Occurrence Along the Vessel Transit Routes**

As described above, sei whales are known to occur in the western North Atlantic, as far south as the Gulf of Mexico and Caribbean Sea. Along the Texas coast, one stranding was documented in November 2002 approximately 19 miles from Freeport, Brazoria County (Schmidly and Bradley, 2016).

#### 3.3.2.6 Blue Whale

#### Status, Distribution, Habitat Requirements, and Threats

The blue whale was federally listed as endangered in 1970 under the law that preceded the ESA and is also protected under the MMPA. Similar to the other whales discussed, blue whales have a global distribution, and can be found in the Atlantic, Indian, and Pacific oceans. This species is found in coastal waters but is more common further offshore. Blue whales are seasonally migratory. During the summer months, blue whales generally migrate to higher latitudes, where zooplankton productivity is high in the summer months. In the fall, blue whales begin to migrate back to warmer sub-tropic waters where reproduction occurs. Due to its occurrence offshore, blue whales are less susceptible to vessel strikes and entanglement with fishing gear than other nearshore whale species. In addition, euphausiids, the primary food source for blue whales, are not commercially exploited by humans. Nevertheless, the primary threats to blue whales are collisions with vessels, entanglement in fishing gear, reduced zooplankton production due to habitat degradation, and disturbance from low-frequency noise (NMFS, 1998).

#### **Critical Habitat and Recovery Plans**

The blue whale recovery plan evaluates two separate populations; the North Atlantic Population and the North Pacific Population. For the purposes of this BA, only the North Atlantic Population is discussed. Critical habitat has not been designated for the blue whale. The most recent blue whale recovery plan identifies seven key recommended actions to protect and monitor the recovery of blue whale populations (NMFS, 1998). These actions include: 1) determination of population structure of blue whales; 2) estimation of population size and monitoring trends in abundance, 3) identification and protection of essential habitats; 4) minimization or elimination of human-caused injury and mortality; 5) coordination of state, federal, and international actions to implement recovery efforts; 6) determination and minimization of any detrimental effects of directed vessel and aircraft interactions; and 7) maximization of efforts to acquire scientific information from dead, stranded, and entangled animals.

## **Species Occurrence Along the Vessel Transit Routes**

Blue whales are known to occur in the western North Atlantic and within the Gulf of Mexico. Along the Texas coast, one stranding was documented in 1940 approximately between Freeport and San Luis Pass. More recently, a blue whale was stranded near Veracruz, Mexico (Schmidly and Bradley, 2016).

## 3.3.2.7 Gulf of Mexico Bryde's Whale

## Status, Distribution, Habitat Requirements, and Threats

The Gulf of Mexico Bryde's whale was proposed for listing as endangered under the ESA in 2016 and is protected under the MMPA. The Gulf of Mexico Bryde's whale is a distinct subspecies of the Bryde's whale and is the only resident baleen whale in the Gulf of Mexico. This whale subspecies was once thought to inhabit the north-central and southern Gulf of Mexico, however, has consistently occurred in the northeastern Gulf of Mexico for the past two decades. In addition, the Gulf of Mexico Bryde's whale tends to prefer waters between 300 feet to 1,300 feet in depth. Although similar in appearance to sei whales, Gulf of Mexico Bryde's whale is smaller and prefers warmer waters. Gulf of Mexico Bryde's whales have been documented approaching ships and vessels, a behavior that increases the species' exposure to one of its main threats – vessel strikes. Other threats to the Gulf of Mexico Bryde's whale include ocean noise, energy exploration and developments, and oil spills and responses (NMFS, 2018c).

## **Critical Habitat and Recovery Plans**

Critical habitat has not been designated for the Gulf of Mexico Bryde's whale. However, LeBrecque et al. (2015) identified an area in the waters of northeastern Gulf of Mexico between depths of 300 feet to 1,300 feet along the continental shelf break, as the species' Biologically Important Area (NMFS, 2016).

There is no recovery plan for the Gulf of Mexico Bryde's whale as it has not been listed under the ESA.

## **Species Occurrence Along the Vessel Transit Routes**

A total of 22 strandings have been documented for the Bryde's whale in the Gulf of Mexico from 1954 to 2012. While a majority of the strandings has been recorded from eastern Louisiana to west central Florida, two strandings have been recorded along western Louisiana beaches (NMFS, 2016).

## 3.3.2.8 West Indian Manatee

## Status, Distribution, Habitat Requirements, and Threats

The West Indian manatee was federally listed as endangered in 1967. Manatees occur in rivers, estuaries, and coastal areas of the tropical and subtropical New World (Deutsch et al., 2008). In 2017, the West Indian manatee was reclassified as threatened under the ESA. In addition, the West Indian manatee is federally protected under the MMPA which prohibits the take (i.e., harass, hunt, capture, or kill) of all marine mammals. West Indian manatees occur in rivers, estuaries, and coastal areas of the tropical and subtropical western hemisphere. In the United States, the West Indian manatee occurs primarily in Florida and occasionally from Texas to North Carolina during the summer. In Texas, the West Indian manatee historically inhabited the Laguna Madre, Gulf of Mexico, and tidally influenced portions of adjacent rivers. Other historical records from Texas waters include sightings from Cow Bayou, Sabine Lake, Copano Bay, the Bolivar Peninsula, and the mouth of the Rio Grande River. Currently, manatees are extremely rare in south Texas waters (Deutsch et al., 2008; COE, 2013). The most recent sighting in south Texas was in 2012 in Corpus Christi Bay, approximately 110 miles north of the Project (NBC 5-KXAS, 2012).

West Indian manatees occur primarily within shallow, slow moving estuaries, bays, rivers, and lakes where they inhabit water that is at least 3 feet deep but no more than 15 feet deep (FWS, 2001b). They forage on submerged, emergent, and floating vegetation, although they also could consume other available food items if they are presented, including acorns and fish, although this is rare (FWS, 2001b). West Indian manatees are extremely sensitive to cold temperatures and sudden changes in temperature can cause mortality. They travel widely throughout their range during most of the year, although during winter their distribution contracts considerably to warm waters near natural springs and power plant outfalls (Deutsch et al., 2008).

The primary threat to the West Indian manatee is collision with vessels as well as a reduction in the number and availability of coastal warm water refuges (e.g., warm springs), which provide important winter habitat. Other threats include poaching, entanglement in fishing gear or debris, entrapment in water-control structures such as pipes, exposure to contaminants, and incidental digestion of debris (Deutsch et al., 2008).

#### **Critical Habitat and Recovery Plans**

Critical habitat was designated for the West Indian manatee in 1976, which encompasses coastal habitats of southern Florida. Critical habitat has not been designated for this species within or along the Gulf Coast of Texas. The most recent recovery plan for the West Indian manatee (FWS, 2001b) outlines four recommended conservation actions, including: 1) minimizing causes of manatee disturbance, harassment, injury, and mortality; 2) determining and monitoring the status of the manatee population; 3) protecting, identifying, evaluating and monitoring suitable manatee habitat; and 4) implementing public awareness and education initiatives to increase the public's knowledge about the species.

## Species Occurrence Within the Project Site and Along the Vessel Transit Routes

Due to the extreme rarity of West Indian manatee sightings within south Texas and the absence of seagrass habitat in the Project area, the West Indian manatee is not expected to occur within the Project Site. Small areas of seagrass habitat are present approximately 2.0 miles northeast of the Project Site along the northern shoreline of the Brownsville Ship Channel with larger areas of seagrass present adjacent to the Intracoastal Waterway in the Laguna Madre and near the South Bay (see figure 3.3-6 for the location of seagrass beds relative to the Project Site) (TPWD, 2017c). While seagrass beds in the South Bay are physically approximately 1.0 mile from the Project, the nearest point of hydrologic connectivity between the Project site and the South Bay is approximately 2.2 miles to the east. Although unlikely, seagrass habitats adjacent to these portions of the vessel transit routes could support transient manatees.





## 3.3.3 Flowering Plants

## 3.3.3.1 South Texas Ambrosia

#### Status, Distribution, Habitat Requirements, and Threats

The South Texas ambrosia was federally listed as endangered in 1994. Historically, the species occurred in Cameron, Jim Wells, Kleberg, and Nueces Counties in South Texas and the State of Tamaulipas in Mexico (FWS, 2010b). According to the latest five-year review (FWS, 2010b), there are six verified sites that contain South Texas ambrosia in Nueces and Kleberg Counties. South Texas ambrosia has been documented at one location in Cameron County: the record consists of a specimen documented in 1941, which was found growing in clayey soils in association with drought-resistant vegetation typical of open plains (FWS, 2010b). The FWS' five-year review of the species lists this as a historical site as the species has not been documented since 1941. The current status of this species in Mexico is unknown.

Suitable habitat for South Texas ambrosia consists of grasslands and mesquite shrublands on various soils, from heavy clays to lighter-textured sandy loams, mostly of the Beaumont and Victoria clay series. South Texas ambrosia grows at low elevations, typically on well-drained, heavy soils associated with subtropical woodland communities in openings of coastal prairies and savannas.

The greatest threat to South Texas ambrosia is from introduction and spread of non-native, invasive plant species, particularly invasive grasses (FWS, 2010b). Habitat conversion and loss; agricultural chemicals; and climate change-induced environmental changes including higher temperatures, a decrease in the amount and frequency of precipitation, and more intense and frequent storm events are also threats to the recovery of the species. Nevertheless, the FWS considers the species to have a high potential for recovery because efforts to propagate and transplant the species into suitable habitats have been successful (FWS, 2010b). The species was propagated by the San Antonio Botanical Garden in 2006 and these propagules were successfully introduced in a Nueces County park located in Robstown, Texas. The population grew by 50 percent after its first year with ongoing maintenance to eradicate invasive species (FWS, 2010b).

#### **Critical Habitat and Recovery Plans**

Critical habitat has not been designated for this species. A recovery plan is currently being developed by the South Texas Plant Recovery Team for the South Texas ambrosia (FWS, 2011). Recovery actions have been implemented and continue to occur, including the propagation of transplant individuals, protection of suitable habitat from conversion to agriculture or developed land uses, invasive species control and reduction in cattle grazing, and implementation of public outreach and education programs (FWS, 2010b).

#### **Species Occurrence Within the Project Site**

During a visit to the Project Site in September 2015, the FWS determined that although soil series most likely to support South Texas ambrosia (Beaumont and Victoria clay series) are not present within the Project Site, loma deciduous shrubland, loma evergreen shrubland, and loma grassland vegetation communities within the Project Site are potentially suitable for the species (see figure 3.3-7).

Species-specific surveys were conducted for South Texas ambrosia within loma deciduous shrubland, loma evergreen shrubland, and loma grassland habitats at the Project Site between October 5 and 8, 2015. South Texas ambrosia was not documented during the survey effort. However, plant community associates for this species were documented in the Project Site; these include, but are not limited

to, brasil (*Condalia hookeri*), honey mesquite, lotebush, and snake eyes (*Phaulothamnus spinescens*). Based on the overall rarity of the species, the last documented occurrence within Cameron County occurring in the 1940s, and the negative survey results; it is highly unlikely that South Texas ambrosia is present within the Project Site.

## 3.3.3.2 Texas Ayenia

## Status, Distribution, Habitat Requirements, and Threats

Texas ayenia was federally listed as endangered in 1994. The range of the species includes south Texas and northern Mexico. There are currently five documented populations of Texas ayenia within the three southernmost Texas counties, including Willacy, Hidalgo, and Cameron Counties; these populations range from about 100 to 1,000 individuals. In addition, the FWS has received credible, confidential reports of the species within several areas, including near Brownsville (FWS, 2014c). Publicly available information on the two populations of Texas ayenia in Cameron County indicates that both populations are located over 25 miles northwest of the Site along the Arroyo Colorado (FWS, 2014).

Texas ayenia is a small shrub species that occurs within a range of alluvial soil types, from fine sandy loam to heavy clay. The species occurs in association with other shrub species and native grasses and forbs on open ground, along the edges of thickets, or within thickets, on dry, alluvial clay soils, and appears to require at least some direct sunlight for successful reproduction (FWS, 2014c).

The primary threat to Texas ayenia is habitat loss due to conversion of natural habitats to agricultural production or urban development. The introduction of and competition with non-native invasive species also poses a threat to the continued existence of the Texas ayenia (FWS, 2014c).

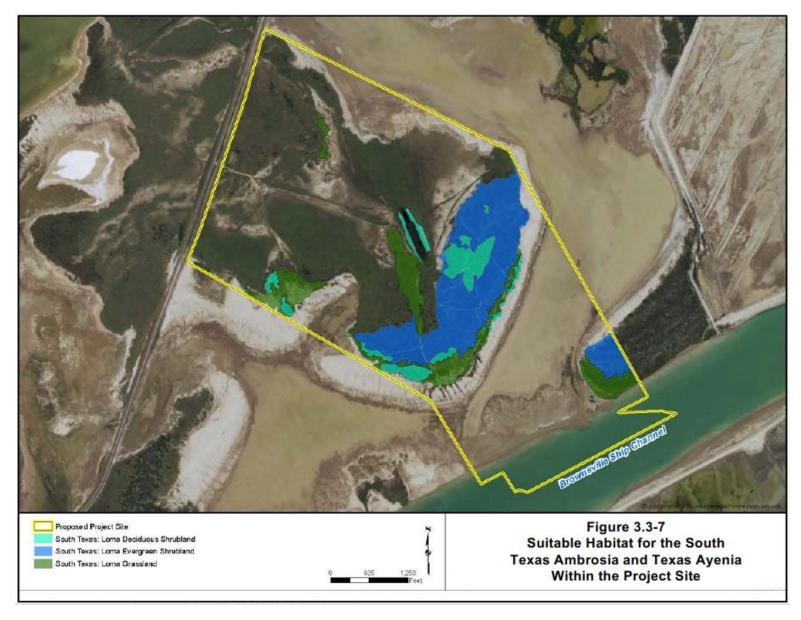


Figure 3.3-7 Suitable Habitat for the South Texas Ayenia Within the Project Site

#### **Critical Habitat and Recovery Plans**

Critical habitat has not been designated for Texas ayenia. The FWS released a draft recovery plan for the Texas ayenia in June 2014, which describes multiple conservation efforts including protection, conservation, and improved management of extant populations; habitat restoration; reintroduction; and establishment of ecological corridors necessary for gene flow between and among populations (FWS, 2014c).

## **Species Occurrence Within the Project Site**

NRG and FWS staff participated in a visit to the Project Site on September 16, 2015. During the site visit, staff determined that potentially suitable habitat for Texas ayenia is present within loma deciduous shrubland, loma evergreen shrubland, and loma grassland habitats at the Project Site (see figure 3.3-7).

Species-specific surveys were conducted for Texas ayenia within loma habitats at the Project Site between October 5 and 8, 2015. Prior to beginning surveys within the Site, NRG and FWS staff visited a local reference site on October 5, 2015, to confirm the species was flowering, to aid visual identification, and to observe local habitat and plant associates. No occurrences of Texas ayenia were documented during the survey effort. However, plant community associates for this species were documented in the Project Site; these include Texas ebony, snake eyes, arrow leaf elbow bush (*Forestiera angustifolia*), and silver bluestem (*Bothriochloa laguroides*). Based on the overall rarity of the species and the negative findings for species-specific surveys conducted within the Project Site, it is highly unlikely that Texas ayenia is present within the Project Site.

## 3.3.4 Sea Turtles

The FWS and NMFS share jurisdiction under the ESA for sea turtles; the FWS has jurisdiction over sea turtles on land (terrestrial habitat) and the NMFS has jurisdiction over sea turtles in marine and estuarine waters. Sea turtles are almost exclusively aquatic (occurring within marine and estuarine waters), with terrestrial habitat use only occurring when adult females come to shore to lay eggs. Of the five federally listed sea turtles that occur in Texas, three (green, Kemp's ridley, and loggerhead) nest along the Gulf Coast of Texas. However, these species are not known to nest along the shorelines of inland waterways, such as the Brownsville Ship Channel. Therefore, the Action Area is limited to marine and estuarine waters, which are under the jurisdiction of the NMFS.

## 3.3.4.1 Green Sea Turtle

## Status, Distribution, Habitat Requirements, and Threats

The green sea turtle was federally listed as threatened in 1978, except where it is listed as endangered, and is also state listed as threatened. On April 6, 2016, the FWS and NMFS published a final rule to list the green sea turtle population as 11 distinct population segments (DPS) that qualify as unique species for the purposes of listing under the ESA (80 FR 34594). As a result, the FWS and NMFS removed the range-wide listing status and, in its place, list eight DPSs as threatened and three DPSs as endangered. Green sea turtles off the coast of Texas are part of the North Atlantic DPS, which is listed as threatened (80 FR 34594). The highest density of green sea turtles in the North America DPS are located around Costa Rica, Mexico (Campeche Yucatan and Quintana Roo), Florida, and Cuba but green turtles also frequently occur in Texas waters (80 FR 15271).

In the continental United States, green sea turtles occur in coastal waters from Texas to Massachusetts (NMFS, 2015b). This species frequently occurs within the coastal and offshore waters of

southern Texas throughout the year, where the population is increasing (Fuller et al., 1987; NPS, 2013). Most of the green sea turtles in the coastal waters of Texas are juveniles, which occur off the Gulf Coast of the eight southernmost counties, including Cameron County (NMFS, 2009; NPS, 2013). Within Texas, green sea turtles are most prevalent in the vicinity of South Padre Island (approximately 5 miles east of the Project Site), where one to five green sea turtles have nested in recent years (NPS, 2013).

Except during migration, the species is often found in fairly shallow estuarine and marine waters including reefs, bays, and inlets, where they feed on seagrass and algae. Hatchlings are known to eat a variety of plants and animals (FWS, 2015a).

The 2015 five-year review states that green sea turtles continue to face recovery challenges, most significantly from habitat loss and degradation, disease caused by fibropapillomatosis, fishery bycatch, boat strikes, climate change, and marine contaminants and debris (NMFS, 2015b).

## **Critical Habitat and Recovery Plans**

Critical habitat has not been designated for the green sea turtle within the Action Area; designated critical habitat includes the coastal waters of Culebra Island, Puerto Rico. The FWS and NMFS published a recovery plan for the Atlantic green sea turtle population in 1991 that established the necessary actions to achieve successful recovery of the green sea turtle population, including long-term protection of nesting beaches, at least a 60 percent hatch success rate, implementation of effective lighting ordinances on nesting beaches, determination of distribution and seasonal movements for all life stages, minimizing mortality from commercial fishing, and reducing marine pollution (FWS and NMFS, 1991).

## Species Occurrence Within the Project Site and Along the Vessel Transit Routes

As described above, juvenile green sea turtles frequently occur within coastal and offshore waters off of southern Texas throughout the year. Green sea turtles have been documented during maintenance dredging of the outer portions of the Brownsville Ship Channel on numerous occasions since 1995, and incidental take has occurred near the entrance to the channel from the use of hopper dredges (COE, 2013). A NMFS telemetry tracking study (Renaud, 1992) determined that use of the ship channel by green sea turtles is rare, and likely limited to use as an escape route when turtles are disturbed. The study also determined that transient use of the ship channel may occur when a green sea turtle crosses the channel from one jetty to another at Brazos Santiago Pass or when the channel is used for passage to enter the Laguna Madre.

Due to the absence of suitable foraging habitat (seagrass) and given the use of the Brownsville Ship Channel by green sea turtles is rare and likely limited to transient individuals, green sea turtle occurrence within the Project Site is anticipated to be infrequent. However, green sea turtles may occur along portions of the vessel transit routes near the entrance to the Brownsville Ship Channel and the portion of the Intracoastal Waterway transiting through seagrass habitat within Laguna Madre (see figure 3.3-6).

## 3.3.4.2 Hawksbill Sea Turtle

#### Status, Distribution, Habitat Requirements, and Threats

The hawksbill sea turtle was federally listed as endangered in 1970. Hawksbill sea turtles are circumtropical, distributed in the Atlantic, Pacific, and Indian oceans. In the continental U.S., this species is found primarily in Florida and Texas, although they have been recorded in all Gulf States and along the Atlantic Coast as far north as Massachusetts (NMFS, 2014). The current known species distribution in Texas extends across the eight southernmost counties, including Cameron County. Nesting in the

continental U.S. is mostly limited to the southeastern coast of Florida and the Florida Keys; however, one hawksbill sea turtle nest has been documented within the last 10 years on South Padre Island approximately 25 miles north of the Project Site (NPS, 2013).

Threats to the hawksbill sea turtle include foraging and nesting habitat loss and degradation, fishing bycatch, marine pollution and debris, and overutilization for anthropogenic purposes (NMFS and FWS, 2013a). Habitat loss and degradation continues to be the main cause of the continued decline of this species as suitable available habitat is lost to land conversion, development, erosion, and other factors.

## **Critical Habitat and Recovery Plans**

Critical habitat has not been designated for the hawksbill sea turtle within the Action Area; however, critical habitat has been designated for this species on Isla Mona, Isla Monita, Culebra Island, Cayo Norte, and Island Culebrita in Puerto Rico (FWS, 2018d).

The FWS and NMFS developed a recovery plan for the hawksbill sea turtle in 1993 that established the necessary actions to achieve successful recovery of the hawksbill sea turtle population, including the long-term protection of important nesting beaches, in conjunction with ensuring 75 percent hatching success rate; understanding of the distribution and seasonal movements of all life stages; reduction in the illegal exploitation of this species; and long-term protection of important foraging habitats (FWS and NMFS, 1993). The five-year review conducted in 2013 documented that substantial progress has been made towards achieving the restoration goals for this species; however, this species continues to experience a precipitous decline in its population, and therefore, its listing status remains unchanged (NMFS and FWS, 2013a).

## Species Occurrence Within the Project Site and Along the Vessel Transit Routes

Although hawksbill sea turtles have been commonly observed in Texas, they have never been documented during maintenance dredging of the Brownsville Ship Channel (FWS and NMFS, 1993; COE, 2013). Suitable habitat for this species does not occur within the ship channel, although mangrove bordered bays are present within Laguna Madre and South Bay, approximately 2 miles east of the Project Site. Therefore, it is highly unlikely that this species occurs in or near the Project Site, although it may occur along offshore portions of the vessel transit routes.

## 3.3.4.3 Kemp's Ridley Sea Turtle

## Status, Distribution, Habitat Requirements, and Threats

Kemp's ridley sea turtle was federally listed as endangered in 1970. Adult Kemp's ridley sea turtles occur primarily within the Gulf of Mexico, although juveniles also occur along the Atlantic Coast north to Long Island Sound. The current known species distribution in Texas covers the eight southernmost counties in Texas, including Cameron County (NMFS, 2007). Kemp's ridley sea turtles nest on beaches along South Padre Island and Boca Chica Beach, each of which is approximately 4 miles from the Project Site. Post nesting migration of females from Texas beaches indicate that turtles move along migratory corridors that appear to extend through the coastal areas of the Gulf of Mexico, and most adult females appear to travel in waters less than 150 feet in depth (FWS, 2015c).

Kemp's ridley sea turtle is the smallest of the sea turtles that occur in Texas; adults may reach a length of about 2 feet and weight of up to 100 pounds (FWS, 2015b). Kemp's ridley sea turtles often live in the open ocean and Gulf waters but are also known to inhabit shallow coastal waters and estuarine habitats. Preferred habitats include calm waters over sandy or muddy substrates where prey, which consists

of crabs and other invertebrates, are plentiful. Juvenile sea turtles float on large mats of *Sargassum* (accumulations of floating seaweed) in the Gulf of Mexico and Atlantic Ocean (TPWD, 2015c).

Kemp's ridley sea turtles face three major threats, including: 1) loss of habitat and habitat degradation; 2) incidental capture in fishing gear; and 3) egg collection. Loss of nesting habitat resultant from both anthropogenic impacts (e.g., development, habitat conversion) and from natural causes (e.g., severe storms, erosion) has reduced available lands for Kemp's ridley sea turtle to successfully nest. Bottom trawling, dredge fishing, and channel dredging have resulted in loss or degradation of this species' foraging habitats. Incidental capture by commercial fishing gear continues to be a leading cause of Kemp's ridley sea turtle mortality: this species of sea turtle is encountered more often by commercial fishing vessels than all other sea turtle species, mostly as a result of shrimp fishing. Proper implementation of turtle exclusion devices on commercial fishing gear has reduced turtle mortality related to commercial fishing but interactions with fishing vessels and equipment remain a significant cause of injury and death in this species. Harvesting of eggs and/or adults for commercial, recreational, scientific, or educational purposes was identified as a potential threat for the species; however, conservation efforts by both the United States and Mexico have reduced this threat (NMFS and FWS, 2015).

#### **Critical Habitat and Recovery Plans**

Critical habitat has not been designated for the Kemp's ridley sea turtle; however, the FWS and NMFS have recently been petitioned by WorldEarth Guardians to classify nesting beaches along the Texas coast as well as suitable marine habitats in the Gulf of Mexico and Atlantic Ocean as critical habitat (NMFS and FWS, 2015).

A bi-national recovery plan for the Kemp's ridley sea turtle was published by the NMFS, FWS, and Mexico's Secretary of Environment and Natural Resources in 2011. That plan noted that the nesting population of this species appears to be rebounding. However, even though the population appears to be increasing, the plan also notes that the protection of nesting females and suitable nesting habitat is critical for the successful recovery of Kemp's ridley sea turtles. In 2015, the NMFS and FWS published a five-year review for this species, which noted that the number of nesting Kemp's ridley sea turtles has increased in Texas over the last 30 years. In 1985, only one nest was observed, but following intensive conservation efforts, that number increased to between 100 and 200 in 2006. However, the five-year review documented a 40 percent decrease in nesting activity since 2008. Much of this reduction in nesting activity appears to be related to increasing anthropogenic impacts (e.g., habitat conversion, lighting, boat traffic (NMFS and FWS, 2015).

#### Species Occurrence Within the Project Site and Along the Vessel Transit Routes

Kemp's ridley sea turtles have been documented during dredging operations along the outer portions of the Brownsville Ship Channel on three occasions since 1995 (COE, 2013). As previously discussed, this species is known to nest along the beaches north and south of the Brazos Santiago Pass (entrance to the Brownsville Ship Channel). Although Kemp's ridley sea turtle occurrence within the Project Site or along vessel transit routes is anticipated to be rare, it is possible due to the presence of known nesting areas in the Project vicinity.

## 3.3.4.4 Leatherback Sea Turtle

#### Status, Distribution, Habitat Requirements, and Threats

The leatherback sea turtle was federally listed as endangered in 1970. The leatherback sea turtle is a circumglobal species that is known to occur farther north and south than other sea turtles. The leatherback

sea turtle rarely leaves the deep waters of the Gulf of Mexico but occasionally occurs along the Texas coast; sightings have been documented in all the coastal counties of Texas (NMFS, 2009). With the exception of one nest at Padre Island National Seashore in 2008 (approximately 40 miles north of the Project Site at its nearest point), the leatherback sea turtle has not nested in Texas since the 1930's (NPS, 2013).

Leatherback sea turtles are the most migratory and wide ranging species of all sea turtles. Leatherback sea turtles primarily live in the open ocean and move into coastal waters only during the reproductive season (TPWD, 2015d). The leatherback sea turtle prefers deep waters up to 4,200 feet in depth (NPS, 2015). Individuals undergo long distance migrations between foraging and breeding grounds. Leatherback sea turtles feed primarily on soft-bodied animals such as jellyfish and sea squirts; however, they have also been known to consume urchins, crustaceans, fish, and floating seaweed (TPWD, 2015d).

Similar to the other species of sea turtles, the loss of habitat through land conversion, degradation, and fragmentation presents the most pressing threat to the recovery of this species. Egg collection for commercial, recreational, scientific, and educational purposes poses a significant risk to leatherback recovery at the global level although the impact from egg collection in the United States is minimal. Disease and predation also pose a threat to the recovery of leatherbacks. Similar to other species of sea turtle, fibropapillomatosis has been documented in this species; however, it is not as common in leatherbacks as in other sea turtle species (NMFS and FWS, 2013b).

## **Critical Habitat and Recovery Plans**

Critical habitat has not been designated for the leatherback sea turtle within the Action Area; the closest designated critical habitat for this species includes the western portion of Saint Croix in the U.S. Virgin Islands. The NMFS published a recovery plan for the Atlantic population of leatherback sea turtle in 1992. The scope of the plan does not include recovery efforts for nesting beaches, but rather focuses on efforts to reduce foraging and migratory habitat loss and degradation and to reduce fishing-related mortality (NMFS, 1992). Multiple conservation efforts have been implemented since the leatherback was first listed under the ESA in 1970. As a result, within the Gulf of Mexico, leatherback populations have been steadily increasing (NMFS and FWS, 2013b). Increased nest surveys have effectively reduced poaching, particularly in the U.S. Virgin Islands and other Caribbean nesting sites. Additionally, local lighting ordinances aimed at controlling lights from coastal developments have helped to increase nesting activity and reduce mortality of hatchlings. Moreover, use of more environmentally friendly engineering procedures has reduced the use of hard beach armoring, thereby increasing available nesting habitat for this species.

## Species Occurrence Within the Project Site and Along the Vessel Transit Routes

Because of this species' preference for open ocean habitat outside of the reproductive season, and the lack of documented nesting sites in Texas for many years, it is unlikely that this species occurs within the Project Site or within the Brownsville Ship Channel. The leatherback sea turtle may, however, occur along vessel transit routes within the Gulf of Mexico.

## 3.3.4.5 Loggerhead Sea Turtle

#### Status, Distribution, Habitat Requirements, and Threats

The Northwest Atlantic Ocean DPS of loggerhead sea turtle was federally listed as threatened in 2011, and is also state listed as threatened. The loggerhead sea turtle regularly occurs in the warmer waters of the Atlantic, Pacific, and Indian oceans, as well as the Mediterranean and Caribbean seas. The current known species distribution in Texas covers the eight southernmost counties, including Cameron County.

The majority of nesting activity in the U.S. occurs in Florida, with only occasional nesting activity in Texas (about six documented nests per year) (NMFS and FWS, 2008; NPS, 2013).

Loggerhead sea turtles use a wide variety of habitats including open marine habitats up to 300 miles from shore, estuarine waters of coastal lagoons, mouths of large rivers, inshore bays, and ship channels within tropical and temperate waters. Coral reefs and rocky habitats are often used as feeding areas (TPWD, 2015e). Loggerhead sea turtles are benthic feeders, primarily eating mollusks, crustaceans, fish, and other marine animals (FWS, 2015f).

Within the continental U.S, loggerhead sea turtles are known to nest from Texas to Virginia. Similar to the other sea turtle species that occur in Texas, the loss and degradation of nesting and foraging habitat are the primary threats to this species. In addition, anthropogenic impacts resulting from development (e.g., lighting), boat strikes, commercial fishing, pollution, and climate change all contribute to the continued decline of this species. Further, the overutilization (egg or adult harvest) of loggerhead sea turtles for commercial, recreational, scientific, or education purposes has had an adverse impact on the species. However, this impact is less significant in the United States than in the Caribbean and Mediterranean regions.

## **Critical Habitat and Recovery Plans**

In 2014, critical habitat was designated for the loggerhead sea turtle, which includes both marine and terrestrial environments (79 FR 39855-39912). Designated critical habitat includes terrestrial coastal areas that support loggerhead nesting populations as well as marine foraging habitat. A significant portion of the Gulf of Mexico is designated critical habitat for the loggerhead sea turtle, including the entire Texas state coastline (see figure 3.3-8). The designated critical habitat in the Gulf of Mexico (Unit LOGG-S-02) consists of offshore *Sargassum* habitat, which provides essential forage, cover, and transport habitat for post-hatchlings and early juveniles (see figure 3.3-8).

The most recent recovery plan for loggerhead sea turtles was published by the NMFS and FWS in 2008. The population of loggerheads that occurs closest to the Project Site is part of the Northern Gulf of Mexico Recovery Unit. Available data for this population is limited and mostly focused on the extensive breeding populations that occur in Florida. Although the loggerhead does occur in Texas, nesting is very infrequent. The 2008 recovery plan describes multiple conservation efforts that have been enacted or are proposed, primarily in the United States, including protection of nesting habitat, minimizing the adverse effects of beach nourishment and beach cleaning on nesting habitats, reducing light pollution on nesting beaches, reducing nest predation, reducing the effects of vehicular travel on beaches, and eradicating exotic plants on nesting beaches. In addition, efforts to remove physical barriers (e.g., hard armoring, fences) to suitable nesting locations have allowed loggerhead sea turtles access to habitats that would otherwise not be utilized (NMFS and FWS, 2008).

## Species Occurrence Within the Project Site and Along the Vessel Transit Routes

Loggerhead sea turtles have been documented during maintenance dredging along the outer portions of the Brownsville Ship Channel on five occasions since 1995 (COE, 2013). Therefore, there is potential for loggerhead sea turtles to occur within the Brownsville Ship Channel and along vessel transit routes in the Gulf of Mexico.

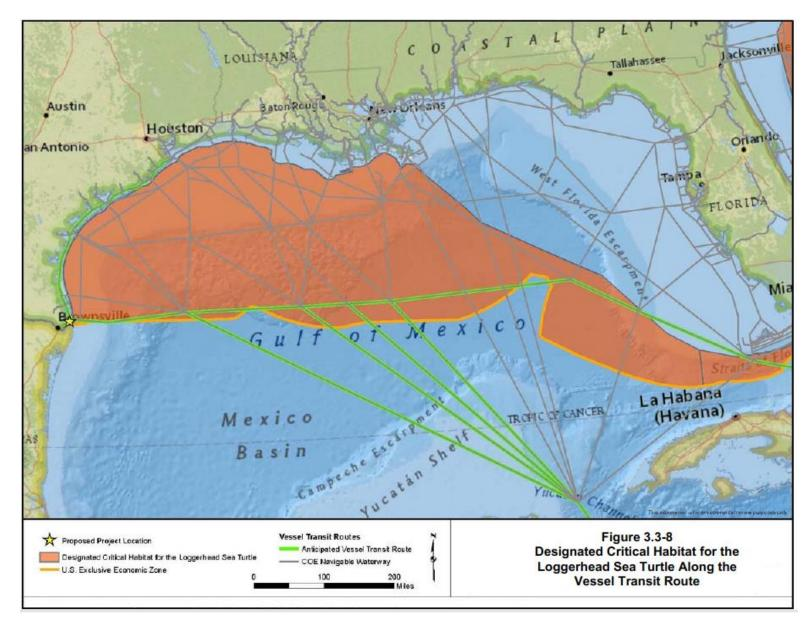


Figure 3.3-8 Designated Critical Habitat for the Loggerhead Sea Turtle Along the Vessel Transit Route

# 4.0 EFFECT ANALYSIS

Based on the information presented in section 2 of this BA, construction and operation of the Project would involve several activities that have the potential to affect listed species, including:

- clearing vegetation during site preparation;
- constructing plant facilities and access roads;
- dredging the proposed berth and maneuvering basin;
- installing piles to support LNG terminal structures;
- lighting associated with construction and operation of the Project;
- increasing roadway traffic during construction and operation;
- increasing marine vessel traffic during construction and operation; and
- operating and maintaining the LNG terminal.

The primary mechanisms by which these activities could potentially impact federally listed species include aquatic and terrestrial habitat loss and/or degradation; generation of underwater and terrestrial noise and vibration; marine vessel or terrestrial vehicle strikes; and introduction of exotic and invasive terrestrial and marine species. These activities could have the following types of direct and indirect effects on federally listed species:

- Direct injury or mortality. The taking<sup>8</sup> of either an individual or population of a federally listed species due to physical injury, extreme stress, or death of an individual.
- Indirect effects from disturbance or displacement. Changing an individual's or population's habitat use or life history pattern due to disturbance from increased noise, vibration, lighting, human activity, visual disturbance, and/or transportation activity; increasing competition for resources or habitat due to displacement of individuals from the Project Site into the territory of other animals; or other indirect effects ultimately causing mortality, decreased fitness, or reduced breeding and recruitment in the future population.
- Direct or indirect effects on habitat for listed species (including but not limited to designated critical habitat). Physical disturbances of habitat that result in alterations in the amount or quality of a habitat. Indirect impacts on habitat can occur through preventing an animal from accessing an optimal habitat (e.g., breeding, forage, or refuge), either by physically preventing use of a habitat or by causing an animal to avoid a habitat. Permanent and temporary impacts on habitat types within the Project Site are provided in table 4.0-1.

<sup>&</sup>lt;sup>8</sup> The ESA defines take as "to harass, harm, pursue, hunt, shoot, wound, trap, capture, collect or attempt to engage in any such conduct." The ESA further defines "harass" as "actions that create the likelihood of injury to listed species to such an extent as to significantly disrupt normal behavior patterns which include, but are not limited to, breeding, feeding or sheltering," and defines "harm" as "significant habitat modification or degradation that results in death or injury to listed species by significantly impairing behavioral patterns such as breeding, feeding, or sheltering."

The following section describes how each of the listed species with the potential to occur in the Action Area could be exposed to Project activities and their anticipated response from potential exposure. Impact avoidance and mitigation measures Texas LNG would implement are also considered in determining the likelihood, magnitude, and significance of the potential impacts described above for each federally listed species.

Impacts on Habitat Types Within the Project Site				
Habitat Type	Barrow (acres)	Temporary Workspace (acres)	Permanent Footprint (acres)	Total Impacted Area (acres)
Barren	1.1	3.5	9.9	14.5
Coastal				
Salt and Brackish High Tidal Marsh	0.0	3.8	31.9	35.7
Sea Ox-eye Daisy Flat	0.0	9.6	54.0	63.6
Tidal Flat	0.0	1.8	42.0	43.8
Gulf Coast				
Salty Prairie	0.0	3.7	13.0	16.7
Open Water	0.0	1.1	32.7	33.8
South Texas				
Loma Evergreen Shrubland	0.0	0.8	63.6	64.4
Loma Deciduous Shrubland	0.3	0.4	14.7	15.4
Loma Grassland	0.5	2.9	20.2	23.6
Project Total <sup>a</sup>	2.0	27.6	282.0	311.5

## 4.1 BIRDS

## 4.1.1 Northern Aplomado Falcon

Field surveys indicated, and the FWS agreed, that suitable foraging habitat for the northern aplomado falcon is present within the Project Site (see figures 3.3-1 and 4.1-1). Specifically, the salt and brackish high tidal marsh, sea ox-eye daisy flat, salty prairie, and loma grassland habitats provide suitable foraging habitat for the northern aplomado falcon. As discussed in section 3.3, the FWS determined that yucca trees within the northwestern portion of the Project Site could provide potentially suitable nesting habitat for this species; however, field surveys conducted in October 2015 determined that the habitat is suboptimal for nesting due to the encroachment of honey mesquite. In addition, wintering bird surveys were conducted at the Project Site in March 2016. Neither the northern aplomado falcon nor suitable stick nests were observed within the Project Site during surveys.

## 4.1.1.1 Potential Impacts

Based on the presence of foraging habitat and potentially suitable nesting habitat in the Project area, as well as documented occurrences of northern aplomado falcon in the Project vicinity, northern aplomado falcons may occur within the Project Site. Northern aplomado falcons foraging within the Project Site could be affected by impacts on foraging habitat as well as increased noise, lighting, and human activity

during construction and operation of the Project. Impacts on foraging habitat for the northern aplomado falcon would primarily be within the northwestern portion of the Project Site. Northern aplomado falcons are known to forage widely throughout the year and high-quality foraging habitat for this species occurs nearby, including within the Laguna Atascosa NWR, where there is ongoing management to promote recovery of the species (FWS, 2014a).

Construction-related activities are likely to deter individuals from foraging in the immediate vicinity of the Project Site; however, this effect is anticipated to be temporary and once the Project begins operation (noise and traffic levels would be reduced during operation; refer to final EIS) some individuals may return to forage within the undisturbed areas of the Project Site.

Flaring typically occurs during startup, shutdown, and in the event of a process upset of an LNG terminal. During operation of the Project, the main flare would be active intermittently, totaling an estimated 15 days per year, although a smaller pilot light would be present when the flares are not in use. Given the infrequency of flaring, impacts on the northern aplomado falcon from flaring are unlikely.

Texas LNG would require artificial lighting during construction and operation of the Project for both safety and to comply with Federal Aviation Administration regulations, which could adversely affect northern aplomado falcons during foraging. Artificial lighting may mask natural light sources (e.g., star or moon light) or result in attraction of avian species, especially in low light, fog, and when there is a low cloud ceiling (Orr et al., 2013). Northern aplomado falcons are largely diurnal, with 90 percent of their active foraging and flying activities occurring between dawn and dusk. However, some individuals may forage in the pre-dawn and post-dusk hours, when artificial lighting could act as an attractant to insects that the species forages on (Keddy-Hector and Dean, 2000). Attraction to artificial lighting could impact individuals if they collide with lighting structures or Project facilities (e.g., storage tanks or communication tower). To minimize the potential effects of lighting on aplomado falcons, Texas LNG has developed a *Facility Lighting Plan*, which would implement measures such as shielding and down-facing lights, as discussed below.

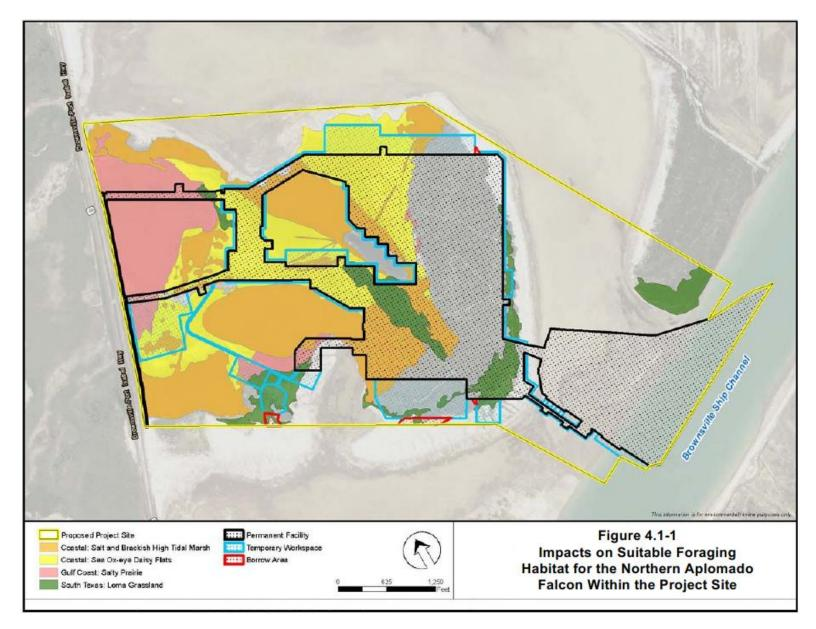


Figure 4.1-1 Impacts on Suitable Foraging Habitat for the Northern Aplomado Falcon Within the Project Site

## 4.1.1.2 Mitigation Measures

Texas LNG has indicated that it would conduct clearing activities outside the nesting season or, if clearing would occur during the nesting season, it would conduct surveys for active nests prior to commencing construction activities. If a Northern aplomado falcon is found, Texas LNG would notify the FWS for recommendations for avoidance. In addition, Texas LNG has proposed general mitigation measures to reduce the potential impacts from construction on wildlife in the area that would apply to this species as well. Measures that would be implemented by Texas LNG include the following:

- Texas LNG modified the location of the administration building, moving the area away from SH 48 to minimize impacts the salty prairie habitat within the Project Site, based on coordination with the FWS.
- During preliminary Project planning, Texas LNG concentrated and collected Project facilities to minimize the Project footprint to the maximum extent practicable.
- Approximately 168.7 acres of potentially suitable habitat for the northern aplomado falcon within the Project Site would not be physically disturbed by construction activities, including salt and brackish high tidal marsh (83.9 acres), sea ox-eye daisy flat (34.9 acres), salty prairie (34.4 acres), and loma grassland (15.5 acres) habitats.
- During construction, Texas LNG would direct nighttime lighting towards construction activity and use the minimum light level necessary to ensure site safety and security.
- The *Facility Lighting Plan* for operation of the LNG terminal<sup>9</sup> outlines the lighting that would be installed at the facility including down-facing lights with shielding needed to meet regulatory standards and minimize fugitive lighting. Facility lighting would be chosen to minimize the horizontal emission of light away from intended areas, and shielding would help minimize impacts on birds (e.g., northern aplomado falcon) and other wildlife while providing the illumination needed to ensure security and safe operation of the facility. In addition, for structures that are greater than 200 feet and require aviation safety lights in accordance with FAA regulations, Texas LNG would minimize potential impacts on birds (e.g., northern aplomado falcon) from collisions with structures at night by utilizing flashing lights rather than non-flashing lights.

## 4.1.1.3 Determination of Effect

Construction of the Project would impact 139.6 acres of potentially suitable foraging habitat for the northern aplomado falcon. As discussed in section 1.4, the FWS did not concur with our determination of *not likely to adversely affect* for the northern aplomado falcon; however, there is a 99-year Safe Harbor Agreement that authorizes "take" on property owned by the Brownsville Navigation District.

## 4.1.2 Piping Plover

Field surveys conducted by Texas LNG indicated that suitable wintering habitat for the piping plover is present within tidal flats and adjacent upland habitat at the Project Site (see figures 3.3-2 and 4.1-2). However, no piping plovers were observed at the Project Site during surveys conducted in October 2015 and March 2016.

<sup>&</sup>lt;sup>9</sup> Texas LNG's Facility Lighting Plan is available on eLibrary under Accession No. 20160511-5281.

## 4.1.2.1 Potential Impacts

Piping plovers within the Action Area could be affected by modification of wintering habitat within the Project Site; increased noise, flaring and artificial lighting, and human activity; mortality due to interaction with construction activities; and the introduction of invasive species due to ballast water discharges. The potential impacts are described below.

A total of 43.8 acres of potentially suitable wintering habitat within tidal flats and adjacent upland areas would be affected by construction and operation of the Project. The majority of the impacted habitat (42.0 acres) would be permanently modified by the operation of the berth and maneuvering basin. The remaining 1.8 acres of tidal flat habitat would be used for temporary workspace. The remaining 120.6 acres of suitable tidal flat habitat within the Project Site for wintering piping plovers would be undisturbed by construction activities, as depicted on figure 4.1-2. To minimize the potential for construction activities to increase erosion and sedimentation to adjacent tidal flat habitat, Texas LNG would install erosion control structures in accordance with its ECP. Temporary erosion and sediment control devices include, but are not limited to, sediment barriers (e.g., silt fence, straw bales, biologs), stormwater diversions, mulch, and revegetation. Where tidal flats are adjacent to and downslope of construction work areas, sediment barriers would be installed along the edge of these areas, as necessary to prevent sediment flow into the tidal flat. If sediment barriers are in use, when the depth of sediment reaches about one-third of the height, the sediment must be removed. Erosion and sediment control structures would be maintained at all times, as required in the Project construction documents and as required by all applicable permits.

Tidal flats within the Project Site are composed of unvegetated mud flats that under normal conditions would be frequently inundated by water, although surveys indicate that flats within the Project Site have a reduced hydrologic connection to tidal waters due to a series of construction projects surrounding channel in the 1930s and 1950s. Periodic tidal inundation is important for replenishing invertebrate prey, reducing salinity, and providing nutrients to tidal flat systems; flats without such inundation may be ecologically impoverished and hypersaline, as is the case within tidal flats at the Project Site. For this reason, tidal flats within the Project Site are considered to be of moderate quality.

During an October 2015 site visit with Texas LNG, the FWS indicated that dredging of the maneuvering basin could open up tidal exchange to the surrounding areas, effectively enhancing the existing tidal flat habitat and restoring function, provided that the slope protection that Texas LNG installs within the maneuvering basin is below tide levels and does not create a barrier for tidal exchange. As suggested by the FWS, Texas LNG designed its slope protection to allow tidal exchange in the surrounding tidal flats following the completion of dredging activities by not extending above MLLW. While dredging of the maneuvering basin would result in the permanent conversion of tidal flats to open water habitat, it would result in beneficial impacts on surrounding tidal flats by restoring natural tidal exchange. Therefore, dredging of the Texas LNG marine berth would likely restore tidal flats north of the Texas LNG Project Site, potentially creating or enhancing habitat for shorebirds, including the piping plover.

In addition, disturbance and displacement from foraging habitats within the Action Area could occur as a result of Project-related noise, flaring and other artificial lighting, and human activity, which would deter individuals from foraging in undeveloped portions of the Project Site and nearby suitable habitats but not completely preclude it. Studies of wintering piping plovers have documented that disturbance reduces time spent foraging and increases energy expenditure (Burger, 1991; Zonick and Ryan, 1995), but individuals readily move to nearby suitable and available habitats following disturbance and resume normal activity quickly, usually without suffering reduced survivorship unless disturbance is frequent, long term, and unpredictable, which limit individuals' ability to habituate to or tolerate the disturbance. Disturbance that occurs during periods of poor food abundance or availability and/or adverse weather conditions (e.g., cold weather, wind, and precipitation) is more stressful on individuals, to the

degree of affecting survivorship, than disturbance that occurs during mild conditions (Smit and Visser, 1993; Goss- Custard et al., 2006).

Because piping plovers exhibit a high degree of fidelity to wintering areas, which often include several suitable areas in close proximity to the proposed Project, and construction-related disturbances would be relatively continuous, it is expected that piping plovers in the vicinity of the Project Site would be permanently displaced into nearby areas of suitable habitat. Although this could increase density within neighboring areas of suitable habitat, normal behavior is expected to resume quickly. Further, winters in south Texas are relatively mild; thus further reducing the potential for displacement to adversely affect the survivorship of wintering piping plovers.

Individuals displaced as a result of habitat modification and activity within the Project Site would likely easily relocate to nearby suitable habitats. Tidal flats are a naturally dynamic environment, changing over time due to natural and anthropogenic changes including, but not limited to, sedimentation and sand deposition patterns, encroachment of vegetation, and storms. As such, plovers are adapted to changing conditions and exhibit low fidelity to specific wintering sites, but instead return each year to a general area (e.g., Gulf Coast of south Texas) where they select specific sites that contain suitable foraging, roosting, and sheltering habitat components. High quality wintering habitat for the piping plover occurs at nearby offsite locations including the Laguna Atascosa NWR and Designated Critical Habitat Unit TX-1 (see additional discussion below). These habitats are not expected to be at or near carrying capacity for wintering shorebirds given the extent of suitable habitats in the region so Project-related displacement is not expected to adversely affect the species.

Further, individuals displaced from the Action Area would likely return to the tidal flat habitat adjacent to the Project Site once operation begins, given that operation of the Project would generally have a much lower activity and noise level. Creation of the maneuvering basin would reintroduce tidal inundation of the tidal flats adjacent to the Project Site, which would likely increase invertebrate prey diversity and abundance within months after inundation. This could significantly improve the quality of foraging habitat for plovers within the Action Area following construction.

Mortality of piping plovers from interaction with Project activities is unlikely. Wintering plovers are highly vigilant and very mobile so they would likely be displaced from the Project Site if present when construction activities commence. Nevertheless, per FWS request, Texas LNG would conduct pre-construction surveys within tidal flats in the vicinity of the berth and maneuvering basin to confirm that piping plovers are not present when marine pile driving and dredging activities commence.

During operation of the Project, there is potential for wintering piping plovers to be injured or killed during operation of the flares and/or due to collision with LNG terminal facilities. The flares would be used during start up, shutdown, and non-routine venting of excess pressure. Texas LNG estimates that each train would have one shutdown/start up per year requiring a total of 372 hours of flaring with the main flare and 264 hours of flaring with the marine flare, annually. Use of the flares for planned maintenance activities would be limited to daylight hours to the extent practical; thereby limiting potential impacts on birds. Further, start-up and maintenance events would be planned by Texas LNG to avoid inclement weather and during migration when the risk of bird mortalities from attraction to the flares would be the highest. The infrequency of flaring makes it highly unlikely to result in injury or take of the piping plover, which is a diurnal species that is present in south Texas during the winter months (Bourne, 1979; Russell, 2005). Similarly, research indicates that the potential for a piping plover to be injured or killed due to collision with terminal facilities is low, and is most likely to occur during migration (Russell, 2005). As with flaring, poor weather (e.g., fog, storms, and low cloud cover) can exacerbate the effect of bird attraction to lights (Ronconi et al., 2015). Texas LNG would minimize the potential for bird strikes by implementing its

*Facility Lighting Plan*, which would minimize the occurrence of stray light and thus reduce the potential for collision.

Suitable habitat for the piping plover within the Project Site could be impacted during construction and operation of the Project through the accidental release of hazardous substances, such as lubricants or fuel. To counteract this potential, Texas LNG would adhere to its SPRP, which addresses personnel training, secondary containment design, hazardous substance storage and disposal procedures, refueling areas, spill response procedures, mitigation measures, and the Best Management Practices designed to reduce or eliminate potential adverse impacts on sensitive resources.

LNG carriers would discharge ballast water while berthed at the LNG terminal, which could introduce invasive plant or animal species to the Brownsville Ship Channel and related tidally influenced habitats. Invasive species compete with native species for food and space and can quickly cause a reduction in native species diversity and abundance and degrade the overall health of ecosystems. They can also cause algal blooms and hypoxic conditions, affecting all trophic levels of the aquatic ecosystem. Transport in ships' ballast water and ballast sediments is the leading means of unintentionally moving a broad range of aquatic species throughout the world and from state to state (U.S. Geological Survey, 2013). Introduction of invasive marine invertebrates, such as snails, could adversely affect forage quality for wintering piping plovers that forage on the tidal flats.

In 2012, the Coast Guard amended its ballast water management regulations by establishing a standard for the allowable concentration of living organisms in ballast water discharged in U.S. waters. Further, the International Maritime Organization adopted measures outlined by the BWM Convention to prevent the introduction of non-native species through ballast water exchange in 2017. The Coast Guard also established engineering equipment requirements and an approval process for ballast water treatment systems installed on ships. All ships calling at U.S. ports and intending to discharge ballast water must either carry out open sea exchange of ballast water or ballast water treatment, in addition to fouling and sediment management. Ships are required to keep logs documenting their open water ballast exchanges or ballast water treatment to comply with the Coast Guard's regulations. With the implementation of these mandatory practices required by the Coast Guard and the International Maritime Organization, introduction of aquatic invasive species through ballast water exchange is not anticipated.

## 4.1.2.2 Mitigation Measures

Texas LNG has committed to conducting pre-construction surveys to ensure that federally listed species (e.g., piping plover) are not present within the berth, maneuvering basin, and/or dredge disposal area prior to the start of marine pile driving and dredging activities. In addition, several measures have been proposed by Texas LNG to avoid or minimize Project related impacts on wintering piping plovers, including the following:

- During preliminary Project planning, Texas LNG concentrated and collocated Project facilities to minimize the Project footprint to the maximum extent practicable and concentrate the development in upland locations outside of piping plover habitat.
- Approximately 120.6 acres of tidal flat habitat for the piping plover would be undisturbed within the Project Site.
- Texas LNG designed the maneuvering basin to allow tidal exchange to nearby low elevation areas. Areas connected to the maneuvering basin lower than the tide level would receive unrestricted tidal exchange. This design feature would likely cause increased

sediment transfer into the maneuvering basin and increased maintenance dredging cost and frequency; however, it would improve the functional quality of the nearby tidal flats.

- Texas LNG would adhere to federal regulations and best management practices relating to ballast water exchange.
- The Project-specific ECP and SWPPP would be implemented to avoid impacts on suitable wintering habitat for the piping plover beyond the approved construction footprint.
- During construction, Texas LNG would direct nighttime lighting towards construction activity and use the minimum light level necessary to ensure site safety and security.
- The *Facility Lighting Plan* for operation of the LNG terminal outlines the lighting to be installed at the facility, including down facing lights with shielding needed to meet regulatory standards and minimize fugitive lighting. Facility lighting would be chosen to minimize the horizontal emission of light away from intended areas, and shielding would help minimize impacts on birds (e.g., piping plover) and other wildlife while providing the illumination needed to ensure security and safe operation of the facility. In addition, for structures that are greater than 200 feet and require aviation safety lights in accordance with FAA regulations, Texas LNG would minimize potential impacts on birds (e.g., piping plover) from collisions with structures at night by utilizing flashing lights rather than non-flashing lights.

## **4.1.2.3 Determination of Effect**

Construction and operation of the Project would impact 43.8 acres of suitable wintering habitat for the piping plover. However, given that the piping plover has not been observed within the Project Site during surveys in 2015 and 2016, that suitable wintering habitat impacted by construction of the Project is common in the region, and that 120.6 acres of suitable wintering habitat would be undisturbed within the Project Site, impacts from the Project are not expected to have a measurable effect on the species. Further, the Project has the potential to increase tidal inundation of the tidal flats following creation of the maneuvering basin. With implementation of Texas LNG's proposed measures, we have determined that the Project *is not likely to adversely affect* the piping plover. The FWS concurred with this determination in a letter dated February 8, 2019.

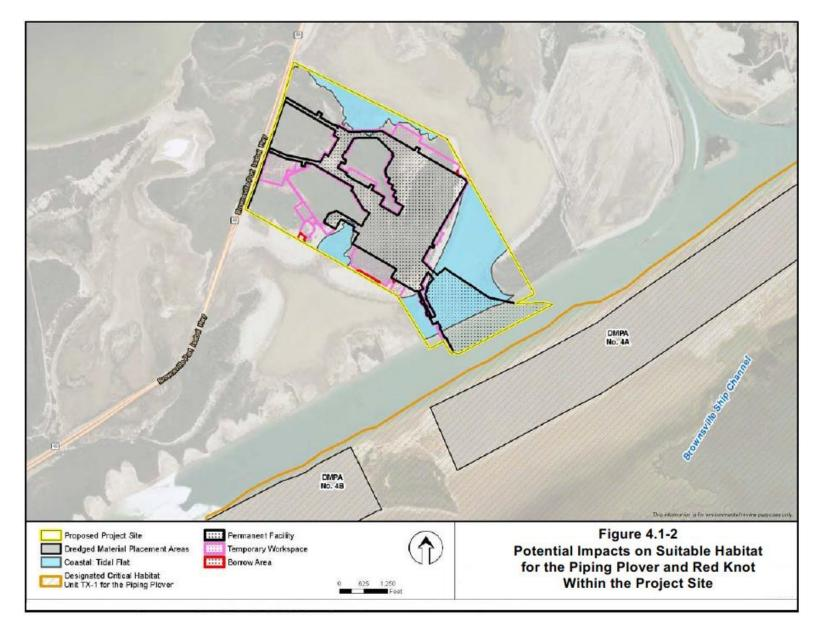


Figure 4.1-2 Potential Impacts on Suitable Habitat for the Piping Plover and Red Knot Within the Project Site

## 4.1.2.4 Designated Critical Habitat

As discussed in section 3.3.1.2, designated critical habitat for wintering piping plovers (Unit TX-1: South Bay and Boca Chica), occurs approximately 950 feet south of the Project Site, across the Brownsville Ship Channel. Potential impacts on designated critical habitat for the piping plover include modification due to dredged material placement and increased shoreline erosion as a result of vessel transit along the Brownsville Ship Channel and within the maneuvering basin.

One of the alternatives being considered by Texas LNG for the placement of up to approximately 3.9 million cubic yards of dredged material is the use of PA 4A, which is within Unit TX-1. However, as described in section 3.3.1.2, PA 4A no longer contains the PCEs for wintering habitat because the dredged materials have raised the ground level and effectively cut off water flow that is required for a tidal flat.

Construction and operation of the Project would result in increased vessel traffic within the Brownsville Ship Channel, including the proposed maneuvering basin. Up to 74 LNG carriers are expected to call on the LNG terminal annually during operation of the Project, which could increase wave activity and resulting shoreline erosion along the shoreline of Unit TX-1. However, the shoreline adjacent to Unit TX-1 has been substantially modified to accommodate PA 4A. In addition, LNG carriers and other support vessels are anticipated to travel at a low vessel speed (less than 8 knots per hour within the channel [NMFS, 2013]). Further, the Brownsville Ship Channel was specifically constructed to provide access for maritime commerce and to support high levels of deep-draft vessel traffic. As such, potential impacts on designated critical habitat for the piping plover would be negligible.

Because designated critical habitat along the Brownsville Ship Channel has been modified by previous and ongoing use for dredged material placement, and considering the low vessel speed of LNG carriers and other support vessels, construction and operation of the Texas LNG Project would result in *no adverse modification of designated critical habitat* for the piping plover. The FWS concurred with this determination in a letter dated February 8, 2019.

## 4.1.3 Red Knot

Field surveys identified potentially suitable migratory stopover and wintering habitats for the red knot within tidal flats at the Project Site (see figures 3.3-2 and 4.1-2). There were no red knots observed at the Project Site during surveys conducted in October 2015 and March 2016.

## 4.1.3.1 Potential Impacts

Red knots within the Action Area could be affected by modifications to migratory stopover and wintering habitats within the Project Site; increased noise, flaring and artificial lighting, and human activity; mortality due to interaction with construction activities; accidental spills or leaks of hazardous materials, and the introduction of invasive species due to ballast water discharges. Given similar life histories, seasonal occurrence, and habitat requirements, the majority of these impacts would be similar to those described above for the piping plover (see section 4.1.2.1). However, the red knot has a higher sensitivity to human disturbance than the piping plover. Therefore, potential impacts on the red knot due to increased noise, artificial lighting, and human activity associated with construction and operation of the Project are discussed in additional detail below.

Based on foraging data from multiple species of shorebirds and gulls, red knots spent significantly less time foraging than did the other species, largely because they devoted more time to being vigilant (Burger et al., 2007). This same study documented that foraging red knots left beaches when disturbed by anthropogenic activity and did not return to pre-disturbance abundance within the 10-minute study

observation period. The results of this study indicate that red knots are sensitive to disturbance. Red knots that are present at or in the immediate vicinity of the Project during construction activities (in particular, dredging and pile driving activities) would likely be displaced from the Action Area. However, suitable red knot wintering habitat is common in the vicinity of the Project Site, so displaced individuals would likely relocate to nearby suitable habitats. These habitats are not expected to be at or near carrying capacity for wintering shorebirds given the extent of suitable habitats in the region so displacement is not expected to adversely affect the species.

Approximately 120.6 acres of migratory stopover and wintering habitats for the red knot within the Project Site would remain undisturbed following development of the Project. Although it is likely that this species would avoid the Project Site during more active periods of operation (e.g., when an LNG carrier is docked at the terminal and there is increased human activity within the Project Site), the red knot may utilize tidal flat habitats within the Project Site during operation when human activity levels are low. In addition, similar to the piping plover, the red knot would also benefit from restoration of the tidal flats north of the Project Site which is likely to result from dredging of the Texas LNG marine berth (see section 4.1.2.1).

## 4.1.3.2 Mitigation Measures

Texas LNG would conduct pre-construction surveys to ensure that federally listed species (e.g., red knot) are not present within the berth, maneuvering basin, and/or dredge disposal area prior to the start of marine pile driving and dredging activities.

Additionally, Texas LNG would implement the following mitigation measures to reduce the potential impacts from construction on piping plover and this species including the following:

- During preliminary Project planning, Texas LNG concentrated and collocated Project facilities to minimize the Project footprint to the maximum extent practicable and concentrate the development in upland locations outside of red knot habitat.
- Approximately 120.6 acres of tidal flat habitat for the red knot would be undisturbed within the Project Site.
- Texas LNG would adhere to federal regulations and best management practices relating to ballast water exchange.
- The Project-specific ECP and SWPPP would be implemented to avoid impacts on suitable migratory stopover and wintering habitats for the red knot beyond the approved construction footprint.
- During construction, Texas would direct nighttime lighting towards construction activity and use the minimum light level necessary to ensure site safety and security.
- The *Facility Lighting Plan* for operation of the LNG terminal outlines the lighting to be installed at the facility including down facing lights with shielding needed to meet regulatory standards and minimize fugitive lighting. Facility lighting would be chosen to minimize the horizontal emission of light away from intended areas, and shielding would help minimize impacts on birds (e.g., red knot) and other wildlife while providing the illumination needed to ensure security and safe operation of the facility.

#### 4.1.3.3 Determination of Effect

Construction and operation of the Project would impact 40.8 acres of suitable migratory and wintering habitat for the red knot. However, given that the red knot has not been observed within the Site during surveys in 2015 and 2016, that suitable habitat impacted by construction of the Project is common in the region, and that approximately 120.6 acres suitable habitat would be undisturbed within the Project Site, impacts from the Project are not expected to have a measurable effect on the species. With implementation of Texas LNG's proposed measures, we have determined that the Project *is not likely to adversely affect* the red knot. The FWS concurred with this determination in a letter dated February 8, 2019.

#### 4.1.4 Whooping Crane

Suitable wintering habitat is present at the Project Site within the salt and brackish high tidal marsh, sea ox-eye daisy flats, tidal flat, and salty prairie. Whooping cranes winter along the Texas coast, primarily in the Aransas NWR located approximately 145 miles north of the Project site; however, there have been documented sightings within Cameron County as recent as 2015 (eBird, 2018).

#### 4.1.4.1 Potential Impacts

Based on the presence of suitable wintering habitat in the Project area, as well as documented occurrences of whooping cranes in the Project vicinity, whooping cranes may occur within the Project Site. Whooping cranes within the Project Site could be affected by modifications to wintering habitats within the Project Site; increased noise, flaring and artificial lighting, and human activity; mortality due to interaction with construction activities; accidental spills or leaks of hazardous materials; and the introduction of invasive species due to ballast water discharges.

The majority of the sea ox-eye daisy flats within the Project Site are in the central portion of the Site between salty prairie and salt and brackish high tidal marsh habitats, all partially bounded by tidal flats on the northeast, southwest, and southeast portions of the Site. A total of 159.8 acres of suitable habitat for the whooping crane would be impacted by construction of the Project, including 140.9 acres that would be permanently impacted during operation or would not be restored to preconstruction contours. To minimize the potential for construction activities to increase erosion and sedimentation to adjacent suitable habitat, Texas LNG would install erosion control structures in accordance with its ECP. Temporary erosion and sediment control devices include, but are not limited to, sediment barriers (e.g., silt fence, straw bales, biologs), stormwater diversions, mulch, and revegetation. Where suitable habitat is adjacent to and downslope of construction work areas, sediment barriers would be installed along the edge of these areas, as necessary to prevent sediment flow into the tidal flat. If sediment barriers are in use, when the depth of sediment reaches about one-third of the height, the sediment must be removed. Erosion and sediment control structures would be maintained at all times, as required in the Project construction documents and as required by all applicable permits.

As discussed in section 4.1.2 and presented in table 3.1-1, tidal flats within the Project Site are composed of unvegetated mud flats that under normal conditions would be frequently inundated by water, although surveys indicate that flats within the Project Site have a reduced hydrologic connection to tidal waters. For this reason, tidal flats within the Project Site are considered to be of moderate quality. Tidal flats are a naturally dynamic environment, changing over time due to natural and anthropogenic changes including, but not limited to, sedimentation and sand deposition patterns, encroachment of vegetation, and storms. Similarly, sea ox-eye daisy flats, salty prairie, and salt and brackish high tidal marsh within the Project Site are all considered to be of moderate quality due to reduced hydrologic connection to tides (sea ox-eye daisy flats and salt and brackish high tidal marsh) and encroachment of woody species (salty prairie

and salt and brackish high tidal marsh). Nevertheless, individuals displaced as a result of habitat modification and activity within the Project Site would likely easily relocate to nearby suitable habitats.

## 4.1.4.2 Mitigation Measures

Texas LNG has not proposed any mitigation measures specific to the whooping crane; however, general mitigation measures to reduce the potential impacts from construction on wildlife in the area apply to this species as well. Measures implemented by Texas LNG include the following:

- During preliminary Project planning, Texas LNG concentrated and collocated Project facilities to minimize the Project footprint to the maximum extent practicable and concentrate the development in upland locations outside of whooping crane habitat.
- Approximately 273.8 acres of potentially suitable habitat for the whooping crane within the Project Site would not be physically disturbed by construction activities, including salt and brackish high tidal marsh (83.9 acres), sea ox-eye daisy flat (34.9 acres), salty prairie (34.4 acres), and tidal flat (120.6 acres) habitats.
- The Project-specific ECP and SWPPP would be implemented to avoid impacts on suitable wintering habitats for the whooping crane beyond the approved construction footprint.
- Texas LNG would adhere to federal regulations and best management practices relating to ballast water exchange.
- During construction, Texas LNG would direct nighttime lighting towards construction activity and use the minimum light level necessary to ensure site safety and security.
- The *Facility Lighting Plan* for operation of the LNG terminal outlines the lighting that would be installed at the facility including down-facing lights with shielding needed to meet regulatory standards and minimize fugitive lighting. Facility lighting would be chosen to minimize the horizontal emission of light away from intended areas, and shielding would help minimize impacts on birds (e.g., whooping crane) and other wildlife while providing the illumination needed to ensure security and safe operation of the facility.

## 4.1.4.3 Determination of Effect

As discussed in section 3.3.1.4, suitable wintering habitat is present at the Project Site and whooping cranes have been observed within the Laguna Atascosa NWR. If whooping cranes are present within the Project area at the time of Project construction, they would likely relocate to nearby suitable habitat. Operation of the Project would permanently remove suitable wintering habitat from the Project area. However, abundant suitable habitat exists in the Project area, such as that present in the Laguna Atascosa NWR. Due to the potential presence of whooping cranes within the Project area we have determined that the Project *is not likely to adversely affect* the whooping crane. The FWS concurred with this determination in a letter dated February 8, 2019.

# 4.1.5 Eastern Black Rail

Suitable foraging, breeding, and sheltering habitats for wintering and resident eastern black rails within the Project Site occur within the salt and brackish high tidal marsh and the portion of the PEM

wetland in the center of the Site characterized as open water. There were no eastern black rails observed at the Project Site during surveys conducted in October 2015 and March 2016.

## 4.1.5.1 Potential Impacts

Based on the presence of suitable wintering habitat in the Project area, eastern black rails may occur within the Project Site. Eastern black rails within the Project Site could be affected by modification of wintering habitats within the Project Site; increased noise, flaring and artificial lighting, and human activity; mortality due to interaction with construction activities; accidental spills or leaks of hazardous materials; and the introduction of invasive species due to ballast water discharges.

Construction-related activities are likely to deter individuals from foraging in the immediate vicinity of the Project Site; however, this effect is anticipated to be temporary and once the Project begins operation (noise and traffic levels would be reduced during operation; refer to final EIS) some individuals may return to forage within the undisturbed areas within the Project Site.

Flaring typically occurs during startup, shutdown, and in the event of a process upset of an LNG terminal. During operation of the Project, the main flare would be active intermittently, totaling an estimated 15 days per year, although a smaller pilot light would be consistently lit. Given the infrequency of flaring, impacts on the eastern black rail from flaring are unlikely.

The portion of the PEM wetland in the center of the Site that is considered suitable habitat for the eastern black rail (see section 3.3.1.5) is immediately surrounded by salt and brackish high tidal marsh (which is also suitable habitat for the eastern black rail), salty prairie, and loma deciduous shrubland. Remaining areas of salt and brackish high tidal marsh within the Project Site are scattered throughout the Site with larger portions in the southwestern, northwestern, northeastern, and center of the Site. A total of 35.7 acres of suitable habitat (salt and brackish high tidal marsh only) for the eastern black rail would be impacted by construction of the Project, including 31.9 acres that would be permanently impacted during operation or would not be restored to preconstruction contours. None of the PEM wetland identified as suitable habitat for the eastern black rail will be impacted by the Project. To minimize the potential for construction activities to increase erosion and sedimentation to adjacent suitable habitat, Texas LNG would install erosion control structures in accordance with its ECP. Temporary erosion and sediment control devices include, but are not limited to, sediment barriers (e.g., silt fence, straw bales, biologs), stormwater diversions, mulch, and revegetation. Where suitable habitat is adjacent to and downslope of construction work areas, sediment barriers would be installed along the edge of these areas, as necessary to prevent sediment flow into the suitable habitat. If sediment barriers are in use, when the depth of sediment reaches about one-third of the height, the sediment must be removed. Erosion and sediment control structures would be maintained at all times, as required in the Project construction documents and as required by all applicable permits.

As discussed in section 4.1.2 and presented in table 3.1-1, salt and brackish high tidal marsh within the Project Site is considered to be of moderate quality due to reduced hydrologic connection to tides and encroachment of woody species. Nevertheless, individuals displaced as a result of habitat modification and activity within the Project Site would likely easily relocate to nearby suitable habitats.

# 4.1.5.2 Mitigation Measures

Texas LNG has not proposed any mitigation measures specific to the eastern black rail; however, general mitigation measures to reduce the potential impacts from construction on wildlife in the area apply to this species as well. Measures implemented by Texas LNG include the following:

- During preliminary Project planning, Texas LNG concentrated and collocated Project facilities to minimize the Project footprint to the maximum extent practicable and concentrate the development in upland locations outside of eastern black rail habitat.
- Approximately 83.9 acres of potentially suitable habitat (salt and brackish high tidal marsh habitat only) for the eastern black rail within the Project Site would not be physically disturbed by construction activities. In addition, none of the portion of the PEM wetland in the center of the Project Site characterized as open water habitat would be physically disturbed during construction.
- The Project-specific ECP and SWPPP would be implemented to avoid impacts on suitable wintering habitats for the eastern black rail beyond the approved construction footprint.
- Texas LNG would adhere to federal regulations and best management practices relating to ballast water exchange.
- During construction, Texas LNG would direct nightime lighting towards construction activity and use the minimum light level necessary to ensure site safety and security.
- The *Facility Lighting Plan* for operation of the LNG terminal outlines the lighting that would be installed at the facility including down-facing lights with shielding needed to meet regulatory standards and minimize fugitive lighting. Facility lighting would be chosen to minimize the horizontal emission of light away from intended areas, and shielding would help minimize impacts on birds (e.g., eastern black rail) and other wildlife while providing the illumination needed to ensure security and safe operation of the facility.

## 4.1.5.3 Determination of Effect

Construction and operation of the Project would impact 35.7 acres of suitable habitat for the eastern black rail. However, given that the eastern black rail has not been observed within the Project Site during wintering bird surveys in March 2016, that suitable habitat is common in the region, and that 83.9 acres (in addition to the portion of the PEM wetland in the center of the Project Site characterized as open water) of suitable habitat would be undisturbed within the Project Site, impacts from the Project are not expected to have a measurable effect on the species. With implementation of Texas LNG's proposed measures, we have determined that the Project *is not likely to jeopardize the continued existence* of the eastern black rail.

## 4.2 MAMMALS

#### 4.2.1 Ocelot

Suitable habitat for the ocelot within the Project Site includes areas of loma deciduous shrubland, loma evergreen shrubland, and loma grassland habitats, as depicted on figures 3.3-5 and 4.2-1. However, areas of potentially suitable habitat within the Site are fragmented and isolated from nearby large blocks of intact habitats on all sides by SH 48, tidal flats, dredged material PAs, and the Brownsville Ship Channel. The Laguna Atascosa NWR, part of the South Texas Refuge Complex, is located across SH 48 from the Project Site. Although the exact number of ocelots is unknown (due to ongoing changes in population size and the elusive nature of the species), there are currently 15 ocelots with tracking collars in the Laguna Atascosa NWR population (FWS, 2016). The FWS confirmed that the Project Site is neither considered to contain or be part of a larger block of suitable breeding habitat for ocelots, nor have collared ocelots been tracked on the Project Site. However, the ocelot may use the Project Site for foraging and movement between preferred habitats. Biological surveys conducted in October 2015 documented feline tracks within the Site that are typical of ocelot, based on the shape of the metacarpal pad and overstep. Positive identification of the tracks was not possible due to the condition of the tracks and known occurrence of bobcats within the Project Site, which have similar tracks.

## 4.2.1.1 Potential Impacts

If present within the Action Area, ocelot could be affected by a reduction in foraging/transient habitats within the Project Site; increased noise, lighting, and human activity; and mortality due to interaction with roadway traffic. These potential impacts are described below.

A total of 132.5 acres of potentially suitable loma habitats are present within the Project Site, of which 103.4 acres would be impacted by construction of the Project. As depicted on figure 4.2-1, the majority of the impacted habitat within the Project Site (63.6 acres of loma evergreen shrubland, 20.2 acres of loma grassland, and 14.7 acres of loma deciduous shrubland) would be permanently impacted by operation of the Project. An additional 4.9 acres of habitat would be used for temporary workspace and laydown areas, which would be seeded, and allowed to revegetate following construction activities. The remaining 29.1 acres of loma habitats within the Site would be undisturbed by construction activities. Although 34.0 acres of loma habitats within the Site would be either undisturbed or allowed to revegetate, these areas would no longer provide potentially suitable foraging/transient habitats for the ocelot and Gulf Coast jaguarundi (see section 4.2.2) due to their small size and isolation from other tracts of suitable habitat. The loss of 132.5 acres of potentially suitable foraging/transient habitats within the Project Site represents less than 1 percent of the approximately 19,200 acres of dense thornscrub habitat within a 13.7-mile radius around the Laguna Atascosa NWR (FWS, 2010a). In addition, the Lower Rio Grande Valley NWR, located south of the Project Site (see figure 3.3-3), encompasses almost 80,000 acres of federally protected land, including thornscrub and dense bunchgrass habitats that are suitable for and ocelot and jaguarundi (FWS, 2013b). Further, there are several programs underway focused on restoring suitable habitat for the jaguarundi and ocelot, including the following:

- The Ocelot Habitat Restoration Plan was finalized by the Laguna Atascosa NWR in 2012, which targets areas for habitat restoration within the refuge (FWS, 2012).
- The Burned Area Emergency Response program operated by the South Texas Refuge Complex provides funding for restoration of wildfire-affected areas involving invasive grass control and revegetation with native brush species in an effort to increase the amount of suitable jaguarundi and ocelot habitat on NWR managed lands.
- The Lower Rio Grande Valley NWR and partners have been collaborating since 1979 to create a wildlife corridor that connects the Lower Rio Grande Valley NWR with the Laguna Atascosa NWR (FWS, 2015f). A key purpose of the corridor is to connect habitats within the two refuges to facilitate the safe movement of ocelot, jaguarundi, and other wide-ranging wildlife species. The corridor is not yet complete and efforts to incorporate more lands into the corridor and to restore degraded lands within the corridor are ongoing (FWS, 2015f).

Ocelots exhibit significant habitat plasticity, successfully adapting to agricultural or otherwise disturbed landscapes and dispersing widely in search of prey and/or undisturbed habitats (de Oliveira, 1998; Nowak, 1999). As such, avoidance of, or displacement from the Project Site would not have a measurable effect on the ocelot.

Although the ocelot is less sensitive to elevated noise and human activity than the jaguarundi (see section 4.2.2.1), it is expected that if an ocelot is present within the Action Area when construction activities commence, it would likely be permanently displaced to nearby areas of suitable habitat within the Laguna Atascosa NWR. However, because potential use of the Project Site is currently limited to transient individuals, permanent displacement from the Project Site is not expected to have an adverse effect on the species.

The three major threats to the ocelot population include loss of habitat, road mortalities, and genetic isolation (Haines et al., 2005a). There is potential for increased vehicle traffic along SH 48 to result in the injury of ocelot. Collisions with motor vehicles account for approximately 45 percent of ocelot mortality followed by 35 percent from natural causes, and the remaining 20 percent are unknown (Haines et al., 2005b). However, traffic associated with construction and operation of the Project would largely occur during daytime hours, when the ocelot is inactive. In addition, the conversion of suitable foraging/transient habitat within the Project Site would further reduce the likelihood of ocelots crossing SH 48, thereby minimizing the potential for vehicle strike. Further, the facility fence would not extend all the way to SH 48. Finally, ocelot moving between areas of suitable habitat may utilize an existing underpass beneath SH 48, which was constructed at a known ocelot crossing of the Brownsville Ship Channel 3.8 miles west of the Project Site, thereby avoiding the potential for collision with Project-related traffic. Therefore, the Project would not further contribute to ocelot population declines through increased genetic isolation.

## 4.2.1.2 Mitigation Measures

Texas LNG has proposed the following measures to avoid or minimize project-related impacts on wildlife, including the ocelot:

- During preliminary Project planning, Texas LNG concentrated and collocated Project facilities to minimize the Project footprint to the maximum extent practicable.
- Texas LNG would implement a training and awareness program for all personnel constructing or accessing the LNG terminal, which would teach personnel about the natural history and endangerment factors for the ocelot, and the responsibilities of personnel in preventing vehicular impacts on the species.
- The *Facility Lighting Plan* for operation of the LNG terminal outlines the lighting to be installed at the facility, including downfacing lights with shielding needed to meet regulatory standards and minimize fugitive lighting. Facility lighting would be chosen to minimize the horizontal emission of light away from intended areas, and shielding would help minimize impacts on nocturnal wildlife (e.g., ocelot) while providing the illumination needed to ensure security and safe operation of the facility.

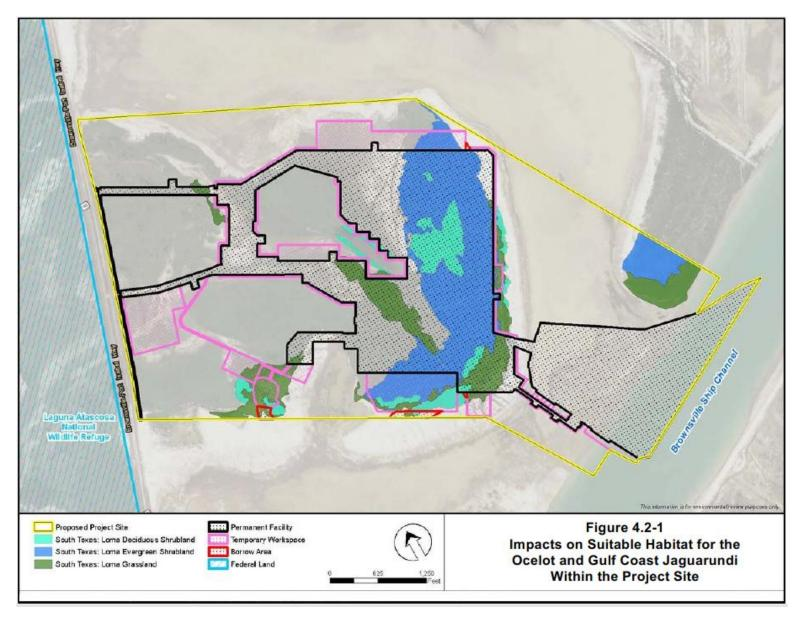


Figure 4.2-1 Impacts on Suitable Habitat for the Ocelot and Gulf Coast Jaguarundi Within the Project Site

#### **4.2.1.3 Determination of Effect**

Habitats that would be impacted by the Project are limited to supporting foraging or transient ocelots due to isolation from larger areas of suitable habitat. Habitat modification due to the Project would result in a reduction in suitable habitat of less than 1 percent within the region, which is not expected have a measurable effect on the species because the ocelot exhibits a high level of habitat plasticity and is able to traverse long distances in search of suitable habitat and prey.

Texas LNG would implement a training and awareness program for all personnel accessing the Project Site, which would teach personnel about the natural history and endangerment factors for the ocelot and the responsibilities of personnel in preventing vehicular impacts.

While the ocelot may occur within the Project Site, it is likely rare and limited to transient individuals. As discussed further in section 6.0, the cumulative section of this BA was originally prepared in accordance with Section 7 of the ESA and did not include future federal actions (projects with a federal nexus) that are unrelated to the proposed action. However, at the direction of the FWS, future federal actions including the Annova LNG Project and the Rio Grande LNG Project are now included for consideration by the FWS. Due to their proximity to existing wildlife corridors as well as the proximity of the proposed Project to these wildlife corridors, we have determined that if these projects were constructed, it would result in a significant cumulative impact on ocelot habitat. Although the Texas LNG Project alone would not have a significant impact on the ocelot, based on the cumulative effect analysis, including future federal actions, and as directed by the FWS, we have determined that the Project *is likely to adversely affect* the ocelot.

## 4.2.2 Gulf Coast Jaguarundi

Field surveys identified potentially suitable foraging and transient habitat for the Gulf Coast jaguarundi within lomas (loma deciduous shrubland, loma evergreen shrubland, and loma grassland habitats) at the Project Site (figure 3.3-5). The Gulf Coast jaguarundi is exceedingly rare in south Texas and the last confirmed sighting of the species in the area was in 1986. Staff from the Laguna Atascosa NWR acknowledge that confirmed sightings of the jaguarundi are rare; however, the species has been detected on the refuge in the past and is still considered to occur in the area.

# 4.2.2.1 Potential Impacts

If present within the Action Area, Gulf Coast jaguarundi could be affected by a reduction in foraging/transient habitats within the Project Site, increased noise and human activity, and mortality due to increased interaction with roadway traffic. These potential impacts are described below.

As discussed in section 4.2.1.1, the loss of 132.5 acres of potentially suitable foraging/transient habitats within Project Site represents less than 1 percent of the approximately 19,200 acres of dense thornscrub habitat within a 13.7-mile radius around the Laguna Atascosa NWR and approximately 0.1 percent of the federally protected land associated with the South Texas Refuge Complex. In addition, several programs underway are focused on restoring suitable habitat for the jaguarundi and ocelot (section 4.2.1.1).

Because of the availability of large tracts of suitable (and in some cases higher quality) habitat in nearby protected areas and on other privately-owned sites, it is expected that the loss of foraging/transient habitat at the Project Site would not adversely impact the Gulf Coast jaguarundi. The jaguarundi is more sensitive to disturbance and more specific in its habitat preferences than other cat species in Texas, such as ocelot (FWS, 2013). As a result, it is expected that if a jaguarundi is present within the Action Area when construction activities commence, it would likely be permanently displaced to nearby areas of suitable habitat within the Laguna Atascosa NWR due to increased noise and human activity. However, because potential use of the Project Site is currently limited to transient individuals, permanent displacement from the Site is not expected to have a measurable effect on the species. There is potential for increased vehicle traffic along SH 48 to result in the injury of Gulf Coast jaguarundi. Collisions with motor vehicles are a known cause of mortality for jaguarundi in Texas (FWS, 2013). However, because the species is primarily active during the day, the risk of road mortality is lower for jaguarundi than for nocturnal species, as they are more visible to drivers. An underpass has been constructed under SH 48, 3.8 miles west of the Project Site, to facilitate safe road crossing by jaguarundi and other species. Further, as mentioned above for the ocelot, the facility fence would not extend all the way to SH 48; therefore, it is possible for transient individuals to get around the Project Site and absence of suitable habitat for this species adjacent to the Project Site would further reduce the likelihood of jaguarundis crossing SH 48, thereby minimizing the potential for vehicle strikes.

## 4.2.2.2 Mitigation Measures

Texas LNG has proposed the following measures (similar to those measures proposed for the ocelot) to avoid or minimize Project-related impacts on the Gulf Coast jaguarundi:

- During preliminary Project planning, Texas LNG concentrated and collocated Project facilities to minimize the Project footprint to the maximum extent practicable.
- Texas LNG would implement a training and awareness program for all personnel constructing or accessing the LNG terminal, which would teach personnel about the natural history and endangerment factors for the Gulf Coast jaguarundi, and the responsibilities of personnel in preventing vehicular impacts on the species.

# 4.2.2.3 Determination of Effect

While Gulf Coast jaguarundi are more sensitive than the ocelot to human activity and typically more active during the day, it is rare in the Project area and the Project Site would be likely limited for use by transient individuals. Thus, potential impacts on Gulf Coast jaguarundi and the measures that Texas LNG would implement to minimize those impacts would be the same as discussed above for the ocelot. Based on the impact minimization measures that Texas LNG would implement, as well as the rarity of the species, we have determined that the Project *is not likely to adversely affect* the Gulf Coast jaguarundi. The FWS concurred with this determination in a letter dated February 8, 2019.

# 4.2.3 Sperm Whale

Due to their preference for deep, offshore waters and their relative rarity in Texas waters, the occurrence of sperm whales within the Action Area is limited to the portion of the LNG carrier transit route through the Gulf of Mexico between the Brownsville Ship Channel and the EEZ. Potential impacts on the sperm whale from increased vessel transit through the Gulf of Mexico (74 LNG carriers are expected to call on the LNG terminal annually during operation of the Project) include vessel-whale strikes and spills or leaks of hazardous materials.

When in the ocean, LNG carriers would travel at approximately 20 knots. Although interaction with sperm whales is highly unlikely due to the limited amount of time this species spends near the surface, it is possible that a vessel could strike a whale resulting in injury or mortality. To minimize the likelihood of a whale strike, Texas LNG would provide ship captains with the NMFS *Vessel Strike Avoidance* 

*Measures and Reporting for Mariners* (2008) and would advocate compliance with the measures identified in the document, such as:

- Vessel operators and crews shall maintain a vigilant watch for marine mammals to avoid striking sighted protected species.
- When whales are sighted, maintain a distance of 100 yards or greater between the whale and the vessel.
- When small cetaceans are sighted while a vessel is underway (e.g., bow-riding), attempt to remain parallel to the animal's course. Avoid excessive speed or abrupt changes in direction until the cetacean has left the area.
- Reduce vessel speed to 10 knots or less when mother/calf pairs, groups, or large assemblages of cetaceans are observed near an underway vessel, when safety permits. A single cetacean at the surface may indicate the presence of submerged animals in the vicinity; therefore, prudent precautionary measures should always be exercised. The vessel shall attempt to route around the animals, maintaining a minimum distance of 100 yards whenever possible.

Spills, leaks, or accidental releases of fuels, lubricants, or other hazardous substances could potentially occur during vessel transit. The sperm whale could be susceptible to the effects of spills either by direct encounter or ingestion of contaminated prey. Fuel (e.g., diesel) used for vessel propulsion or auxiliary/emergency generators could potentially spill or leak. However, fuel on each ship is protected by the vessel's double hull. Furthermore, every oil tanker of 150 gross tons and above, and all vessels of 400 gross tons and above are required to maintain a Shipboard Oil Pollution Emergency Plan (SOPEP), in compliance with MARPOL 73/78 Consolidated Edition 2002 Annex 1 Regulation 26. The SOPEP would contain measures to be implemented in the event of a petroleum release.

Based on the limited occurrence of sperm whales in the Gulf of Mexico waters, the implementation of *Vessel Strike Avoidance Measures and Reporting for Mariners*, and maintenance of a SOPEP on each LNG carrier, we have determined that the Project *may affect, but is not likely to adversely affect* the sperm whale.

## 4.2.4 Fin Whale

Due to their preference for deep, offshore waters and their relative rarity in Texas waters, the occurrence of fin whales within the Action Area is limited to the portion of the LNG carrier transit route through the Gulf of Mexico between the Brownsville Ship Channel and the EEZ. Potential impacts on the fin whale and measures that Texas LNG would take to minimize those impacts would be the same as described above for the sperm whale.

Based on the limited occurrence of fin whales in the Gulf of Mexico waters, the implementation of *Vessel Strike Avoidance Measures and Reporting for Mariners*, and maintenance of a SOPEP on each LNG carrier, we have determined that the Project *is not likely to adversely affect* the fin whale.

## 4.2.5 Sei Whale

Due to their preference for deep, offshore waters and their relative rarity in Texas waters, the occurrence of sei whales within the Action Area is limited to the portion of the LNG carrier transit route through the Gulf of Mexico between the Brownsville Ship Channel and the EEZ. Potential impacts on the

sei whale and measures that Texas LNG would take to minimize those impacts would be the same as described above for the sperm and fin whales.

Based on the limited occurrence of sei whales in the Gulf of Mexico waters, the implementation of *Vessel Strike Avoidance Measures and Reporting for Mariners*, and maintenance of a SOPEP on each LNG carrier, we have determined that the Project *is not likely to adversely affect* the sei whale.

#### 4.2.6 Blue Whale

Due to their preference for deep, offshore waters and their relative rarity in Texas waters, the occurrence of blue whales within the Action Area is limited to the portion of the LNG carrier transit route through the Gulf of Mexico between the Brownsville Ship Channel and the EEZ. Potential impacts on the blue whale and measures that Texas LNG would take to minimize those impacts would be the same as described above for the sperm, fin, and sei whales.

Based on the limited occurrence of blue whales in the Gulf of Mexico waters, the implementation of *Vessel Strike Avoidance Measures and Reporting for Mariners*, and maintenance of a SOPEP on each LNG carrier, we have determined that the Project *is not likely to adversely affect* the blue whale.

#### 4.2.7 Gulf of Mexico Bryde's Whale

As discussed in section 3.3.2.6, the Gulf of Mexico Bryde's whale prefers warmer waters than the other listed whales and is also known to approach vessels, increasing their risk of vessel strikes. However, a majority of the documented occurrences are in northeastern Gulf of Mexico and no occurrences have been documented west of Louisiana's coast. Due to their preference for deep, offshore waters and relative rarity in Texas waters, the potential occurrence of Gulf of Mexico Bryde's whale within the Action Area is limited to the portion of the LNG carrier transit route through the Gulf of Mexico between the Brownsville Ship Channel and the EEZ. Potential impacts on the Gulf of Mexico Bryde's whale and measures that Texas LNG would take to minimize those impacts would be the same as described above for the other listed whales.

Based on the limited occurrence of Gulf of Mexico Bryde's whales in the Gulf of Mexico waters along the Texas coast, the implementation of *Vessel Strike Avoidance Measures and Reporting for Mariners* and maintenance of a SOPEP on each LNG carrier, we have determined that the Project *is not likely to adversely affect* the Gulf of Mexico Bryde's whale.

#### 4.2.8 West Indian Manatee

Potential for the West Indian manatee to occur within the Action Area is limited to the portion of the vessel transit routes through the Brownsville Ship Channel between Laguna Madre and South Bay, as depicted in figure 3.3-6. This portion of the transit area is between suitable areas of seagrass habitats that could be utilized by the manatee.

However, given the limited and transient occurrence of West Indian manatees in Texas coastal waters, the presence of the West Indian manatee is expected to be extremely rare. Although unlikely, seagrass habitats adjacent to vessel transit routes could support transient manatees. During construction and operation of the Project, barges, support vessels, and LNG carriers would call on the LNG terminal, increasing ship traffic within the Brownsville Ship Channel and Gulf of Mexico. Potential impacts on West Indian manatees from increased vessel traffic through these areas include vessel strikes, increased turbidity levels, accidental spills or leaks of hazardous materials, and pile driving. To minimize impacts on West Indian manatees and other protected marine species from in-water construction activities we are

recommending that Texas LNG utilize biological monitors during all in-water activities (see our recommendation in section 7.0).

Texas LNG estimates that construction of the Project would result in a total of approximately 109 barge deliveries to the MOF. During operation, 74 LNG carriers are expected to call on the LNG terminal per year.

As discussed further in the final EIS, based on Texas Commission on Environmental Quality recommendations for total suspended solids (TSS), the target maximum TSS level was determined to be 300 mg/l. TSS levels for clays are anticipated to reach the Texas Commission on Environmental Quality level of 300 mg/l approximately 460 feet from the dredging activity. Based on the results of the dredge plume propagation study conducted for the Project, turbidity is anticipated to be greatest during dredging of clays with moderate impacts in the immediate vicinity of dredge activities; however, TSS levels are anticipated to dissipate to acceptable levels within a relatively short distance (460 feet). Based on the anticipated dissipation of TSS approximately 460 feet from dredging activities and the limited occurrence of the West Indian manatee in the Action Area, impacts on manatees are not anticipated to result from dredging activities.

When transiting the Brownsville Ship Channel, vessels (barges, support vessels, and LNG carriers) would travel at a speed no greater than 8 knots (NMFS, 2013). Manatees have relatively poor hearing sensitivity in the low frequency ranges associated with boat noise, so they often cannot hear boats approaching until they are too close to avoid an interaction (Gerstein, 2002). To minimize the potential for interactions with manatees (and other federally listed species) and LNG carriers, Texas LNG would provide ship captains with the NMFS, Southeast Region's *Vessel Strike Avoidance Measures and Reporting for Mariners* (2008) and would advocate compliance with the measures identified in the document.

As discussed further in section 4.4.1.1, pile driving activities would take place 10 hours per day, six days per week. Onshore pile driving would be conducted over approximately 13 months. Driving piles in aquatic environments creates sound waves that can adversely impact marine life. Most piles associated with construction of the LNG carrier dock and all of the MOF would be installed prior to dredging the maneuvering basin to reduce potential acoustic impacts on aquatic resources; however, 12, 48-inch-diameter steel piles associated with the three southernmost mooring dolphins closest to the Brownsville Ship Channel would be installed in-water over an anticipated 12 days. Texas LNG has proposed general measures to reduce potential impacts on sea turtles and marine mammals as a result from pile driving (e.g., the West Indian manatee) (see section 4.4.1.2). Based on the relatively short duration of the installation of the three southernmost mooring dolphins closest to tresult from pile driving to result from pile driving dolphins closest to the Brownsville Ship Channel and the implementation of the measures listed in section 4.4.1.2, impacts on the West Indian manatee are not anticipated to result from pile driving activities.

Spills, leaks, or accidental releases of fuels, lubricants, or other hazardous substances could potentially occur during vessel transit. The West Indian manatee could be susceptible to the effects of spills either by direct encounter or ingestion of contaminated seagrass. Fuel used for vessel propulsion or auxiliary/emergency generators could potentially spill or leak. However, fuel on each LNG carrier will be protected by the vessel's double hull. Furthermore, each LNG carrier would maintain a SOPEP, which contains measures to be implemented in the event of a petroleum release.

Based on the limited and transient occurrence of West Indian manatees in Texas coastal waters, the lack of suitable seagrass habitat within the Action Area, and with the implementation of the *Vessel Strike Avoidance Measures and Reporting for Mariners* and maintenance of a SOPEP on each LNG carrier, the likelihood of construction or operation of the Project impacting the manatee is negligible. Therefore, we have determined that the Project *is not likely to adversely affect* the West Indian manatee.

#### 4.3 FLOWERING PLANTS

#### 4.3.1 South Texas Ambrosia

Species-specific surveys were conducted for South Texas ambrosia during the species' flowering season within loma habitats at the Project Site in October 2015 (as described in section 3.3.3.1). South Texas ambrosia was not documented during the survey effort, although plant community associates for this species were documented within the Project Site, which indicates potential suitability of habitat within the Project Site to support South Texas ambrosia.

## 4.3.1.1 Potential Impacts

If present within the Project Site, South Texas ambrosia could be affected by clearing associated with construction activities, stormwater discharges, and spills or leaks of hazardous materials. These potential impacts are described below.

Construction and operation of the Project would directly impact 103.4 acres of loma habitats within the Project Site. As depicted on figure 4.3.1-1, the majority of the impacted habitat (53.9 acres of loma evergreen shrubland, 16.0 acres of loma grassland, and 10.9 acres of loma deciduous shrubland) would be permanently converted to industrial use associated with the LNG terminal, respectively. An additional 4.9 acres of habitat would be used for temporary workspace and laydown areas, which would be seeded, and allowed to revegetate following construction activities. The remaining 29.1 acres of potentially suitable loma habitats for South Texas ambrosia within the Project Site would be undisturbed.

Stormwater discharges associated with construction and operation of the Project could result in the introduction of soils from within the construction footprint to adjacent areas of potentially suitable habitat for South Texas ambrosia. To minimize the potential for erosion and sedimentation impacts on adjacent loma habitats, land disturbing activities would be conducted in compliance with the EPA's National Pollution Discharge Elimination System Construction General Permit for stormwater discharges and a Project–specific SWPPP, as required under the Clean Water Act.

Suitable habitat for South Texas ambrosia within the Project Site could be impacted during construction and operation of the Project through the accidental release of hazardous substances, such as lubricants or fuel. To minimize this potential, Texas LNG would adhere to its SPRP, which addresses personnel training, secondary containment design, hazardous substance storage and disposal procedures, refueling areas, spill response procedures, mitigation measures, and the Best Management Practices designed to reduce or eliminate potential adverse impacts on sensitive resources resulting from a spill.

## 4.3.1.2 Mitigation Measures

Texas LNG has not proposed any mitigation measures specific to South Texas ambrosia, as speciesspecific surveys for the plant indicated it was not present on the Project Site (see section 3.3.3.1); however, general mitigation measures to reduce the potential impacts from construction on sensitive resources apply to this species as well. Measures to be implemented by Texas LNG include the following:

- During preliminary Project planning, Texas LNG concentrated and collocated Project facilities to minimize the Project footprint to the maximum extent practicable.
- Approximately 29.1 acres of suitable habitat for South Texas ambrosia within loma grassland (15.5 acres), loma evergreen shrubland (8.9 acres), and loma deciduous shrubland (4.7 acres) habitats would be undisturbed within the Project Site.

- The Project-specific ECP and SWPPP would be implemented to avoid impacts on suitable loma habitats for South Texas ambrosia beyond the approved construction footprint.
- The Project-specific SPRP would be implemented to minimize the potential for an accidental release of hazardous materials and ensure adequate spill response procedures are in place in the event of a release.

#### **4.3.1.3 Determination of Effect**

As described in section 3.3.3.1, South Texas ambrosia is not present within the Project Site. As such, we have determined that the Project would have *no effect* South Texas ambrosia.

## 4.3.2 Texas Ayenia

Species-specific surveys were conducted for Texas ayenia during the species' flowering season within loma habitats at the Project Site in October 2015. Texas ayenia was not documented during the survey effort, although plant community associates for this species were documented in the Project Site, which indicates suitability of habitat within the Project Site to support Texas ayenia.

#### 4.3.2.1 Potential Impacts and Mitigation Measures

If present within the Project Site, Texas ayenia could be affected by clearing associated with construction activities, stormwater discharges, and spills or leaks of hazardous materials. These potential impacts would be similar to those described in section 4.3.1.1 for South Texas ambrosia. Texas LNG has not proposed any mitigation measures specific to Texas ayenia; however, the mitigation measures described in section 4.3.1.2 that apply to South Texas ambrosia would apply to this species as well.

#### **4.3.2.2 Determination of Effect**

Based on the overall rarity of the species, documented occurrence of Texas ayenia within Cameron County being limited to one population on private property and isolated individuals along the Arroyo Colorado (FWS, 2014c), and the negative findings for species-specific surveys conducted within the Project Site, Texas ayenia is not anticipated to be present within the Project Site. Therefore, we have determined that the Project would have *no effect* on the Texas ayenia.

## 4.4 SEA TURTLES

#### 4.4.1 Species

Of the five species of sea turtles known to occur within the Action Area, four are relatively common in Texas waters (green, hawksbill, Kemp's ridley, and loggerhead sea turtles), where they primarily inhabit shallow, inner continental shelf waters of the Gulf of Mexico, close to the coast (COE, 2013). Of these four species, hawksbill sea turtles occur the least frequently. Sighted individuals are usually post-hatchlings and juveniles that come to Texas from nesting beaches in Mexico and are often found in association with stone jetties (NMFS and FWS, 2013a). Leatherback turtles are rare in Texas and when they do occur, they are found in deep offshore waters in the Gulf of Mexico. As described in section 3.3.4, no nesting habitat for any of the five sea turtles is present within the Action Area.

In contrast with the regular occurrence of sea turtles within coastal portions of the Gulf of Mexico, sea turtles are occasionally documented near the entrance to the Brownsville Ship Channel and are very rarely documented further inland than the Laguna Madre and South Bay within the Brownsville Ship

Channel, due to a lack of seagrass or other preferred habitats (seagrass habitat is depicted on figure 3.3-6). It is thought that sea turtles within the waterway are transients avoiding disturbance or en route to preferred habitats (COE, 2013; Renaud et al., 1992).

## 4.4.1.1 Potential Impacts

Due to the potential presence of sea turtles within the Project Site and along vessel transit routes, the Project could directly affect sea turtles as a result of dredging, pile driving, and LNG carrier and other marine vessel transit (e.g., construction barges and tugboats). In addition, Project-related noise, lighting, and human activity could result in disturbance and/or displacement of sea turtles; however, because sea turtle occurrence in the vicinity of the Project Site is rare and likely limited to transient individuals, these impacts would be negligible and are not further discussed.

Potential effects from the Project would primarily be limited to impacts on green, Kemp's ridley, and loggerhead turtles because of their more common presence within coastal portions of the Gulf of Mexico and outer portions of the Brownsville Ship Channel. Potential impacts on sea turtles and measures Texas LNG would implement to avoid and minimize these impacts are described below.

# Dredging

As described in additional detail in section 2.4.2.2, construction of the Project would require dredging of approximately 3.9 million cubic yards of material for construction of the maneuvering basin. Dredging would be accomplished over an 11-month period using a hydraulic cutterhead dredge. Dredged materials would be transported to an upland PA on the south side of the Brownsville Ship Channel, where they would be placed and allowed to dewater.

Dredging activities associated with the Project would be geographically limited to the maneuvering basin, approximately 5 miles from the Gulf of Mexico (figure 2.3-2). As described above, sea turtles rarely occur in the portion of the Brownsville Ship Channel near the Project Site due to the disturbed nature of the channel and absence of seagrass and other suitable foraging habitats in the channel.

Although unlikely due to the rarity near the Project Site, sea turtles could be injured or killed during dredging activities through contact with or entrainment in the dredge. The potential for injury of or mortality to sea turtles as a result of dredging is primarily limited to hopper dredging, which entrain turtles and other marine species because of the large suction tubes used to extract bottom sediments. However, sea turtles easily avoid hydraulic cutterhead dredges due to the slow movement of the dredge (COE, 2013). For this reason, the NMFS recommends the use of non-hopper dredges, particularly during sea turtle nesting and hatching periods (COE, 2013; NMFS, 2005). To further minimize the likelihood of injury or mortality to sea turtles as a result of dredging, a monitor trained in the identification of sea turtles and other federally listed marine species would ensure that sea turtles or other protected species are not present prior to the start of dredging activities. Therefore, sea turtle injury or mortality as a result of dredging activities associated with the Project is unlikely.

Another potential impact on sea turtles from dredging could be habitat degradation through a temporary decrease in water quality during and immediately following dredging activities. Dredging activities suspend sediments in the water column, creating increased total suspended solids and turbidity, increased dissolved nutrient levels, and decreased dissolved oxygen levels within the waters surrounding the dredging activity. The magnitude and spatial extent of these water quality effects varies widely depending on site conditions (e.g., background water and sediment quality, tidal exchange) and the dredging method used.

Proposed use of a hydraulic cutterhead dredge would minimize turbidity in the vicinity of the dredge activities because the turbid water is siphoned into the temporary pipeline along with the substrate. Implementation of the Texas LNG's Project-specific ECP, would reduce the potential for and magnitude of water quality effects related to dredging even further.

Texas LNG anticipates that maintenance dredging of the maneuvering basin would occur once every three to five years. Potential impacts on sea turtles as a result of maintenance dredging would be similar to those described above for construction of the Project, but would be reduced due to a lower volume of material being removed.

## Pile Driving

The installation of piles would be required to provide a firm base for the structures comprising the LNG terminal. As discussed in section 2.4.2.2, pile driving activities are anticipated to occur up to 10 hours per day, 6 days per week. Texas LNG would install most piles onshore (uplands and tidal flats) to support the liquefaction trains, LNG storage tanks, LNG carrier berthing dock, MOF, and other process equipment and structures. Onshore piles would be driven by up to 10 impact pile drivers over an estimated 13 months. In-water pile driving would be required to install a total of 12 piles associated with the three southernmost mooring dolphins. In-water pile installation would occur over a 12-day period. In-water piles would be driven with vibratory pile drivers and finished with impact pile drivers, which may include both land-based and floating rigs.

Underwater sound pressure levels generated by pile driving could affect sea turtles by causing decreased auditory sensitivity; loss of hearing; behavioral changes such as avoidance, which can increase energy expenditure, reducing overall fitness; or by masking acoustic cues that are important for evading predators or anthropogenic hazards (e.g., vessels, fishing equipment) (Bureau of Ocean Energy Management, 2012). NMFS has developed guidelines for determining sound pressure level thresholds for sea turtles (NMFS, 2016b). These thresholds are presented in table 4.4-1. Avoidance behavior in response to seismic signals at levels between 166 and 179 dB has been observed (Moein et al., 1995; McCauley et al., 2000).

		Underwater Sound Thresholds						
Functional Hearing Group	Vibratory Pile Driving – Behavioral Disturbance a	Vibratory Pile Driving – Injury	Impact Pile Driving – Behavioral Disturbance <sup>a</sup>	Impact Pile Driving – Injury				
Sea Turtles	166 dB RMS	180 dB RMS	166 dB RMS	180 dB RMS				

Although sea turtles would be expected to largely avoid the Project area during pile driving activities, the potential exists for sea turtles to be injured during the first several strikes of the pile driving hammer, especially if the turtles are cold-stunned from cold weather events. Texas LNG would reduce impacts on sea turtles as well as all marine species from pile driving by implementing the measures outlined in section 4.4.1.2. In addition to pile driving, dredging can also result in increased underwater noise. As discussed in the final EIS, operation of a hydraulic cutterhead dredge operating in the Project area would have an estimated sound pressure level at 1 meter of 172 dB re 1  $\mu$ Pa. The anticipated distances at which the thresholds presented in table 4.4-1 would be expected to occur are presented in table 4.4-2. Texas LNG would implement measures to reduce underwater sound pressures during pile driving activities, including installation of cushion blocks and bubble curtains. The values presented in table 4.4-2 below are the

anticipated distances at which the thresholds would be exceeded with the implementation of the proposed measures to reduce underwater sound pressures.

Calculated Distances to Underwater Noise Thresholds for Sea Turtles from Dredging and Mitigated In-water Pile Driving Texas LNG Project						
Activity	Distance from Source in which Threshold would be Exceeded					
Activity -	Injury (RMS)	Behavioral Disturbance (RMS)				
Impact pile driving	71 feet	606 feet				
Vibratory pile driving	3 feet	28 feet				
Dredging	1 foot	8.2 feet				

As presented in table 4.4-2, injury to sea turtles during pile driving is anticipated to occur within 71 feet and 3 feet for impact and vibratory pile driving, respectively, and within 1 foot during dredging. To minimize impacts on sea turtles and other protected marine species from in-water construction activities we are recommending that Texas LNG utilize biological monitors during all in-water activities (see our recommendation in section 7.0).

#### Vessel Transit

Potential impacts on sea turtles resulting from increased vessel transit include injury or mortality due to vessel strikes, and accidental leaks or spills of hazardous materials. During construction and operation of the Project, barges, support vessels, and LNG carriers would call on the LNG terminal, increasing ship traffic within the Brownsville Ship Channel and Gulf of Mexico. Increased marine traffic could result in collisions with sea turtles; however, as discussed above for the West Indian manatee, vessel speeds are anticipated to be low and Texas LNG would provide ship captains with NMFS Southeast Region's *Vessel Strike Avoidance Measures and Reporting for Mariners* (2008).

Marine traffic associated with the Project could result in collisions with sea turtles, particularly in the navigation routes in the Gulf of Mexico approaching the Brownsville Ship Channel. Sea turtles are most vulnerable to vessel strikes while foraging, swimming, and resting near the surface. Most vessel strikes to sea turtles are from fast moving, small- to medium-sized vessels (NMFS, 2004). As discussed in section 4.2.7, LNG vessels, barges, and support vessels would transit at speeds no greater than 8 knots within the Brownsville Ship Channel (NMFS, 2013). As such, sea turtles can more readily avoid such vessels. In addition, LNG carriers typically push large bow waves when they are in transit because of their design and large displacement tonnage, which push water and floating objects (including sea turtles) away from the vessel path. Given the lack of known turtle concentration areas along the transit route, the rarity of sea turtles in the Brownsville Ship Channel, the substantial bow wave of the LNG carriers that would push any turtles that are present in the area from the vessel pathway, and the relatively low number of LNG carrier visits per year, Project-related vessel transit is not expected to result in injury or mortality of sea turtles. Nevertheless, to minimize the potential for interactions with sea turtles (and other federally listed species), Texas LNG would provide ship captains with the NMFS, Southeast Region's Vessel Strike Avoidance Measures and Reporting for Mariners (2008) and would advocate compliance with the measures identified in the document.

As discussed in section 4.2.7, spills, leaks, or accidental releases of fuels, lubricants, or other hazardous substances could potentially occur during construction and operation of the Project. If a spill or

leak were to occur in the maneuvering basin or along the vessel transit route, sea turtles could be susceptible to the effects of spills either by direct encounter or ingestion of contaminated seagrass or prey species. Fuel used for vessel propulsion or auxiliary/emergency generators could potentially spill or leak. However, Texas LNG would implement its SPRP and Spill Prevention, Containment, and Countermeasure Plans, and the fuel on each ship is protected by the vessel's double hull. Furthermore, every oil tanker of 150 gross tons and above and all vessels over 400 gross tons would maintain a SOPEP, which contains measures to be implemented in the event of a petroleum release.

## 4.4.1.2 Mitigation Measures

Texas LNG proposes mitigation measures specific to sea turtles as well as general measures to reduce the potential impacts from construction and operation on sea turtles. Measures that will be implemented by Texas LNG include the following:

- Dredging
  - Hopper dredges would not be used during construction or maintenance dredging.
  - A monitor trained in the identification of federally listed species would ensure that sea turtles are not present prior to the start of dredging activities.
- Pile Driving
  - Texas LNG would conduct the majority of pile driving activities from land (prior to dredging the maneuvering basin); driving piles into the substrate, rather than open water would result in sound energy being absorbed by the mudflat and not transmitted directly to the water, which would result in a reduced underwater noise impact.
  - In-water pile driving activities would be limited to the installation of 12 piles associated with the three southernmost mooring dolphins.
  - Soft starts would be used, gradually increasing the intensity of pile driving activities, to allow sea turtles to leave the area.
  - Pile drivers would minimize impact energy to the extent feasible in order to lower underwater sound pressure levels.
  - Cushion blocks and/or bubble curtains would be used during in-water pile installation to minimize underwater sound pressure levels.
- Vessel Transit
  - Texas LNG would provide ship captains with the NMFS, Southeast Region's *Vessel Strike Avoidance Measures and Reporting for Mariners* (2008) and would advocate compliance with the measures identified in the document.
  - Each LNG carrier would maintain a SOPEP, which contains measures to be implemented in the event of a petroleum release.

C-117

#### 4.4.1.3 Determination of Effect

Given the rarity of sea turtles to be present within the Project Site as well as the implementation of avoidance and minimization measures described above both during Project construction and operation of the LNG carriers, we have determined that the Project *is not likely to adversely affect* the green, hawksbill, Kemp's ridley, leatherback, or loggerhead sea turtles while in the marine environment. Further, based on habitat present at the Project Site, as well as known nesting locations for these species, we have determined that the Project would have *no effect* on nesting sea turtles.

#### 4.4.2 Designated Critical Habitat

As discussed in section 3.3.4, there is potential for loggerhead sea turtles to occur within the Brownsville Ship Channel and along vessel transit routes in the Gulf of Mexico. Consultations with NMFS also indicated that there is potential for vessels to divide floating *Sargassum* designated as critical habitat for loggerhead sea turtles in the Gulf of Mexico (Designated Critical Habitat Unit LOGG-S-02). However, NMFS also indicated that these impacts would be temporary and the *Sargassum* habitat would continue to serve as developmental and foraging habitat for loggerhead sea turtles.

Although very unlikely, LNG carrier transit could also result in the accidental release of hazardous materials to *Sargassum* habitat. As discussed in previous sections, to minimize the potential for a spill, leak, or accidental release of hazardous substances, each LNG carrier would maintain a SOPEP, which contains measures to be implemented in the event of a petroleum release, as mentioned above in previous sections. Implementation of the SOPEP would substantially reduce the potential for degradation of designated critical habitat for loggerhead sea turtles.

LNG carriers and heavy load carrier shipments would use established shipping lanes through the Gulf of Mexico that are already subject to frequent vessel transit. Furthermore, given the temporary nature of potential damage and maintenance of a SOPEP, vessel transit through designated critical habitat is expected to have negligible impacts on *Sargassum* habitat. Therefore, we have determined that construction and operation of the Texas LNG Project would result in *no adverse modification of designated critical habitat* for the loggerhead sea turtle.

# 5.0 SUMMARY OF EFFECT DETERMINATIONS

The effects analysis presented in section 4 of this BA resulted in a determination that the Project is not likely to adversely affect 16 of the federally listed species, would have no effect on two species, and that no adverse modification of designated critical habitat would occur. These determinations are based on the implementation of the design controls and mitigation measures that Texas LNG would incorporate during construction and/or operation of the Project. Table 5.0-1 provides the determination of effect for each species and summarizes the rationale for each determination.

	TABLE 5.0-1 Texas LNG Project Summary of Effect Determination				
Common Name Scientific Name	Listing Status	Agency Jurisdiction	Determination of Effect	Rationale	
Birds					
Northern aplomado falcon Falco femoralis septentrionalis	E	FWS	Take Covered under 99-year Safe Harbor Agreement	<ul> <li>Foraging habitat for the northern aplomado falcon occurs at the Project Site within salt and brackish high tidal marsh, sea ox-eye daisy flat, salty prairie, and loma grassland habitats.</li> <li>No suitable stick nests are present within the Project Site.</li> <li>Cumulative impacts on this species would be significant. However, the northern aplomado falcon is already covered under a 99-year Safe Harbor Agreement and associated 10(a)(1)(A) permit that allows development to take northern aplomado falcons in the area around the Port of Brownsville.</li> <li>The Project would result in the following impacts on suitable foraging habitat for the northern aplomado falcon:         <ul> <li>Permanent conversion of 119.1 acres.</li> <li>Temporary impacts on 20.0 acres, which would be reseeded and allowed to revegetate.</li> </ul> </li> <li>Approximately 168.7 acres of potentially suitable foraging habitat for this species within the Project Site would remain undisturbed.</li> </ul>	
Piping Plover Charadrius melodus	Т	FWS	NLAA	<ul> <li>Suitable foraging, roosting, and sheltering habitats for wintering piping plovers occur within the tidal flats and adjacent upland areas at the Project Site.</li> <li>The Project would result in the following impacts on suitable wintering habitat for the piping plover: <ul> <li>Permanent conversion of 42.0 acres to industrial use.</li> <li>Temporary impacts on 1.8 acres, which would be reseeded and allowed to revegetate.</li> </ul> </li> <li>Approximately 120.6 acres of potential piping plover wintering habitat within the Project Site would remain undisturbed.</li> <li>Indirect impacts of the Project on wintering piping plovers include disturbance and displacement from the Action Area during construction activities due to increased noise, lighting, and human activity.</li> <li>Wintering habitat for the piping plover is common and plentiful in the vicinity of the Project Site. Although the piping plover could be displaced to nearby similar habitats, construction and operation of the Project would not adversely affect the species in any measurable way.</li> </ul>	
	СН	FWS	NAM	<ul> <li>Designated Critical Habitat for wintering piping plover (Unit TX-1: South Bay and Boca Chica) occurs across the Brownsville Ship Channel from the Project Site.</li> <li>Critical Habitat Unit TX-1 is currently used for dredged material placement by the COE. The FWS has verified that the PCEs of designated critical habitat for wintering piping plover are not present within these PAs due to the land being raised as a result of dredged material placement. Therefore, the Project would not result in adverse modification of designated critical habitat.</li> </ul>	

	TABLE 5.0-1 Texas LNG Project Summary of Effect Determination				
Common Name Scientific Name	Listing Status	Agency Jurisdiction	Determination of Effect	Rationale	
Red knot <i>Calidris canutus</i> <i>rufa</i>	Т	FWS	NLAA	<ul> <li>Migratory stopover and wintering habitats for the red knot occur within tidal flats at the Project Site.</li> <li>The Project would result in the following impacts on suitable migratory stopover and wintering habitats for the red knot: <ul> <li>Permanent conversion of 42.0 acres to industrial use.</li> <li>Temporary impacts on 1.8 acres, which would be reseeded and allowed to revegetate.</li> </ul> </li> <li>Approximately 120.6 acres of potential red knot habitat within the Project Site would remain undisturbed.</li> <li>Indirect impacts of the Project on wintering red knots include disturbance and displacement from the Action Area during construction activities due to increased noise, lighting, and human activity.</li> <li>Red knot migratory stopover and wintering habitats are common and plentiful in the region. Although the red knot could be displaced to nearby similar habitats, construction and operation of the Project would not adversely affect the species in any measurable way.</li> </ul>	
Whooping Crane <i>Grus americana</i>	Ρ	FWS	NLAA	<ul> <li>Wintering habitat for the whooping crane occur within tidal flats, sea ox-eye daisy flats, salt and brackish high tidal marsh, and salty prairie at the Project Site.</li> <li>The Project would result in the following impacts on suitable wintering habitat for the whooping crane: <ul> <li>Permanent conversion of 140.9 acres to industrial use.</li> <li>Temporary impacts on 18.9 acres, which would be reseeded and allowed to revegetate.</li> </ul> </li> <li>Approximately 273.8 acres of potential whooping crane habitat within the Project Site would remain undisturbed.</li> <li>Indirect impacts of the Project on wintering whooping cranes include disturbance and displacement from the Action Area during construction activities due to increased noise, lighting, and human activity.</li> <li>Whooping crane could be displaced to nearby similar habitats, construction and operation of the Project would not adversely affect the species in any measurable way.</li> </ul>	

	TABLE 5.0-1 Texas LNG Project Summary of Effect Determination				
Common Name Scientific Name	Listing Status	Agency Jurisdiction	Determination of Effect	Rationale	
Eastern black rail Laterallus jamaicensis jamaicensis	Ρ	FWS	NLTJ	<ul> <li>Suitable foraging, breeding, and sheltering habitat occur within salt and brackish high tidal marsh and the portion of the PEM wetland in the center characterized as open water within the Project Site.</li> <li>The Project would result in the following impacts on suitable habitat for the Eastern black rail: <ul> <li>Permanent conversion of 31.9 acres to industrial use.</li> <li>Temporary impacts on 3.8 acres, which would be reseeded and allowed to revegetate.</li> </ul> </li> <li>Approximately 83.9 acres (in addition to the portion of the PEM wetland in the center of the Site characterized as open water) of potential eastern black rail habitat within the Project Site would remain undisturbed.</li> <li>Indirect impacts of the Project on wintering and resident eastern black rails include disturbance and displacement from the Action Area during construction activities due to increased noise, lighting, and human activity.</li> <li>Suitable habitat for the eastern black rail is common and plentiful in the vicinity of the Project Site. Although the eastern black rail could be displaced to nearby similar habitats, construction and operation of the Project would not adversely affect the species in any measurable way.</li> </ul>	
Mammals Gulf Coast jaguarundi Herpailurus (=felis) yagouaroundi cacomitli	E	FWS	NLAA	<ul> <li>Potential foraging and transient habitat for the Gulf Coast jaguarundi at the Project Site occurs in Ioma habitats (Ioma deciduous shrublands, Ioma evergreen shrublands, and Ioma grasslands).</li> <li>Jaguarundi are exceedingly rare in south Texas and the last confirmed sighting of the species in the area was in 1986, although unconfirmed sightings of the species within the Laguna Atascosa NWR have occurred.</li> <li>The Project would result in the following impacts on suitable foraging/transient habitats for the Gulf Coast jaguarundi:         <ul> <li>Permanent conversion of 98.5 acres.</li> <li>Temporary impacts on 4.9 acres, which would be reseeded and allowed to revegetate.</li> <li>Roughly 29.1 acres of potential foraging/transient habitat for this species at the Project Site would remain undisturbed.</li> <li>Temporary workspaces and undisturbed areas would no longer provide potentially suitable habitat.</li> </ul> </li> <li>Indirect impacts of the Project on jaguarundi include disturbance and displacement from the Project Site and areas immediately surrounding Project activities due to increased noise and human activities.</li> <li>Large expanses of thornscrub habitats are present in the immediate vicinity of the Project Site, including at the Laguna Atascosa NWR where habitat management and restoration activities for this species are ongoing.</li> </ul>	

	TABLE 5.0-1 Texas LNG Project Summary of Effect Determination				
Common Name Scientific Name	Listing Status	Agency Jurisdiction	Determination of Effect	Rationale	
Ocelot Leopardus (=felis) pardalis	E	FWS	LAA	<ul> <li>Potential foraging and transient habitat for the ocelot occurs in the loma habitats (loma deciduous shrublands, loma evergreen shrublands, and loma grasslands) at the Project Site.</li> <li>The Project Site is not considered to contain or be part of a larger block of suitable breeding habitat for ocelot due to the fragmented nature of the habitat at the Project Site and surrounding area.</li> <li>The Project would result in the following impacts on suitable foraging/transient habitats for the ocelot: <ul> <li>Permanent conversion of 98.5 acres.</li> <li>Temporary impacts on 4.9 acres, which would be reseeded and allowed to revegetate.</li> <li>Roughly 29.1 acres of potential foraging/transient habitat for this species at the Project Site would remain undisturbed.</li> <li>Temporary workspaces and undisturbed areas would no longer provide potentially suitable habitat.</li> </ul> </li> <li>Indirect impacts of the Project on ocelot include disturbance and displacement from the Project Site and areas immediately surrounding Project activities due to increased noise and human activities.</li> <li>Increased truck traffic associated with the Project, particularly during construction and after dusk, could result in vehicle strikes on SH 48. An underpass has been constructed under SH 48 to reduce vehicle strikes of ocelot and other animals and to facilitate safe movement between Refuge properties.</li> <li>Large expanses of thomscrub habitats are present in the immediate vicinity of the Project Site, including at the Laguna Atascosa NWR where habitat management and restoration activities for this species are ongoing.</li> </ul>	
Sperm whale Physeter macrophalus	E	NMFS	NLAA	<ul> <li>The occurrence of sperm whales within the Action Area is expected to be rare and transient in nature due to the species' strong preference for deep water. No suitable habitat for this species occurs in the Brownsville Ship Channel or in nearshore Texas coastal waters.</li> <li>Texas LNG would provide the NMFS' Vessel Strike Avoidance Measures to LNG carrier captains and would advocate compliance with the measures identified in the document.</li> <li>Based on the overall rarity of the species within the Action Area and implementation of the NMFS' Vessel Strike Avoidance measures, the Project is not expected to affect the sperm whale in any measurable way.</li> </ul>	

I

	TABLE 5.0-1 Texas LNG Project Summary of Effect Determination				
Common Name Scientific Name	Listing Status	Agency Jurisdiction	Determination of Effect	Rationale	
Fin whale Balaenoptera physalus	E	NMFS	NLAA	<ul> <li>The occurrence of fin whales within the Action Area is expected to be rare and transient in nature due to the species' strong preference for deep water. No suitable habitat for this species occurs in the Brownsville Ship Channel or in nearshore Texas coastal waters.</li> <li>Texas LNG would provide the NMFS' Vessel Strike Avoidance Measures to LNG carrier captains and would advocate compliance with the measures identified in the document.</li> <li>Based on the overall rarity of the species within the Action Area and implementation of the NMFS' Vessel Strike Avoidance measures, the Project is not expected to affect the fin whale in any measurable way.</li> </ul>	
Sei whale Balaenoptera borealis	E	NMFS	NLAA	<ul> <li>The occurrence of sei whales within the Action Area is expected to be rare and transient in nature due to the species' strong preference for deep water. No suitable habitat for this species occurs in the Brownsville Ship Channel or in nearshore Texas coastal waters.</li> <li>Texas LNG would provide the NMFS' Vessel Strike Avoidance Measures to LNG carrier captains and would advocate compliance with the measures identified in the document.</li> <li>Based on the overall rarity of the species within the Action Area and implementation of the NMFS' Vessel Strike Avoidance measures, the Project is not expected to affect the sei whale in any measurable way.</li> </ul>	
Blue whale Balaenoptera musculus	E	NMFS	NLAA	<ul> <li>The occurrence of blue whales within the Action Area is expected to be rare and transient in nature due to the species' strong preference for deep water. No suitable habitat for this species occurs in the Brownsville Ship Channel or in nearshore Texas coastal waters.</li> <li>Texas LNG would provide the NMFS' Vessel Strike Avoidance Measures to LNG carrier captains and would advocate compliance with the measures identified in the document.</li> <li>Based on the overall rarity of the species within the Action Area and implementation of the NMFS' Vessel Strike Avoidance measures, the Project is not expected to affect the blue whale in any measurable way.</li> </ul>	
Gulf of Mexico Bryde's whale Balaenoptera edeni (GOM subspecies)	Ρ	NMFS	NLTJ	<ul> <li>The occurrence of Gulf of Mexico Bryde's whale within the Action Area is expected to be rare and transient in nature due to the species' strong preference for deep water. No suitable habitat for this species occurs in the Brownsville Ship Channel or in nearshore Texas coastal waters. There are no documented occurrences west of Louisiana.</li> <li>Texas LNG would provide the NMFS' Vessel Strike Avoidance Measures to LNG carrier captains and would advocate compliance with the measures identified in the document.</li> <li>Based on the overall rarity of the species within the Action Area and implementation of the NMFS' Vessel Strike Avoidance measures, the Project is not expected to affect the Gulf of Mexico Bryde's whale in any measurable way.</li> </ul>	

	TABLE 5.0-1 Texas LNG Project Summary of Effect Determination				
Common Name Scientific Name	Listing Status	Agency Jurisdiction	Determination of Effect	Rationale	
West Indian manatee Trichechus manatus	E	FWS	NLAA	<ul> <li>The limited and transient occurrence of West Indian manatees in Texas coastal waters and the lack of suitable or accessible habitat at or in the immediate vicinity of the Project Site make it highly unlikely that this species could interact with Project activities.</li> <li>Seagrass habitats that could be suitable for this species occur near the mouth of the Brownsville Ship Channel so there is potential, although small, for manatees to interact with vessels associated with the Project.</li> <li>Seagrass habitats adjacent to the LNG carrier transit route near the entrance to the Brownsville Ship Channel could support transient manatees; however, Texas LNG would provide the NMFS' Vessel Strike Avoidance Measures to LNG carrier captains and would advocate compliance with the measures identified in the document.</li> <li>Based on the overall rarity of the species within the Action Area, because LNG carriers would transit through waters deeper than are used by the manatee, and with the implementation of the NMFS' Vessel Strike Avoidance Measures, the Project is not expected to affect the West Indian manatee in any measurable way.</li> </ul>	
Flowering Plants					
South Texas ambrosia Ambrosia cheiranthifolia	E	FWS	NE	<ul> <li>South Texas ambrosia was last documented within Cameron County in 1941.</li> <li>Potentially suitable habitat for South Texas ambrosia is present within loma deciduous shrubland, loma evergreen shrubland, and loma grassland habitats at the Project Site.</li> <li>Species-specific surveys were conducted for South Texas ambrosia within suitable habitats at the Project Site between October 5 and 8, 2015 (during the species' flowering period). South Texas ambrosia was not documented during the survey effort.</li> <li>Although suitable habitat for this species is present within the Project Site, due to the overall rarity of the species and negative survey results, South Texas ambrosia is not anticipated to be present at the Project Site.</li> </ul>	
Texas ayenia Ayenia limitaris	E	FWS	NE	<ul> <li>Potentially suitable habitat for Texas ayenia is present within loma deciduous shrubland, loma evergreen shrubland, and loma grassland habitats at the Project Site.</li> <li>Species-specific surveys were conducted for Texas ayenia within suitable habitats at the Project Site between October 5 and 8, 2015 (during the species' flowering season). Texas ayenia was not documented during the survey effort.</li> <li>Although suitable habitat for this species is present within the Project Site, due to the overall rarity of the species and negative survey results, Texas ayenia is not anticipated to be present at the Project Site.</li> </ul>	

	TABLE 5.0-1 Texas LNG Project Summary of Effect Determination				
Common Name Scientific Name	Listing Status	Agency Jurisdiction	Determination of Effect	Rationale	
Sea Turtles					
Green sea turtle <i>Chelonia mydas</i>	Т	NMFS FWS	NLAA NE	<ul> <li>Green sea turtles are known to occur in waters off the Gulf Coast of Texas throughout the year. This species nests within sandy beaches along the coastline of Cameron County in the vicinity of, but not within, the Brownsville Ship Channel. Use of the Brownsville Ship Channel by green sea turtles is rare, and likely limited to use as an escape route when turtles are disturbed.</li> <li>Dredging activities would be conducted using a hydraulic cutterhead dredge; use of a hopper dredge is not proposed.</li> <li>Texas LNG would implement the following measures to avoid and/or minimize impacts associated with pile driving activities: <ul> <li>conducting the majority of pile installation from land (prior to dredging the maneuvering basin);</li> <li>implementing soft starts to allow sea turtles to leave the area prior to the beginning of pile driving activities;</li> <li>minimizing impact energy to the extent feasible in order to lower underwater sound pressure levels; and/or</li> <li>using cushion blocks and/or bubble curtains during in-water pile installation.</li> </ul> </li> <li>Although the bow wave pushed by LNG carriers during transit is expected to push sea turtles away from the vessel, Texas LNG would advocate compliance with the measures identified in the document.</li> <li>Texas LNG would implement its Spill Response and Prevention Plan to avoid and/or minimize impacts on sea turtles during construction and operation of the Project.</li> </ul>	
Hawksbill sea turtle Eretmochelys imbricate	E	NMFS FWS	NLAA NE	<ul> <li>Texas is the only state outside of Florida where hawksbill sea turtles have been observed with regularity. Only one nest has been documented in Texas within the last decade, which was over 25 miles northeast of the Project Site.</li> <li>Suitable habitat for the hawksbill sea turtle does not occur within the ship channel or adjacent coastal habitats. Therefore, occurrence within the Action Area is expected to be limited to the LNG carrier transit route.</li> <li>Although the bow wave pushed by LNG carriers during transit is expected to push sea turtles away from the vessel, Texas LNG would provide the NMFS' Vessel Strike Avoidance Measures to LNG carrier captains and would advocate compliance with the measures identified in the document.</li> <li>Texas LNG would implement its Spill Response and Prevention Plan to avoid and/or minimize impacts on sea turtles during construction and operation of the Project.</li> <li>With the implementation of the measures described above, impacts on the hawksbill sea turtle during construction and operation of the Project are expected to be insignificant.</li> </ul>	

		Texas	TABLE LNG Project Summar	5.0-1 y of Effect Determination
Common Name Scientific Name	Listing Status	Agency Jurisdiction	Determination of Effect	Rationale
Kemp's ridley sea turtle <i>Lepidochelys</i> <i>kempii</i>	E	NMFS FWS	NLAA NE	<ul> <li>Kemp's ridley sea turtles are known to occur in waters off the Gulf Coast of Texas throughout the year. This species nests within sandy beaches along the coastline of Cameron County in the vicinity of, but not within, the Brownsville Ship Channel. Use of the Brownsville Ship Channel by Kemp's ridley sea turtles is rare, and likely limited to use as an escape route when turtles are disturbed.</li> <li>Potential impacts on this species from the Project and avoidance and mitigation measures are similar to those described above for green sea turtles. Therefore, impacts on the Kemp's ridley sea turtle during construction and operation of the Project are expected to be insignificant.</li> </ul>
Leatherback Sea Turtle Dermochelys coriácea	E	NMFS FWS	NLAA NE	<ul> <li>The leatherback sea turtle exhibits a preference for deep, open ocean habitat outside of the reproductive period. Only one documented nest has been recorded along the Gulf Coast of Texas since the 1940's; therefore, it is highly unlikely that the species would occur within the Project Site or along the portion of the LNG carrier transit through the Brownsville Ship Channel.</li> <li>Although the bow wave pushed by LNG carriers during transit is expected to push sea turtles away from the vessel, Texas LNG would provide the NMFS' Vessel Strike Avoidance Measures to LNG carrier captains and would advocate compliance with the measures identified in the document.</li> <li>Texas LNG would implement its Spill Prevention and Response Plan to avoid and/or minimize impacts on sea turtles during construction and operation of the Project.</li> <li>Based on the overall rarity of the leatherback sea turtle in the Action Area, combined with the implementation of the Project to impact the leatherback sea turtle is expected to be insignificant.</li> </ul>
Loggerhead sea turtle <i>Caretta caretta</i>	т	NMFS FWS	NLAA NE	<ul> <li>Loggerhead sea turtles are known to occur in waters off the Gulf Coast of Texas throughout the year. The majority of the loggerhead sea turtle nesting activity within the United States occurs in Florida, with only occasional nesting activity in Texas. Use of the Brownsville Ship Channel by loggerhead sea turtles is rare.</li> <li>Potential impacts on this species from the Project and avoidance and mitigation measures are similar to those described above for green sea turtles. Therefore, impacts on the loggerhead sea turtle during construction and operation of the Project are expected to be insignificant.</li> </ul>

TABLE 5.0-1 Texas LNG Project Summary of Effect Determination					
Common Name Scientific Name	Listing Status	Agency Jurisdiction	Determination of Effect	Rationale	
	CH	NMFS	NLAM	<ul> <li>The vessel transit routes traverses an area designated as critical habitat for the loggerhead sea turtle within the Gulf of Mexico (Unit LOGG-S-02). Sargassum (floating mats of seaweed) on the surface of the water near the LNG carrier transit route would likely be pushed away by the bow wave created by the LNG vessel. However, it is possible that Sargassum directly in the path of an LNG carrier could be bisected during LNG carrier transit.</li> <li>Impacts on designated critical habitat from the Project could occur if offshore disposal of waste (e.g., plastics). However, implementation of good housekeeping and waste management procedures that prohibit overboard solid waste disposal during transit would substantially reduce the potential for waste-related degradation of the designated critical habitat from Project-related LNG carrier transit could occur, the impacts would be temporary, limited to a very small portion of the designated critical habitat, and would not preclude the overall functions and values of the habitat.</li> </ul>	
E – Endangered	-				
P – Proposed for listing					
T – Threatened					
CH - Critical habitat					
LAA - May affect, likely to	o adversely affect				
NAM - No adverse modif					
NLAA - May affect, but is	not likely to adversely affect	t			
•	s not likely to adversely modi	fy critical habitat			
NE – No effect					
NLTJ – May affect, but is	not likely to jeopardize				

# 6.0 CUMULATIVE IMPACTS

In Biological Opinions (BO), the FWS is required to consider "cumulative effects," which are defined as the effects of future state, tribal, local, or private actions that are reasonably certain to occur in the Action Area considered in a BO (50 CFR 402.02). Per the FWS's March 1998 Endangered Species Consultation Handbook: Procedures for Conducting Consultation and Conference Activities Under Section 7 of the Endangered Species Act, other federal projects (e.g., projects with a federal nexus) are not normally considered in the cumulative impact analysis used to make an effect determination for the purposes of Section 7 consultations. However, at the direction of the FWS, these future federal actions are now included in this revised BA for consideration by the FWS given the proximity in time and space of these projects, and under other circumstances (another federal agency's jurisdiction for example), these projects would have been analyzed in the same EIS (refer to the February 8, 2019 letter from FWS regarding the Texas LNG Project).

Cumulative effects on federally listed species may occur where federal, state, tribal, local, or private actions that are reasonably certain to occur are constructed in the Action Area and would affect federally listed species directly or indirectly through habitat alteration or loss. The Commission examined these actions within its final EIS for the Project and the cumulative impacts discussion in the final EIS is incorporated here by reference. These actions may include:

- oil and gas exploration and production (including non-jurisdictional natural gas gathering systems);
- FERC-jurisdictional natural gas interstate transportation and LNG projects and associated non-jurisdictional facilities;
- other energy projects, including power plants or electric transmission lines;
- mining operations;
- transportation or road projects; and
- commercial/residential/industrial and other development projects.

Section 4.13.1 of the final EIS provides a listing of other projects in the geographic scope of analysis considered for cumulative impacts. The geographic scope for threatened and endangered species was generally determined to be the Hydrologic Unit Code (HUC) 12 watershed; however, due to the diversity in life history and range of threatened and endangered species potentially affected by the Texas LNG Project, cumulative impacts were independently reviewed for each species or group of species. For example, threatened or endangered bird species are more mobile with larger ranges when compared to terrestrial reptiles that may not extend beyond a relatively small area. Discussions of cumulative impacts on threatened and endangered species are grouped by taxa and are limited to only those threatened and endangered species identified in this BA as potentially affected by the Texas LNG Project. Species that are not anticipated to be present at the Project Site, or otherwise affected by the Texas LNG Project, due to a lack of suitable habitat or species range, are not discussed further with regard to cumulative impacts.

## 6.1 MAMMALS

#### 6.1.1 West Indian Manatee

Other projects considered for cumulative impacts on West Indian manatees are those that would conduct activities within or otherwise affect the Brownsville Ship Channel. Projects considered for cumulative impacts on West Indian manatee include the Rio Grande LNG Project, Annova LNG Project, Valley Crossing Pipeline, Kingsville to Brownsville Pipeline, the waterway improvement projects, and the Port of Brownsville Projects.

As discussed in section 4.2.8, we have determined that the Texas LNG Project is not likely to adversely affect the West Indian manatee; however, consultations under Section 7 of the ESA have not been completed (see our recommendation in the section 7.0). Impacts on West Indian manatee resulting from the Texas LNG Project are most likely to occur during dredging and pile driving activities, as well as increased vessel traffic during construction and operation. However, due to the rarity of manatee occurrence in the Brownsville area, as well as the lack of suitable foraging habitat, impacts are not anticipated to occur.

Impacts on West Indian manatees resulting from the other two LNG projects considered (Rio Grande LNG and Annova LNG) would be similar to those discussed for the Texas LNG Project. While the Kingsville to Brownsville Pipeline would cross the Brownsville Ship Channel, it is anticipated that this crossing would be conducted via horizontal directional drill, as was done for the Valley Crossing Pipeline, and would not result in any direct impacts on the Brownsville Ship Channel. Therefore, these pipeline projects are not anticipated to affect West Indian manatee. In addition, most of the Port of Brownsville projects considered were all recently completed and would not overlap with construction of the Texas LNG Project. Therefore, the Port of Brownsville projects are not anticipated to cumulative impacts on West Indian manatees.

Publicly available information regarding the anticipated schedules for the projects discussed above indicate that it is possible that construction activities associated with several of the waterway improvement projects and both of the other LNG projects would be concurrent with the Texas LNG Project. All projects operating within the Brownsville Ship Channel are anticipated to implement measures identified by FWS and recommended by FERC to minimize potential impacts on manatees. Due to the rarity of the West Indian manatee and measures that would be implemented if a manatee were to occur within the Brownsville Ship Channel, cumulative impacts are not anticipated to occur.

#### 6.1.2 Whales

Other projects considered for cumulative impacts on federally listed threatened and endangered whales (including the sperm whale, fin whale, blue whale, and sei whale) and the Gulf of Mexico Bryde's whale that is proposed for listing are those that would include large ocean-going vessels, such as LNG carriers, transiting in the Gulf of Mexico to and from the Texas LNG terminal. Projects considered for cumulative impacts on whales include the Rio Grande LNG Project, Annova LNG Project, and Port of Brownsville projects, all of which would contribute to large vessel traffic. The Tuxpan Project would also be constructed within the Gulf of Mexico; however, based on the anticipated project schedule, construction of the Tuxpan Project would be completed prior to the start of construction of the Texas LNG Project and is therefore not anticipated to contribute to cumulative impacts on federally listed whale species.

As discussed in section 4.2, we have determined that the Texas LNG Project is not likely to adversely affect whales; however, consultations under Section 7 of the ESA have not been completed (see our recommendation in section 7.0). Although no whale species are expected to venture into the relatively shallow waters surrounding the Texas LNG Project site, individual whales may be subjected to strikes by LNG carriers and other large vessels transiting in the Gulf of Mexico to and from the Brownsville Ship Channel. Although federally listed whale species in the Gulf of Mexico vary in distribution, habitat, and behavior, effects of the Texas LNG Project are expected to be similar for all listed whale species. Texas LNG currently estimates that up to 74 LNG carriers per year would visit the Texas LNG terminal; however, the likelihood of collision with a whale is low because whales are generally able to detect and avoid large vessels and Texas LNG would encourage LNG carrier operators to adhere to collision-avoidance measures, as described in NMFS' most recent *Vessel Strike Avoidance Measures and Reporting for Mariners* (revised February 2008).

Impacts on whales resulting from the other two LNG projects considered (Rio Grande LNG and Annova LNG) as well as the Port of Brownsville projects that could result in increased vessel traffic, would be similar to those discussed for the Texas LNG Project and additive. The number of additional vessels associated with the Port of Brownsville projects is not publicly available; however, during operations, about 80 to 125, 312, and 74 LNG carriers would call on the Annova, Rio Grande, and Texas LNG terminals per year, respectively. It is anticipated that vessels calling on other Port of Brownsville facilities, including the Annova LNG and Rio Grande LNG projects, would also comply with NMFS' measures to minimize vessel strikes. Nevertheless, the three LNG projects would result in an estimated 17 percent annual increase in ship traffic within the Brownsville Ship Channel during construction and up to 48 percent during operation, which would increase the likelihood of vessel strikes; therefore, cumulative impacts on federally listed whales are anticipated to be intermittent and minor.

#### 6.1.3 Ocelot and Jaguarundi

The geographic scope for cumulative impacts on the ocelot and jaguarundi was considered to be terrestrial projects located within the HUC 12 watershed affected by the Texas LNG Project. Projects considered for cumulative impacts on the ocelot and jaguarundi include the Rio Grande LNG Project and associated non-jurisdictional facilities, Annova LNG Project and associated non-jurisdictional facilities, non-jurisdictional facilities associated with the Texas LNG Project, Valley Crossing Pipeline, Kingsville to Brownsville Pipeline, San Roman Wind Farm, Cross Valley Project, seven transportation projects, six Port of Brownsville Projects, SpaceX Commercial Spaceport Project, Stargate Facility, Palo Alto Battlefield Cultural Landscape Restoration, and Bahia Grande Coastal Corridor Project.

Dense thornscrub associated with the lomas on the Texas LNG Project Site provide suitable habitat for ocelot and jaguarundi, as discussed in sections 3.3.2.1 and 3.3.2.2. Further, surveys of the Project Site identified feline tracks consistent with ocelot; however, these could not be definitively identified. While suitable habitat is present on the Project Site and is within the known range of ocelots and jaguarundi, the Project Site likely serves only as stopover or temporary habitat for transient individuals rather than a breeding pair due to its size and lack of connectivity with larger more contiguous tracts, such as those present within the Laguna Atascosa NWR. Further, if an ocelot or jaguarundi is present on the site at the start of construction activities it would likely relocate to suitable adjacent habitat. Therefore, we have determined that the Texas LNG Project is not likely to adversely affect the jaguarundi. In a letter dated 1.4). However, the FWS did not concur with our initial determination of not likely to adversely affect regarding the ocelot. As discussed in greater detail in section 1.4, we have revised this BA to determine that the Project is likely to adversely affect the ocelot. As such, consultations under Section 7 of the ESA have not been completed (see our recommendation in section 7.0).

As discussed in greater detail in sections 3.3.2.1 and 3.3.2.2, the primary threat to ocelot and jaguarundi populations in the U.S. is habitat loss, degradation, and fragmentation (FWS, 2013a). The Texas LNG Project would contribute to habitat loss; however, this loss represents a small fraction of the overall available habitat present in the region. Nevertheless, due to the large home ranges of ocelots and importance of corridor habitat to connect to Mexican populations, even incremental habitat loss could be significant. Also as discussed in section 3.3.2.1, the population size in Texas and growing isolation from loss of habitat connectivity with ocelot and jaguarundi populations in Mexico are contributing to a growing threat of genetic inbreeding in the Texas ocelot and jaguarundi populations. Moreover, the construction of roads through ocelot and jaguarundi habitat has resulted in high rates of road mortality, further inhibiting population growth and connectivity with adjacent populations (FWS, 2013a). These are important factors to consider when addressing potential cumulative impacts on these species.

Not all of the projects listed above are anticipated to impact ocelot and jaguarundi habitat, such as the Port of Brownsville projects, which are located within densely developed, previously disturbed areas.

In addition, several projects would result in beneficial impacts on ocelots and jaguarundis including the Bahia Grande Coastal Corridor Project, the purpose of which is to further conserve land, and the Highway 100 Wildlife Crossings, which are intended to minimize impacts from road traffic. The other two LNG projects, as well as the pipeline projects proposed in the area, are anticipated to have the greatest impacts on ocelot habitat through removal and conversion to industrial uses and fragmentation, respectively. The construction of the San Roman Wind Farm also resulted in the loss of ocelot and jaguarundi habitat and fragmentation of the Bahia Grande Ocelot Coastal Corridor between the Bahia Grande Unit of the Laguna Atascosa NWR and other units of the Laguna Atascosa NWR to the north. In addition, these projects along with several of the transportation projects could result in increased road traffic and/or additional roads for transiting ocelots and jaguarundis to cross. Direct mortality as a result of construction of the projects considered in this cumulative impacts analysis for ocelots and jaguarundi are unlikely due to the ability of individuals to leave the area; however, long-term impacts resulting from habitat loss and the potential for subsequent reduced genetic diversity from inbreeding could occur.

As discussed above, the past and continued development in and around Brownsville and across the border in Mexico has decreased the available corridor habitat necessary to connect ocelot and jaguarundi populations in Mexico and the U.S. While relatively small barriers such as the Brownsville Ship Channel and SH 4 do not create a significant impediment to individual movements, ocelots and jaguarundi require contiguous dense thornscrub for cover over longer distances (TPWD 2017a; 2017b). In addition, ocelots and jaguarundis are elusive species with relatively large home ranges and low population densities that tend to avoid human development and activity (FWS, 2013a). The current remaining habitat corridor in the region to connect U.S. and Mexico populations is located adjacent to and within the proposed Rio Grande LNG and Texas LNG Project sites north of the Brownsville Ship Channel. The area adjacent to the proposed Rio Grande LNG (see figure 3.3-4) is a conservation easement on land owned by the BND that expires in 2023. Annova has been working closely with the FWS to configure their proposed project to reduce potential impacts on ocelots and jaguarundis to the maximum extent practicable. This includes maintaining an approximately 1,500-foot-wide corridor to the west of the Annova LNG terminal, directly across from the existing wildlife corridor on the north side of the Brownsville Ship Channel. Further the entirety of the Texas LNG Project Site would not be fenced; however, ocelots would not be anticipated to utilize the Site following the construction of the Project.

While a travel corridor would be maintained to allow ocelots and jaguarundis to move between Mexico and the U.S., the addition of three large industrial facilities in proximity to that corridor (Annova LNG, Rio Grande LNG, and Texas LNG), would create additional noise, light, and traffic, all of which could deter ocelots or jaguarundis from utilizing the corridor. However, in an effort to minimize impacts as a result of increased light pollution on all wildlife, including ocelots and jaguarundis, all three LNG projects have indicated that they would utilize down-facing lights. Other impacts, such as those associated with noise, would be minimized by the projects to the extent practicable; however, due to the proximity of the Annova LNG and Rio Grande LNG Projects to the wildlife corridors, facility-generated noise during construction and operation would still be audible to ocelots and jaguarundis utilizing the wildlife corridor.

In addition, increased road traffic along SH 4 associated with the Kingsville to Brownsville Pipeline, Valley Crossing Pipeline, SpaceX Commercial Spaceport Project, and the Stargate Facility, as well as increased traffic along SH 48 associated with the Texas LNG Project, Kingsville to Brownsville Pipeline, Valley Crossing Pipeline, and the Port of Brownsville projects would result in increased potential for vehicle strikes on ocelots and jaguarundis.

As described above, there is potential for the continued reduction of suitable ocelot and jaguarundi habitat to a single, narrow corridor among industrial facilities. The loss, degradation, and fragmentation of habitat have been cited by the FWS in its 2010 Recovery Plan, as the primary threat to U.S. ocelot and jaguarundi populations. The further narrowing of this corridor could result in decreased dispersal of

individuals between U.S. and Mexico populations, resulting in decreased genetic diversity (inbreeding). Further, the projects assessed for cumulative impacts on ocelots and jaguarundis would increase road traffic, particularly during periods of concurrent construction (see table 4.13.1-1 in the final EIS), which is the primary cause of direct mortality on U.S. ocelot and jaguarundi populations (TPWD 2017a; 2017b). Due to the past, present, and proposed future development throughout the geographic scope for assessing cumulative impacts on ocelots and jaguarundis, as well as the associated increases in road traffic, light, and noise, we have determined that cumulative impacts on ocelots and jaguarundis would be permanent and significant.

#### 6.2 BIRDS

#### 6.2.1 Northern Aplomado Falcon

The geographic scope for cumulative impacts on the northern aplomado falcon was considered to be terrestrial projects located within the HUC 12 watershed affected by the Texas LNG Project. Projects considered for cumulative impacts on the northern aplomado falcon include the Rio Grande LNG Project and associated non-jurisdictional facilities, Annova LNG Project and associated non-jurisdictional facilities associated with the Texas LNG Project, Valley Crossing Pipeline, Kingsville to Brownsville Pipeline, San Roman Wind Farm, Cross Valley Project, transportation projects, Port of Brownsville Projects, SpaceX Commercial Spaceport Project, Stargate Facility, Palo Alto Battlefield Cultural Landscape Restoration, and Bahia Grande Coastal Corridor Project.

The Texas LNG Project Site provides suitable nesting and foraging habitat for the northern aplomado falcon. As discussed in section 4.1.1.2, Texas LNG implemented design measures recommended by the FWS to avoid impacts on suitable habitat to the extent practicable. Further, surveys of the Project Site did not identify any existing nests that could be utilized by northern aplomado falcons. Texas LNG has also indicated that surveys would be conducted prior to the start of construction to ensure that no nesting birds are present. In a letter dated February 8, 2019, the FWS did not concur with our initial determination of not likely to adversely affect for the aplomado falcon, but contends that potential take would be covered under an existing 99-year Safe Harbor Agreement, as discussed further in section 1.4..

For the majority of projects considered, impacts on northern aplomado falcons are not known; however, suitable habitat is also present on the Annova LNG and Rio Grande LNG sites and would likely be crossed by the linear transmission and pipeline projects in the area. The Port of Brownsville projects are primarily located in an already industrialized area that likely does not provide suitable habitat for northern aplomado falcons. Further, the San Roman Wind Farm, LNG projects, and overhead transmission line projects include elevated structures and wires that could result in bird strikes. Texas LNG has indicated that it would minimize the likelihood of bird strikes with the communication tower through implementation of measures recommended by FWS. Texas LNG has also indicated it would light elevated structures (in accordance with Federal Aviation Administration regulations) in a manner that would cause the least impact on migratory birds (flashing lights). It is anticipated that other projects with elevated structures would implement similar measures to minimize impacts the northern aplomado. However, while these measures would minimize impacts on northern aplomado falcons, bird strikes with elevated structures could still occur. Impacts on habitat associated with the pipeline and transmission lines are anticipated to be temporary with construction areas restored following the completion of activities.

Permanent aboveground facilities such as the LNG projects would result in the removal of the already limited available suitable foraging and nesting habitat for aplomado falcons. These cumulative impacts on habitat could prevent establishment of nesting pairs and would limit available foraging habitat within the area. We received a comment from the FWS on the draft EIS asserting that the cumulative impacts on aplomado falcons would be significant. We agree.

#### 6.2.2 Shorebirds, Marsh Birds, and Wading Birds

Other projects considered for cumulative impacts on threatened or endangered shorebirds (piping plover and red knot), marsh birds (eastern black rail), and wading birds (whooping crane) are those that would conduct activities adjacent to the Brownsville Ship Channel and those projects that include elevated structures and wires that could result in bird strikes. Projects considered for cumulative impacts on piping plover, red knot, eastern black rail, and whooping crane include the Rio Grande LNG Project and associated non-jurisdictional facilities, Annova LNG Project and associated non-jurisdictional facilities associated with the Texas LNG Project, San Roman Wind Farm, Valley Crossing Pipeline, Kingsville to Brownsville Pipeline, waterway improvement projects, Port of Brownsville projects, SpaceX Commercial Spaceport Project, and the Stargate Facility.

We have determined that the Texas LNG Project is not likely to adversely affect the two federally listed shorebirds (piping plover and red knot) and wading bird (whooping rane), as discussed in sections 4.1.2 and 4.1.3. In a letter dated February 8, 2019, the FWS concurred with these determinations. Suitable wintering habitat for these species is present within the Texas LNG Project Site for all three species and designated critical habitat is present within dredge material placement areas across from the Project Site for piping plover. Texas LNG has indicated that it would implement measures recommended by FWS to minimize potential impacts on piping plover and red knot by conducting preconstruction surveys. Further, based on consultations with FWS, the dredge material placement areas may serve as habitat for piping plover and red knot; however, they no longer contain the primary constituent elements for wintering piping plover critical habitat because the dredge material has raised the ground level and effectively cut off water flow that is required for a tidal flat.

The other industrial development projects considered, including the other Brownsville LNG projects and Port of Brownsville projects are anticipated to result in similar impacts on piping plover and red knot. The Texas LNG Project, other LNG projects, and some of the Port of Brownsville projects would result in the permanent conversion of the existing shoreline habitat to industrial land; however, the dredging of the Texas LNG marine berth would likely restore tidal flats north of the Texas LNG Project Site, potentially creating habitat for shorebirds and wading birds (see section 4.1.2.1). The projects considered would result in a cumulative impact on piping plover, red knot, and whooping crane; however, there is abundant wintering habitat present throughout the southern Texas coast, including within the Laguna Atascosa NWR, Lower Rio Grande Valley NWR, and the Loma Ecological Preserve. Therefore, cumulative impacts on piping plovers, red knots, and whooping cranes are not anticipated to be significant.

As discussed in section 4.1.5, we have determined that the proposed Project is not likely to jeopardize the continued existence of the eastern black rail. Similar to shorebird species, the projects considered that would conduct activities adjacent to the Brownsville Ship Channel would result in cumulative impacts on potentially suitable habitat for the eastern black rail. However, all projects and activities would be required to comply with the Clean Water Act by avoiding, minimizing, or mitigating wetland impacts. Given the availability of emergent wetlands in the vicinity of the Texas LNG Project Site and requirements for wetland mitigation, cumulative impacts on eastern black rails are not anticipated to be significant.

In addition, similarly to the northern aplomado falcon, the projects considered that include elevated structures and wires that could result in bird strikes would result in cumulative impacts on all four of the migratory bird species discussed in this section. However, as discussed in section 6.2.1, Texas LNG has indicated that it would minimize the likelihood of bird strikes through the implementation of mitigation measures. Other project proponents are anticipated to implement similar mitigation measures to minimize the likelihood of bird strikes on both shorebird species, the eastern black

rail, and the whooping crane resulting from bird strikes with elevated structures are not anticipated to be significant.

#### 6.3 SEA TURTLES

Other projects considered for cumulative impacts on sea turtles are those that would conduct activities within or otherwise affect the Brownsville Ship Channel. Projects considered for impacts on sea turtles include the Rio Grande LNG Project, Annova LNG Project, Valley Crossing Pipeline, Kingsville to Brownsville Pipeline, waterway improvement projects, and Port of Brownsville projects.

As discussed in section 4.4.1.3, we have determined that the Texas LNG Project is not likely to adversely affect sea turtles; however, consultations under Section 7 of the ESA have not been completed (see our recommendation in section 7.0). Impacts on sea turtles associated with the Texas LNG Project are most likely to occur as a result of dredging and pile driving activities, as well as increased vessel traffic during construction and operation. Texas LNG has indicated that it would implement measures designed to minimize potential impacts on sea turtles including conducting the majority of pile driving from land, prior to dredging, utilizing a cutterhead suction dredge, and providing all vessels associated with the Project guidance regarding measures to be implemented to avoid vessel strikes. Based on the implementation of these measures, we have determined that the Texas LNG Project is not likely to adversely affect sea turtles; however, due to the concurrent construction schedules and scopes of the other projects considered, cumulative impacts on sea turtles would be likely to occur.

Impacts on sea turtles resulting from the other two LNG projects considered (Rio Grande LNG and Annova LNG) would be similar to those discussed for the Texas LNG Project, as would the measures that would be implemented to minimize impacts (see our recommendation in section 7.0). While both the Valley Crossing Pipeline and the Kingsville to Brownsville Pipeline would cross the Brownsville Ship Channel, it is anticipated that these crossings would be conducted via horizontal directional drill and would not result in any direct impacts on the Brownsville Ship Channel. Similarly, the Valley Crossing Pipeline crossed the Brownsville Ship Channel via horizontal directional drill. Therefore, these pipeline projects are not anticipated to affect sea turtles. In addition, all but two (GEOTRAC Industrial Hub and Big River Steel Mill) of the Port of Brownsville projects considered were all recently completed and would not overlap with construction of the Texas LNG Project. Therefore, the recently completed Port of Brownsville projects are not anticipated to contribute to cumulative impacts on sea turtles. The GEOTRAC Industrial Hub consists of multiple parcels of land identified for future industrial development, several of which are adjacent to the Brownsville Ship Channel. While development of these areas is anticipated to be ongoing as future projects arise, it is unknown whether the development of any of the parcels adjacent to the Brownsville Ship Channel would overlap with the Texas LNG Project. Similarly, the location and schedule associated with the Big River Steel Mill is unknown. If development of these areas did overlap with construction of the Texas LNG Project, impacts are anticipated to be similar, potentially requiring dredging and/or shoreline stabilization, vessel traffic, and land disturbance. If constructed concurrent with the Texas LNG Project, development of other parcels along the Brownsville Ship Channel as part of the GEOTRAC Industrial Hub or Big River Steel Mill, could contribute to cumulative impacts on sea turtles.

Based on the BO issued for the Brazos Island Channel Improvement Project, dredging activities in the Brownsville Ship Channel utilizing hopper dredges routinely result in the direct mortality of sea turtles (COE, 2014). While the COE would implement numerous measures to reduce sea turtle mortality, such as pre-dredging trawls to safely remove sea turtles from the area, NMFS has conducted a jeopardy analysis and issued a take permit to the COE with limits on the number of sea turtles that can be taken during dredging activities. It is anticipated that the other waterway improvement projects, all of which require dredging activities, would have the potential to similarly impact sea turtles.

Publicly available information regarding the current anticipated schedules for the projects discussed above indicate that it is possible that construction activities associated with several of the waterway improvement projects and both of the other LNG projects would be concurrent with the Texas LNG Project. In general, sea turtles present in the area at the start of construction activities are anticipated to relocate to nearby suitable habitat or avoid the area. However, the concurrent construction activities within the Brownsville Ship Channel could limit the habitat available to which sea turtles could relocate. For instance, a sea turtle startled into moving from one project area may relocate to another project area, and so on until suitable habitat is found. During dredging activities in which hopper dredges are used, such as the Brazos Island Harbor Channel Improvement Project, this could cause sea turtles to move into the dredging area that might otherwise have been avoided by the turtle.

Increased disturbance and searching for available habitat could result in increased stress and energy expenditure for sea turtles in the area. Further, increases in sedimentation and turbidity as well as disturbance of benthic environments that serve as habitat for sea turtle prey species could also result in cumulative impacts on sea turtles by reducing water quality and prey availability.

Concurrent pile driving and dredging activities are anticipated to result in cumulative impacts from increased underwater noise. Due to the short impulsive nature of pile driving noises, it is very unlikely that the peak sound pressure levels from multiple pile drivers would occur at exactly the same instant, so there would be no increase in the predicted pile driving peak sound pressure levels. Rather, the number of pile driving events would increase due to the multiple active construction areas. Further, at locations midway between two active pile driving projects, the sound exposure levels would be expected to increase during simultaneous pile driving activities. The threshold distances for permanent and temporary injury for sea turtles, as outlined for the Texas LNG Project in table 4.4-2, would not be expected to increase significantly in size. However, during simultaneous pile driving at all three LNG projects, the behavioral disturbance area for sea turtles would increase. In some cases, the behavioral disturbance distances for the projects would overlap and would likely encompass much of the Brownsville Ship Channel. The anticipated cumulative impacts from underwater noise impacts are further discussed in the final EIS.

The greatest impact on sea turtles during concurrent pile driving would be limiting the available habitat for avoiding increased underwater noise levels. Sea turtles would be more likely to encounter behavioral and injury thresholds when avoiding pile driving associated with one project. For example, a sea turtle avoiding pile driving associated with the Rio Grande LNG Project could relocate near pile driving associated with the Texas LNG Project resulting in increased energy expenditure as well as increased potential for injury. Both the Annova LNG and Rio Grande LNG projects are anticipated to implement measures similar to Texas LNG, including limiting in-water pile driving to the minimum extent practicable, utilizing soft starts, utilizing mitigation measures such as bubble curtains or cushion blocks (see our recommendation in section 7.0), and consulting with NMFS regarding other measures that could be implemented.

In addition to impacts on sea turtles resulting from construction activities, increased vessel traffic associated with the LNG projects and anticipated to occur as a result of the Port of Brownsville projects could also affect sea turtles in the area. Vessel strikes are a common cause of sea turtle mortality; however, it is anticipated that most vessels would adhere to the NMFS Southeast Region's *Vessel Strike Avoidance Measures and Reporting for Mariners* (2008). Further, the Brownsville Ship Channel is an active vessel transit route to the Port of Brownsville and receives over 1,000 ships per year (BND, 2017). Therefore, the increase in ship traffic could increase the likelihood of vessel strikes; however, this increase is not anticipated to be significant due to implementation of NMFS guidance.

Based on the size and proximity of the projects considered, as well as the overlapping construction schedules, a cumulative impact on sea turtles is anticipated to occur. All projects are subject to the

requirements of the ESA and are thus required to consult with NMFS regarding potential impacts on sea turtles. Through this consultation process, the projects considered would be required to implement best management practices and/or other measures recommended by NMFS to minimize potential impacts on sea turtles. In some instances, such as the Brazos Island Harbor Channel Improvement Project, take of sea turtles may still be likely and NMFS would issue a take permit. In other cases, such as the Texas LNG Project, implementation of these measures may result in a determination that the project is not likely to adversely affect sea turtles. Individually, the projects considered are not anticipated to have significant impacts on sea turtles; however, the density and nature of activities potentially occurring within the area and at the same time would result in moderate cumulative impacts on resident sea turtles; however, these impacts are not anticipated to have population-level effects.

# 7.0 FERC REQUIREMENTS

We included several environmental recommendations in our final EIS, listed below. These recommendations may be accepted or fulfilled by Texas LNG prior to certificate issuance, or alternatively required by the Commission's Order (if the Project is authorized by the Commission) and must be fulfilled prior to construction. Several of these recommendations are pertinent to avoidance, minimization, or mitigation of effects for wildlife and aquatic habitats, including those containing or potentially containing federally listed species. These recommendations include:

- No. 15 Prior to construction, Texas LNG shall consult with the FWS to develop a revised Migratory Bird Plan that addresses TPWD and FWS recommendations. Texas LNG shall file with the Secretary the final Migratory Bird Plan and evidence of consultation with the FWS.
- No. 16 Prior to initiating pile driving activities, Texas LNG shall perform initial test drives to measure the actual underwater noise generated during in-water pile driving. Following the completion of the initial test drives, Texas LNG shall file with the Secretary and NMFS the acoustic monitoring methods and results, including any additional mitigation measures that it will implement to reduce noise to anticipated levels. Texas LNG shall not initiate in-water pile driving for the Project until approved by the Director of OEP.
- No. 17 During in-water construction activities, Texas LNG shall utilize biological monitors to ensure that federally listed or other special status species are not present within the Project area. In the event that federally listed or other special status species are observed, Texas LNG shall stop all in-water construction activities until the individual(s) leave the area on their own and Texas LNG shall notify FWS or NMFS. Prior to construction, Texas LNG shall file documentation, for review and written approval by the Director of OEP, demonstrating that these provisions have been incorporated into its environmental training program.
- No. 18 Texas LNG shall not begin construction activities <u>until</u>:
  - a. the FERC staff receives comments from the FWS and the NMFS regarding the proposed action;
  - **b.** the staff completes formal consultation with the FWS and NMFS, if required; and
  - **c.** Texas LNG has received written notification from the Director of OEP that construction or use of mitigation may begin.

## 8.0 **REFERENCES**

- Baker, A., P. Gonzalez, R.I.G. Morrison, and B.A. Harrington. 2013. Red Knot (Calidris canutus). The Birds of North America Online (A. Poole Ed.). Ithaca: Cornell Lab of Ornithology.
- Brownsville Navigation District. 2017. Comprehensive Annual Financial Report 2016. http://www.portofbrownsville.com/wp-content/uploads/2017/01/BND-CAFR-2016.pdf. Accessed July 2017.
- Burger, J., S. A. Carlucci, C. W. Jeitner, and L. Niles. 2007. Habitat Choice, Disturbance, and Management of Foraging Shorebirds and Gulls at a Migratory Stopover. Journal of Coastal Research 23:1159–1166.
- Burger, J. 1991. Foraging Behavior and the Effect of Human Disturbance on the Piping Plover (Charadrius melodus). Journal of Coastal Research 7:39-52.
- Campbell, L. 2003. Endangered and Threatened Animals of Texas, Their Life History and Management. Texas Parks and Wildlife Department, Wildlife Division. Austin, Texas. Revised and Approved by the U.S. Fish and Wildlife Service. Available online at https://tpwd.texas.gov/publications/pwdpubs/media/pwd\_bk\_w7000\_0013.pdf. Accessed January 2016.
- Carvajal S., A. Caso., R. Flores, and M. Grigione. 2004. Presencia del jaguarundi (Herpailurusyaguarondi) en el Parque Nacional Cumbres de Monterrey, Nuevo León, México. VI Congreso Nacional de Áreas naturales Protegidas. Dr. Eduardo Aguirre Pequeño, Monterrey, Nuevo Leon.
- de Oliveira, T. 1998. Leopardus wiedii. Mammalian Species, 579: 1-6.
- Deutsch, C.J., C. Self-Sullican, and A. Mignucci-Giannoni. 2008. *Trichechus manatus*. The IUCN Red List of Threatened Species 2008: e.T22103A9356917. Available online at http://www.iucnredlist.org/details/22103/0. Accessed December 2015.
- eBird. 2018. Species Maps. Available online at https://ebird.org/map/. Accessed July 2018.
- Elliott-Smith, E., S.M. Haig, and B.M. Powers. 2009. Data from the 2006 International Piping Plover Census: U.S. Geological Survey Data Series 426.
- Fischer, C. and M. Tewes. 1996. Spatial Patterns and Habitat Use by Free-ranging Cats near International Bridges in Texas. Prepared by Caesar Kleberg Wildlife Research Institute for the Texas Parks and Wildlife Department. Texas A&M University-Kingsville, Kingsville, Texas. Available online at https://tpwd.texas.gov/business/grants/wildlife/section\_6/projects/mammals/e1\_j55\_final\_report. pdf. Accessed January 2016.
- Fuller, D.A., A.M. Tappan, and M.C. Hester. 1987. Sea Turtles in Louisiana's Coastal Waters. Prepared for Coastal Fisheries Institute and Louisiana Sea Grant College Program, Louisiana State University. August 1987. Available online at http://www.seagrantfish.lsu.edu/pdfs/seaturtles.pdf. Accessed April 2015.

Gerstein, E.R. 2002. Manatees, Bioacoustics, and Boats. American Scientist 90:154-163.

- Griffith, G.E., S.A. Bryce, J.M. Omernik, and A.C. Rogers. 2007. Ecoregions of Texas. Prepared for the Texas Commission on Environmental Quality. Report No. AS-199 (12/07). http://ecologicalregions.info/data/tx/TXeco\_Jan08\_v8\_Cmprsd.pdf. Accessed May 2018.
- Goss-Custard, J.D., P. Triplet, F. Sueur, and A.D. Wes. 2006. Critical Thresholds of Disturbance by People and Raptors in Foraging Wading Birds. Biological Conservation. 127: 88–97.
- Haines, A.M., M.E. Tewes, and L.L. Laack. 2005. Survival and Sources of Mortality in Ocelots. Journal of Wildlife Management, volume 69, 255-263.
- Handley, L., D. Altsman, and R. DeMay, eds. 2007. Seagrass Status and Trends in the Northern Gulf of Maexico: 1940-2002: U.S. Geological Survey Scientific Investigations Report 2006-5287 and U.S. Environmental Protection Agency 855-R-04-003. https://pubs.usgs.gov/sir/2006/5287/pdf/CoverandContents.pdf. Accessed May 2018.
- Haig, S.M., C.L. Ferland, F.J. Cuthbert, J. Dingledine, J.P. Goossen, A. Hecht, and N. McPhillips. 2005. A Complete Species Census and Evidence for Regional Declines in Piping Plovers. Journal of Wildlife Management 69(1):160-173.
- Haines, A.M., M.E. Tewes, and L.L. Laack. 2005. Survival and Sources of Mortality in Ocelots. Journal of Wildlife Management, volume 69, 255-263.
- Hodne, G. 2015. Texas Pelagics. Available online at http://texaspelagics.com/marine-mammals-2/spwha-dist/. Accessed November 2015.
- Jefferson, T.A., M.A. Webber, and R.L. Pitman. 2008. Marine Mammals of the World. Academic Press, London.
- Keddy-Hector, D.P. 2000. Aplomado Falcon (*Falco femoralis*). In A. Poole and F. Gill (eds.). The Birds of North America no. 549. The Birds of North America, Inc., Philadelphia Pennsylvania.
- Laack, L. 1991. Ecology of the Ocelot (Felis pardalis) in South Texas. M.S. Thesis, Texas A&M University, Kingsville, Texas.
- Moein, S.E., J.A. Musick, J.A. Keinath, D.E. Barnard, M.L. Lenhardt, and R. George. 1995. Evaluation of seismic sources for repelling sea turtles from hopper dredges, pp 90-93. In: L.Z. Hales (ed.), Sea Turtle Research Program: Summary Report. Technical Report CERC-95.
- NBC5-KXAS. 2012. Rare Manatee Spotted Near Corpus Christi. Available online at: https://www.nbcdfw.com/news/local/Rare-Manatee-Spotted-Near-Corpus-Christi-170693306.html. Accessed August 2018.
- National Marine Fisheries Service. 2005. Letter from to R. Crabtree (Regional Administrator) to B. Gen. Walsh (U.S. Army Corps of Engineers, South Atlantic Division). Letter dated June 24, 2005.
- National Oceanic and Atmospheric Administration. 2013. Booklet Chart Southern Part of Laguna Madre. NOAA Chart 11301. National Oceanic and Atmospheric Administration, National Ocean Service, Office of Coastal Survey. Available online at http://www.charts.noaa.gov/BookletChart/11301\_BookletChart.pdf. Accessed January 2016.

- National Oceanic and Atmospheric Administration. 2009. Amendment 1 to the Consolidated Atlantic Highly Migratory Species Fishery Management Plan: Essential Fish Habitat. NOAA National Marie Fisheries Service, Highly Migratory Species Management Division, Office of Sustainable Fisheries, Silver Spring, MD. Available online at: http://www.fisheries.noaa.gov/sfa/hms/documents/fmp/am1/feis/feis\_amendment\_total.pdf Accessed June 2015.
- National Oceanic and Atmospheric Administration, National Marine Fisheries Service. 2018a. Sperm Whale (*Physeter macrocephalus*). https://www.fisheries.noaa.gov/species/spermwhale#overview. Accessed June 2018.
- National Oceanic and Atmospheric Administration, National Marine Fisheries Service. 2018b. Fin Whale (*Balaenoptera physalus*) https://www.fisheries.noaa.gov/species/fin-whale. Accessed June 2018.
- National Oceanic and Atmospheric Administration, National Marine Fisheries Service. 2018c. Gulf of Mexico Bryde's Whale *Balaenoptera edeni (GoM subspecies)*. https://www.fisheries.noaa.gov/species/gulf-mexico-brydes-whale. Accessed August 2018.
- National Oceanic and Atmospheric Administration, National Marine Fisheries Service. 2016. Status Review of Bryde's Whales (*Balaenoptera edeni*) in the Gulf of Mexico Under the Endangered Species Act. http://sero.nmfs.noaa.gov/protected\_resources/brydes\_whale/documents/bryde\_s\_whale\_status\_r eview\_\_final.pdf. Accessed August 2018.
- National Oceanic and Atmospheric Administration, National Marine Fisheries Service. 2016. Greater Atlantic Region Fisheries Office Acoustics Tool: Analyzing the effects of pile-driving on ESA-listed species in the Greater Atlantic Region (version November 7, 2016). Available online at: https://www.greateratlantic.fisheries.noaa.gov/protected/section7/guidance/consultation/index.ht ml. Accessed June 2018.
- National Oceanic and Atmospheric Administration, National Marine Fisheries Service. 2015a. Marine Mammal Stock Assessment Reports by Species/Stock – Sperm Whale, Northern Gulf of Mexico. https://www.fisheries.noaa.gov/national/marine-mammal-protection/marine-mammal-stockassessment-reports-species-stock. Accessed June 2018.
- National Oceanic and Atmospheric Administration, National Marine Fisheries Service. 2014. Hawksbill Turtle (Eretmochelys imbricata). Available online at http://www.nmfs.noaa.gov/pr/species/turtles/hawksbill.html. Accessed April 2016.
- National Oceanic and Atmospheric Administration, National Marine Fisheries Service. 2011. Final Recovery Plan for the Sei Whale. Available online at: https://www.fisheries.noaa.gov/resource/document/final-recovery-plan-sei-whale-balaenopteraborealis. Accessed June 2018.
- National Oceanic and Atmospheric Administration, National Marine Fisheries Service. 2010a. Recovery Plan for the Sperm Whale (*Physeter microcephalus*). National Marine Fisheries Service, Silver Spring, Maryland. Available online at https://www.fisheries.noaa.gov/resource/document/recovery-plan-sperm-whale-physetermacrocephalus. Accessed June 2018.

- National Oceanic and Atmospheric Administration, National Marine Fisheries Service. 2010b. Final Recovery Plan for the Fin Whale (*Balaenoptera physalus*) Office of Protected Resources – NMFS, NOAA. https://www.fisheries.noaa.gov/resource/document/final-recovery-plan-finwhale-balaenoptera-physalus. Accessed June 2018.
- National Oceanic and Atmospheric Administration, National Marine Fisheries Service. 2008. Vessel Strike Avoidance Measures and Reporting for Mariners. National Marine Fisheries Service, Southeast Regional Office, St. Petersburg Florida. Revised February 2008. Available online at http://sero.nmfs.noaa.gov/protected\_resources/section\_7/guidance\_docs/documents/copy\_of\_vess el\_strike\_avoidance\_february\_2008.pdf. Accessed January 2016.
- National Oceanic and Atmospheric Administration, National Marine Fisheries Service. 1998. Recovery Plan for the Blue Whale (*Balaenoptera musculus*). Prepared by Reeves R.R., P.J. Clapham, R.L. Brownell, Jr., and G.K. Silber for the National Marine Fisheries Service, Silver Spring, MD. 42 pp.
- National Oceanic and Atmospheric Administration, National Marine Fisheries Service and U.S. Fish and Wildlife Service. 2015. Kemp's Ridley 5-Year Review. Available online at http://www.nmfs.noaa.gov/pr/listing/final\_july\_2015\_kemp\_s\_5\_year\_review.pdf. Accessed October 2015.
- National Oceanic and Atmospheric Administration, National Marine Fisheries Service and U.S. Fish and Wildlife Service. 2013a. Hawksbill Sea Turtle (*Eretmochelys imbricate*) 5-year Review: Summary and Evaluation. National Marine Fisheries Service Office of Protected Resources, Silver Spring, Maryland and U.S. Fish and Wildlife Service, Southeast Region, Jacksonville Ecological Services Office, Jacksonville, Florida. http://www.nmfs.noaa.gov/pr/pdfs/species/hawksbillseaturtle2013\_5yearreview.pdf. Accessed December 2015.
- National Oceanic and Atmospheric Administration, National Marine Fisheries Service and U.S. Fish and Wildlife Service. 2013b. Leatherback Sea Turtle (Dermochelys coriacea), 5-year Review: Summary and Evaluation. National Marine Fisheries Service, Office of Protected Resources, Silver Spring, Maryland and U.S. Fish and Wildlife Service, Southeast Region, Jacksonville Ecological Services Office, Jacksonville, Florida. Available online at http://www.nmfs.noaa.gov/pr/listing/5yearreview\_leatherbackturtle.pdf. Accessed December 2015.
- National Oceanic and Atmospheric Administration, National Marine Fisheries Service and U.S. Fish and Wildlife Service. 2008. Recovery Plan for the Northwest Atlantic Population of the Loggerhead Sea Turtle (Caretta caretta), Second Revision. Available online at http://www.nmfs.noaa.gov/pr/pdfs/recovery/turtle\_loggerhead\_atlantic.pdf. Accessed December 2015.
- National Oceanic and Atmospheric Administration, National Marine Fisheries Service and U.S. Fish and Wildlife Service. 1993. Recovery Plan for Hawksbill Turtles in the U.S. Caribbean Sea, Atlantic Ocean, and Gulf of Mexico. National Marine Fisheries Service, St. Petersburg, Florida. Available online at: http://www.nmfs.noaa.gov/pr/pdfs/recovery/turtle\_hawksbill\_atlantic.pdf. Accessed July 2017.
- National Oceanic and Atmospheric Administration, National Marine Fisheries Service and U.S. Fish and Wildlife Service. 1992. Recovery Plan for Leatherback Turtles in the U.S. Caribbean, Atlantic,

and Gulf of Mexico. National Marine Fisheries Service, Washington, DC. Available online at http://www.nmfs.noaa.gov/pr/pdfs/recovery/turtle\_leatherback\_atlantic.pdf. Accessed December 2015.

- National Park Service. 2015. Sea Turtle Nesting Season 2014. http://www.nps.gov/pais/learn/nature/nesting2014.htm. Accessed April 2015.
- National Park Service. 2013. Sea Turtle Nesting Season. South Padre Island National Seashore. Available online at http://www.nps.gov/pais/learn/nature/2015-nestingseason.htm. Accessed November 2015
- Natural Resources Conservation Service. 2017. Web Soil Survey. http://websoilsurvey.sc.egov.usda.gov/App/HomePage.htm. Accessed May 2018
- Navarro-Lopez, D. 1985. Status and Distribution of the Ocelot (Felis pardalis) in South Texas. M.S. Thesis, Texas A&M University, Kingsville, Texas.
- Nowak, R. 1999. Felis yagouaroundi. In: Walker's Mammals of the World, Vol. 1, 6th Edition. Baltimore and London: The John Hopkins University Press.
- Orr, T., S. Herz, and D. Oakley. 2013. Evaluation of Lighting Schemes for Offshore Wind Facilities and Impacts to Local Environments. U.S. Department of the Interior, Bureau of Ocean Energy Management, Office of Renewable Energy Programs, Herndon, Virginia. Available online at http://www.data.boem.gov/PI/PDFImages/ESPIS/5/5298.pdf. Accessed April 2014.
- Renaud, M.L., J.A. Carpenter, S.A. Manzella, and J.A. Williams. 1992. Telemetric Tracking of Green Sea Turtles (Chelonia mydas) in Relation to Dredged Channels at South Padre Island, Texas July through September 1992. Available online at http://www.seaturtle.org/PDF/RenaudML\_1992\_NMFSSEFSCTechReport.pdf. Accessed January 2016.
- Ronconi, R.A., K.A. Allard, and P.D. Taylor. 2015. Bird Interactions with Offshore Oil and Gas Platforms: Review of impacts and monitoring techniques. Journal of Environmental Management, 147, 34-45.
- Russell, R.W. 2005. Interactions Between Migrating Birds and offshore oil and gas platforms in the northern Gulf of Mexico: Final Report. U.S. Dept. of the Interior, Minerals Management Service, Gulf of Mexico OCS Region, New Orleans, LA. OCS Study MMS 2005-009.
- Schmidly, D. J., Bradley, R. D. 2016. The Mammals of Texas, Seventh Edition, p. 387. Accessed online: https://books.google.com/books?id=OdsDDQAAQBAJ&pg=PA387&lpg=PA387&dq=sei+whale

+the+mammals+of+texas&source=bl&ots=G9UAErvn0O&sig=CtsVPgu4Fk7a2nIYOd09X63Q LNg&hl=en&sa=X&ved=2ahUKEwiwgZnGy-

rcAhXp7YMKHSITCjIQ6AEwDHoECAQQAQ#v=onepage&q=sei%20whale%20the%20mam mals%20of%20texas&f=false. Accessed June 2018.

Smit,C.J. and G.J.M. Visser. 1993. Effects of Disturbance on Shorebirds: a summary of existing knowledge from the Dutch Wadden Sea and Delta area. Wader Study Group Bulletin 68: 6-19 Tewes, M.E. 1986. Ecological and Behavioral Correlations of Ocelot Spatial Patterns. Ph.D. Dissertation, University of Idaho, Moscow, Idaho.

- Texas Parks and Wildlife Department. 2018. Texas Ecoregions. https://tpwd.texas.gov/education/hunter-education/online-course/wildlife-conservation/texasecoregions. Accessed May 2018.
- Texas Parks and Wildlife Department. 2017a. Ocelot. https://tpwd.texas.gov/publications/pwdpubs/media/pwd\_bk\_w7000\_0013\_ocelot.pdf. Accessed July 2017.
- Texas Parks and Wildlife Department. 2017b. Jaguarundi. https://tpwd.texas.gov/publications/pwdpubs/media/pwd\_bk\_w7000\_0013\_jaguarundi.pdf. Accessed July 2017.
- Texas Parks and Wildlife Department. 2017c. TPWD Seagrass Viewer. http://tpwd.maps.arcgis.com/apps/webappviewer/index.html?id=af7ff35381144b97b38fe553f2e7 b562. Accessed July 2017.
- Texas Parks and Wildlife Department. 2016. Species Fact Sheet: Northern Aplomado Falcon. http://tpwd.texas.gov/huntwild/wild/species/aplomfal/. Accessed November 2016.
- Texas Parks and Wildlife Department. 2015a. Species Fact Sheet: Kemp's Ridley Sea Turtle. Available online at http://tpwd.texas.gov/huntwild/wild/species/ridley. Accessed November 2015.
- Texas Parks and Wildlife Department. 2015b. Species Fact Sheet: Leatherback Sea Turtle. https://tpwd.texas.gov/huntwild/wild/species/lethback/. Accessed November 2015.
- Texas Parks and Wildlife Department. 2015c. Species Fact Sheet: Loggerhead Sea Turtle. https://tpwd.texas.gov/huntwild/wild/species/logghead/. Accessed November 2015.
- Texas Parks and Wildlife Department. 2015d. Species Fact Sheet: Loggerhead Sea Turtle. https://tpwd.texas.gov/huntwild/wild/species/logghead/. Accessed November 2015.
- Texas Parks and Wildlife Department. 2013. Ecological Mapping Systems of Texas: GIS data by Ecoregion: West Gulf Coastal Plain. Updated February 2013. Available online at https://tpwd.texas.gov/education/hunter-education/online-course/wildlifeconservation/texasecoregions. Accessed December 2015.
- Texas Parks and Wildlife Department. 2010. https://www.cerc.usgs.gov/morap/Assets/UploadedFiles/Projects/Texas\_Ecological\_Systems\_Cla ssification/Phase\_3\_Interpretive\_Booklet.pdf. Accessed May 2018.
- Texas State Historical Association. 2018. Online history of Brownsville. https://tshaonline.org/handbook/online/articles/hdb04. Accessed June 2018.
- The Mammals of Texas Online Edition. 2018. Fin Whale. http://www.nsrl.ttu.edu/tmot1/balaphys.htm. Accessed June 2018.
- U.S. Army Corps of Engineers. 2014. Brazos Island Harbor, Texas Channel Improvement Project. Final Integrated Feasibility Report-Environmental Assessment. http://www.swg.usace.army.mil/Portals/26/docs/BIH/Feasibility.pdf. Accessed June 2018.

- U.S. Army Corps of Engineers. 2013. Brazos Island Harbor, Texas channel Improvement Project. Draft Integrated Feasibility Report-Environmental Assessment. http://www.swg.usace.army.mil/Portals/26/docs/Chery1%20Jaynes/2-BIH%20DIFR-EA%202013.pdf. Accessed February 2017.
- U.S. Energy Information Administration. 2014. Annual Energy Outlook 2014. Report No. DOE/EIA-0383ER(2014). https://www.eia.gov/outlooks/aeo/pdf/0383(2014).pdf. Accessed May 2018.
- U.S. Environmental Protection Agency. 2013. Natural Gas, Clean Energy. Issued September 25, 2013.
- U.S. Fish and Wildlife Service. 2018a. Species Profile for the Northern Aplomado Falcon (Falco femoralis septentionalis). https://ecos.fws.gov/ecp0/profile/speciesProfile.action?spcode=B06V#rangeInfo. Accessed May 2018.
- U. S. Fish and Wildlife Service. 2018b. Service Proposes to List the Eastern Black Rail as Threatened Under the Endangered Species Act. https://www.fws.gov/southeast/news/2018/10/serviceproposes-to-list-the-eastern-black-rail-as-threatened-under-the-endangered-species-act/. Accessed February 2019.
- U.S. Fish and Wildlife Service. 2018c. Eastern Black Rail. https://www.fws.gov/southeast/wildlife/birds/eastern-black-rail/. Accessed February 2019.
- U.S. Fish and Wildlife Service. 2018d. Species Profile for the Hawksbill sea turtle (Eretmochelys imbricata). https://ecos.fws.gov/ecp0/profile/speciesProfile?spcode=C00E. Accessed May 2018.
- U.S. Fish and Wildlife Service. 2016a. Information, Planning and Conservation System. http://ecos.fws.gov/ipac/. Accessed January 2016.
- U.S. Fish and Wildlife Service. 2015a. Creating a Wildlife Corridor. https://www.fws.gov/refuge/Lower\_Rio\_Grande\_Valley/resource\_management/wildlife\_corridor .html. Accessed May 2018.
- U.S. Fish and Wildlife Service. 2015b. Personal communication, Texas LNG Site Visit with FWS, NPS, TPWD, FERC, and Natural Resources Group, LLC. Brownsville, Texas. September 16, 2015.
- U.S. Fish and Wildlife Service. 2015c. Biological Opinion, Consultation No. 02ETCC00-2015-F-0022. Available online at: https://www.fws.gov/southwest/es/Documents/R2ES/BO\_TxDOT\_SH100\_CameronCnty\_2015.p df. Accessed July 2017.
- U.S. Fish and Wildlife Service. 2015d. Green Turtle Factsheet. Available online at http://www.fws.gov/northflorida/seaturtles/turtle%20factsheets/PDF/Green-Sea-Turtle.pdf. Accessed October 2015.
- U.S. Fish and Wildlife Service. 2015e. Kemp's Ridley Sea Turtle Factsheet. Available online athttp://www.fws.gov/northflorida/seaturtles/turtle%20factsheets/kemps-ridley-seaturlte.htm. Accessed October 2015.
- U.S. Fish and Wildlife Service. 2015f. Lower Rio Grande Valley National Wildlife Refuge. Available online at: https://www.fws.gov/refuge/Lower\_Rio\_Grande\_Valley/. Accessed July 2017.

- U.S. Fish and Wildlife Service. 2014a. Northern Aplomado Falcon (Falco femoralis septentionalis) 5-year Review: Summary and Evaluation. U.S. Fish and Wildlife Service, New Mexico Ecological Services Field Office, Albuquerque, New Mexico. https://ecos.fws.gov/docs/five\_year\_review/doc4436.pdf. Accessed May 2018.
- U.S. Fish and Wildlife Service. 2014b. Draft Recovery Plan for the Tamaulipan Kidneypetal (*Texas Ayenia*).
   http://www.fws.gov/southwest/es/Documents/R2ES/TexasAyenia\_DraftRecoveryPlan\_Final\_Jun e2014.pdf. Accessed December 2015.
- U.S. Fish and Wildlife Service. 2013a. Gulf Coast Jaguarundi Recover Plan. First Revision. U.S. Fish and Wildlife Service, Southwest Region, Albuquerque, New Mexico. December 2013. http://www.fws.gov/southwest/es/Documents/R2ES/GulfCoastJaguarundi\_FinalRecoveryPlan\_D ec2013.pdf. Accessed January 2015.
- U.S. Fish and Wildlife Service. 2013b. The South Texas Refuge Complex. U.S. Fish and Wildlife Service Wildlife Refuges, Southwest Region. Available online at: http://www.fws.gov/southwest/refuges/texas/strc/. Accessed April 2015.

U.S. Fish and Wildlife Service. 2012a. Comprehensive Conservation Strategy for the Piping Plover (Charadrius melodus) in its Coastal Migration and Wintering Range in the Continental United States. Available online at http://www.google.com/url?sa=t&rct=j&q=&esrc=s&source=web&cd=1&ved=0ahUKEwjljumN msjJAhVSq4MKHb1WAUAQFggcMAA&url=http%3A%2F%2Fwww.fws.gov%2Fmidwest%2 Fendangered%2Fpipingplover%2Fpdf%2FCCSpiplNoApp2012.pdf&usg=AFQjCNHqGup62hkr QYsipBd4afwyvkj4Mw&sig2=Qqvh72oId-UVmVGvcSb9Tg&bvm=bv.108538919,d.amc.Accessed December 2015.

- U.S. Fish and Wildlife Service. 2012b. Whooping Crane (*Grus americana*), 5-Year Review: Summary and Evaluation. U.S. Fish and Wildlife Service, Aransas National Wildlife Refuge, Austwell, Texas and Corpus Christi Ecological Service Field Office, Texas. Available online at: https://ecos.fws.gov/docs/five\_year\_review/doc3977.pdf. Accessed July 2018.
- U.S. Fish and Wildlife Service. 2011a. Endangered and Threatened Wildlife and Plants; 90-Day Finding on a Petition to List the Red Knot Subspecies Calidris canutus roselaari as Endangered. Available online at http://www.fws.gov/alaska/fisheries/fieldoffice/fairbanks/pdf/red\_knot\_90%20Day.pdf. Accessed December 2015.
- U.S. Fish and Wildlife Service. 2010a. Draft Ocelot (*Leopardus pardalis*) Recovery Plan, First Revision. U.S. Fish and Wildlife Service, Southwest Region, Albuquerque, New Mexico. https://www.fws.gov/southwest/es/Documents/R2ES/Draft\_Ocelot\_Recovery\_Plan-First\_Revision.pdf. Accessed December 2015.
- U.S. Fish and Wildlife Service. 2010b. South Texas Ambrosia 5-year Review: Summary and Evaluation. FWS, Corpus Christi Ecological Services Field Office, Corpus Christi, Texas. https://ecos.fws.gov/docs/five\_year\_review/doc3601.pdf. Accessed February 2017.
- U.S. Fish and Wildlife Service. 2009. Piping Plover (*Charadrius melodus*), 5-Year Review: Summary and Evaluation. U.S. Fish and Wildlife Service, Northeast Region, Hadley, Massachusetts and Midwest Region's East Lansing Field Office, Michigan.

http://www.fws.gov/northeast/endangered/PDF/Piping\_Plover\_five\_year\_review\_and\_summary. pdf. Accessed December 2015.

- U.S. Fish and Wildlife Service. 2007. Northern Aplomado Falcon (Falco femoralis septentrionalis). https://www.fws.gov/endangered/esa-library/pdf/aplomado\_falcon\_fact\_sheet.pdf. Accessed May 2018.
- U.S. Fish and Wildlife Service. 2006. International Recovery Plan, Whooping Crane (*Grus americana*), Third Revision. Available online at: https://ecos.fws.gov/docs/recovery\_plan/070604\_v4.pdf. Accessed July 2018.
- U.S. Fish and Wildlife Service. 2001a. Endangered and Threatened Wildlife and Plants; Final Determinations of Critical Habitat for Wintering Piping Plovers; Final Rule. Available online at https://www.federalregister.gov/articles/2001/07/10/01-16905/endangered-and-threatened-wildlife-and-plants-final-determination-of-critical-habitat-for-wintering. Accessed December 2015.
- U.S. Fish and Wildlife Service. 2001b. Florida Manatee Recovery Plan. Third Revision. U.S. Fish and Wildlife Service, Southeast Region, Atlanta, Georgia. Available online at http://www.fws.gov/northflorida/Manatee/Recovery%20Plan/2001\_FWS\_Florida\_Manate e\_Recovery\_Plan.pdf. Accessed December 2015.
- U.S. Fish and Wildlife Service. 1990. Aplomado Falcon Recovery Plan. U.S. Fish and Wildlife Service. Albuquerque, New Mexico. 56pp.
- U.S. Fish and Wildlife Service and National Marine Fisheries Service. 1998. Endangered Species Consultation Handbook, Procedures for Conducting Consultation and Conference Activities Under Section 7 of the Endangered Species Act. March 1998, Final. https://www.fws.gov/endangered/esa-library/pdf/esa\_section7\_handbook.pdf. Accessed May 2018.
- U.S. Fish and Wildlife Service and National Marine Fisheries Service. 1991. Recovery Plan for U.S. Population of Atlantic Green Turtles (Chelonia mydas). U.S. Fish and Wildlife Service, Southeast Region, Atlanta, Georgia and National Marine Fisheries Service, Washington, DC. Available online at http://www.nmfs.noaa.gov/pr/pdfs/recovery/turtle\_green\_atlantic.pdf. Accessed December 2015.
- U.S. Geological Survey. 2013. USGS Targets Tiny Stowaways in Ships' Ballast Water. Available online at http://www2.usgs.gov/blogs/features/usgs\_top\_story/usgs-targetstiny-stowaways-in-ships-ballast-water/. Accessed March 2016.
- Zonick, C. and M. Ryan. 1995. Ecology and Conservation of Piping Plovers Wintering along the Texas Gulf Coast. A final report to the Texas Parks and Wildlife Department and the U.S. Fish and Wildlife Service. Located at: Texas Parks and Wildlife Department, Galveston, Texas.

**APPENDIX D** 

STATE-LISTED SPECIES

APPENDIX D State-listed Species Potentially Present within the Project Area <sup>a</sup>						
Common Name Scientific Name	Potentially Occurring Within Project Site					
Birds	·					
American peregrine falcon Falco peregrinus anatum	Endangered	Migrants can be throughout the state occupying a variety of habitat including coastal habitats. Resident species of the Trans-Pecos region within open habitats, near water.	Suitable habitat present <sup>b</sup>			
Peregrine falcon Falco peregrinus	Endangered	Two subspecies of peregrine falcon migrate within Texas (the artic peregrine falcon, found in the western part of the state and the American peregrine falcon, found along the Texas coast). Due to the similarity in appearance, they are generally referenced on the species level. Habitat requirements are the same as that discussed for the American peregrine falcon.	Suitable habitat present <sup>b</sup>			
Cactus ferruginous pygmy-owl Glaucidium brasilianum cactorum	Threatened	Nests in cavities, primarily in saguaro cacti, but they will also utilize tree cavities. Historically occurred in southern Texas, but U.S. distribution is now limited to two counties within Arizona.	No suitable habitat present			
Common black hawk Buteogallus anthracinus	Threatened	Habitat includes cottonwood-lined rivers and streams, and willow tree groves on the floodplain of the lower Rio Grande River.	No suitable habitat present			
Eskimo curlew Numenius borealis	Endangered	Historically occurred in South Texas during migration utilizing interior and coastal prairies.	Suitable habitat present <sup>c</sup>			
Gray hawk Asturina nitida	Threatened	Wooded stream areas are preferred habitat, but can inhabit scrub areas, forest edges, and open clearings. Breeding habitat includes tall trees near streams, prefers cottonwoods with adjacent areas of mesquite.	No suitable habitat present			
Interior least tern Sterna antillarum athalassos	Endangered	Breeds along inland river systems in Texas. Nesting habitat consists of bare or sparsely vegetated sand, shell, and gravel beaches, sandbars, islands, and salt flats along rivers and reservoirs.	No suitable habitat present			
Northern beardless-tryannulet Camptostoma imberbe	Threatened	Habitat within southern Texas includes woodlands adjacent to streams. Prefers mesquite, hackberry, ebony, and huisache woodlands.	No suitable habitat present			
Reddish egret Egretta rufescens	Threatened	Occurs in protected coastal habitats such as tidal flats and salt marshes associated with bay and estuary systems.	Suitable habitat present <sup>b</sup>			

APPENDIX D State-listed Species Potentially Present within the Project Area <sup>a</sup>					
Rose-throated becard Pachyramphus aglaiae	Threatened	Occurs throughout the year in native woodlands near the Rio Grande River. Prefers wooded canyons, river groves, and sycamores.	No suitable habitat present		
Sooty tern Sterna fuscata	Threatened	Generally stays out at sea and avoids areas near mainland coasts and shallow waters. Nests on open, sparsely vegetated beaches of small islands.	No suitable habitat present		
Texas botteri's sparrow Aimophila botterii texana	Threatened	Occurs in grasslands and short-grass prairies with scattered shrubs.	No suitable habitat present		
Tropical parula Parula pitiayumi	Threatened	Breeds in southern Texas, where suitable nesting habitat consists of groves of live oaks and mesquites with Spanish moss.	No suitable habitat present		
White-faced ibis Plegadis chihi	Threatened	Habitat includes freshwater wetlands, irrigated fields, flooded pastures, and agricultural fields. Occasionally forages in salt water marsh. Breeds in colonies within dense marsh or low trees above water.	Suitable habitat present		
White-tailed hawk Buteo albicaudatus	Threatened	Habitats include coastal prairie and dry grasslands with scattered shrubs or low trees of hackberry, mesquite, and oak.	Suitable habitat present <sup>b</sup>		
Wood stork Mycteria Americana	Threatened	Forages mostly in freshwater, including flooded agricultural fields, shallow marshes, and ponds. Nesting habitat mainly includes cypress swamps.	No suitable habitat present		
Zone-tailed hawk Buteo albonotatus	Threatened	Inhabits deciduous or pine-oak woodlands near rivers or streams, wooded canyons.	No suitable habitat present		
Mammals					
Coues' rice rat Oryzomys couesi	Threatened	Occurs within the lower Rio Grande Valley mostly in cattail- bulrush marshes and aquatic grassy areas near oxbow lakes. Builds nests in small trees and cattails near or above water.	No suitable habitat present		
Jaguar Panthera onca	Endangered	Habitat includes dense chaparral. Believed to be extirpated within Texas.	No suitable habitat present		
Southern yellow bat <i>Lasiurus ega</i>	Threatened	Occurs within natural groves of palm trees along the Rio Grande River, but will also utilize ornamental palms. Roosts primarily beneath hanging fronds of palm trees.	No suitable habitat present		
White-nosed coati Nasua narica	Threatened	Inhabits woodlands and canyons in southern Texas. Forages on the ground and in trees.	No suitable habitat present		

APPENDIX D State-listed Species Potentially Present within the Project Area <sup>a</sup>						
Reptiles						
Black-striped snake Coniophanes imperialis	Threatened	Occurs in southern Texas and prefers sandy soil areas with piles of rotting cacti.	Suitable habitat present			
Northern cat-eyed snake Leptodeira septentrionalis	Threatened	Occurs within thornscrub and subtropical habitat.	Suitable habitat present			
Speckled racer Drymobius margaritiferusi	Threatened	Occurs within dense thickets or palm groves with vegetative litter, generally found near water.	No suitable habitat present			
Texas horned lizard Phrynosoma cornutum	Threatened	Found in arid and semiarid open habitats with sparse vegetative cover, generally found within areas with loose sand or loamy soils.	Suitable habitat present <sup>b</sup>			
Texas indigo snake Drymarchon melanurus erebennus	Threatened	Inhabits dense riparian corridors within thornbush- chaparral woodlands of south Texas.	Suitable habitat present <sup>b</sup>			
Texas scarlet snake Cemophora coccinea lineri	Threatened	Habitat includes mixed hardwood scrub within sandy soils.	No suitable habitat present			
Texas tortoise Gopherus berlandieri	Threatened	Inhabits scrub and brush areas with sandy well-draining soils.	Suitable habitat present <sup>b</sup>			
Amphibians						
Black-spotted newt Notophthalmus meridionalis	Threatened	Prefers shallow, warm water with vegetative cover, such as roadside ditches and ponds.	Suitable habitat present			
Mexican treefrog Smilisca baundinii	Threatened	Occurs in sub-humid regions near streams and resacas.	No suitable habitat present			
Sheep frog Hypopachus variolosus	Threatened	Occurs within moist sites in arid areas, such as grassland and savanna, including animal burrows and under vegetative litter.	Suitable habitat present			
South Texas siren (large form) Siren sp. 1	Threatened	Inhabits wet or occasionally wet areas, such as ditches, canals, arroyos, canals, ditches, and shallow depressions.	Suitable habitat present			
White-lipped frog Leptodactylus fragilis	Threatened	Occurs within a wide variety of moist habitats habitat such as cultivated fields, roadside ditches and low grasslands.	Suitable habitat present			
Mollusks						
False spike mussel Quadrula mitchelli	Threatened	Found in medium to large rivers with substrates varying from mud to mixtures of sand, gravel and cobble. May have once occurred in the Rio Grande basin, but may be extirpated from Texas.	No suitable habitat present			

APPENDIX D State-listed Species Potentially Present within the Project Area <sup>a</sup>						
Mexican fawnsfoot mussel Truncilla cognata	Found in the Rio Grande basin, habitat is likely sand or gravel bottom within flowing rivers and streams.	No suitable habitat present				
Salina mucket Potamilus metnecktayi	Threatened	Inhabits fast moving streams within the Rio Grande basin, found submerged along the river bank in soft sediments, such as clay and silt.	No suitable habitat present			
Texas hornshell Popenaias popeii	Threatened	Found within the Rio Grande basin in areas where sediment collects in crevices, along river banks, and at the base of boulders.	No suitable habitat present			
Fish						
Mexican goby Ctenogobius claytonii	Threatened	Habitat includes fresh and brackish coastal streams, and rivers.	No suitable habitat present			
Opossum pipefish Microphis brachyurus	Threatened	Spawns in freshwater or low salinity estuaries. Although they may occur within Rio Grande estuary, permanent populations are limited to tropical and subtropical areas.	No suitable habitat present			
Rio Grande silvery minnow Hybognathus amarus	Endangered	Believed to be extirpated. Historically within the Rio Grande River system within backwater areas of medium to large streams.	No suitable habitat present			
River goby Awaous banana	Threatened	Found within brackish coastal, clear waters with slow current, sandy bottoms and no vegetation.	No suitable habitat present			
Smalltooth sawfish Pristis pectinata	Endangered	Habitat includes estuaries with muddy or sand bottoms.	No suitable habitat present			
Plants						
Star cactus Astropphytum asterias	Endangered	Found in sparsely vegetated openings between thickets within mesquite grasslands or shrublands. Habitat includes gravelly clays or loams over the Catahoula and Frio formations.	Project is located outside this species' current range.			
a         State listed species that are also federally           b         Species observed within the Project site d           c         Species is thought to be extirpated from the	uring biological field surve	liscussed in section 4.7 and are not included herein. eys.				

#### **References:**

- Audubon Society. 2016. Guide to North American Birds. Available online at http://www.audubon.org/bird-guide. Accessed May 2017.
- Cornell Lab of Ornithology. 2017. All About Birds. Available online at https://www.allaboutbirds.org/. Accessed May 2017.
- Froese, R. and D. Pauly. Editors. 2017. FishBase. Available online at <u>www.fishbase.org</u>. Accessed May 2017.
- Texas A&M Agrilife Extension. 2017. The Texas Breeding Bird Atlas. Peregrine Falcon (*Falco Peregrinus*). Available online at http://txtbba.tamu.edu/species-accounts/peregrine-falcon/. Accessed May 2017.
- Texas Parks and Wildlife Department. 1994. The Mammals of Texas. Available online at <u>http://www.nsrl.ttu.edu/tmot1/Default.htm</u>. Accessed May 2017.
- Texas Parks and Wildlife. 2003. Endangered and Threatened Animals of Texas- Their Life History and Management. Available online at https://tpwd.texas.gov/publications/pwdpubs/media/pwd\_bk\_w7000\_0013.pdf. Accessed May 2017.
- Texas Parks and Wildlife Department. 2017a. Rare, Threatened, and Endangered Species of Texas by County. Annotated County Lists of Rare Species. Cameron County. Available online at http://tpwd.texas.gov/gis/rtest/. Accessed May 2016.
- Texas Parks and Wildlife Department. 2017b. American Peregrine Falcon (*Falco peregrinus anatum*). Available online at http://tpwd.texas.gov/huntwild/wild/species/amperegrine/. Accessed May 2017.
- Texas Parks and Wildlife Department. 2017c. Eskimo Curlew (*Numenius borealis*). Available online at http://tpwd.texas.gov/huntwild/species/eskcurl/. Accessed May 2017.
- Texas Parks and Wildlife Department. 2018. Interior Least Tern (*Sterna antillarum athalassos*). Available online at: <u>https://tpwd.texas.gov/huntwild/wild/species/leasttern/</u>. Accessed July 2018.
- U.S. Fish and Wildlife Service. 2006. Threatened and Endangered Species. Eskimo Curlew (*Numenius borealis*). Available online at https://www.fws.gov/alaska/fisheries/endangered/pdf/consultation\_guide/62\_ESCU\_Factsheet.pd f. Accessed July 2017.
- U.S. Fish and Wildlife Service. 2008. Arizona Ecological Services- Documents by Species. Cactus Ferruginous Pygmy Owl. Availble online at https://www.fws.gov/southwest/es/arizona/Documents/Redbook/Cactus%20Ferruginous%20Pyg my%20owl.pdf. Accessed May 2017.

**APPENDIX E** 

CUMULATIVE AIR CALCULATIONS

#### CUMULATIVE AIR QUALITY IMPACTS DURING LNG TERMINAL OPERATIONS

#### Introduction

Many of the public scoping comments issued for the Texas LNG Project express concern over cumulative air quality impacts from emissions of the three LNG terminals – Texas LNG, Rio Grande LNG, and Annova LNG – proposed to be located on the Brownsville Ship Channel. Therefore, we conducted a cumulative impact analysis to quantify the impacts of simultaneous operation of all three planned terminals. As discussed in section 4.11.1 of the EIS, a full NAAQS analysis (including existing and permitted emissions sources) is required in the TCEQ air permitting process for Texas LNG's air quality permit for 1-hour and annual NO<sub>2</sub> for the LNG Terminal. However, the full NAAQS Analysis prepared for the TCEQ is not required to include the mobile sources (e.g., LNG tankers and support vessels), or stationary sources from other projects that are planned, but have not yet been permitted. Therefore, we conducted a cumulative impact assessment to estimate the criteria pollutant concentrations during concurrent operation of the three proposed Brownsville area LNG terminals, including marine vessel emissions. Our assessment includes all criteria pollutants and averaging periods for which dispersion modeling was conducted. The methods, results, and conclusions are summarized below.

#### Methodology

The predicted ambient air quality impacts from the operation of the Texas LNG, Rio Grande LNG, and Annova LNG terminals were used assess the potential cumulative impacts during concurrent operation of all three facilities. The cumulative impacts were compiled for five criteria pollutants (NO<sub>2</sub>, CO, PM<sub>2.5</sub>, PM<sub>10</sub>, and SO<sub>2</sub>) and their associated averaging periods (e.g., 1-hour, 8-hour, 24-hour, and annual) for comparison to the primary NAAQS.

Each applicant provided air dispersion modeling results for operation of their project at full buildout. The emissions from operation of the projects included both the stationary emission sources at the LNG terminal and the mobile marine sources (e.g., LNG tankers and support vessels) within the moored safety zone. The modeling results for the Rio Grande LNG Terminal also include Rio Bravo Pipeline's proposed Compressor Station 3, located within the Rio Grande LNG Terminal site.

Impacts from each of the three projects were predicted using the same standardized receptor grid, so that the predicted impacts could be compiled at the same spatial locations. The standardized receptor grid included 30,000 receptors laid out in three nested receptor grids: 10,000 fine receptors with 150-meter spacing; 10,000 medium receptors with 450-meter spacing; and 10,000 coarse receptors with 1,000-meter spacing. This nested grid provided increased receptor density or coverage in the vicinity of the three projects, where higher impacts are predicted. Table E.1-1 includes the detailed parameters used to develop the nested receptor grid for this cumulative impact analysis.

TABLE E.1-1 Receptor Grid Coordinates						
Southwest Corner						
Description UTM Easting UTM Northing (m) (m)				Grid Extent (km)	Grid Matrix Configuration	
Grid Centerpoint	677718.13	2879943.75	N/A	N/A	100 x 100 (10,000)	
Fine Receptors	670218.13	2872443.75	150	15 x 15	100 x 100 (10,000)	
Medium Receptors	655218.13	2857443.75	450	45 x 45	100 x 100 (10,000)	
Coarse Receptors	627718.13	2829943.75	1,000	100 x 100	100 x 100 (10,000)	

The modeling was conducted using the parameters established for each applicant's air quality impacts analysis; therefore, some of the model assumptions differ between the analyses. Specific examples of variation described below include the meteorological data inputs and concentration ranks used to quantify model outputs. The detailed modeling methodologies for each project are available on the FERC docket for each project.<sup>1</sup>

Representative hourly meteorological data are used in dispersion modeling to establish the atmospheric conditions near a pollutant source, and allow the model to predict the dispersion of pollutants based on site-specific conditions. The Annova and Texas LNG assessments are based on a 1-year meteorological dataset, while the Rio Grande LNG used a 5-year meteorological dataset.

In addition, as depicted in table E.1-2, in some cases, the applicants used concentration ranks that differ from TCEQ modeling guidance.<sup>2</sup> Concentration ranks are statistically-determined, and higher concentration ranks are more conservative. For example, TCEQ recommends that, when using a 1-year meteorological dataset, the maximum high, first high (H1H) value should be reported for 1-hour NO<sub>2</sub>; however, Texas LNG provided the maximum high, eighth high (H8H) value, which is lower and therefore less conservative than TCEQ's recommendation.

Pollutant concentrations for given averaging periods for each of the three projects were combined with a background concentration to develop the cumulative impacts for each pollutant. The results of the cumulative assessment are provided in the following section.

<sup>&</sup>lt;sup>1</sup> The air dispersion model protocols are available on FERC's eLibrary website, located at <u>http://www.ferc.gov/docs-filing/elibrary.asp</u>, by searching Docket Number CP16-454 or CP16-455 and accession number 20170224-5143 for the Rio Grande LNG Project; Docket Number CP16-116 and accession numbers 20170928-5165 and 20171212-5161 for the Texas LNG Project, and Docket Number CP16-480 and accession number 20160713-4004 for the Annova LNG Project.

<sup>&</sup>lt;sup>2</sup> Texas Commission on Environmental Quality. 2015. Air Quality Modeling Guidelines, APDG 6232. Online at: https://www.tceq.texas.gov/assets/public/permitting/air/Modeling/guidance/airquality-mod-guidelines6232.pdf.

Table E.1-2 Concentration Ranks for Each Criteria Pollutant at Each Averaging Period in Air Dispersion Modeling								
Pollutant	Averaging		Concentration Ra	TOEO Cuidanaa				
Pollutant	Politiant Period	Annova LNG	Rio Grande LNG	Texas LNG	- TCEQ Guidance			
СО	1-hour	H2H	H2H	H2H	For full NAAQS Analysis, when using one year of meteorological data, report the maximum H1H. When			
	8-hour	H2H	H2H	H2H	using five years of meteorological data, report the maximum H2H.			
NO <sub>2</sub>	1-hour	H1H	8 <sup>th</sup> Highest Max Daily 1-hour values averaged over 5 years	8 <sup>th</sup> Highest Maximum Daily 1-hour values averaged over 1 year	For full NAAQS Analysis, when using one year of meteorological data, report the maximum H1H. When			
	Annual	Annual values averaged across 1 year	Annual values averaged across 1 year	Annual values averaged across 1 year	using five years of meteorological data, report the maximum H8H.			
SO <sub>2</sub>	1-hour	H1H	H4H	4 <sup>th</sup> Highest Maximum Daily 1-hour values averaged over 1 year	For full NAAQS Analysis, when using one year of meteorological data, report the maximum H1H. When using five years of meteorological data, report the maximum H4H.			
PM <sub>10</sub>	24-hour	H1H	H6H (did not use concatenated meteorological data)	Н6Н	For full NAAQS Analysis, when using one year of meteorological data, report the maximum H1H. When using five years of meteorological data, report the maximum H6H for the concatenated 5-year period.			
PM <sub>2.5</sub>	24-hour	H1H	H8H	8 <sup>th</sup> Highest Maximum Daily 1-hour values averaged over 1 year	For full NAAQS Analysis, when using one year of meteorological data, report the maximum H1H. When using five years of meteorological data, report the maximum 5-year average of H8H for each receptor.			
	Annual	Annual values averaged across 1 year	Annual values averaged across 1 year	Annual values averaged across 1 year	Annual values averaged across 1 year			

#### **Results and Conclusions**

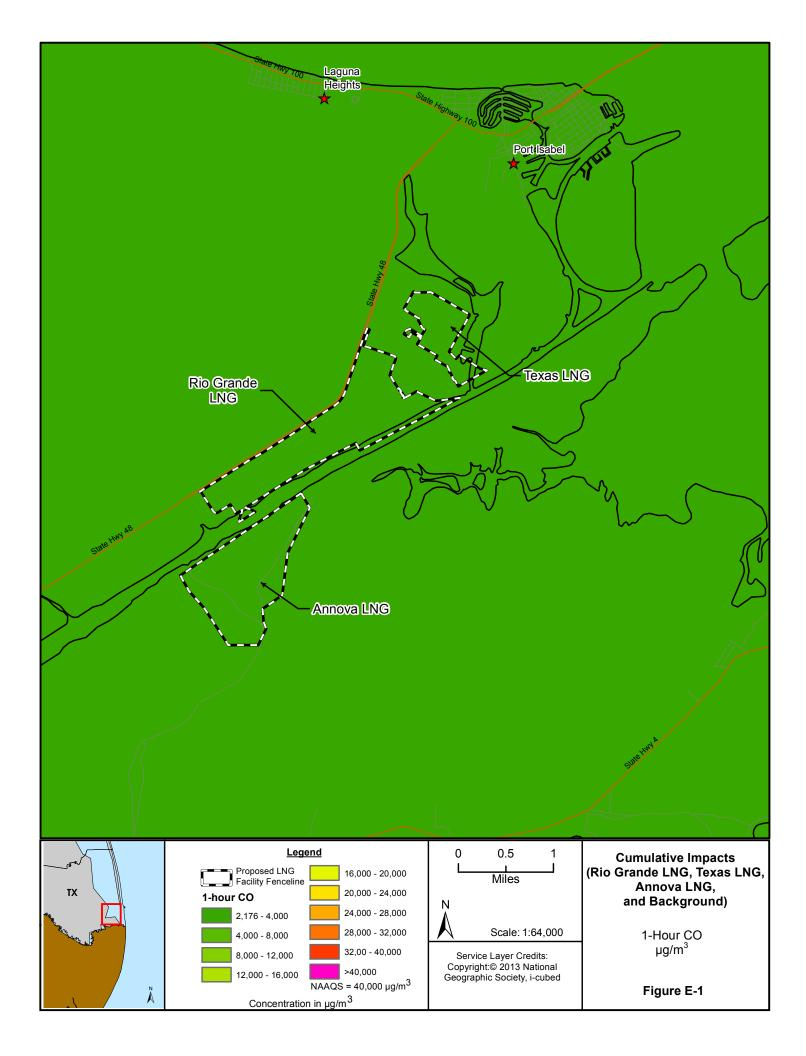
Figures E-1 through E-8 depict the cumulative impact assessment based on the air pollutant dispersion model output provided for the Texas LNG, Rio Grande LNG, and Annova LNG terminals. The estimated cumulative peak concentration for each pollutant and associated averaging period is based on combining the predicted concentration from each project at each receptor location regardless of the time when each concentration occurs. Since the timing and location of the maximum predicted impacts from each terminal would differ, the method used to develop the peak cumulative concentrations is conservative. The cumulative peak concentrations were compared to the NAAQS. While this cumulative analysis does not follow the EPA-prescribed methodology for a full impacts analysis that would be conducted as a part of the Federal PSD permitting process to assess stationary source project impacts relative to the NAAQS, the primary NAAQS represent standardized air quality criteria and were therefore used as a benchmark for comparison against modeling results. Table E.1-3 summarizes the peak concentrations estimated for concurrent operation of the three projects.

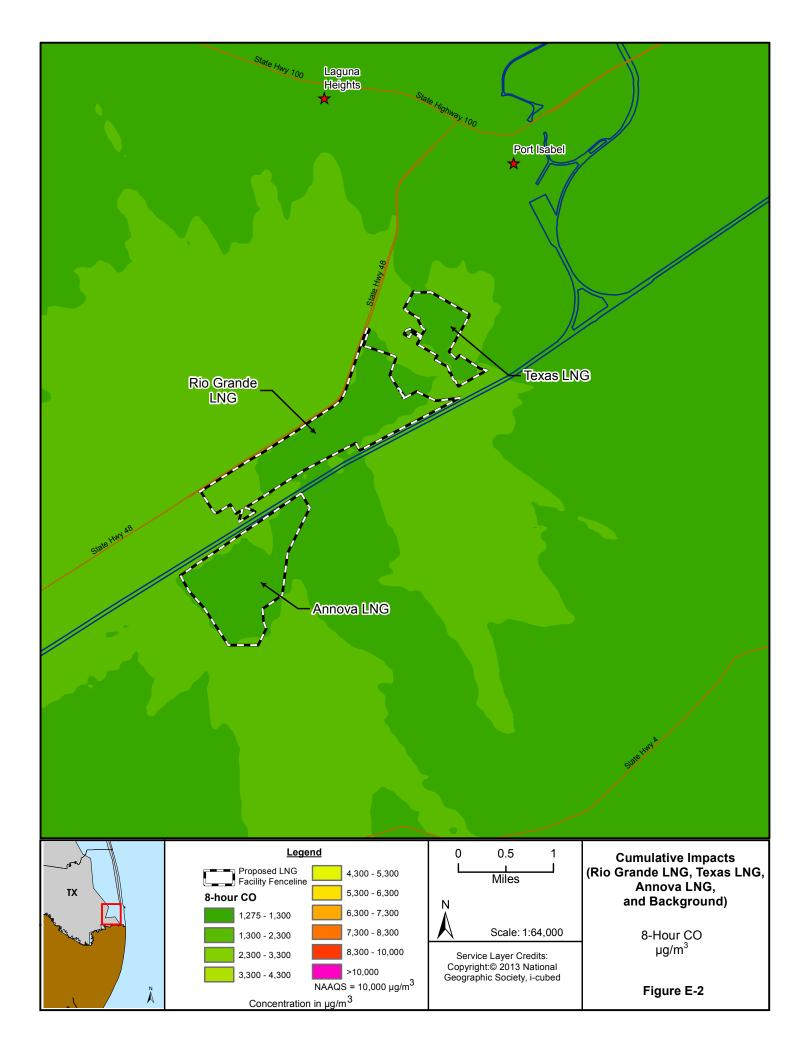
Criteria Air	Averaging	Background	Peak Concentration	NAAQS		
Pollutant	Period	Concentration <sup>a</sup> (µg/m³)	Peak Concentration <sup>c</sup>	Laguna Heights	Port Isabel	(µg/m³)
~~	1-hour	2,175.5	2,746	2,337	2,324	40,000
CO	8-hour	1,259.5	1,453	1,294	1,290	10,000
NO <sub>2</sub>	1-hour	49.9	196	73	72	188
	Annual	6.1	9	6	6	100
SO <sub>2</sub>	1-hour	10.6	23	14	14	196
$PM_{10}$	24-hour	62.0	64	62	62	150
	24-hour	22.9	25	23	23	35
PM <sub>2.5</sub>	Annual	9.1	9	9	9	12
LNG	project (available	e on FERC's eLibrary v	bles 4-1 and 4-2 of disper website, located at http://v ession numbers 20170928	www.ferc.gov/doo		

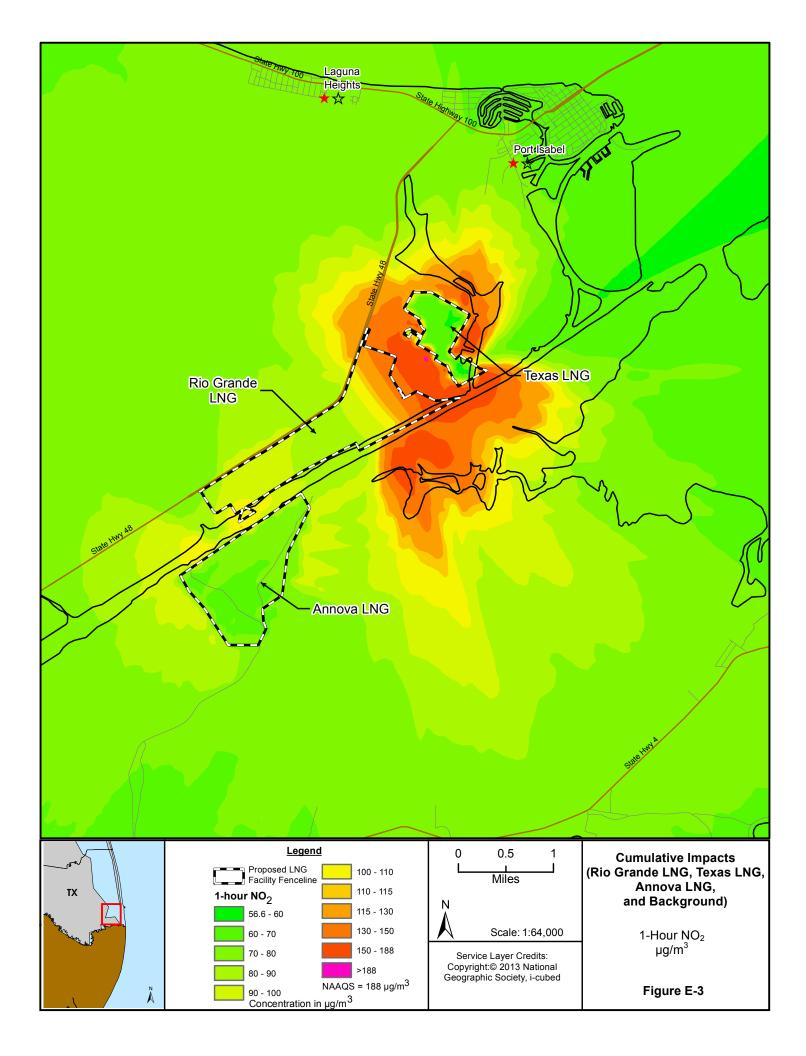
As shown above, predicted peak cumulative pollutant concentrations for the three projects were below the NAAQS, with the exception of the 1-hr NO<sub>2</sub> NAAQS. The predicted maximum cumulative impact of NO<sub>2</sub> for the 1-hour averaging period is estimated to be greater than the 1-hr NO<sub>2</sub> NAAQS of 188  $\mu$ g/m<sup>3</sup>. The predicted peak cumulative impact is

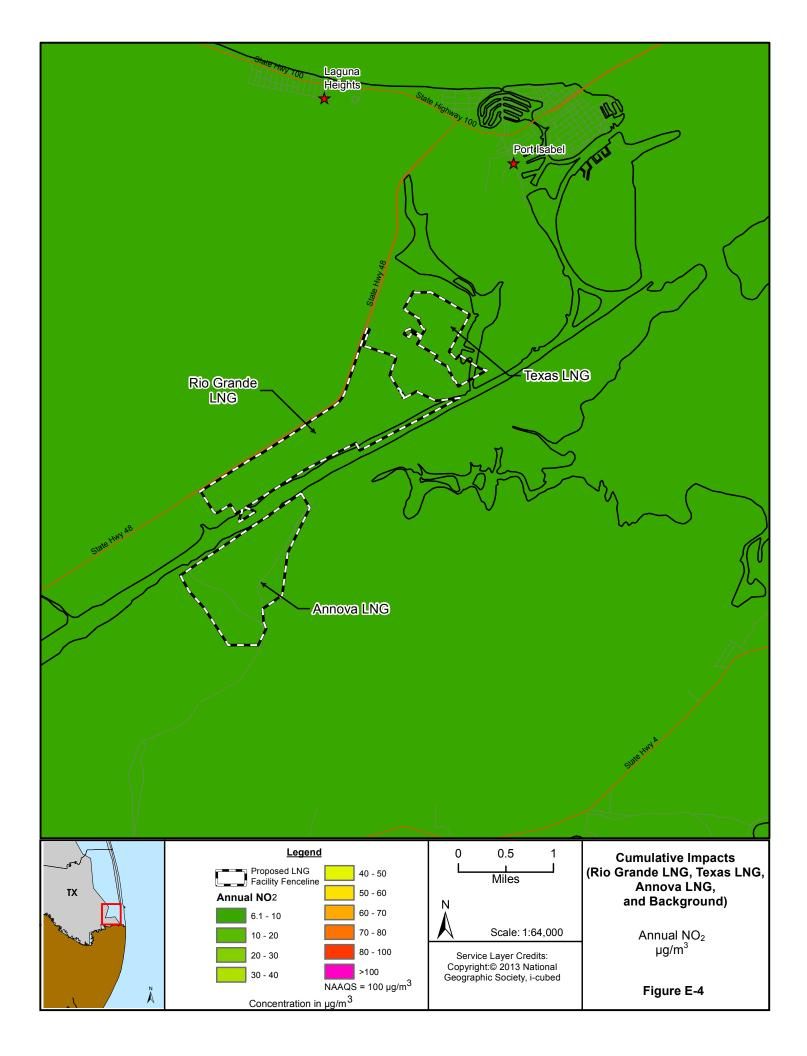
geographically located between the fence lines of the Rio Grande LNG and Texas LNG terminals as depicted in figure E-3. Because it is unlikely that all three terminals would be loading LNG vessels simultaneously, the peak concentrations presented in table E.1-3 are a conservative representation of combined impacts. As depicted in figure E-3 and table E.1-3, 1- hr NO<sub>2</sub> concentrations in residential areas in Port Isabel and Laguna Heights are estimated to be below 75  $\mu$ g/m<sup>3</sup>, which is well below the NAAQS.

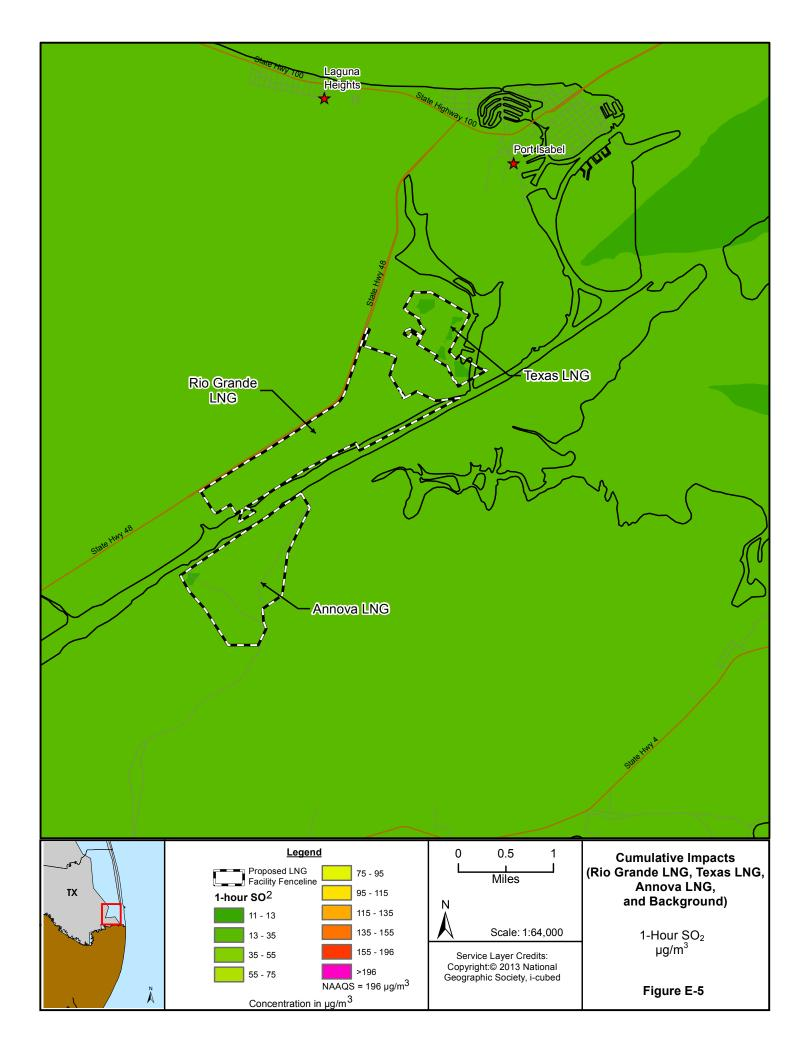
As depicted in figures E-1 through E-8, cumulative impacts are expected to disperse for all pollutants before reaching population centers in Port Isabel and Laguna Heights and would be below the NAAQS. Therefore, while concurrent operations of the LNG terminals would result in increased concentrations of air pollutants in the immediate vicinity of the terminals, the projects' emissions are not expected to result in a significant impact on regional air quality.

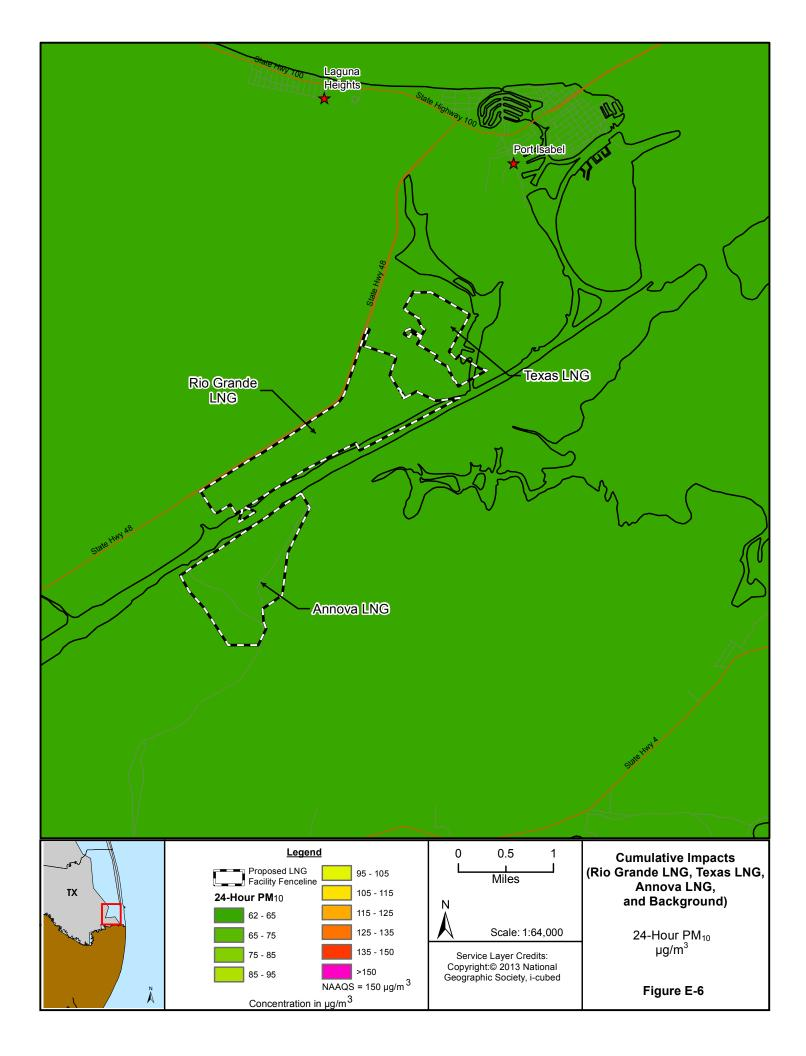


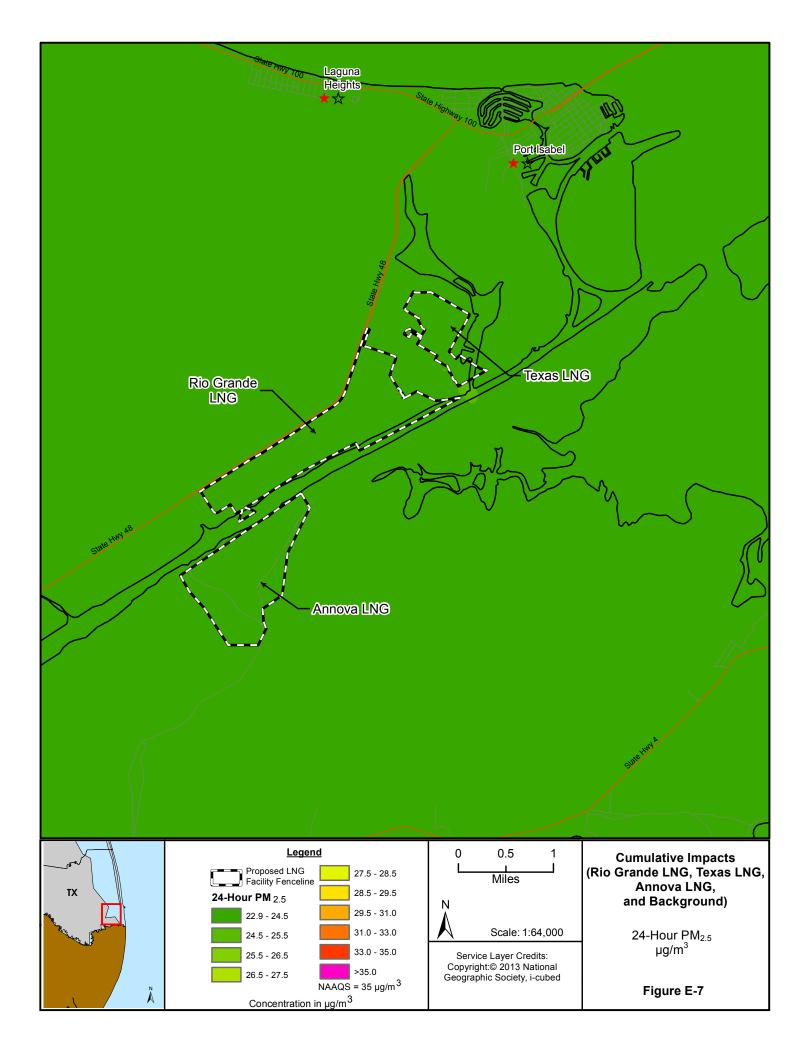


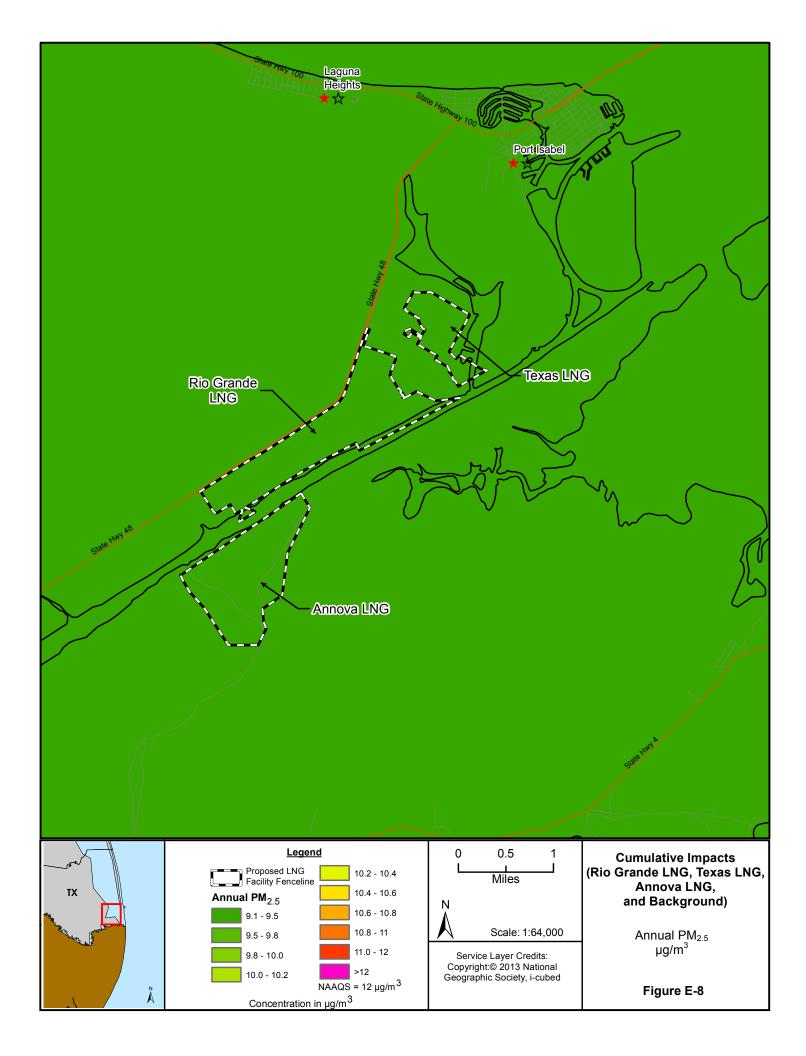












**APPENDIX F** 

**DETAILED CUMULATIVE NOISE CALCULATIONS** 



# Technical Memorandum

- To: Eric Tomasi Environmental Engineer Federal Energy Regulatory Commission
- From: David M. Jones, P.E, INCE Bd. Cert. Principal Acoustical Engineer SLR International Corporation 6001 Savoy Drive, Suite 215 Houston, Texas 77036 <u>dmjones@slrconsulting.com</u>

Date: May 30, 2018

Subject: Texas LNG Construction Noise Normalization for Cumulative Noise Impact Assessment

## 1. INTRODUCTION

At the request of Perennial Environmental, SLR International Corporation (SLR) has been acting as the Federal Energy Regulatory Commission (FERC) third-party reviewer for noise components of the Texas LNG Project. As part of this review, SLR has been compiling the cumulative noise impact section of the Draft Environmental Impact Statement (DEIS) for the Project. The cumulative impact section assesses the potential cumulative effects from all reasonably foreseeable future actions in the geographic scope of the Texas LNG project. There are two other LNG projects proposed for the geographic area of the Texas LNG project: the Annova LNG and the Rio Grande LNG projects.

## 2. CONSTRUCTION NOISE PREDICTIONS

Each of the three LNG projects calculated the construction sound level contributions at a set of project-specific noise sensitive areas (project NSAs) using slightly different sound level metrics. As part of the cumulative assessment, SLR has developed a set of cumulative NSAs and calculation points (CPs). There were two CPs representing locations at which noise impacts might be of concern but which were not NSAs: the observation platform for the Palmito Ranch Battlefield National Historic Landmark and a location in the Laguna Atascosa National Wildlife Refuge (LANWR). The cumulative NSAs were generated from the combination of the three sets of project NSAs by combining NSAs in close proximity and removing duplicated NSA locations. **Table 1**, below, summarizes the NSAs and metrics used for each project.



Project	Number of NSAs	Number of NSAs that Correspond with Cumulative NSAs	Construction Evaluation Metric	Comment
Annova LNG	4	4	24-hour L <sub>dn</sub>	24-hour Construction
Rio Grande LNG	4	4	L <sub>max</sub> / L <sub>eq</sub>	Daytime only construction
Texas LNG	3	2	24-hour L <sub>dn</sub>	Construction includes 24- hours per day dredging, 10- hours per day other construction - Concurrent with 24-hour operations of Phase 1 equipment

The project NSAs did not necessarily coincide with the full set of cumulative NSAs. As such, it was necessary to predict the sound levels at those cumulative NSAs for which there is not corresponding project NSA. In order to sum the sound level contributions of the three different projects, the sound levels were predicted for the cumulative set of NSAs and CPs and the metrics for the different projects had to be standardized so that they could be compared.

#### 2.1. Propagation Calculations

Each project predicted construction sound levels at a specific set of project NSAs closest to that project. Using a standard hemispherical spreading formula, SLR used these predicted sound levels, along with the distances from the acoustic center of each project to the project NSAs and standardized cumulative NSAs or CPs, to predict the sound levels at the standardized cumulative NSAs or CPs.

The hemispherical spreading formula is:  $L_{p2} = L_{p1} + 20 \times \log_{10}$  (Distance1 / Distance2)

Where  $L_{p1}$  is the sound pressure level at Distance1 and  $L_{p2}$  is the sound pressure level at Distance2. Distances must be in the same units.

This is a conservative calculation methodology as it does not account for additional propagation losses due to atmospheric absorption, ground effect, foliage, or terrain effects. It will thus tend to overestimate the potential construction sound levels.

**Table 2** shows a summary of the sound levels as predicted by each project at the project-specific NSAs, the distance from the NSAs to the project acoustic center, and the distance from the acoustic center to the cumulative NSA points. For those cumulative NSAs or CPs at which there is no corresponding project NSA, the sound levels have been calculated by using the predicted levels at the project NSA in parenthesis and propagating them to the cumulative NSA distance. Sound levels that have been calculated in this manner are shown as shaded and italicized values.



Table 2: Summary of LNG Project Construction Sound Levels at the Cumulative NSAs / CF					
Cumulative NSA / CP	Project-Specific NSA Designation	Distance from NSA / CP to Project	Existing Sound Level	Predicted Construction Sound Level Contribution	Predicted Construction Sound Level Contribution
	J	miles	(L <sub>dn</sub> dBA)	(L <sub>eq</sub> dBA)	(L <sub>dn</sub> dBA)
		ANNOVA	LNG		
NSA C1	NSA 1	4.2	56.0		49.0
NSA C2	<sup>a</sup> (NSA 2)	5.2	50.2		47.1
NSA C3	<sup>a</sup> (NSA 2)	5.4	50.2		46.8
NSA C4	NSA 2	4.6	46.0	N/A	48.0
NSA C5	NSA 3	2.3	46.0	IN/A	54.0
NSA C6	<sup>a</sup> (NSA 2)	3.9	46.0		49.8
CP 1	NSA 4	3.3	43.0		52.0
CP 2	<sup>a</sup> (NSA 2)	1.7	59.0		56.9
		RIO GRANI	DE LNG		
NSA C1	NSA 2	3.7	56.0	52.2	49.2
NSA C2	NSA 3	3.7	50.2	46.1	43.1
NSA C3	NSA 4	3.9	50.2	45.7	42.7
NSA C4	<sup>a</sup> (NSA 2)	4.9	46.0	49.7	46.7
NSA C5	NSA 1	5.5	46.0	50.9	47.9
NSA C6	<sup>a</sup> (NSA 2)	5.4	46.0	49.0	46.0
CP 1	Palmito Ranch BF	5.4	43.0	42.9	39.9
CP 2	LANWR	0.8	59.0	51.7	48.7
		TEXAS	LNG		
NSA C1	<sup>a</sup> (NSA 2)	2.7	56.0		50.3
NSA C2	NSA 2	1.6	50.2		54.9
NSA C3	NSA 3	1.7	50.2		54.6
NSA C4	<sup>a</sup> (NSA 2)	4.4	46.0	N/A	45.9
NSA C5	<sup>a</sup> (NSA 2)	5.5	46.0	1 1/ / 7	44.1
NSA C6	<sup>a</sup> (NSA 2)	7.3	46.0		41.6
CP 1	<sup>a</sup> (NSA 2)	6.8	43.0		42.2
CP 2	<sup>a</sup> (NSA 2)	1.7	59.0		54.3

Table 2: Summary of LNG Project Construction Sound Levels at the Cumulative NSAs / CPs

<sup>a</sup> Sound levels at this cumulative NSA were not calculated by the project for construction noise. Sound levels at the project NSA in parenthesis were propagated to the cumulative NSA or CP distance as described in this memo.

#### 2.2. Sound Level Metric Normalization

The three different LNG projects include varying degrees of detail about the construction noise calculations and schedules. Rio Grande LNG included only daytime sound levels (as  $L_{eq}$  values) for construction, as those activities would only occur during the day. Annova LNG and Texas LNG included 24-hour  $L_{dn}$  values for construction based on daytime and nighttime activities. For



Annova LNG, all construction activities are assumed for 24-hours per day. For Texas LNG, general site preparation construction is included for 10 daytime hours per day, but dredging and the Phase 1 operational noise sources are based on 24 hours per day.

In order to combine the sound levels from the three different projects, the sound level metrics had to be standardized. The 24-hour  $L_{dn}$  was chosen as the standardized metric because it is the standard FERC and EPA sound level metric, and it was used by two of the projects.

The equivalent sound level ( $L_{eq}$ ) is the sound level that has the same (equivalent) sound energy as all of the sounds measured during a given period. If a noise source generates a sound level of 50 dBA over a one-hour period, it would produce a one-hour  $L_{eq}$  of 50 dBA. If the noise source generated a sound level of 50 dBA for half of the hour, but generated no noise during the other half of the hour, the one-hour  $L_{eq}$  would drop by three decibels, to 47 dBA, as a three decibel decrease indicates a halving of the sound energy.

The Rio Grande LNG construction activities will take place for 12-hours a day, from 7:00 am until 7:00 pm during daylight hours only. As the Rio Grande LNG construction will take place during the daytime for 12 hours (or half of the total hours in a day), the 24-hour L<sub>dn</sub> will be three decibels lower than the predicted sound level L<sub>eq</sub> during the 12-hour construction shift. The Rio Grande LNG construction sound level contributions have been calculated by subtracting three decibels from the given L<sub>eq</sub>.

#### 3. CUMULATIVE ASSESSMENT

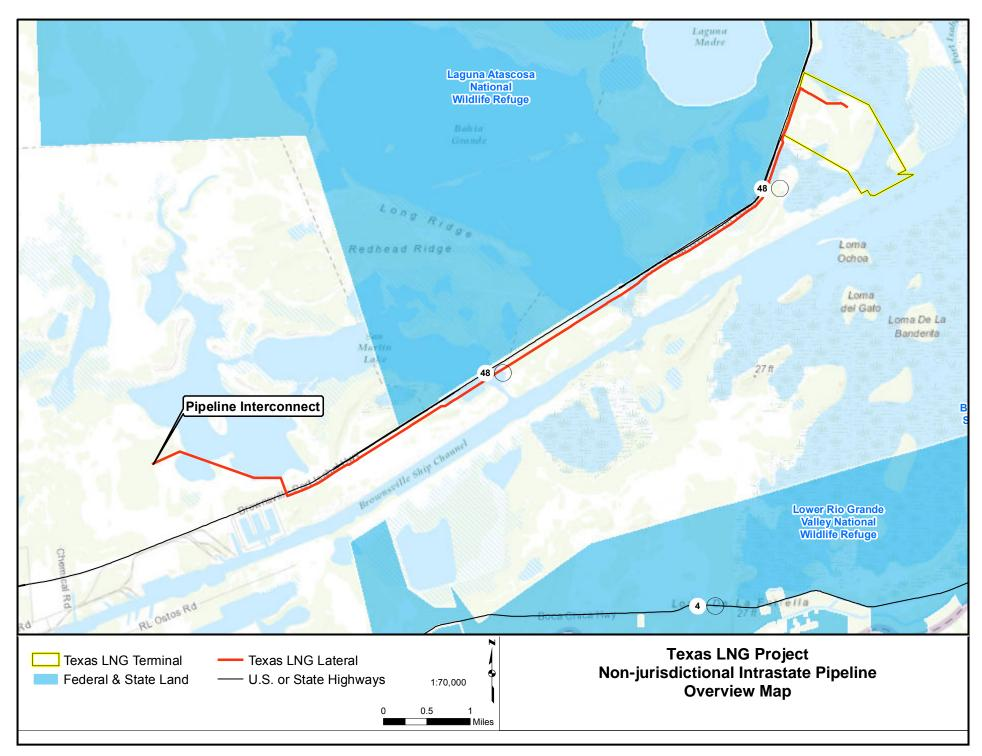
In order to predict the potential cumulative impact of construction noise from all three of the projects during simultaneous construction activities, the predicted sound levels, as  $L_{dn}$  values, can be logarithmically combined at each of the standardized cumulative assessment NSAs or CPs. This prediction would be a worst-case construction noise assessment, as it would combine the maximum construction noise contributions from all three LNG projects.

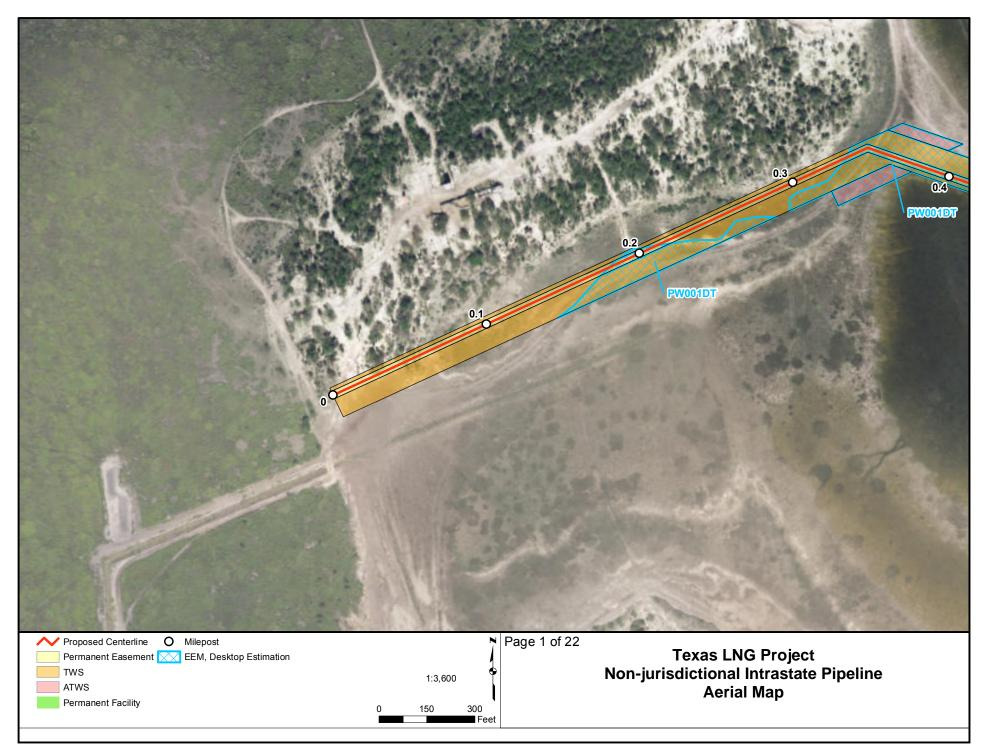
### 4. CONCLUSION

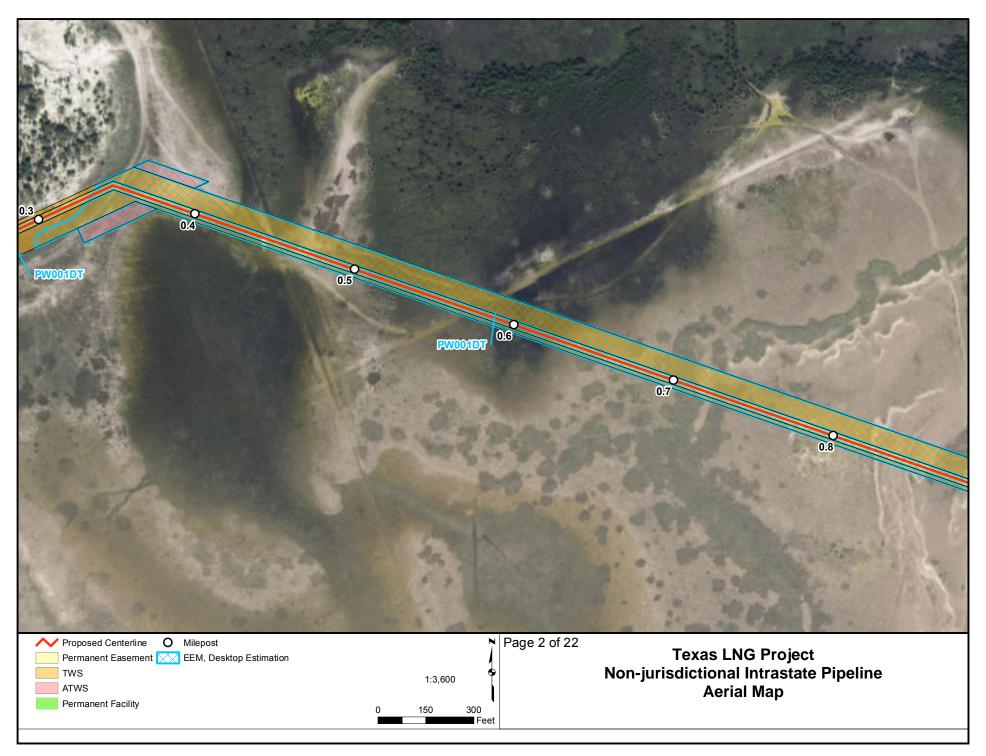
To allow comparison and cumulative assessment for the predicted construction sound levels from the three LNG projects, the sound levels had to be assessed in terms of a common set of NSAs and Calculation Points. In addition, the metric used to present the sound levels had to be normalized. The sound levels from each project have been predicted at a set of standardized cumulative NSAs and CPs from the provided project construction noise levels using a standard hemispherical spreading formula. The sound level metrics have been normalized to use the FERC standard 24-hour  $L_{dn}$  for all construction noise. The results of the standardization and normalization are shown in **Table 2**.

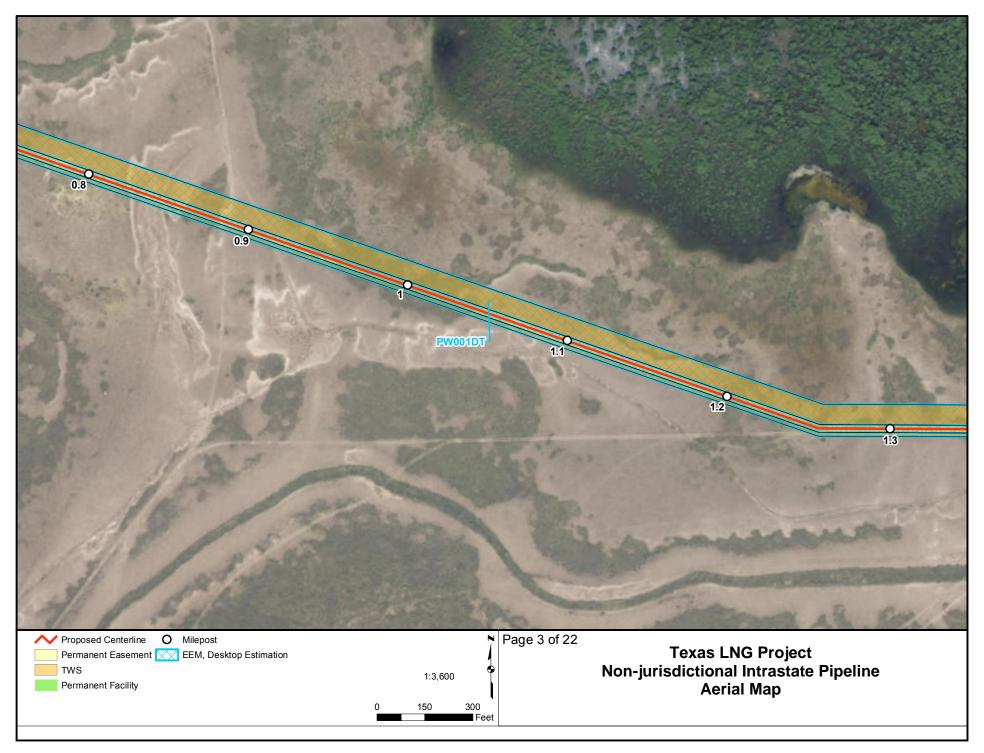
### **APPENDIX G**

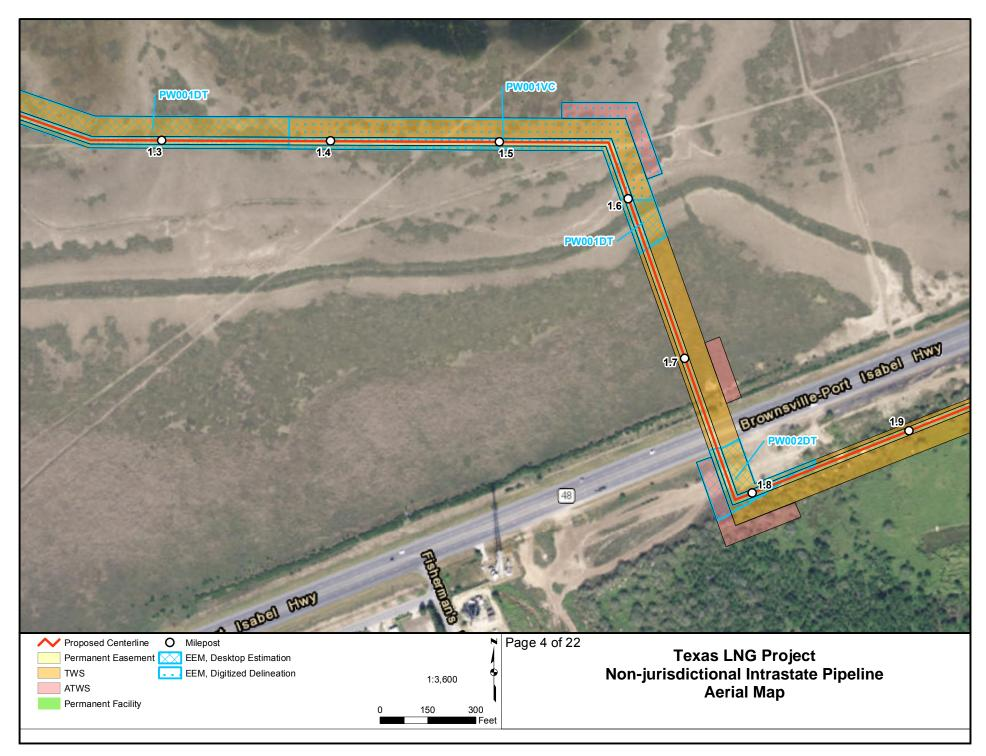
# INTRASTATE NON-JURISDICTIONAL NATURAL GAS PIPELINE DRAWINGS

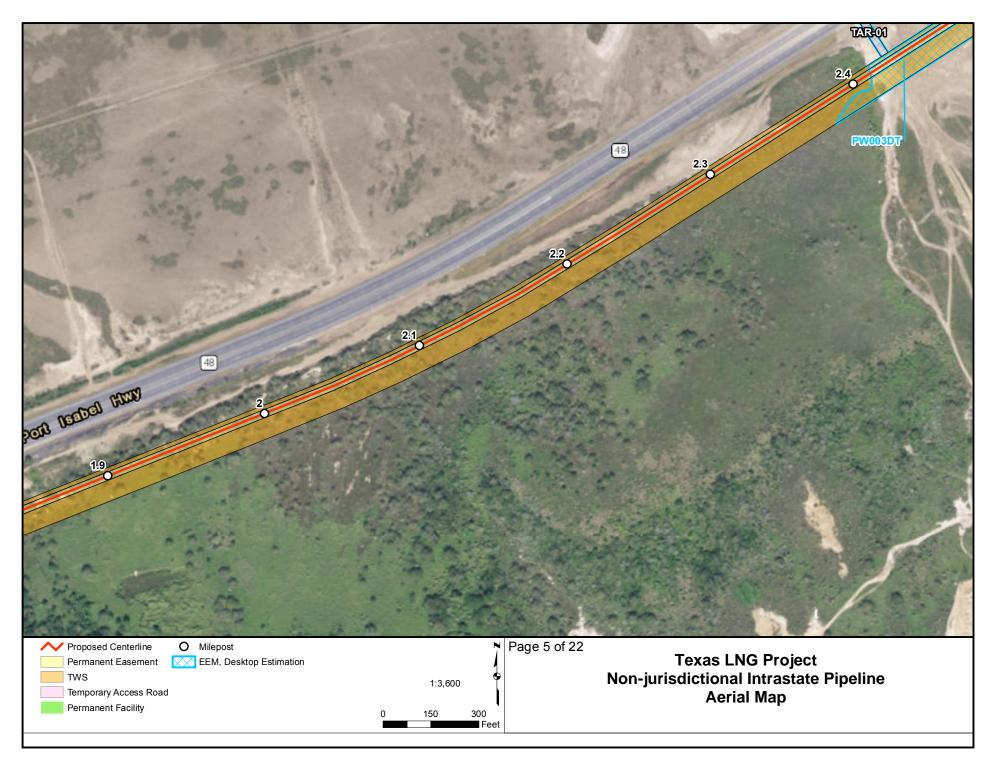


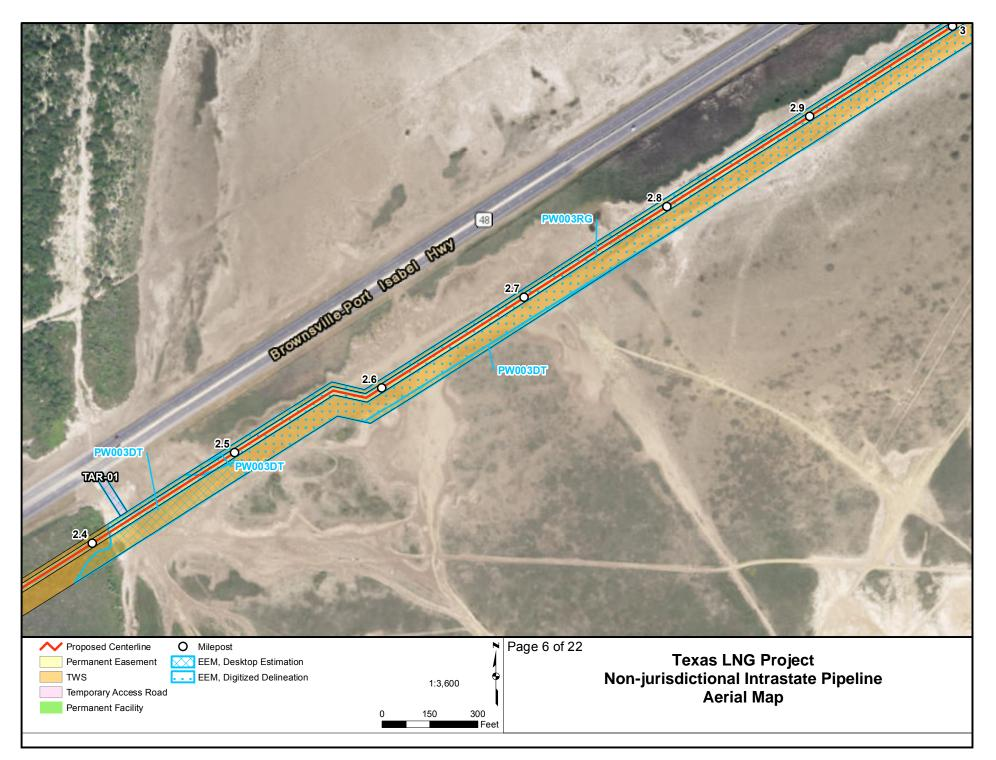


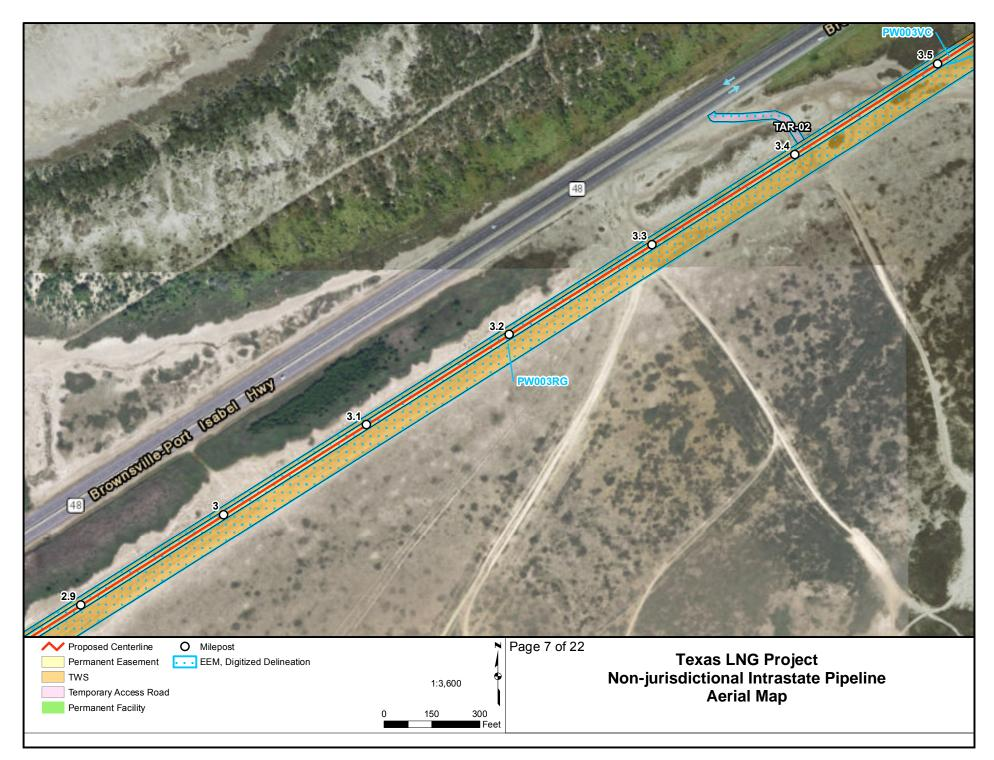


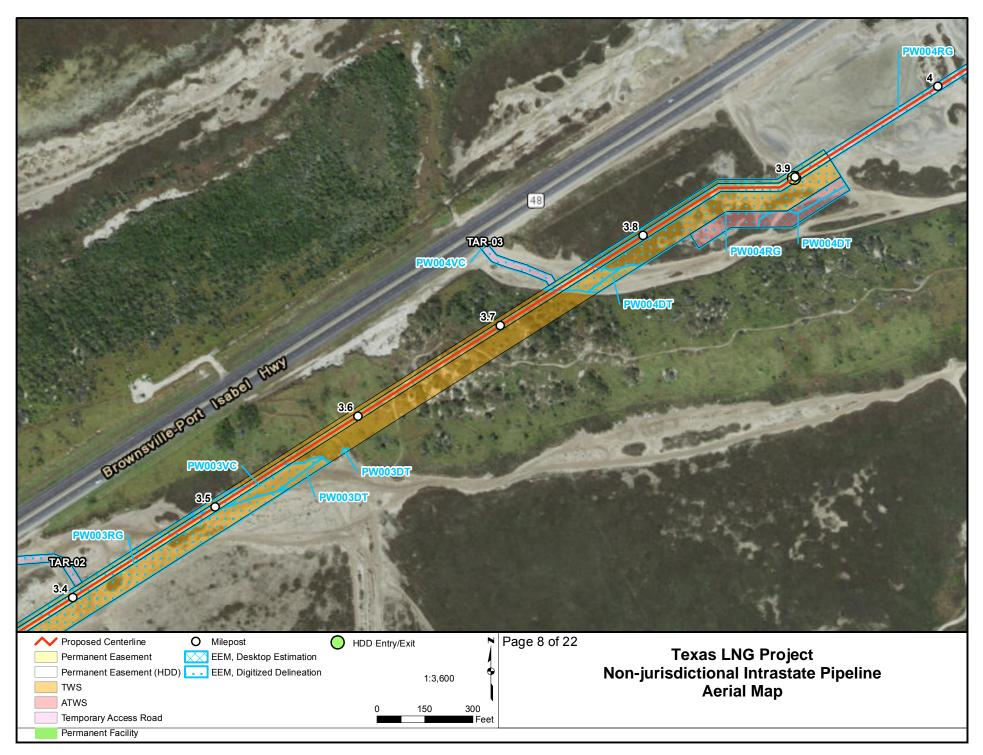


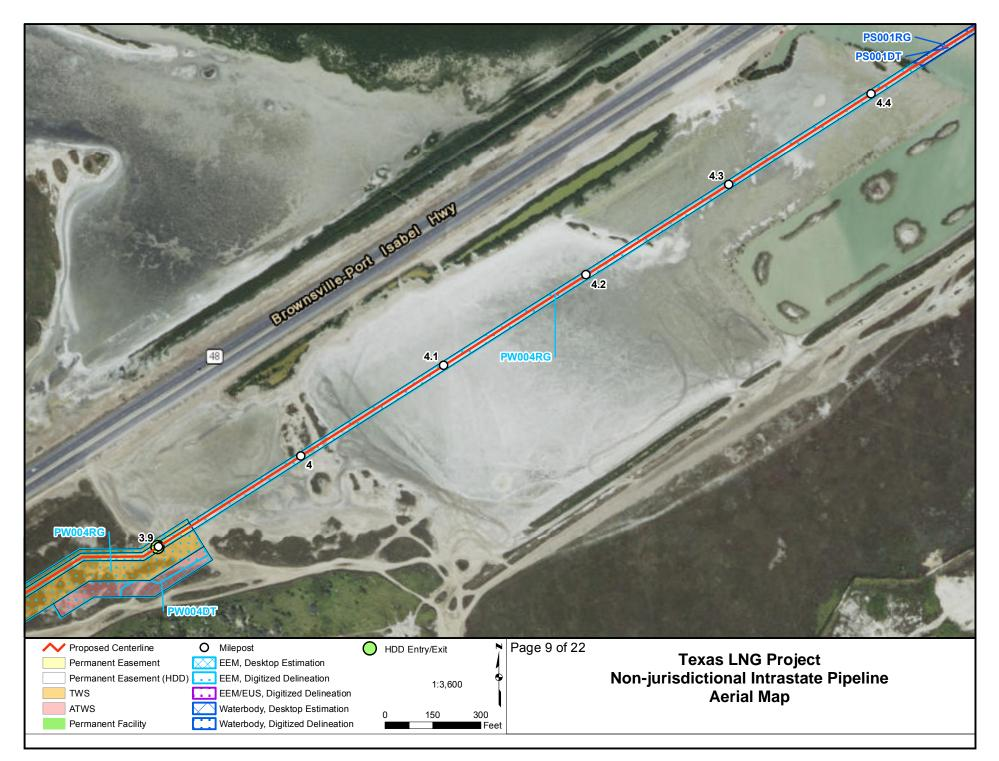


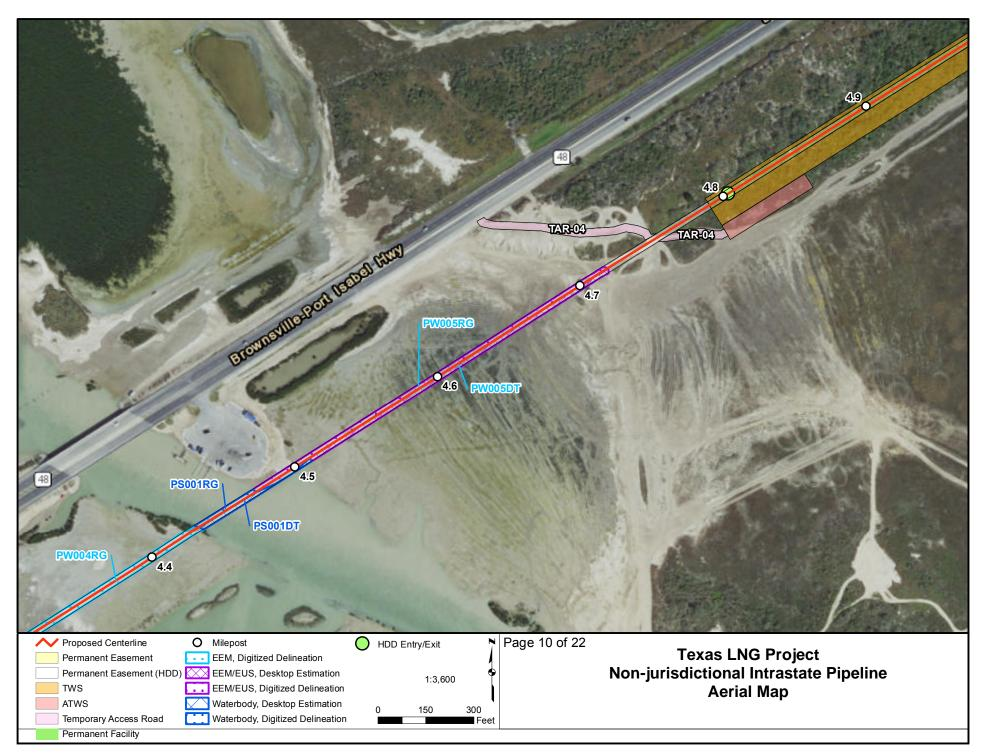


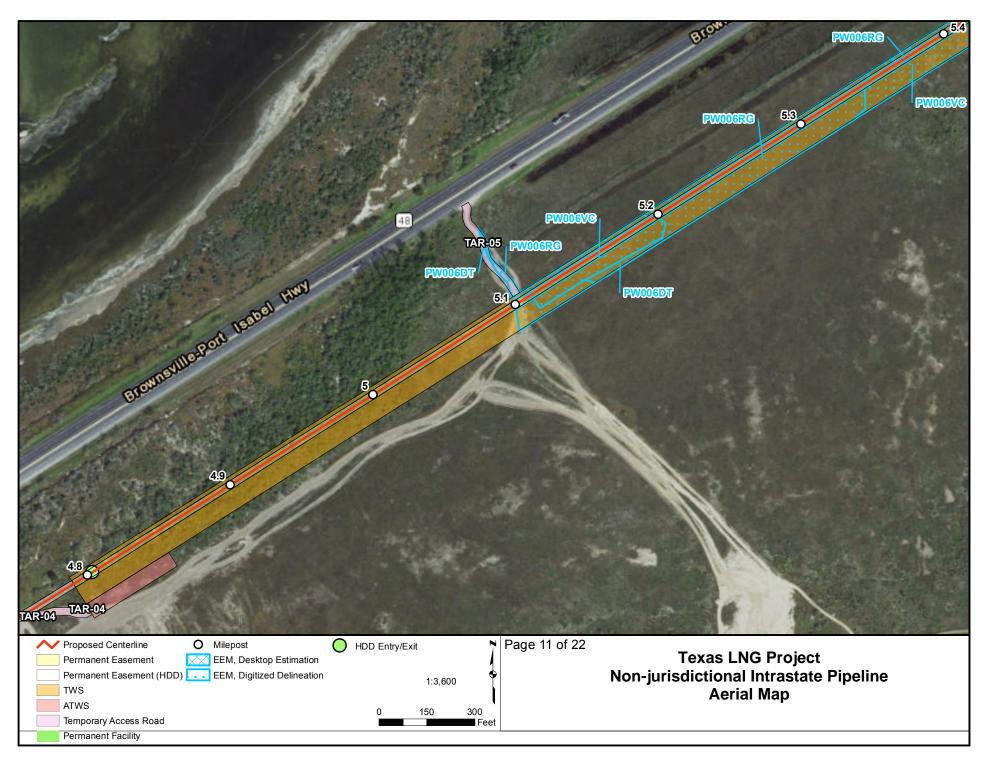


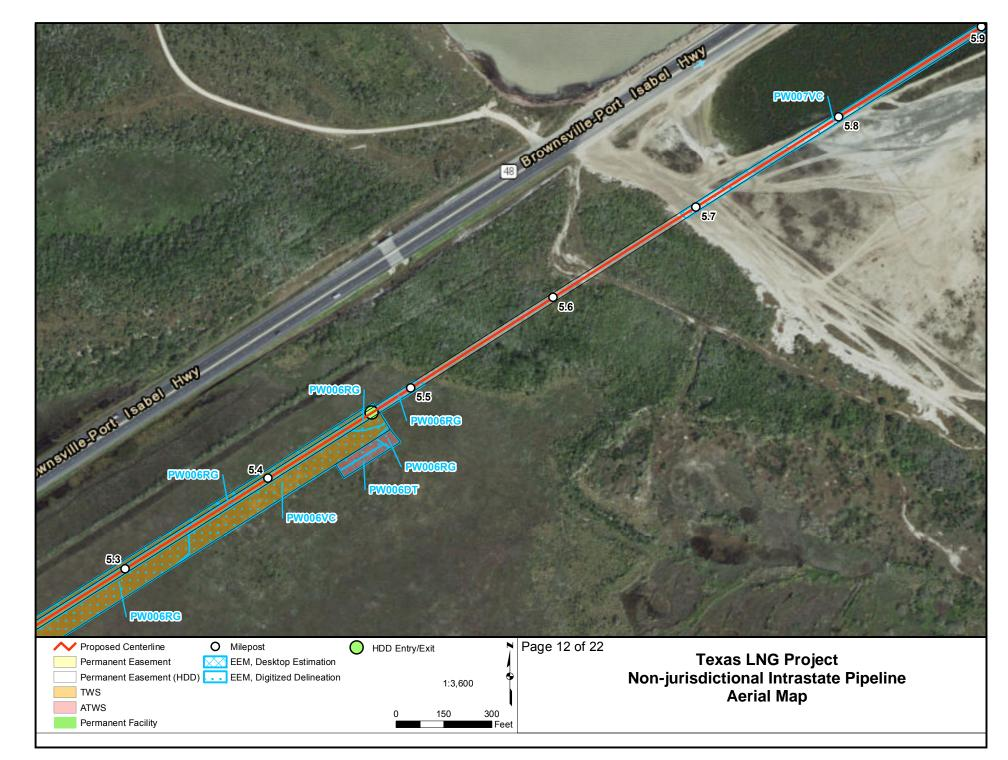


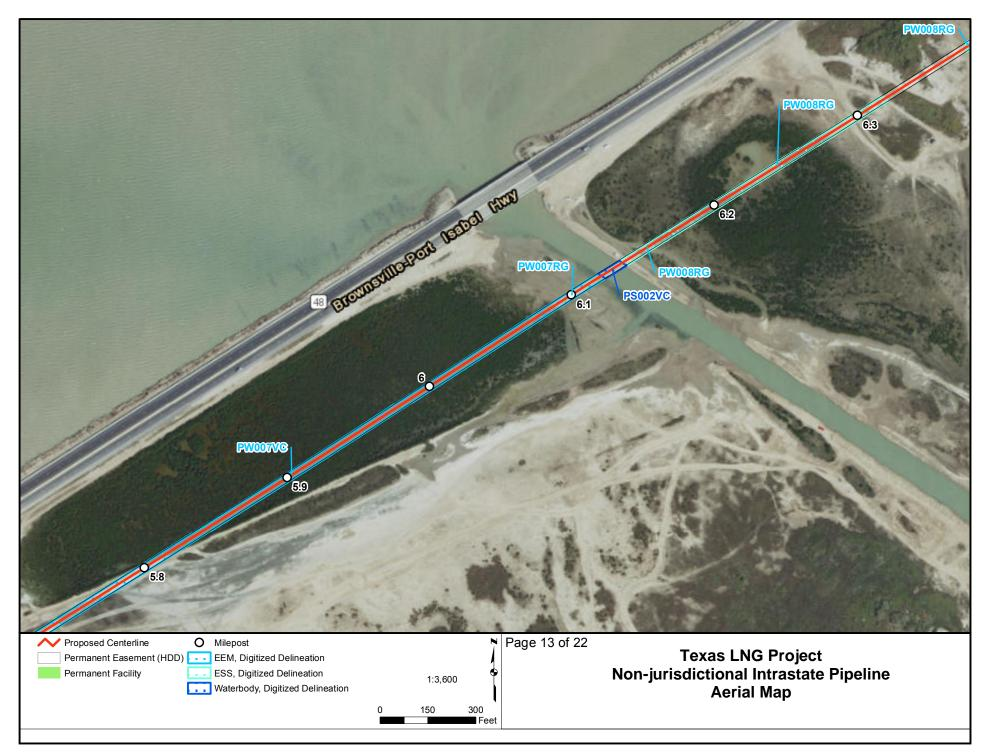





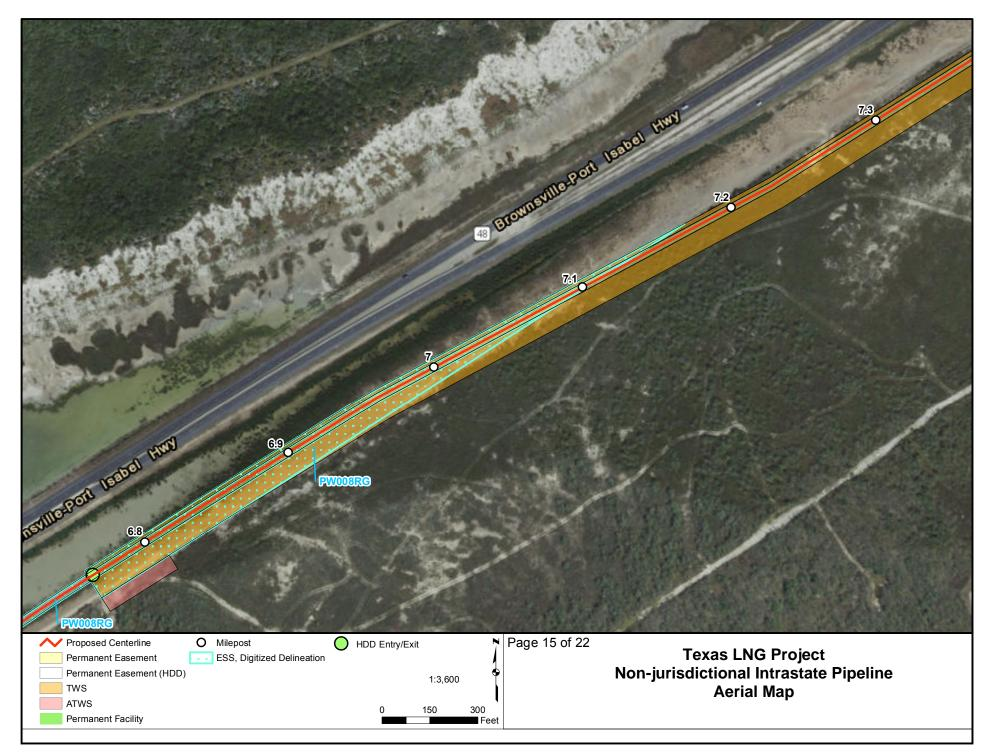


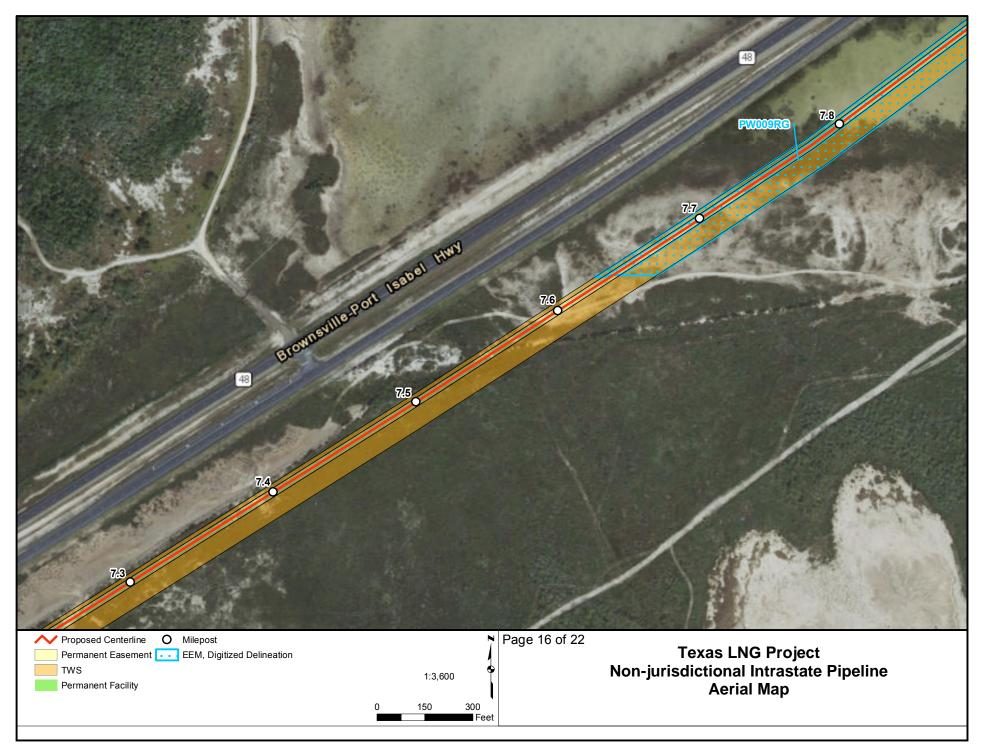


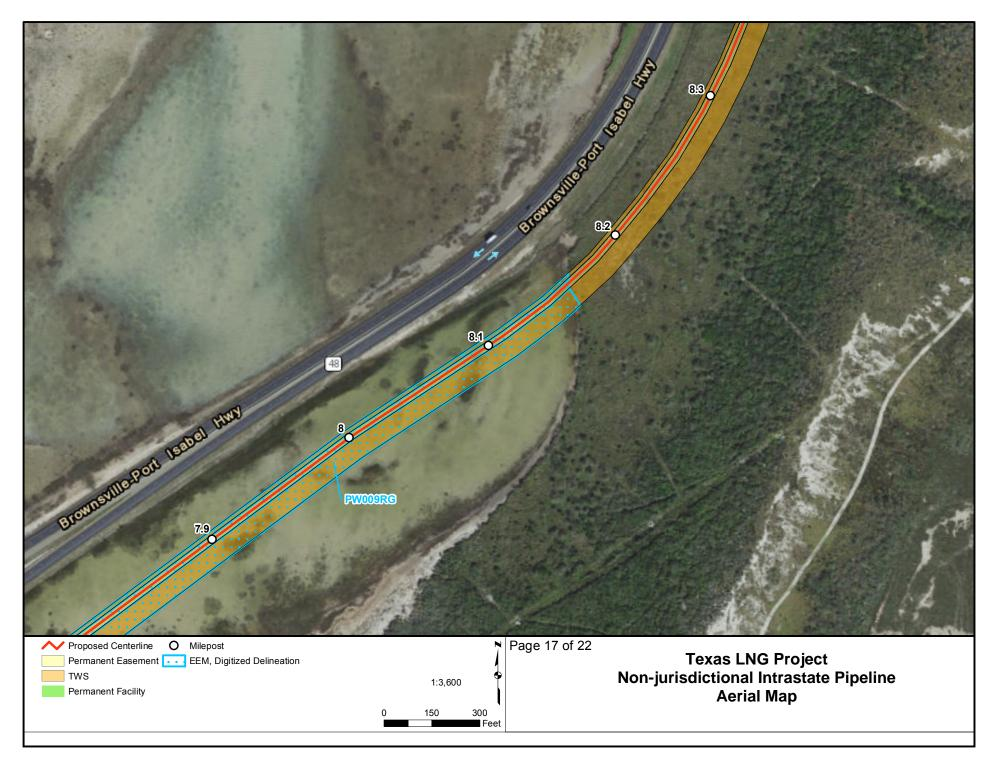






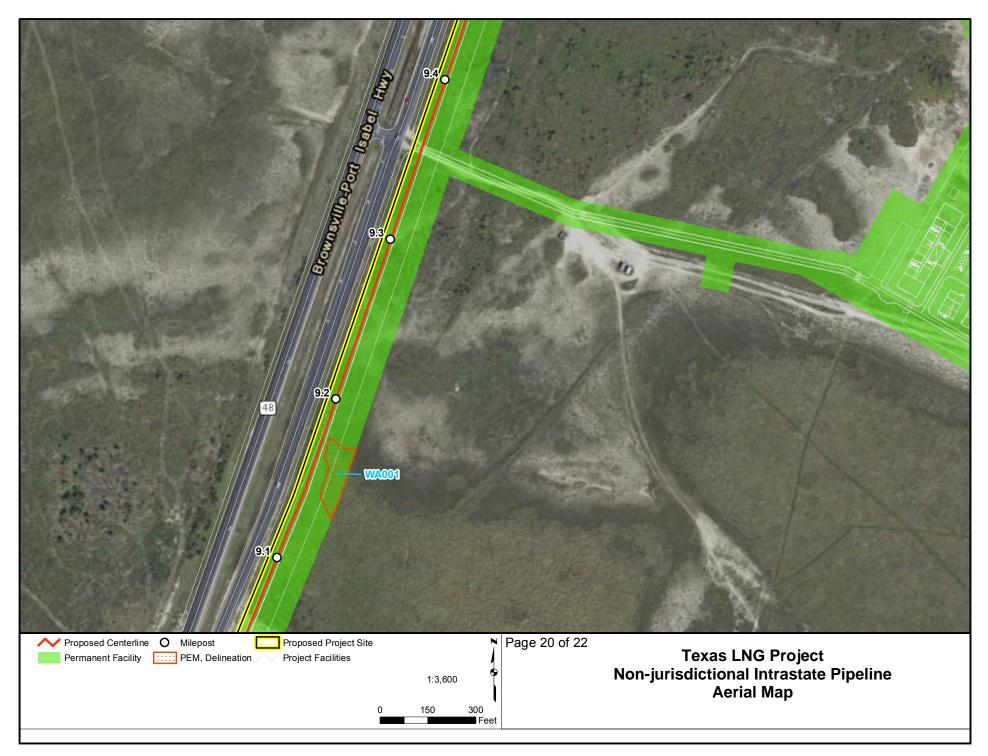


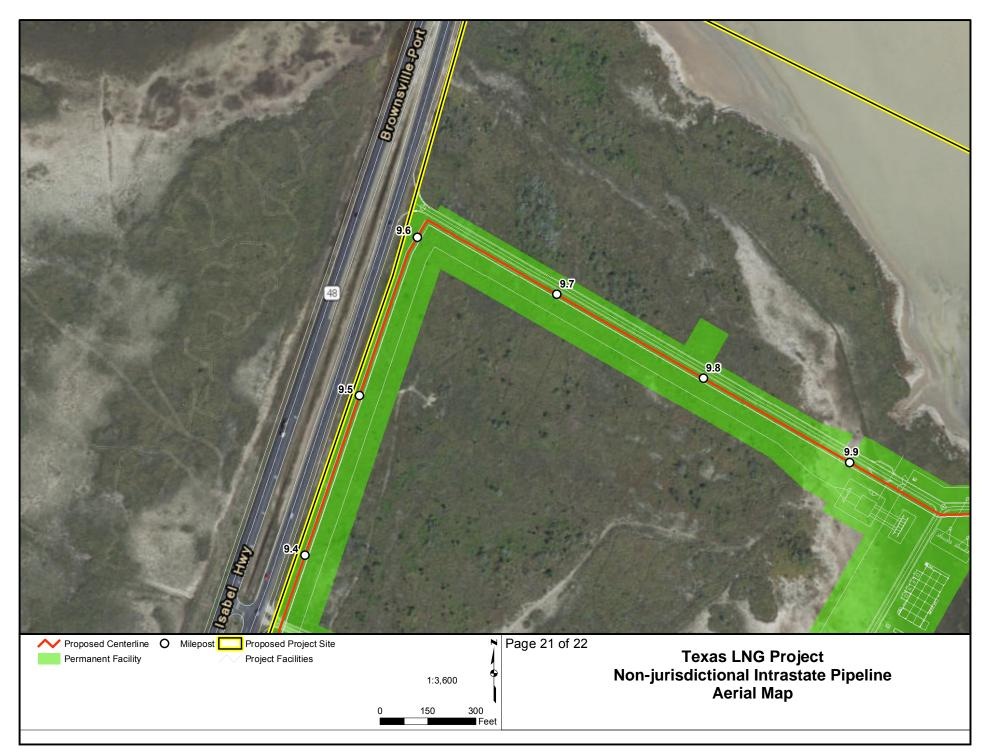


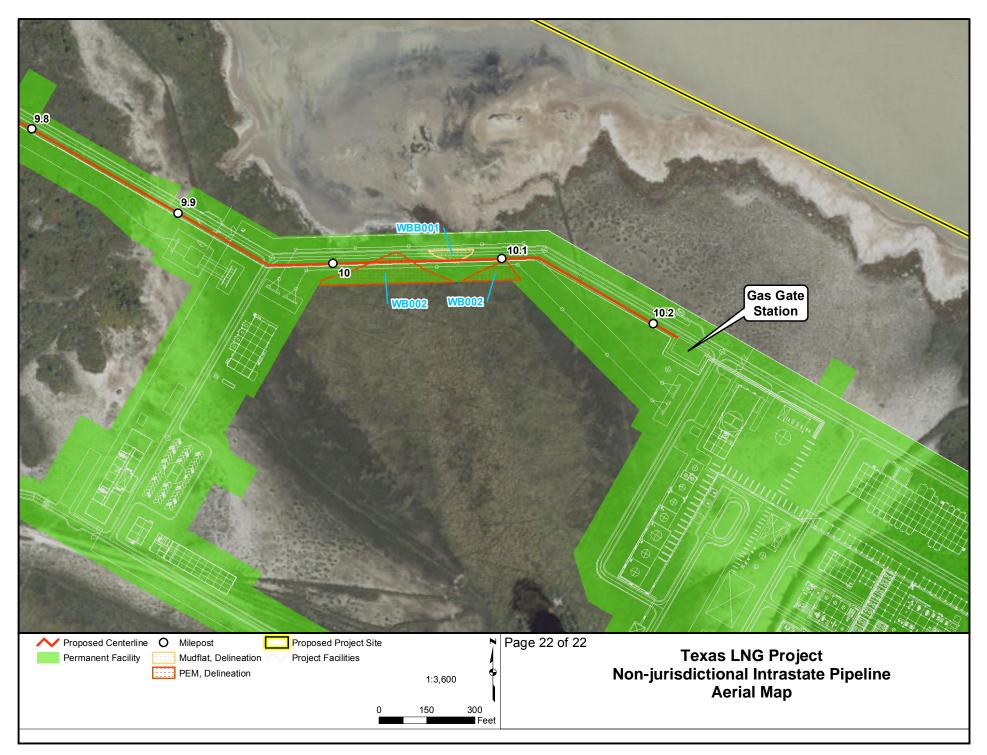


Bis     Bis	<image/> <caption></caption>
150 300 Feet	

Proposed Centerline       Milepost       Proposed Project Site       Page 19 of 22         Permanent Easement       EEM, Digitized Delineation       Project Facilities       Page 19 of 22         TWS       PEM, Delineation       1:3,600       Page 19 of 22         ATWS       Permanent Facility       0       150       300         Feet       Feet       Feet       Feet	Texas LNG Project Non-jurisdictional Intrastate Pipeline Aerial Map







## **APPENDIX H**

**Draft EIS Comments and Responses** 

Letter Code	<b>Commenter Name/Affiliation</b>	Accession Number	<b>Comment Code(s)</b>
Government Ag	encies		
GV-001	U.S. Environmental Protection Agency, Region 10	20181217-0010	GEN-25
GV-002	Texas Parks & Wildlife Department	20181217-5281	GEN-33, TES-08, VEG-04, WILD-07, WILD-08, WILD-09, WILD-06, TES-09, CI-05, CI-06, VEG-05, WET-02
GV-003	Department of the Interior - OEPC	20181218-5031	GEN-34, AQU-12, ALTS-05, WET-10, VEG-06, CI-07, WILD-10, CI-08, CI-09, GEN-35, GEN-36, GEN-37, ALTS-03, SOIL-02, CI-10, CI-11, VEG-07, SURF-03, VEG-08, CI-12, CI-13, CI-14, CI-15, TES-10, TES-11, CI-16, GEN-38, VIS-02, VIS-03, VIS-06, VIS-04, CULT-11, CULT-12 CULT-13, NOISE-03, VIS-05, CI-17, CI-18, CI-19, CI-20
Companies and	Organizations		
CO-001	Friends of Laguna Atascosa National Wildlife Refuge	20181203-5275	GEN-06
CO-002	Friends of Laguna Atascosa National Wildlife Refuge	20181217-5235	GEN-22, WILD-03, WET-02, TES-06, SOCIO-05, SOCIO-01, GEN-16, GEN-10
CO-003	Center for Liquefied Natural Gas	20181217-5264	GEN-01
CO-004	Sierra Club, et al.	20181217-5317	GEN-04, WET-02, GEN-15, GEN-07, GEN-10, SOCIO-20, SOCIO-21, SOCIO-22, AIR-01, SAFE-03, SAFE-21, SOCIO-02, SOCIO-23, SOCIO-24, SOCIO-25, SOCIO-26, SOCIO-27, SOCIO-12, SOCIO-06, AQU-13, AQU-14, AQU-15, CULT-08, CULT-09, GEN-39, GEN-05, TES-06, CI-14, TES-05, TES-12, WILD-03, WET-02, WET-11, SAFE-22, SAFE-23, SAFE-07, SAFE-25, SAFE-24, GEN-40, GEN-41, AIR-04, CLIM-06, CLIM-07, SOCIO-05, CI-21, CI-22, CI-23
CO-005	Texas LNG Brownsville LLC	20181217-5371	GEN-29, AQU-11, NOISE-02, CULT-10, GEN-30, GEN-31, SAFE-18, GEN-31, GEN-32, SOIL-01, TES-07, SOCIO-19, SAFE-19, SAFE-20

Table H-1Index of Commenters on the Draft EIS

AQU-02, WILD-05, GEN-10, GEN-22, SOCIO-06, W SOCIO-01, CULT-04, CULT-03, AIR-01, CI-04, GEN CI-01, WILD-06, SOCIO-18, VIS-01           Tribes           TR-001         Carrizo/Comecrudo Nation of Texas         20181218-5010         SOCIO-03, CULT-07, CULT-03           Individuals           INV-001         Ramsey Lawson         20181113-5008         GEN-01           INV-002         Dickie Hurta         20181113-5009         GEN-01           INV-002         Dickie Hurta         20181113-5015         GEN-01           INV-002         Dickie Hurta         20181113-5015         GEN-01           INV-004         Kenneth Teague         20181113-5027         GEN-02           INV-005         N/A         20181120-0055         GEN-03, GEN-04, CULT-01, AIR-01           INV-005         N/A         20181120-0055         GEN-03, GEN-04           INV-005         N/A         20181120-0055         GEN-03, CULT-01, AIR-01, GEN-03           INV-010         Mich Cruz	enter Na	ode Co	mmenter Name/Affiliation	Accession Number	<b>Comment Code(s)</b>
TR-001         Carrizo/Comecrudo Nation of Texas         20181218-5010         SOCIO-03, CULT-07, CULT-03           Individuals	e Wildlif	Friends of	f the Wildlife Corridor	20181217-5375	GEN-04, GEN-07, GEN-05, VEG-01, WET-02, AQU-10, AQU-01, AQU-02, WILD-05, GEN-10, GEN-22, SOCIO-06, WILD-03, SOCIO-01, CULT-04, CULT-03, AIR-01, CI-04, GEN-03, CLIM-01, CI-01, WILD-06, SOCIO-18, VIS-01
Individuals           INV-001         Ramsey Lawson         20181113-5008         GEN-01           INV-002         Dickie Hurta         20181113-5009         GEN-01           INV-003         Dewayne Davis         20181113-5015         GEN-01           INV-004         Kenneth Teague         20181113-5247         GEN-02           INV-005         N/A         20181120-0054         GEN-04, CULT-01, AIR-01           INV-006         Josette A. Cruz         20181120-0055         GEN-03, GEN-06, TES-02, CLIM-01           INV-007         N/A         20181120-0055         GEN-03, GEN-14           INV-008         Rebekah G. Herrera         20181120-0057         GEN-03, GEN-04, IR-01, GEN-03           INV-009         Rich Cruz         20181120-0058         VEG-01, AQU-01, SAFE-02           INV-010         Michael Baguio         20181120-0059         AQU-01, WET-01, SOCIO-01           INV-011         Laura Baguio         20181120-0060         ALTS-01, WILD-01, VEG-01, TES-01, AQU-02, AIR GEN-04           INV-012         Christopher Haron         20181120-0061         GEN-03, SOCIO-01           INV-013         Javiar Gonzalez         20181120-0063         CLIM-01, AIR-01, GEN-08, GEN-03           INV-014         Doug Faircloth         20181120-0064         GEN-03, SOCIO-01, O					
INV-001         Ramsey Lawson         20181113-5008         GEN-01           INV-002         Dickie Hurta         20181113-5009         GEN-01           INV-003         Dewayne Davis         20181113-5015         GEN-01           INV-004         Kenneth Teague         20181113-5247         GEN-02           INV-005         N/A         20181120-0054         GEN-04, CULT-01, AIR-01           INV-006         Josette A. Cruz         20181120-0055         GEN-03, GEN-06, TES-02, CLIM-01           INV-007         N/A         20181120-0055         GEN-03, GEN-04, CULT-01, AIR-01           INV-006         Josette A. Cruz         20181120-0055         GEN-03, GEN-04, TES-02, CLIM-01           INV-007         N/A         20181120-0055         GEN-03, SAFE-02, AIR-01, GEN-03           INV-008         Rebekah G. Herrera         20181120-0058         VEG-01, AQU-01, SAFE-02           INV-009         Rich Cruz         20181120-0059         AQU-01, WET-01, SOCIO-01           INV-010         Michael Baguio         20181120-0059         AQU-01, WET-01, SOCIO-01           INV-011         Laura Baguio         20181120-0061         GEN-04           INV-012         Christopher Haron         20181120-0062         GEN-03, SOCIO-01           INV-014         Doug Faircloth	ecrudo N	Carrizo/C	Comecrudo Nation of Texas	20181218-5010	SOCIO-03, CULT-07, CULT-03
INV-002         Dickie Hurta         20181113-5009         GEN-01           INV-003         Dewayne Davis         20181113-5015         GEN-01           INV-004         Kenneth Teague         20181113-5247         GEN-02           INV-005         N/A         20181120-0054         GEN-04, CULT-01, AIR-01           INV-005         N/A         20181120-0055         GEN-03, GEN-06, TES-02, CLIM-01           INV-006         Josette A. Cruz         20181120-0056         GEN-03, GEN-14           INV-007         N/A         20181120-0057         GEN-03, SAFE-02, AIR-01, GEN-03           INV-008         Rebekah G. Herrera         20181120-0058         VEG-01, AQU-01, SAFE-02           INV-009         Rich Cruz         20181120-0059         AQU-01, WET-01, SOCIO-01           INV-010         Michael Baguio         20181120-0060         ALTS-01, WILD-01, VEG-01, TES-01, AQU-02, AIR           INV-011         Laura Baguio         20181120-0061         GEN-04           INV-012         Christopher Haron         20181120-0061         GEN-03, SOCIO-01           INV-013         Javiar Gonzalez         20181120-0063         CLIM-01, AIR-01, GEN-08, GEN-03           INV-014         Doug Faircloth         20181120-0065         SOCIO-01, GEN-04           INV-015         Mary					
INV-003         Dewayne Davis         20181113-5015         GEN-01           INV-004         Kenneth Teague         20181113-5247         GEN-02           INV-005         N/A         20181120-0054         GEN-04, CULT-01, AIR-01           INV-006         Josette A. Cruz         20181120-0055         GEN-03, GEN-06, TES-02, CLIM-01           INV-007         N/A         20181120-0056         GEN-03, GEN-04, TES-02, CLIM-01           INV-007         N/A         20181120-0057         GEN-03, GEN-14           INV-008         Rebekah G. Herrera         20181120-0057         GEN-03, SAFE-02, AIR-01, GEN-03           INV-009         Rich Cruz         20181120-0058         VEG-01, AQU-01, SAFE-02           INV-010         Michael Baguio         20181120-0059         AQU-01, WET-01, SOCIO-01           INV-011         Laura Baguio         20181120-0060         ALTS-01, WILD-01, VEG-01, TES-01, AQU-02, AIR           INV-012         Christopher Haron         20181120-0061         GEN-03, SOCIO-01           INV-013         Javiar Gonzalez         20181120-0062         GEN-03, SOCIO-01           INV-014         Doug Faircloth         20181120-0064         GEN-03, SOCIO-02, GEN-10, GEN-03           INV-015         Mary Helen Flores         20181120-0065         SOCIO-01, AQU-01	son	Ramsey L	Lawson	20181113-5008	GEN-01
INV-004         Kenneth Teague         20181113-5247         GEN-02           INV-005         N/A         20181120-0054         GEN-04, CULT-01, AIR-01           INV-006         Josette A. Cruz         20181120-0055         GEN-03, GEN-06, TES-02, CLIM-01           INV-007         N/A         20181120-0056         GEN-03, GEN-14           INV-008         Rebekah G. Herrera         20181120-0057         GEN-03, SAFE-02, AIR-01, GEN-03           INV-009         Rich Cruz         20181120-0058         VEG-01, AQU-01, SAFE-02           INV-010         Michael Baguio         20181120-0059         AQU-01, WET-01, SOCIO-01           INV-011         Laura Baguio         20181120-0060         ALTS-01, WILD-01, VEG-01, TES-01, AQU-02, AIR GEN-04           INV-012         Christopher Haron         20181120-0061         GEN-09, GEN-08           INV-013         Javiar Gonzalez         20181120-0062         GEN-03, SOCIO-01           INV-014         Doug Faircloth         20181120-0063         CLIM-01, AIR-01, GEN-08, GEN-03           INV-015         Mary Helen Flores         20181120-0064         GEN-03, SOCIO-01, AQU-01           INV-016         Britney Marutan         20181120-0065         SOCIO-01, AQU-01           INV-017         Ivy Hinson         20181120-0066         GEN-03, CULT-02		Dickie Hı	urta	20181113-5009	GEN-01
INV-005         N/A         20181120-0054         GEN-04, CULT-01, AIR-01           INV-006         Josette A. Cruz         20181120-0055         GEN-03, GEN-06, TES-02, CLIM-01           INV-007         N/A         20181120-0056         GEN-03, GEN-14           INV-008         Rebekah G. Herrera         20181120-0057         GEN-03, SAFE-02, AIR-01, GEN-03           INV-009         Rich Cruz         20181120-0058         VEG-01, AQU-01, SAFE-02           INV-010         Michael Baguio         20181120-0059         AQU-01, WET-01, SOCIO-01           INV-011         Laura Baguio         20181120-0060         ALTS-01, WILD-01, VEG-01, TES-01, AQU-02, AIR           GEN-04         INV-012         Christopher Haron         20181120-0061         GEN-09, GEN-08           INV-012         Christopher Haron         20181120-0062         GEN-03, SOCIO-01           INV-014         Doug Faircloth         20181120-0063         CLIM-01, AIR-01, GEN-08, GEN-03           INV-015         Mary Helen Flores         20181120-0064         GEN-03, SOCIO-02, GEN-10, GEN-04           INV-016         Britney Marutan         20181120-0065         SOCIO-01, AQU-01           INV-017         Ivy Hinson         20181120-0066         GEN-03, SOCIO-04, WET-02           INV-018         Ava Leal         20181120-0067 <td>vis</td> <td>Dewayne</td> <td>Davis</td> <td>20181113-5015</td> <td>GEN-01</td>	vis	Dewayne	Davis	20181113-5015	GEN-01
INV-006         Josette A. Cruz         20181120-0055         GEN-03, GEN-06, TES-02, CLIM-01           INV-007         N/A         20181120-0056         GEN-03, GEN-14           INV-008         Rebekah G. Herrera         20181120-0057         GEN-03, SAFE-02, AIR-01, GEN-03           INV-009         Rich Cruz         20181120-0058         VEG-01, AQU-01, SAFE-02           INV-010         Michael Baguio         20181120-0059         AQU-01, WET-01, SOCIO-01           INV-011         Laura Baguio         20181120-0060         ALTS-01, WILD-01, VEG-01, TES-01, AQU-02, AIR           GEN-04          GEN-04            INV-012         Christopher Haron         20181120-0061         GEN-09, GEN-08           INV-013         Javiar Gonzalez         20181120-0062         GEN-03, SOCIO-01           INV-014         Doug Faircloth         20181120-0063         CLIM-01, AIR-01, GEN-08, GEN-03           INV-015         Mary Helen Flores         20181120-0064         GEN-03, SOCIO-01, GEN-04           INV-016         Britney Marutan         20181120-0065         SOCIO-01, AQU-01           INV-017         Ivy Hinson         20181120-0066         GEN-03, CULT-02           INV-018         Ava Leal         20181120-0067         GEN-03           INV-019	gue	Kenneth	Teague	20181113-5247	GEN-02
INV-007         N/A         20181120-0056         GEN-03, GEN-14           INV-008         Rebekah G. Herrera         20181120-0057         GEN-03, SAFE-02, AIR-01, GEN-03           INV-009         Rich Cruz         20181120-0058         VEG-01, AQU-01, SAFE-02           INV-010         Michael Baguio         20181120-0059         AQU-01, WET-01, SOCIO-01           INV-011         Laura Baguio         20181120-0060         ALTS-01, WILD-01, VEG-01, TES-01, AQU-02, AIR GEN-04           INV-012         Christopher Haron         20181120-0061         GEN-03, SOCIO-01           INV-013         Javiar Gonzalez         20181120-0062         GEN-03, SOCIO-01           INV-014         Doug Faircloth         20181120-0063         CLIM-01, AIR-01, GEN-08, GEN-03           INV-015         Mary Helen Flores         20181120-0064         GEN-03, SOCIO-02, GEN-10, GEN-04           INV-016         Britney Marutan         20181120-0065         SOCIO-01, AQU-01           INV-017         Ivy Hinson         20181120-0066         GEN-08, SOCIO-01, SOCIO-04, WET-02           INV-018         Ava Leal         20181120-0067         GEN-03, CULT-02           INV-019         N/A         20181120-0068         GEN-03		N/A		20181120-0054	GEN-04, CULT-01, AIR-01
INV-008         Rebekah G. Herrera         20181120-0057         GEN-03, SAFE-02, AIR-01, GEN-03           INV-009         Rich Cruz         20181120-0058         VEG-01, AQU-01, SAFE-02           INV-010         Michael Baguio         20181120-0059         AQU-01, WET-01, SOCIO-01           INV-011         Laura Baguio         20181120-0060         ALTS-01, WILD-01, VEG-01, TES-01, AQU-02, AIR GEN-04           INV-012         Christopher Haron         20181120-0061         GEN-09, GEN-08           INV-013         Javiar Gonzalez         20181120-0062         GEN-03, SOCIO-01           INV-014         Doug Faircloth         20181120-0063         CLIM-01, AIR-01, GEN-08, GEN-03           INV-015         Mary Helen Flores         20181120-0064         GEN-03, SOCIO-01           INV-016         Britney Marutan         20181120-0065         SOCIO-01, AQU-01, GEN-04           INV-017         Ivy Hinson         20181120-0066         GEN-08, SOCIO-01, SOCIO-04, WET-02           INV-018         Ava Leal         20181120-0067         GEN-03, CULT-02           INV-019         N/A         20181120-0068         GEN-03           INV-020         Donna Mehaffey         20181120-0069         GEN-01	uz	Josette A.	. Cruz	20181120-0055	GEN-03, GEN-06, TES-02, CLIM-01
INV-009         Rich Cruz         20181120-0058         VEG-01, AQU-01, SAFE-02           INV-010         Michael Baguio         20181120-0059         AQU-01, WET-01, SOCIO-01           INV-011         Laura Baguio         20181120-0060         ALTS-01, WILD-01, VEG-01, TES-01, AQU-02, AIR GEN-04           INV-012         Christopher Haron         20181120-0061         GEN-09, GEN-08           INV-013         Javiar Gonzalez         20181120-0062         GEN-03, SOCIO-01           INV-014         Doug Faircloth         20181120-0063         CLIM-01, AIR-01, GEN-08, GEN-03           INV-015         Mary Helen Flores         20181120-0064         GEN-03, SOCIO-02, GEN-10, GEN-04           INV-016         Britney Marutan         20181120-0065         SOCIO-01, AQU-01           INV-017         Ivy Hinson         20181120-0066         GEN-08, SOCIO-04, WET-02           INV-018         Ava Leal         20181120-0067         GEN-03, CULT-02           INV-019         N/A         20181120-0068         GEN-03           INV-020         Donna Mehaffey         20181120-0069         GEN-01		N/A		20181120-0056	GEN-03, GEN-14
INV-010         Michael Baguio         20181120-0059         AQU-01, WET-01, SOCIO-01           INV-011         Laura Baguio         20181120-0060         ALTS-01, WILD-01, VEG-01, TES-01, AQU-02, AIR GEN-04           INV-012         Christopher Haron         20181120-0061         GEN-09, GEN-08           INV-013         Javiar Gonzalez         20181120-0062         GEN-03, SOCIO-01           INV-014         Doug Faircloth         20181120-0063         CLIM-01, AIR-01, GEN-08, GEN-03           INV-015         Mary Helen Flores         20181120-0064         GEN-03, SOCIO-02, GEN-10, GEN-04           INV-016         Britney Marutan         20181120-0065         SOCIO-01, AQU-01           INV-017         Ivy Hinson         20181120-0066         GEN-08, SOCIO-01, SOCIO-04, WET-02           INV-018         Ava Leal         20181120-0066         GEN-03, CULT-02           INV-019         N/A         20181120-0068         GEN-03           INV-020         Donna Mehaffey         20181120-0069         GEN-01	Herrera	Rebekah	G. Herrera	20181120-0057	GEN-03, SAFE-02, AIR-01, GEN-03
INV-011         Laura Baguio         20181120-0060         ALTS-01, WILD-01, VEG-01, TES-01, AQU-02, AIR GEN-04           INV-012         Christopher Haron         20181120-0061         GEN-09, GEN-08           INV-013         Javiar Gonzalez         20181120-0062         GEN-03, SOCIO-01           INV-014         Doug Faircloth         20181120-0063         CLIM-01, AIR-01, GEN-08, GEN-03           INV-015         Mary Helen Flores         20181120-0064         GEN-03, SOCIO-02, GEN-10, GEN-04           INV-016         Britney Marutan         20181120-0065         SOCIO-01, AQU-01           INV-017         Ivy Hinson         20181120-0066         GEN-08, SOCIO-04, WET-02           INV-018         Ava Leal         20181120-0067         GEN-03, CULT-02           INV-019         N/A         20181120-0068         GEN-03		Rich Cruz	Z	20181120-0058	VEG-01, AQU-01, SAFE-02
GEN-04           INV-012         Christopher Haron         20181120-0061         GEN-09, GEN-08           INV-013         Javiar Gonzalez         20181120-0062         GEN-03, SOCIO-01           INV-014         Doug Faircloth         20181120-0063         CLIM-01, AIR-01, GEN-08, GEN-03           INV-015         Mary Helen Flores         20181120-0064         GEN-03, SOCIO-02, GEN-10, GEN-04           INV-016         Britney Marutan         20181120-0065         SOCIO-01, AQU-01           INV-017         Ivy Hinson         20181120-0066         GEN-08, SOCIO-04, WET-02           INV-018         Ava Leal         20181120-0067         GEN-03, CULT-02           INV-019         N/A         20181120-0068         GEN-03           INV-020         Donna Mehaffey         20181120-0069         GEN-01	uio	Michael F	Baguio	20181120-0059	AQU-01, WET-01, SOCIO-01
INV-013         Javiar Gonzalez         20181120-0062         GEN-03, SOCIO-01           INV-014         Doug Faircloth         20181120-0063         CLIM-01, AIR-01, GEN-08, GEN-03           INV-015         Mary Helen Flores         20181120-0064         GEN-03, SOCIO-02, GEN-10, GEN-04           INV-016         Britney Marutan         20181120-0065         SOCIO-01, AQU-01           INV-017         Ivy Hinson         20181120-0066         GEN-08, SOCIO-04, WET-02           INV-018         Ava Leal         20181120-0067         GEN-03, CULT-02           INV-019         N/A         20181120-0068         GEN-03           INV-020         Donna Mehaffey         20181120-0069         GEN-01	)	Laura Baş	guio	20181120-0060	ALTS-01, WILD-01, VEG-01, TES-01, AQU-02, AIR-02, GEN-07, GEN-04
INV-014         Doug Faircloth         20181120-0063         CLIM-01, AIR-01, GEN-08, GEN-03           INV-015         Mary Helen Flores         20181120-0064         GEN-03, SOCIO-02, GEN-10, GEN-04           INV-016         Britney Marutan         20181120-0065         SOCIO-01, AQU-01           INV-017         Ivy Hinson         20181120-0066         GEN-08, SOCIO-01, SOCIO-04, WET-02           INV-018         Ava Leal         20181120-0067         GEN-03, CULT-02           INV-019         N/A         20181120-0068         GEN-03           INV-020         Donna Mehaffey         20181120-0069         GEN-01	Haron	Christoph	ner Haron	20181120-0061	GEN-09, GEN-08
INV-015         Mary Helen Flores         20181120-0064         GEN-03, SOCIO-02, GEN-10, GEN-04           INV-016         Britney Marutan         20181120-0065         SOCIO-01, AQU-01           INV-017         Ivy Hinson         20181120-0066         GEN-08, SOCIO-01, SOCIO-04, WET-02           INV-018         Ava Leal         20181120-0067         GEN-03, CULT-02           INV-019         N/A         20181120-0068         GEN-03           INV-020         Donna Mehaffey         20181120-0069         GEN-01	lez	Javiar Go	onzalez	20181120-0062	GEN-03, SOCIO-01
INV-016         Britney Marutan         20181120-0065         SOCIO-01, AQU-01           INV-017         Ivy Hinson         20181120-0066         GEN-08, SOCIO-01, SOCIO-04, WET-02           INV-018         Ava Leal         20181120-0067         GEN-03, CULT-02           INV-019         N/A         20181120-0068         GEN-03           INV-020         Donna Mehaffey         20181120-0069         GEN-01	oth	Doug Fair	rcloth	20181120-0063	CLIM-01, AIR-01, GEN-08, GEN-03
INV-017         Ivy Hinson         20181120-0066         GEN-08, SOCIO-01, SOCIO-04, WET-02           INV-018         Ava Leal         20181120-0067         GEN-03, CULT-02           INV-019         N/A         20181120-0068         GEN-03           INV-020         Donna Mehaffey         20181120-0069         GEN-01	Flores	Mary Hel	len Flores	20181120-0064	GEN-03, SOCIO-02, GEN-10, GEN-04
INV-018         Ava Leal         20181120-0067         GEN-03, CULT-02           INV-019         N/A         20181120-0068         GEN-03           INV-020         Donna Mehaffey         20181120-0069         GEN-01	ıtan	Britney N	<i>M</i> arutan	20181120-0065	SOCIO-01, AQU-01
INV-019         N/A         20181120-0068         GEN-03           INV-020         Donna Mehaffey         20181120-0069         GEN-01		Ivy Hinso	on	20181120-0066	GEN-08, SOCIO-01, SOCIO-04, WET-02
INV-020 Donna Mehaffey 20181120-0069 GEN-01		Ava Leal		20181120-0067	GEN-03, CULT-02
		N/A		20181120-0068	GEN-03
INV 021 Poter Owen 20181120 0070 CULT 01 GEN 00 CUM 01	affey	Donna M	Iehaffey	20181120-0069	GEN-01
111120-0070 COLI-01, OLI-07, CLIM-01		Peter Owe	ven	20181120-0070	CULT-01, GEN-09, CLIM-01
INV-022 Otilia Castio 20181120-0071 GEN-03		Otilia Cas	stio	20181120-0071	GEN-03
INV-023 Jared Haclama 20181120-0072 GEN-03, GEN-11	na	Jared Hac	clama	20181120-0072	GEN-03, GEN-11
INV-024         Mary K. Bruner         20181120-0073         AIR-01, SAFE-03	ner	Mary K. I	Bruner	20181120-0073	AIR-01, SAFE-03
INV-025 Tommy J. Saenz 20181120-0074 GEN-03	enz	Tommy J	I. Saenz	20181120-0074	GEN-03

Letter Code	<b>Commenter Name/Affiliation</b>	Accession Number	Comment Code(s)
INV-026	Daniel S.Griffen	20181120-0075	GEN-01
INV-027	Ellen M. Tyma	20181120-0076	GEN-01
INV-028	Marcas Munoz	20181120-0077	GEN-03
INV-029	Deborah Curtin	20181120-0078	GEN-12
INV-030	Rafael Salazar III	20181120-0079	GEN-03, SAFE-04
INV-031	Beverly Ray	20181120-0080	GEN-03, ALTS-01
INV-032	Ken Orgera	20181120-0081	GEN-03, GEN-13
INV-033	Javier Iberea	20181120-0082	AIR-02, SAFE-04
INV-034	Glen Boward	20181120-0083	GEN-06
INV-035	Lydia E. Caballero	20181120-0085	GEN-03, AIR-01, GEN-09
INV-036	Jesse Maniaz	20181120-0086	GEN-03
INV-037	Mary Voltz	20181120-0087	GEN-06
INV-038	Ed McBride	20181120-0088	GEN-11, AIR-01, SAFE-06, SAFE-03, GEN-03
INV-039	Christina Salazar	20181120-0089	SAFE-01, SAFE-04, GEN-06
INV-040	Donald Gonzales	20181123-5044	TES-01, WET-03
INV-041	Francisco J. Hinojosa Jr.	20181203-5000	SOCIO-06, SOCIO-01
INV-042	Mary Volz	20181203-5049	GEN-03, GEN-04, GEN-15, GEN-07, GEN-10, SOCIO-05, SOCIO-06,
			GEN-06, CI-01, TES-04, GEN-16, SAFE-07
INV-043	Lessie Spindle	20181203-5052	GEN-03, GEN-04, GEN-07, GEN-15, GEN-10, SOCIO-05, SOCIO-06,
			GEN-06, CI-01, TES-04, GEN-16, SAFE-07
INV-044	Monica Escobedo	20181203-5053	GEN-03, GEN-04, GEN-15, GEN-07, GEN-10, SOCIO-05, SOCIO-06,
			GEN-06, CI-01, TES-04, GEN-16, SAFE-07
INV-045	Joyce Hamilton	20181203-5055	GEN-03, GEN-04, GEN-15, GEN-07, GEN-10, SOCIO-05, SOCIO-06,
INV-046	Patricia Crunk	20191202 5072	GEN-06, CI-01, TES-04, GEN-16, SAFE-07
IIN V-040	Patricia Crunk	20181203-5072	GEN-03, GEN-04, GEN-15, GEN-07, GEN-10, SOCIO-05, SOCIO-06, GEN-06, CI-01, TES-04, GEN-16, SAFE-07
INV-047	Barry Zavah	20181203-5073	GEN-03, GEN-04, GEN-15, GEN-07, GEN-10, SOCIO-05, SOCIO-06,
1111 047	Dairy Zavan	20101205 5075	GEN-06, CI-01, TES-04, GEN-16, SAFE-07
INV-048	Sandra Ayala	20181203-5074	GEN-03, GEN-04, GEN-15, GEN-07, GEN-10, SOCIO-05, SOCIO-06,
			GEN-06, CI-01, TES-04, GEN-16, SAFE-07
INV-049	Josette Cruz	20181203-5076	GEN-03, GEN-04, GEN-15, GEN-07, GEN-10, SOCIO-05, SOCIO-06,
			GEN-06, CI-01, TES-04, GEN-16, SAFE-07
INV-050	Bonnie Clements	20181203-5077	GEN-03, GEN-04, GEN-15, GEN-07, GEN-10, SOCIO-05, SOCIO-06,
			GEN-06, CI-01, TES-04, GEN-16, SAFE-07

Letter Code	<b>Commenter Name/Affiliation</b>	Accession Number	Comment Code(s)
INV-051	Nora Solis	20181203-5078	GEN-03, GEN-04, GEN-15, GEN-07, SOCIO-05, GEN-10, SOCIO-06, GEN-06, CI-01, TES-04, GEN-16, SAFE-07, SAFE-03
INV-052	Victoria Scharen	20181203-5079	GEN-03, GEN-04, GEN-15, GEN-07, GEN-10, SOCIO-05, SOCIO-06, GEN-06, CI-01, TES-04, GEN-16, SAFE-07, GEN-08
INV-053	Saundra Thomas	20181203-5126	GEN-03, GEN-04, GEN-15, GEN-07, GEN-10, SOCIO-05, SOCIO-06, GEN-06, CI-01, TES-04, GEN-16, SAFE-07
INV-054	Carlos Galvan	20181203-5130	GEN-03, GEN-04, GEN-15, GEN-07, GEN-10, SOCIO-05, SOCIO-06, GEN-06, CI-01, TES-04, GEN-16, SAFE-07, GEN-11
INV-055	Norma Ramos	20181203-5133	GEN-03, GEN-04, GEN-15, GEN-07, SOCIO-05, GEN-10, SOCIO-06, GEN-06, CI-01, TES-04, GEN-16, SAFE-07
INV-056	Lauren Bendiksen	20181203-5136	GEN-03, GEN-04, GEN-15, GEN-07, GEN-10, SOCIO-05, SOCIO-06, GEN-06, CI-01, TES-04, GEN-16, SAFE-07
INV-057	Mario Garza Jr.	20181203-5137	GEN-03, GEN-04, GEN-15, GEN-07, GEN-10, SOCIO-06, SOCIO-05, GEN-06, CI-01, TES-04, GEN-16, SAFE-07
INV-058	Bruce Hix	20181203-5138	GEN-03, GEN-04, GEN-15, GEN-07, GEN-10, SOCIO-05, SOCIO-06, GEN-06, CI-01, TES-04, GEN-16, SAFE-07
INV-059	Catherine Faver	20181203-5140	GEN-03, GEN-04, GEN-15, GEN-07, GEN-10, SOCIO-05, SOCIO-06, GEN-06, CI-01, TES-04, GEN-16, SAFE-07,
INV-060	Margo MacKinnon	20181203-5141	GEN-03, GEN-04, GEN-15, GEN-07, GEN-10, SOCIO-05, SOCIO-06, GEN-06, CI-01, TES-04, GEN-16, SAFE-07
INV-061	Martha Saavendra	20181203-5143	GEN-03, GEN-04, GEN-15, GEN-10, GEN-07, SOCIO-05, SOCIO-06, GEN-06, CI-01, TES-04, GEN-16, SAFE-07
INV-062	Laura Baguio	20181203-5145	GEN-03, GEN-04, GEN-15, GEN-07, GEN-10, SOCIO-05, SOCIO-06, GEN-06, CI-01, TES-04, GEN-16, SAFE-07
INV-063	Crystal Wilson	20181203-5146	GEN-03, GEN-04, GEN-15, GEN-07, GEN-10, SOCIO-05, SOCIO-06, GEN-06, CI-01, TES-04, GEN-16, SAFE-07
INV-064	John D'Angelo	20181203-5147	GEN-03, GEN-04, GEN-15, GEN-07, GEN-10, SOCIO-05, SOCIO-06, GEN-06, CI-01, TES-04, GEN-16, SAFE-07, AQU-01
INV-065	Letty Roerig	20181203-5150	GEN-03, GEN-04, GEN-15, GEN-07, GEN-10, SOCIO-05, SOCIO-06, GEN-06, CI-01, TES-04, GEN-16, SAFE-07, GEN-08, CLIM-01, GEN-17
INV-066	Danielle Swopes	20181203-5154	GEN-03, GEN-04, GEN-15, GEN-07, GEN-10, SOCIO-05, SOCIO-06, GEN-06, CI-01, TES-04, GEN-16, SAFE-07
INV-067	Michele Gardner	20181203-5155	GEN-03, GEN-04, GEN-15, GEN-07, GEN-10, SOCIO-05, SOCIO-06, GEN-06, CI-01, TES-04, GEN-16, SAFE-07

Letter Code	<b>Commenter Name/Affiliation</b>	Accession Number	Comment Code(s)
INV-068	Amy Cummins	20181203-5158	GEN-03, GEN-04, GEN-15, GEN-07, GEN-10, SOCIO-05, SOCIO-06, GEN-06, CI-01, TES-04, GEN-16, SAFE-07, SAFE-03
INV-069	Bradley Willis	20181203-5161	GEN-03, GEN-04, GEN-15, GEN-07, GEN-10, SOCIO-05, SOCIO-06, GEN-06, CI-01, TES-04, GEN-16, SAFE-07
INV-070	Herbert Montalvo	20181203-5195	GEN-03, GEN-04, GEN-15, GEN-07, GEN-10, SOCIO-05, SOCIO-06, GEN-06, CI-01, TES-04, GEN-16, SAFE-07
INV-071	Rebecca Wittenburg	20181203-5197	GEN-03, GEN-04, GEN-15, GEN-07, GEN-10, SOCIO-05, SOCIO-06, GEN-06, CI-01, TES-04, GEN-16, SAFE-07
INV-072	Kent Wittenburg	20181203-5200	GEN-03, GEN-04, GEN-15, GEN-07, GEN-10, SOCIO-05, SOCIO-06, GEN-06, CI-01, TES-04, GEN-16, SAFE-07
INV-073	Glenn Boward	20181203-5203	GEN-06
INV-074	Jean Mendoza	20181203-5210	GEN-03, GEN-04, GEN-15, GEN-07, GEN-10, SOCIO-05, SOCIO-06, GEN-06, CI-01, TES-04, GEN-16, SAFE-07
INV-075	Sandra Stark	20181203-5211	GEN-03, GEN-04, GEN-15, GEN-07, GEN-10, SOCIO-05, SOCIO-06, GEN-06, CI-01, TES-04, GEN-16, SAFE-07
INV-076	Mia Trevino	20181203-5213	GEN-03, GEN-04, GEN-15, GEN-07, GEN-10, SOCIO-05, SOCIO-06, GEN-06, CI-01, TES-04, GEN-16, SAFE-07
INV-077	Carmen Grammer	20181203-5215	GEN-03, GEN-04, GEN-15, GEN-07, GEN-10, SOCIO-05, SOCIO-06, GEN-06, CI-01, TES-04, GEN-16, SAFE-07
INV-078	Mary E. Hollmann	20181203-5220	GEN-03, GEN-04, GEN-15, GEN-07, GEN-10, SOCIO-05, SOCIO-06, GEN-06, CI-01, TES-04, GEN-16, SAFE-07
INV-079	Larry Hollmann	20181203-5223	GEN-03, GEN-04, GEN-15, GEN-07, GEN-10, SOCIO-05, SOCIO-06, GEN-06, CI-01, TES-04, GEN-16, SAFE-07
INV-080	Rebelah Gomez	20181203-5225	GEN-03, GEN-04, GEN-15, GEN-07, GEN-10, SOCIO-05, SOCIO-06, GEN-06, CI-01, TES-04, GEN-16, SAFE-07, AIR-01
INV-081	Karen Boward	20181203-5228	GEN-03, GEN-04, GEN-15, GEN-07, GEN-10, SOCIO-05, SOCIO-06, GEN-06, CI-01, TES-04, GEN-16, SAFE-07
INV-082	LaNell Gerlach	20181203-5229	GEN-03, GEN-04, GEN-15, GEN-07, GEN-10, SOCIO-05, SOCIO-06, GEN-06, CI-01, TES-04, GEN-16, SAFE-07
INV-083	Mary Angela Branch	20181203-5231	GEN-11, SAFE-08, GEN-03, GEN-05, AIR-02, AQU-03, AQU-04, CLIM-01, SURF-01, SURF-02, TES-01, AQU-05, GEN-07, SOCIO-06, GEN-10, GEN-06, CI-01, TES-04
INV-084	Danny Wilson	20181203-5240	GEN-11, SAFE-08, GEN-03, GEN-05, AIR-02, AQU-03, AQU-04, CLIM-01, SURF-01, SURF-02, AQU-05, TES-01, GEN-07, SOCIO-06, GEN-10, GEN-06, CI-01, TES-04

Letter Code	<b>Commenter Name/Affiliation</b>	Accession Number	Comment Code(s)
INV-085	Robert Severson	20181203-5255	GEN-03, CLIM-01, GEN-08
INV-086	Marta Pena	20181203-5257	GEN-03, GEN-04, GEN-15, GEN-07, GEN-10, SOCIO-05, SOCIO-06, GEN-06, CI-01, TES-04, GEN-16, SAFE-07, GEN-11, AIR-01, CLIM-01
INV-087	Diane Teter	20181203-5263	GEN-11, SAFE-08, GEN-03, GEN-05, AIR-02, AQU-03, AQU-04, CLIM-01, SURF-01, SURF-02, TES-01, AQU-05, GEN-07, SOCIO-06, GEN-10, GEN-06, CI-01, TES-04
INV-088	Edna Goette	20181203-5264	GEN-03, GEN-04, GEN-15, GEN-07, GEN-10, SOCIO-05, SOCIO-06, GEN-06, CI-01, TES-04, GEN-16, SAFE-07
INV-089	Henry Goette	20181203-5282	GEN-03, GEN-04, GEN-15, GEN-07, GEN-10, SOCIO-05, SOCIO-06, GEN-06, CI-01, TES-04, GEN-16, SAFE-07
INV-090	Patrick Anderson	20181204-5019	GEN-06, GEN-05, GEN-07, TES-04, GEN-05, GEN-19, GEN-16, SAFE-09, GEN-04, SAFE-07
INV-091	Kenneth Teague	20181204-5049	AQU-06, GEN-20, WET-04, ALTS-02, ALTS-03, AQU-07, AQU-08, VEG-02, WET-05, WET-02, WET-06
INV-092	Julie Edelstein	20181210-0044	AIR-01, SAFE-03, SAFE-06, SAFE-10, WILD-01, SOCIO-06, SOCIO-01
INV-093	Tom A Sagona	20181210-5003	CLIM-01, GEN-03
INV-094	Sarah S Merrill	20181212-5179	GEN-04, GEN-28, WET-02, WET-08, SAFE-13, NOISE-01, SAFE-10, SAFE-14, SAFE-15, SAFE-16, SAFE-17, CLIM-01, GEN-09, SAFE-12, CULT-01, TES-05, VEG-01, WET-08, GEN-06, TES-14, TES-04, WET-09, CLIM-05, SOCIO-03, GEN-08, GEN-03, SOCIO-17, SOCIO-01
INV-095	Bill Holt, et al.	20181217-0013	GEN-03, GEN-11, GEN-09
INV-096	Teresa Saldivar	20181217-5023	GEN-03, TES-01, AQU-09, GW-01, SURF-01
INV-097	Jim Chapman	20181217-5038	GEN-03, GEN-04, GEN-15, GEN-07, GEN-10, SOCIO-05, SOCIO-06, GEN-06, CI-01, TES-04, GEN-16, SAFE-07
INV-098	Christopher Basaldu	20181217-5062	CLIM-01, VIS-01, CULT-03, GEN-43, GEN-03, GEN-04, GEN-15, GEN-07, GEN-10, SOCIO-05, SOCIO-06, GEN-06, CI-01, TES-04, GEN-16, SAFE-07
INV-099	Laurel Steinberg	20181217-5071	REC-01, GEN-09, SOCIO-01, GEN-10, GEN-03, GEN-04, GEN-15, GEN-07, GEN-10, SOCIO-05, SOCIO-06, GEN-06, CI-01, TES-04, GEN-16, SAFE-07
INV-100	Karen Saunders	20181217-5073	GEN-03, GEN-04, GEN-15, GEN-07, GEN-10, SOCIO-05, SOCIO-06, GEN-06, CI-01, TES-04, GEN-16, SAFE-07

Letter Code	<b>Commenter Name/Affiliation</b>	Accession Number	<b>Comment Code</b> (s)
INV-101	Janie Martinez	20181217-5074	GEN-03, GEN-04, GEN-15, GEN-07, GEN-10, SOCIO-05, SOCIO-06, GEN-06, CI-01, TES-04, GEN-16, SAFE-07
INV-102	Bebe Jowell	20181217-5078	SOCIO-03, AIR-02, GEN-03, GEN-04, GEN-15, GEN-07, GEN-10, SOCIO-05, SOCIO-06, GEN-06, CI-01, TES-04, GEN-16, SAFE-07
INV-103	Claudia Montemayor	20181217-5080	SOCIO-03, AIR-02, GEN-03, GEN-04, GEN-15, GEN-07, GEN-10, SOCIO-05, SOCIO-06, GEN-06, CI-01, TES-04, GEN-16, SAFE-07
INV-104	Bob Radnik	20181217-5081	CLIM-01, GEN-03, GEN-04, GEN-15, GEN-07, GEN-10, SOCIO-05, SOCIO-06, GEN-06, CI-01, TES-04, GEN-16, SAFE-07
INV-105	Albert Cantua	20181217-5082	GEN-03, GEN-04, GEN-15, GEN-07, GEN-10, SOCIO-05, SOCIO-06, GEN-06, CI-01, TES-04, GEN-16, SAFE-07
INV-106	Bebe Jowell	20181217-5083	SOCIO-03, AIR-02, GEN-03, GEN-04, GEN-15, GEN-07, GEN-10, SOCIO-05, SOCIO-06, GEN-06, CI-01, TES-04, GEN-16, SAFE-07
INV-107	Christina Patino Houle	20181217-5085	GEN-03, GEN-04, GEN-15, GEN-07, GEN-10, SOCIO-05, SOCIO-06, GEN-06, CI-01, TES-04, GEN-16, SAFE-07
INV-108	Rob Gardner	20181217-5087	GEN-03, GEN-04, GEN-15, GEN-07, GEN-10, SOCIO-05, SOCIO-06, GEN-06, CI-01, TES-04, GEN-16, SAFE-07
INV-109	Sandra Gonzalez	20181217-5088	GEN-03, GEN-04, GEN-15, GEN-07, GEN-10, SOCIO-05, SOCIO-06, CI-01, GEN-06, TES-04, GEN-16, SAFE-07
INV-110	Mary Elizabeth Hollmann	20181217-5089	GEN-03, GEN-04, GEN-15, GEN-07, GEN-10, SOCIO-05, SOCIO-06, CI-01, GEN-06, TES-04, GEN-16, SAFE-07
INV-111	Alan Diaz	20181217-5090	GEN-03, GEN-04, GEN-15, GEN-07, GEN-10, SOCIO-05, SOCIO-06, CI-01, GEN-06, TES-04, GEN-16, SAFE-07, SOCIO-01
INV-112	Jose Sanchez	20181217-5092	GEN-03, GEN-04, GEN-15, GEN-07, GEN-10, SOCIO-05, SOCIO-06, GEN-06, CI-01, GEN-16, SAFE-07, CULT-04
INV-113	Lucinda Wierenga	20181217-5101	GEN-03, GEN-04, GEN-15, GEN-07, GEN-10, SOCIO-05, SOCIO-06, GEN-06, CI-01, GEN-16, SAFE-07, CULT-04, SOCIO-01
INV-114	Nancy Patterson	20181217-5102	GEN-03, GEN-04, GEN-15, GEN-07, GEN-10, SOCIO-05, SOCIO-06, GEN-06, CI-01, GEN-16, SAFE-07, CULT-04

Letter Code	<b>Commenter Name/Affiliation</b>	Accession Number	Comment Code(s)
INV-115	Griff Mangan	20181217-5104	GEN-03, GEN-04, GEN-15, GEN-07, GEN-10, SOCIO-05, SOCIO-06, GEN-06, CI-01, GEN-16, SAFE-07, CULT-04, GEN-21, AIR-01
INV-116	Volker Imschweiler	20181217-5105	GEN-03, GEN-04, GEN-15, GEN-07, GEN-10, SOCIO-05, SOCIO-06, GEN-06, CI-01, GEN-16, SAFE-07, CULT-04, CULT-01
INV-117	Connie Lopez	20181217-5106	GEN-03, GEN-04, GEN-15, GEN-07, GEN-10, SOCIO-05, SOCIO-06, GEN-06, CI-01, GEN-16, SAFE-07, CULT-04
INV-118	Alison Kirsch	20181217-5108	GEN-03, GEN-04, GEN-15, GEN-07, GEN-10, SOCIO-05, SOCIO-06, GEN-06, CI-01, GEN-16, SAFE-07, CULT-04
INV-119	Jesus Medina	20181217-5110	GEN-03, GEN-04, GEN-15, GEN-07, GEN-10, SOCIO-06, SOCIO-05, GEN-06, CI-01, GEN-16, SAFE-07, CULT-04
INV-120	Virginia Gelinea	20181217-5112	GEN-03, GEN-04, GEN-15, GEN-07, GEN-10, SOCIO-05, SOCIO-06, GEN-06, CI-01, GEN-16, SAFE-07, CULT-04
INV-121	Jim Mehis	20181217-5124	GEN-03, GEN-04, GEN-15, GEN-07, GEN-10, SOCIO-05, SOCIO-06, CI-01, GEN-06, GEN-16, SAFE-07, CULT-04, AIR-02
INV-122	Heather Ramon	20181217-5125	GEN-03, GEN-04, GEN-15, GEN-07, GEN-10, SOCIO-05, SOCIO-06, GEN-06, CI-01, GEN-16, SAFE-07, CULT-04
INV-123	Walter Kittelberger	20181217-5128	GEN-03, GEN-04, GEN-15, GEN-07, GEN-10, SOCIO-05, SOCIO-06, GEN-06, CI-01, GEN-16, SAFE-07, CULT-04
INV-124	MJ Shelton	20181217-5130	GEN-03, GEN-04, GEN-15, GEN-07, GEN-10, SOCIO-05, SOCIO-06, GEN-06, GEN-16, CI-01, CULT-04, SAFE-07, SOCIO-01
INV-125	Mary Shelton	20181217-5133	WILD-02, GEN-04, GEN-03, GEN-15, GEN-07, GEN-10, SOCIO-05, SOCIO-06, CI-01, GEN-06, GEN-16, SAFE-07, CULT-04
INV-126	Roger Barrus	20181217-5136	GEN-03, GEN-04, GEN-15, GEN-10, GEN-07, SOCIO-05, SOCIO-06, GEN-06, CI-01, GEN-16, SAFE-07, CULT-04
INV-127	Christian Barajas	20181217-5137	GEN-03, GEN-04, GEN-15, GEN-07, GEN-10, SOCIO-05, SOCIO-06, GEN-06, CI-01, GEN-16, SAFE-07, CULT-04
INV-128	Javier Martinez	20181217-5140	GEN-03, GEN-04, GEN-15, GEN-07, SOCIO-05, SOCIO-06, GEN-10, GEN-06, CI-01, SAFE-07, GEN-16, CULT-04
INV-129	Terrence Garrett	20181217-5194	GEN-03, GEN-04, GEN-15, GEN-07, GEN-10, SOCIO-05, SOCIO-06, GEN-06, CI-01, GEN-16, SAFE-07, CULT-04

Letter Code	<b>Commenter Name/Affiliation</b>	Accession Number	Comment Code(s)
INV-130	Tim Speece	20181217-5197	GEN-03, GEN-04, GEN-15, GEN-07, GEN-10, SOCIO-05, SOCIO-06, GEN-06, CI-01, GEN-16, SAFE-07, CULT-04
INV-131	Nohemi Benitez	20181217-5200	GEN-03, GEN-04, GEN-15, GEN-07, GEN-10, SOCIO-05, SOCIO-06, GEN-06, CI-01, GEN-16, SAFE-07, CULT-04, AIR-01
INV-132	Martha Estes	20181217-5203	GEN-03, GEN-04, GEN-15, GEN-07, GEN-10, SOCIO-05, SOCIO-06, GEN-06, CI-01, GEN-16, SAFE-07, CULT-04
INV-133	Rosemary Hendricks	20181217-5205	GEN-03, GEN-04, GEN-15, GEN-07, GEN-10, SOCIO-05, SOCIO-06, GEN-06, CI-01, GEN-16, SAFE-07, CULT-04
INV-134	Mary Branch	20181217-5206	GEN-11, SAFE-08, GEN-03, GEN-05, AIR-02, AQU-03, AQU-04, CLIM-01, SURF-01, SURF-02, TES-01, AQU-05, GEN-07, SOCIO-06, GEN-10, GEN-06, CI-01, TES-04, SOCIO-03, GEN-09, SOCIO-01, GEN-04, GEN-07, GEN-15, SOCIO-05, GEN-16, SAFE-07, WET-02
INV-135	Elke Baitis	20181217-5208	CULT-04, GEN-10, SOCIO-05, CI-01
INV-136	Cindy Spoon	20181217-5210	GEN-03, GEN-04, GEN-15, GEN-07, GEN-10, SOCIO-05, SOCIO-06, GEN-06, CI-01, GEN-16, SAFE-07, CULT-04
INV-137	Edward McBride	20181217-5211	GEN-11, AIR-01, SAFE-06, SAFE-03, GEN-03, GEN-04, GEN-15, GEN-07, GEN-10, SOCIO-05, SOCIO-06, GEN-06, CI-01, GEN-16, SAFE-07, CULT-04
INV-138	Victoria Scharen	20181217-5212	GEN-08, GEN-03, GEN-04, GEN-07, GEN-15, GEN-10, SOCIO-05, SOCIO-06, GEN-06, CI-01, GEN-16, SAFE-07, CULT-04
INV-139	Gail Tschirhart	20181217-5213	AIR-02, SAFE-03, GEN-03, GEN-04, GEN-15, GEN-07, GEN-10, SOCIO-05, SOCIO-06, GEN-06, CI-01, GEN-16, SAFE-07, CULT-04
INV-140	Dianne Johnson	20181217-5214	AIR-01, AQU-09, SOCIO-02, GEN-03, GEN-04, GEN-15, GEN-07, GEN-10, SOCIO-05, SOCIO-06, GEN-06, CI-01, GEN-16, SAFE-07, CULT-04
INV-141	Glen Boward	20181217-5215	GEN-03, GEN-04, GEN-15, GEN-07, SOCIO-05, GEN-10, GEN-06, SOCIO-06, CI-01, GEN-16, SAFE-07, CULT-04
INV-142	Sally Nold	20181217-5217	GEN-03, GEN-04, GEN-15, GEN-07, GEN-10, SOCIO-06, SOCIO-05, GEN-06, CI-01, GEN-16, SAFE-07, CULT-04

Letter Code	<b>Commenter Name/Affiliation</b>	Accession Number	Comment Code(s)
INV-143	Karen Boward	20181217-5224	GEN-04, GEN-05, GEN-15, GEN-07, VEG-01, WET-02, AQU-01, WET-01, WILD-03, TES-15, TES-04, GEN-16, WILD-04, GEN-22, GEN-10, SOCIO-05, WILD-05, SOCIO-07, SOCIO-08, SOCIO-06, SOCIO-09, SOCIO-10, SOCIO-11, SOCIO-12, CLIM-01, AIR-01, SAFE-09, SAFE-07, CI-02, CI-03, CULT-03, CULT-04, CULT-05, CULT-06, GEN-23, WET-07, SAFE-11, GEN-03, GEN-07, GEN-15, GEN-06, CI-01
INV-144	Michael Turner	20181217-5231	GEN-03, GEN-04, GEN-15, GEN-07, GEN-10, SOCIO-05, SOCIO-06, GEN-06, CI-01, GEN-16, SAFE-07, CULT-04
INV-145	Elizabeth Watts	20181217-5233	GEN-03, GEN-04, GEN-15, GEN-07, SOCIO-05, GEN-10, SOCIO-06, GEN-06, CI-01, GEN-16, SAFE-07, CULT-04
INV-146	Maria M Galasso	20181217-5267	SAFE-07, GEN-15, GEN-06, WET-02, GEN-10, GEN-11, SOCIO-06, GEN-23, GEN-03
INV-147	Patrick Anderson	20181217-5306	GEN-04, GEN-05, GEN-15, GEN-03, GEN-22, TES-04, GEN-19, SAFE-09, GEN-10, SOCIO-05, SOCIO-07, SOCIO-08, SOCIO-13, SOCIO-14, CLIM-01, GEN-17, WILD-04, GEN-16, WILD-03, WET-02, TES-05, SAFE-07, AIR-03, AIR-01, CI-01, CULT-04
INV-148	William E Kenon, JR	20181217-5355	SOCIO-02, SOCIO-06, SOCIO-01, AIR-01, SOCIO-15
INV-149	Alma Gloria Leal	20181217-5374	GEN-03, WILD-04
INV-150	Elizabeth Grimsley	20181219-0008	GEN-08, GEN-03, GEN-09, GEN-11, CLIM-01
INV-151	Tammy Scott	20181219-0008	GEN-03, GEN-11, GEN-09, CLIM-01
INV-152	Kathryn Samec	20181219-0008	GEN-08, GEN-03, GEN-11, GEN-09, CLIM-01
INV-153	Cheryl Morris	20181219-0008	GEN-03, GEN-11, GEN-09, CLIM-01
INV-154	Teran Hughes	20181219-0008	GEN-03, GEN-11, GEN-09, CLIM-01
INV-155	Frank Dufour	20181219-0008	GEN-03, GEN-11, GEN-09, CLIM-01
INV-156	Harold Albers	20181219-0008	GEN-03, GEN-11, GEN-09, CLIM-01
INV-157	Lauren Danford	20181219-0008	GEN-03, GEN-11, GEN-09, CLIM-01
INV-158	Lynda Bingaman	20181219-0008	GEN-03, GEN-11, GEN-09, CLIM-01
INV-159	Nettie Standiford	20181219-0008	GEN-03, GEN-11, GEN-09, CLIM-01
INV-160	Rochelle Brackman	20181219-0008	GEN-03, GEN-11, GEN-09, CLIM-01
INV-161	Mary Cato	20181219-0008	GEN-03, GEN-11, GEN-09, CLIM-01
INV-162	Natalie Martens	20181219-0008	GEN-03, GEN-11, GEN-09, CLIM-01
INV-163	Zeoma Olsewski	20181219-0008	GEN-08, GEN-03, GEN-11, GEN-09CLIM-01

INV-164         Samuel Boazman         20181219-0008         GEN-03. GEN-11, GEN-09, CLIM-01           INV-165         Denis Tidrick         20181219-0008         GEN-03, GEN-11, GEN-09, CLIM-01           INV-166         Eleasor Raybold         20181219-0008         GEN-03, GEN-11, GEN-09, CLIM-01           INV-167         Laura Codina         20181219-0008         GEN-03, GEN-11, GEN-09, CLIM-01           INV-168         Karen Hill         20181219-0008         GEN-03, GEN-11, GEN-09, CLIM-01           INV-170         Frances Morgan         20181219-0008         GEN-03, GEN-11, GEN-09, CLIM-01           INV-171         Kathryn Cain         20181219-0008         GEN-03, GEN-11, GEN-09, CLIM-01           INV-172         Roberto Alverado         20181219-0008         GEN-03, GEN-11, GEN-09, CLIM-01           INV-174         Anna George         20181219-0008         GEN-03, GEN-11, GEN-09, CLIM-01           INV-175         Suzanne Taylor         20181219-0009         GEN-03, GEN-11, GEN-09, CLIM-01           INV-175         Suzanne Taylor         20181219-0009         GEN-03, GEN-11, GEN-09, CLIM-01           INV-177         Cardynn Snyder         20181219-0009         GEN-03, GEN-11, GEN-09, CLIM-01           INV-178         Karen Ricks         20181219-0009         GEN-03, GEN-11, GEN-09, CLIM-01           INV-178	Letter Code	<b>Commenter Name/Affiliation</b>	Accession Number	Comment Code(s)
INV-166         Eleanor Raybold         20181219-0008         GEN-03, GEN-11, GEN-09, CLIM-01           INV-167         Laura Codina         20181219-0008         GEN-03, GEN-11, GEN-09, CLIM-01           INV-168         Karen Hill         20181219-0008         GEN-03, GEN-11, GEN-09, CLIM-01           INV-170         Frances Morgan         20181219-0008         GEN-03, GEN-11, GEN-09, CLIM-01           INV-171         Kuthryn Cain         20181219-0008         GEN-03, GEN-11, GEN-09, CLIM-01           INV-172         Roberto Alverado         20181219-0008         GEN-03, GEN-11, GEN-09, CLIM-01           INV-173         Stuat Crane         20181219-0008         GEN-03, GEN-11, GEN-09, CLIM-01           INV-174         Anna George         20181219-0009         GEN-03, GEN-11, GEN-09, CLIM-01           INV-175         Suzanne Taylor         20181219-0009         GEN-03, GEN-11, GEN-09, CLIM-01           INV-175         Catherine Davis         20181219-0009         GEN-03, GEN-11, GEN-09, CLIM-01           INV-176         Catherine Davis         20181219-0009         GEN-03, GEN-11, GEN-09, CLIM-01           INV-178         Karen Ricks         20181219-0009         GEN-03, GEN-11, GEN-09, CLIM-01           INV-178         Karen Ricks         20181219-0009         GEN-03, GEN-11, GEN-09, CLIM-01           INV-181 <td>INV-164</td> <td>Samuel Boazman</td> <td>20181219-0008</td> <td>GEN-03, GEN-11, GEN-09, CLIM-01</td>	INV-164	Samuel Boazman	20181219-0008	GEN-03, GEN-11, GEN-09, CLIM-01
INV-167         Laura Codina         20181219-0008         GEN-03, GEN-11, GEN-09, CLIM-01           INV-168         Karen Hill         20181219-0008         GEN-03, GEN-11, GEN-09, CLIM-01           INV-169         Shelly Dunham         20181219-0008         GEN-03, GEN-11, GEN-09, CLIM-01           INV-170         Frances Morgan         20181219-0008         GEN-03, GEN-11, GEN-09, CLIM-01           INV-171         Kathryn Cain         20181219-0008         GEN-03, GEN-11, GEN-09, CLIM-01           INV-172         Roberto Alverado         20181219-0008         GEN-03, GEN-11, GEN-09, CLIM-01           INV-173         Stuart Crane         20181219-0008         GEN-03, GEN-11, GEN-09, CLIM-01           INV-174         Anna George         20181219-0009         GEN-03, GEN-11, GEN-09, CLIM-01           INV-175         Suzanne Taylor         20181219-0009         GEN-03, GEN-11, GEN-09, CLIM-01           INV-176         Catherine Davis         20181219-0009         GEN-03, GEN-11, GEN-09, CLIM-01           INV-178         Karen Ricks         20181219-0009         GEN-03, GEN-11, GEN-09, CLIM-01           INV-178         Karen Ricks         20181219-0009         GEN-03, GEN-11, GEN-09, CLIM-01           INV-179         Zeb Hanley         20181219-0009         GEN-03, GEN-11, GEN-09, CLIM-01           INV-181	INV-165	Denis Tidrick	20181219-0008	GEN-03, GEN-11, GEN-09, CLIM-01
INV-168         Karen Hill         20181219-0008         GEN-03, GEN-11, GEN-09, CLIM-01           INV-169         Shelly Dunham         20181219-0008         GEN-03, GEN-11, GEN-09, CLIM-01           INV-170         Frances Morgan         20181219-0008         GEN-03, GEN-11, GEN-09, CLIM-01           INV-171         Kathryn Cain         20181219-0008         GEN-03, GEN-11, GEN-09, CLIM-01           INV-172         Roberto Alverado         20181219-0008         GEN-03, GEN-11, GEN-09, CLIM-01           INV-173         Stuart Crane         20181219-0008         GEN-03, GEN-11, GEN-09, CLIM-01           INV-174         Anna George         20181219-0009         GEN-03, GEN-11, GEN-09, CLIM-01           INV-175         Stuarne Taylor         20181219-0009         GEN-03, GEN-11, GEN-09, CLIM-01           INV-176         Catherine Davis         20181219-0009         GEN-03, GEN-11, GEN-09, CLIM-01           INV-177         Carolynn Snyder         20181219-0009         GEN-03, GEN-11, GEN-09, CLIM-01           INV-178         Karen Ricks         20181219-0009         GEN-03, GEN-11, GEN-09, CLIM-01           INV-180         Kim Sanders George         20181219-0009         GEN-03, GEN-11, GEN-09, CLIM-01           INV-181         Wanda Kirkpatrick         20181219-0009         GEN-03, GEN-11, GEN-09, CLIM-01 <td< td=""><td>INV-166</td><td>Eleanor Raybold</td><td>20181219-0008</td><td>GEN-03, GEN-11, GEN-09, CLIM-01</td></td<>	INV-166	Eleanor Raybold	20181219-0008	GEN-03, GEN-11, GEN-09, CLIM-01
INV-169         Shelly Dunham         20181219-0008         GEN-03, GEN-11, GEN-09, CLIM-01           INV-170         Frances Morgan         20181219-0008         GEN-03, GEN-11, GEN-09, CLIM-01           INV-171         Kathryn Cain         20181219-0008         GEN-03, GEN-11, GEN-09, CLIM-01           INV-172         Roberto Alverado         20181219-0008         GEN-03, GEN-11, GEN-09, CLIM-01           INV-173         Stuart Crane         20181219-0008         GEN-03, GEN-11, GEN-09, CLIM-01           INV-174         Anna George         20181219-0009         GEN-03, GEN-11, GEN-09, CLIM-01           INV-175         Suzanne Taylor         20181219-0009         GEN-03, GEN-11, GEN-09, CLIM-01           INV-176         Catherine Davis         20181219-0009         GEN-03, GEN-11, GEN-09, CLIM-01           INV-176         Catherine Davis         20181219-0009         GEN-03, GEN-11, GEN-09, CLIM-01           INV-178         Karen Ricks         20181219-0009         GEN-03, GEN-11, GEN-09, CLIM-01           INV-179         Zeb Hanley         20181219-0009         GEN-03, GEN-11, GEN-09, CLIM-01           INV-179         Zeb Hanley         20181219-0009         GEN-03, GEN-11, GEN-09, CLIM-01           INV-180         Kim Sanders George         20181219-0009         GEN-03, GEN-11, GEN-09, CLIM-01           INV-18	INV-167	Laura Codina	20181219-0008	GEN-03, GEN-11, GEN-09, CLIM-01
INV-170         Frances Morgan         20181219-0008         GEN-08, GEN-03, GEN-11, GEN-09, CLIM-01           INV-171         Kathryn Cain         20181219-0008         GEN-03, GEN-11, GEN-09, CLIM-01           INV-172         Roberto Alverado         20181219-0008         GEN-03, GEN-11, GEN-09, CLIM-01           INV-173         Stuart Crane         20181219-0008         GEN-03, GEN-11, GEN-09, CLIM-01           INV-174         Anna George         20181219-0008         GEN-03, GEN-11, GEN-09, CLIM-01           INV-175         Suzame Taylor         20181219-0009         GEN-03, GEN-11, GEN-09, CLIM-01           INV-176         Catherine Davis         20181219-0009         GEN-03, GEN-11, GEN-09, CLIM-01           INV-177         Carolym Snyder         20181219-0009         GEN-03, GEN-11, GEN-09, CLIM-01           INV-179         Zeb Hanley         20181219-0009         GEN-03, GEN-11, GEN-09, CLIM-01           INV-180         Kim Sanders George         20181219-0009         GEN-03, GEN-11, GEN-09, CLIM-01           INV-181         Wanda Kirkpatrick         20181219-0009         GEN-03, GEN-11, GEN-09, CLIM-01           INV-184         Ferray White         20181219-0009         GEN-03, GEN-11, GEN-09, CLIM-01           INV-183         Herman Rhein         20181219-0009         GEN-03, GEN-11, GEN-09, CLIM-01	INV-168	Karen Hill	20181219-0008	GEN-03, GEN-11, GEN-09, CLIM-01
INV-171         Kathryn Cain         20181219-0008         GEN-03, GEN-11, GEN-09, CLIM-01           INV-172         Roberto Alverado         20181219-0008         GEN-03, GEN-11, GEN-09, CLIM-01           INV-173         Stuart Crane         20181219-0008         GEN-03, GEN-11, GEN-09, CLIM-01           INV-174         Anna George         20181219-0008         GEN-03, GEN-11, GEN-09, CLIM-01           INV-175         Suzanne Taylor         20181219-0009         GEN-03, GEN-11, GEN-09, CLIM-01           INV-176         Catherine Davis         20181219-0009         GEN-03, GEN-11, GEN-09, CLIM-01           INV-177         Carolynn Snyder         20181219-0009         GEN-03, GEN-11, GEN-09, CLIM-01           INV-178         Karen Ricks         20181219-0009         GEN-03, GEN-11, GEN-09, CLIM-01           INV-179         Zeb Hanley         20181219-0009         GEN-03, GEN-11, GEN-09, CLIM-01           INV-180         Kim Sanders George         20181219-0009         GEN-03, GEN-11, GEN-09, CLIM-01           INV-181         Wanda Kirkpatrick         20181219-0009         GEN-03, GEN-11, GEN-09, CLIM-01           INV-182         Kerry White         20181219-0009         GEN-03, GEN-11, GEN-09, CLIM-01           INV-183         Herman Rhein         20181219-0009         GEN-03, GEN-11, GEN-09, CLIM-01           INV	INV-169	Shelly Dunham	20181219-0008	GEN-03, GEN-11, GEN-09, CLIM-01
INV-172         Roberto Alverado         20181219-0008         GEN-03, GEN-11, GEN-09, CLIM-01           INV-173         Stuart Crane         20181219-0008         GEN-03, GEN-11, GEN-09, CLIM-01           INV-174         Anna George         20181219-0008         AEN-01, GEN-09, CLIM-01           INV-175         Suzanne Taylor         20181219-0009         GEN-03, GEN-11, GEN-09, CLIM-01           INV-176         Catherine Davis         20181219-0009         GEN-03, GEN-11, GEN-09, CLIM-01           INV-177         Carolynn Snyder         20181219-0009         GEN-03, GEN-11, GEN-09, CLIM-01           INV-177         Carolynn Snyder         20181219-0009         GEN-03, GEN-11, GEN-09, CLIM-01           INV-178         Karen Ricks         20181219-0009         GEN-03, GEN-11, GEN-09, CLIM-01           INV-179         Zeb Hanley         20181219-0009         GEN-03, GEN-11, GEN-09, CLIM-01           INV-180         Kim Sanders George         20181219-0009         GEN-03, GEN-11, GEN-09, CLIM-01           INV-181         Wanda Kirkpatrick         20181219-0009         GEN-03, GEN-11, GEN-09, CLIM-01           INV-182         Kerry White         20181219-0009         GEN-03, GEN-11, GEN-09, CLIM-01           INV-183         Herman Rhein         20181219-0009         GEN-03, GEN-11, GEN-09, CLIM-01           INV-184<	INV-170	Frances Morgan	20181219-0008	GEN-08, GEN-03, GEN-11, GEN-09, CLIM-01
INV-173         Stuart Crane         20181219-0008         GEN-03, GEN-11, GEN-09, CLIM-01           INV-174         Anna George         20181219-0008         AIR-01, GEN-03, GEN-11, GEN-09, CLIM-01           INV-175         Suzanne Taylor         20181219-0009         GEN-03, GEN-11, GEN-09, CLIM-01           INV-176         Catherine Davis         20181219-0009         GEN-03, GEN-11, GEN-09, CLIM-01           INV-177         Carolynn Snyder         20181219-0009         GEN-03, GEN-11, GEN-09, CLIM-01           INV-177         Karen Ricks         20181219-0009         GEN-03, GEN-11, GEN-09, CLIM-01           INV-179         Zeb Hanley         20181219-0009         GEN-03, GEN-11, GEN-09, CLIM-01           INV-180         Kim Sanders George         20181219-0009         GEN-03, GEN-11, GEN-09, CLIM-01           INV-181         Wanda Kirkpatrick         20181219-0009         GEN-03, GEN-11, GEN-09, CLIM-01           INV-182         Kerry White         20181219-0009         GEN-03, GEN-11, GEN-09, CLIM-01           INV-183         Hørman Rhein         20181219-0009         GEN-03, GEN-11, GEN-09, CLIM-01           INV-184         Terry Ferlet         20181219-0009         GEN-03, GEN-11, GEN-09, CLIM-01           INV-185         Simona Vigil         20181219-0009         GEN-03, GEN-11, GEN-09, CLIM-01 <td< td=""><td>INV-171</td><td>Kathryn Cain</td><td>20181219-0008</td><td>GEN-03, GEN-11, GEN-09, CLIM-01</td></td<>	INV-171	Kathryn Cain	20181219-0008	GEN-03, GEN-11, GEN-09, CLIM-01
INV-174         Anna George         20181219-0008         AIR-01, GEN-03, GEN-11, GEN-09, CLIM-01           INV-175         Suzanne Taylor         20181219-0009         GEN-03, GEN-11, GEN-09, CLIM-01           INV-176         Catherine Davis         20181219-0009         GEN-03, GEN-11, GEN-09, CLIM-01           INV-177         Carolynn Snyder         20181219-0009         GEN-03, GEN-11, GEN-09, CLIM-01           INV-178         Karen Ricks         20181219-0009         GEN-03, GEN-11, GEN-09, CLIM-01           INV-179         Zeb Hanley         20181219-0009         GEN-03, GEN-11, GEN-09, CLIM-01           INV-180         Kim Sanders George         20181219-0009         GEN-03, GEN-11, GEN-09, CLIM-01           INV-181         Wanda Kirkpatrick         20181219-0009         GEN-03, GEN-11, GEN-09, CLIM-01           INV-182         Kerry White         20181219-0009         GEN-03, GEN-11, GEN-09, CLIM-01           INV-183         Herman Rhein         20181219-0009         GEN-03, GEN-11, GEN-09, CLM-01           INV-184         Terry Ferlet         20181219-0009         GEN-03, GEN-11, GEN-09, CLM-01           INV-185         Simona Vigil         20181219-0009         GEN-03, GEN-11, GEN-09, CLM-01           INV-185         Dimense         20181219-0009         GEN-03, GEN-11, GEN-09, CLM-01           INV-186<	INV-172	Roberto Alverado	20181219-0008	GEN-03, GEN-11, GEN-09, CLIM-01
INV-175         Suzanne Taylor         20181219-0009         GEN-03, GEN-11, GEN-09, CLIM-01           INV-176         Catherine Davis         20181219-0009         GEN-03, GEN-11, GEN-09, CLIM-01           INV-177         Carolynn Snyder         20181219-0009         GEN-03, GEN-11, GEN-09, CLIM-01           INV-177         Carolynn Snyder         20181219-0009         GEN-03, GEN-11, GEN-09, CLIM-01           INV-178         Karen Ricks         20181219-0009         GEN-03, GEN-11, GEN-09, CLIM-01           INV-179         Zeb Hanley         20181219-0009         GEN-03, GEN-11, GEN-09, CLIM-01           INV-180         Kim Sanders George         20181219-0009         GEN-03, GEN-11, GEN-09, CLIM-01           INV-181         Wanda Kirkpatrick         20181219-0009         GEN-03, GEN-11, GEN-09, CLIM-01           INV-182         Kerry White         20181219-0009         GEN-03, GEN-11, GEN-09, CLIM-01           INV-183         Herman Rhein         20181219-0009         GEN-03, GEN-11, GEN-09, CLIM-01           INV-184         Terry Ferlet         20181219-0009         GEN-03, GEN-11, GEN-09, CLIM-01           INV-185         Simona Vigil         20181219-0009         GEN-03, GEN-11, GEN-09, CLIM-01           INV-186         Laura Berrios         20181219-0009         GEN-03, GEN-11, GEN-09, CLIM-01           IN	INV-173	Stuart Crane	20181219-0008	GEN-03, GEN-11, GEN-09, CLIM-01
INV-176         Catherine Davis         20181219-0009         GEN-03, GEN-11, GEN-09, CLIM-01           INV-177         Carolynn Snyder         20181219-0009         GEN-03, GEN-11, GEN-09, CLIM-01           INV-178         Karen Ricks         20181219-0009         GEN-03, GEN-11, GEN-09, CLIM-01           INV-179         Zeb Hanley         20181219-0009         GEN-03, GEN-11, GEN-09, CLIM-01           INV-180         Kim Sanders George         20181219-0009         GEN-03, GEN-11, GEN-09, CLIM-01           INV-181         Wanda Kirkpatrick         20181219-0009         GEN-03, GEN-11, GEN-09, CLIM-01           INV-182         Kerry White         20181219-0009         GEN-03, GEN-11, GEN-09, CLIM-01           INV-183         Herman Rhein         20181219-0009         GEN-03, GEN-11, GEN-09, CLIM-01           INV-184         Terry Ferlet         20181219-0009         GEN-03, GEN-11, GEN-09, CLIM-01           INV-185         Simona Vigil         20181219-0009         GEN-03, GEN-11, GEN-09, CLIM-01           INV-185         Simona Vigil         20181219-0009         GEN-03, GEN-11, GEN-09, CLIM-01           INV-186         Laura Berrios         20181219-0009         GEN-03, GEN-11, GEN-09, CLIM-01           INV-187         Derek Eckert         20181219-0009         GEN-03, GEN-11, GEN-09, CLIM-01           INV-188	INV-174	Anna George	20181219-0008	AIR-01, GEN-03, GEN-11, GEN-09, CLIM-01
INV-177         Carolynn Snyder         20181219-0009         GEN-03, GEN-11, GEN-09, CLIM-01           INV-178         Karen Ricks         20181219-0009         GEN-03, GEN-11, GEN-09, CLIM-01           INV-179         Zeb Hanley         20181219-0009         GEN-03, GEN-11, GEN-09, CLIM-01           INV-179         Zeb Hanley         20181219-0009         GEN-03, GEN-11, GEN-09, CLIM-01           INV-180         Kim Sanders George         20181219-0009         GEN-03, GEN-11, GEN-09, CLIM-01           INV-181         Wanda Kirkpatrick         20181219-0009         GEN-03, GEN-11, GEN-09, CLIM-01           INV-182         Kerry White         20181219-0009         GEN-03, GEN-11, GEN-09, CLIM-01           INV-183         Herman Rhein         20181219-0009         GEN-03, GEN-11, GEN-09, CLIM-01           INV-184         Terry Ferlet         20181219-0009         GEN-03, GEN-11, GEN-09, CLIM-01           INV-185         Simona Vigil         20181219-0009         GEN-03, GEN-11, GEN-09, CLIM-01           INV-186         Laura Berrios         20181219-0009         GEN-03, GEN-11, GEN-09, CLIM-01           INV-187         Derek Eckert         20181219-0009         GEN-03, GEN-11, GEN-09, CLIM-01           INV-188         Nika Dunn         20181219-0009         GEN-03, GEN-11, GEN-09, CLIM-01           INV-190	INV-175	Suzanne Taylor	20181219-0009	GEN-03, GEN-11, GEN-09, CLIM-01
INV-178         Karen Ricks         20181219-0009         GEN-03, GEN-11, GEN-09, CLIM-01           INV-179         Zeb Hanley         20181219-0009         GEN-03, GEN-11, GEN-09, CLIM-01           INV-180         Kim Sanders George         20181219-0009         GEN-03, GEN-11, GEN-09, CLIM-01           INV-180         Kim Sanders George         20181219-0009         GEN-03, GEN-11, GEN-09, CLIM-01           INV-181         Wanda Kirkpatrick         20181219-0009         GEN-03, GEN-11, GEN-09, CLIM-01           INV-182         Kerry White         20181219-0009         GEN-03, GEN-11, GEN-09, CLIM-01           INV-183         Herman Rhein         20181219-0009         GEN-03, GEN-11, GEN-09, CLIM-01           INV-184         Terry Ferlet         20181219-0009         GEN-03, GEN-11, GEN-09, CLIM-01           INV-185         Simona Vigil         20181219-0009         GEN-03, GEN-11, GEN-09, CLIM-01           INV-185         Laura Berrios         20181219-0009         GEN-03, GEN-11, GEN-09, CLIM-01           INV-186         Laura Berrios         20181219-0009         GEN-03, GEN-11, GEN-09, CLIM-01           INV-187         Derek Eckert         20181219-0009         GEN-03, GEN-11, GEN-09, CLIM-01           INV-188         Nika Dunn         20181219-0009         GEN-03, GEN-11, GEN-09, CLIM-01           INV-190 </td <td>INV-176</td> <td>Catherine Davis</td> <td>20181219-0009</td> <td>GEN-03, GEN-11, GEN-09, CLIM-01</td>	INV-176	Catherine Davis	20181219-0009	GEN-03, GEN-11, GEN-09, CLIM-01
INV-179         Zeb Hanley         20181219-0009         GEN-03, GEN-11, GEN-09, CLIM-01           INV-180         Kim Sanders George         20181219-0009         GEN-03, GEN-11, GEN-09, CLIM-01           INV-181         Wanda Kirkpatrick         20181219-0009         GEN-03, GEN-11, GEN-09, CLIM-01           INV-182         Kerry White         20181219-0009         GEN-03, GEN-11, GEN-09, CLIM-01           INV-183         Herman Rhein         20181219-0009         GEN-03, GEN-11, GEN-09, CLIM-01           INV-184         Terry Ferlet         20181219-0009         GEN-03, GEN-11, GEN-09, CLIM-01           INV-185         Simona Vigil         20181219-0009         GEN-03, GEN-11, GEN-09, CLIM-01           INV-186         Laura Berrios         20181219-0009         GEN-03, GEN-11, GEN-09, CLIM-01           INV-186         Laura Berrios         20181219-0009         GEN-03, GEN-11, GEN-09, CLIM-01           INV-187         Derek Eckert         20181219-0009         GEN-03, GEN-11, GEN-09, CLIM-01           INV-188         Nika Dunn         20181219-0009         GEN-03, GEN-11, GEN-09, CLIM-01           INV-189         Payten Maness         20181219-0009         GEN-03, GEN-11, GEN-09, CLIM-01           INV-190         Caroline Ysasaga         20181219-0009         GEN-03, GEN-11, GEN-09, CLIM-01           INV-191 </td <td>INV-177</td> <td>Carolynn Snyder</td> <td>20181219-0009</td> <td>GEN-03, GEN-11, GEN-09, CLIM-01</td>	INV-177	Carolynn Snyder	20181219-0009	GEN-03, GEN-11, GEN-09, CLIM-01
INV-180         Kim Sanders George         20181219-0009         GEN-03, GEN-11, GEN-09, CLIM-01           INV-181         Wanda Kirkpatrick         20181219-0009         GEN-03, GEN-11, GEN-09, CLIM-01           INV-182         Kerry White         20181219-0009         GEN-03, GEN-11, GEN-09, CLIM-01           INV-183         Herman Rhein         20181219-0009         GEN-03, GEN-11, GEN-09, CLIM-01           INV-184         Terry Ferlet         20181219-0009         GEN-03, GEN-11, GEN-09, CLIM-01           INV-185         Simona Vigil         20181219-0009         GEN-03, GEN-11, GEN-09, CLIM-01           INV-186         Laura Berrios         20181219-0009         GEN-03, GEN-11, GEN-09, CLIM-01           INV-187         Derek Eckert         20181219-0009         GEN-03, GEN-11, GEN-09, CLIM-01           INV-187         Derek Eckert         20181219-0009         GEN-03, GEN-11, GEN-09, CLIM-01           INV-188         Nika Dunn         20181219-0009         GEN-03, GEN-11, GEN-09, CLIM-01           INV-189         Payten Maness         20181219-0009         GEN-03, GEN-11, GEN-09, CLIM-01           INV-190         Caroline Ysasaga         20181219-0009         GEN-03, GEN-11, GEN-09, CLIM-01           INV-191         Melissa Guynes         20181219-0009         GEN-03, GEN-11, GEN-09, CLIM-01           INV-19	INV-178	Karen Ricks	20181219-0009	GEN-03, GEN-11, GEN-09, CLIM-01
INV-181         Wanda Kirkpatrick         20181219-0009         GEN-03, GEN-11, GEN-09, CLIM-01           INV-182         Kerry White         20181219-0009         GEN-03, GEN-11, GEN-09, CLIM-01           INV-183         Herman Rhein         20181219-0009         GEN-03, GEN-11, GEN-09, CLIM-01           INV-184         Terry Ferlet         20181219-0009         GEN-03, GEN-11, GEN-09, CLIM-01           INV-185         Simona Vigil         20181219-0009         GEN-03, GEN-11, GEN-09, CLIM-01           INV-186         Laura Berrios         20181219-0009         GEN-03, GEN-11, GEN-09, CLIM-01           INV-186         Laura Berrios         20181219-0009         GEN-03, GEN-11, GEN-09, CLIM-01           INV-187         Derek Eckert         20181219-0009         GEN-03, GEN-11, GEN-09, CLIM-01           INV-188         Nika Dunn         20181219-0009         GEN-03, GEN-11, GEN-09, CLIM-01           INV-189         Payten Maness         20181219-0009         GEN-03, GEN-11, GEN-09, CLIM-01           INV-190         Caroline Ysasaga         20181219-0009         GEN-03, GEN-11, GEN-09, CLIM-01           INV-191         Melissa Guynes         20181219-0009         GEN-03, GEN-11, GEN-09, CLIM-01           INV-192         Yanira Aguirre         20181219-0009         GEN-03, GEN-11, GEN-09, CLIM-01           INV-193 </td <td>INV-179</td> <td>Zeb Hanley</td> <td>20181219-0009</td> <td>GEN-03, GEN-11, GEN-09, CLIM-01</td>	INV-179	Zeb Hanley	20181219-0009	GEN-03, GEN-11, GEN-09, CLIM-01
INV-182         Kerry White         20181219-0009         GEN-03, GEN-11, GEN-09, CLIM-01           INV-183         Herman Rhein         20181219-0009         GEN-03, GEN-11, GEN-09, CLIM-01           INV-184         Terry Ferlet         20181219-0009         GEN-03, GEN-11, GEN-09, CLIM-01           INV-185         Simona Vigil         20181219-0009         GEN-03, GEN-11, GEN-09, CLIM-01           INV-185         Simona Vigil         20181219-0009         GEN-03, GEN-11, GEN-09, CLIM-01           INV-186         Laura Berrios         20181219-0009         GEN-03, GEN-11, GEN-09, CLIM-01           INV-187         Derek Eckert         20181219-0009         GEN-03, GEN-11, GEN-09, CLIM-01           INV-188         Nika Dunn         20181219-0009         GEN-03, GEN-11, GEN-09, CLIM-01           INV-189         Payten Maness         20181219-0009         GEN-03, GEN-11, GEN-09, CLIM-01           INV-190         Caroline Ysasaga         20181219-0009         GEN-03, GEN-11, GEN-09, CLIM-01           INV-191         Melissa Guynes         20181219-0009         GEN-03, GEN-11, GEN-09, CLIM-01           INV-192         Yanira Aguirre         20181219-0009         GEN-03, GEN-11, GEN-09, CLIM-01           INV-193         Deirdre Ohearn         20181219-0009         GEN-03, GEN-11, GEN-09, CLIM-01           INV-194	INV-180	Kim Sanders George	20181219-0009	GEN-03, GEN-11, GEN-09, CLIM-01
INV-183Herman Rhein20181219-0009GEN-03, GEN-11, GEN-09, CLIM-01INV-184Terry Ferlet20181219-0009GEN-03, GEN-11, GEN-09, CLIM-01INV-185Simona Vigil20181219-0009GEN-03, GEN-11, GEN-09, CLIM-01INV-186Laura Berrios20181219-0009GEN-03, GEN-11, GEN-09, CLIM-01INV-187Derek Eckert20181219-0009GEN-03, GEN-11, GEN-09, CLIM-01INV-188Nika Dunn20181219-0009GEN-03, GEN-11, GEN-09, CLIM-01INV-189Payten Maness20181219-0009GEN-03, GEN-11, GEN-09, CLIM-01INV-190Caroline Ysasaga20181219-0009GEN-03, GEN-11, GEN-09, CLIM-01INV-191Melissa Guynes20181219-0009GEN-03, GEN-11, GEN-09, CLIM-01INV-192Yanira Aguirre20181219-0009GEN-03, GEN-11, GEN-09, CLIM-01INV-193Deirdre Ohearn20181219-0009GEN-03, GEN-11, GEN-09, CLIM-01INV-194Marta Diaz20181219-0009GEN-03, GEN-11, GEN-09, CLIM-01INV-195James Smith20181219-0009GEN-03, GEN-11, GEN-09, CLIM-01	INV-181	Wanda Kirkpatrick	20181219-0009	GEN-03, GEN-11, GEN-09, CLIM-01
INV-184Terry Ferlet20181219-0009GEN-03, GEN-11, GEN-09, CLIM-01INV-185Simona Vigil20181219-0009GEN-03, GEN-11, GEN-09, CLIM-01INV-186Laura Berrios20181219-0009GEN-03, GEN-11, GEN-09, CLIM-01INV-187Derek Eckert20181219-0009GEN-03, GEN-11, GEN-09, CLIM-01INV-188Nika Dunn20181219-0009GEN-03, GEN-11, GEN-09, CLIM-01INV-189Payten Maness20181219-0009GEN-03, GEN-11, GEN-09, CLIM-01INV-190Caroline Ysasaga20181219-0009GEN-03, GEN-11, GEN-09, CLIM-01INV-191Melissa Guynes20181219-0009GEN-03, GEN-11, GEN-09, CLIM-01INV-192Yanira Aguirre20181219-0009GEN-03, GEN-11, GEN-09, CLIM-01INV-193Deirdre Ohearn20181219-0009GEN-03, GEN-11, GEN-09, CLIM-01INV-194Marta Diaz20181219-0009GEN-03, GEN-11, GEN-09, CLIM-01INV-195James Smith20181219-0009GEN-03, GEN-11, GEN-09, CLIM-01	INV-182	Kerry White	20181219-0009	GEN-03, GEN-11, GEN-09, CLIM-01
INV-185Simona Vigil20181219-0009GEN-03, GEN-11, GEN-09, CLIM-01INV-186Laura Berrios20181219-0009GEN-03, GEN-11, GEN-09, CLIM-01INV-187Derek Eckert20181219-0009GEN-03, GEN-11, GEN-09, CLIM-01INV-188Nika Dunn20181219-0009GEN-03, GEN-11, GEN-09, CLIM-01INV-189Payten Maness20181219-0009GEN-03, GEN-11, GEN-09, CLIM-01INV-190Caroline Ysasaga20181219-0009GEN-03, GEN-11, GEN-09, CLIM-01INV-191Melissa Guynes20181219-0009GEN-03, GEN-11, GEN-09, CLIM-01INV-192Yanira Aguirre20181219-0009GEN-03, GEN-11, GEN-09, CLIM-01INV-193Deirdre Ohearn20181219-0009GEN-03, GEN-11, GEN-09, CLIM-01INV-194Marta Diaz20181219-0009GEN-03, GEN-11, GEN-09, CLIM-01INV-195James Smith20181219-0009GEN-03, GEN-11, GEN-09, CLIM-01	INV-183	Herman Rhein	20181219-0009	GEN-03, GEN-11, GEN-09, CLIM-01
INV-186         Laura Berrios         20181219-0009         GEN-03, GEN-11, GEN-09, CLIM-01           INV-187         Derek Eckert         20181219-0009         GEN-03, GEN-11, GEN-09, CLIM-01           INV-188         Nika Dunn         20181219-0009         GEN-03, GEN-11, GEN-09, CLIM-01           INV-189         Payten Maness         20181219-0009         GEN-03, GEN-11, GEN-09, CLIM-01           INV-189         Payten Maness         20181219-0009         GEN-03, GEN-11, GEN-09, CLIM-01           INV-190         Caroline Ysasaga         20181219-0009         GEN-03, GEN-11, GEN-09, CLIM-01           INV-191         Melissa Guynes         20181219-0009         GEN-03, GEN-11, GEN-09, CLIM-01           INV-192         Yanira Aguirre         20181219-0009         GEN-03, GEN-11, GEN-09, CLIM-01           INV-193         Deirdre Ohearn         20181219-0009         GEN-03, GEN-11, GEN-09, CLIM-01           INV-194         Marta Diaz         20181219-0009         GEN-03, GEN-11, GEN-09, CLIM-01           INV-195         James Smith         20181219-0009         GEN-03, GEN-11, GEN-09, CLIM-01	INV-184	Terry Ferlet	20181219-0009	GEN-03, GEN-11, GEN-09, CLIM-01
INV-187Derek Eckert20181219-0009GEN-03, GEN-11, GEN-09, CLIM-01INV-188Nika Dunn20181219-0009GEN-03, GEN-11, GEN-09, CLIM-01INV-189Payten Maness20181219-0009GEN-08, GEN-03, GEN-11, GEN-09, CLIM-01INV-190Caroline Ysasaga20181219-0009GEN-03, GEN-11, GEN-09, CLIM-01INV-191Melissa Guynes20181219-0009GEN-03, GEN-11, GEN-09, CLIM-01INV-192Yanira Aguirre20181219-0009GEN-03, GEN-11, GEN-09, CLIM-01INV-193Deirdre Ohearn20181219-0009GEN-03, GEN-11, GEN-09, CLIM-01INV-194Marta Diaz20181219-0009GEN-03, GEN-11, GEN-09, CLIM-01INV-195James Smith20181219-0009GEN-03, GEN-11, GEN-09, CLIM-01	INV-185	Simona Vigil	20181219-0009	GEN-03, GEN-11, GEN-09, CLIM-01
INV-188Nika Dunn20181219-0009GEN-03, GEN-11, GEN-09, CLIM-01INV-189Payten Maness20181219-0009GEN-08, GEN-03, GEN-11, GEN-09, CLIM-01INV-190Caroline Ysasaga20181219-0009GEN-03, GEN-11, GEN-09, CLIM-01INV-191Melissa Guynes20181219-0009GEN-03, GEN-11, GEN-09, CLIM-01INV-192Yanira Aguirre20181219-0009GEN-03, GEN-11, GEN-09, CLIM-01INV-193Deirdre Ohearn20181219-0009GEN-03, GEN-11, GEN-09, CLIM-01INV-194Marta Diaz20181219-0009GEN-03, GEN-11, GEN-09, CLIM-01INV-195James Smith20181219-0009GEN-03, GEN-11, GEN-09, CLIM-01	INV-186	Laura Berrios	20181219-0009	GEN-03, GEN-11, GEN-09, CLIM-01
INV-189         Payten Maness         20181219-0009         GEN-08, GEN-03, GEN-11, GEN-09, CLIM-01           INV-190         Caroline Ysasaga         20181219-0009         GEN-03, GEN-11, GEN-09, CLIM-01           INV-191         Melissa Guynes         20181219-0009         GEN-03, GEN-11, GEN-09, CLIM-01           INV-192         Yanira Aguirre         20181219-0009         GEN-03, GEN-11, GEN-09, CLIM-01           INV-193         Deirdre Ohearn         20181219-0009         GEN-08, GEN-03, GEN-11, GEN-09, CLIM-01           INV-194         Marta Diaz         20181219-0009         GEN-03, GEN-11, GEN-09, CLIM-01           INV-195         James Smith         20181219-0009         GEN-03, GEN-11, GEN-09, CLIM-01	INV-187	Derek Eckert	20181219-0009	GEN-03, GEN-11, GEN-09, CLIM-01
INV-190         Caroline Ysasaga         20181219-0009         GEN-03, GEN-11, GEN-09, CLIM-01           INV-191         Melissa Guynes         20181219-0009         GEN-03, GEN-11, GEN-09, CLIM-01           INV-192         Yanira Aguirre         20181219-0009         GEN-03, GEN-11, GEN-09, CLIM-01           INV-193         Deirdre Ohearn         20181219-0009         GEN-03, GEN-11, GEN-09, CLIM-01           INV-194         Marta Diaz         20181219-0009         GEN-03, GEN-11, GEN-09, CLIM-01           INV-195         James Smith         20181219-0009         GEN-03, GEN-11, GEN-09, CLIM-01	INV-188	Nika Dunn	20181219-0009	GEN-03, GEN-11, GEN-09, CLIM-01
INV-191         Melissa Guynes         20181219-0009         GEN-03, GEN-11, GEN-09, CLIM-01           INV-192         Yanira Aguirre         20181219-0009         GEN-03, GEN-11, GEN-09, CLIM-01           INV-193         Deirdre Ohearn         20181219-0009         GEN-08, GEN-03, GEN-11, GEN-09, CLIM-01           INV-194         Marta Diaz         20181219-0009         GEN-03, GEN-11, GEN-09, CLIM-01           INV-195         James Smith         20181219-0009         GEN-03, GEN-11, GEN-09, CLIM-01	INV-189	Payten Maness	20181219-0009	GEN-08, GEN-03, GEN-11, GEN-09, CLIM-01
INV-192         Yanira Aguirre         20181219-0009         GEN-03, GEN-11, GEN-09, CLIM-01           INV-193         Deirdre Ohearn         20181219-0009         GEN-08, GEN-03, GEN-11, GEN-09, CLIM-01           INV-194         Marta Diaz         20181219-0009         GEN-03, GEN-11, GEN-09, CLIM-01           INV-195         James Smith         20181219-0009         GEN-03, GEN-11, GEN-09, CLIM-01	INV-190	Caroline Ysasaga	20181219-0009	GEN-03, GEN-11, GEN-09, CLIM-01
INV-193         Deirdre Ohearn         20181219-0009         GEN-08, GEN-03, GEN-11, GEN-09, CLIM-01           INV-194         Marta Diaz         20181219-0009         GEN-03, GEN-11, GEN-09, CLIM-01           INV-195         James Smith         20181219-0009         GEN-03, GEN-11, GEN-09, CLIM-01	INV-191	Melissa Guynes	20181219-0009	GEN-03, GEN-11, GEN-09, CLIM-01
INV-194         Marta Diaz         20181219-0009         GEN-03, GEN-11, GEN-09, CLIM-01           INV-195         James Smith         20181219-0009         GEN-03, GEN-11, GEN-09, CLIM-01		Yanira Aguirre	20181219-0009	GEN-03, GEN-11, GEN-09, CLIM-01
INV-195         James Smith         20181219-0009         GEN-03, GEN-11, GEN-09, CLIM-01	INV-193	Deirdre Ohearn	20181219-0009	GEN-08, GEN-03, GEN-11, GEN-09, CLIM-01
	INV-194	Marta Diaz	20181219-0009	GEN-03, GEN-11, GEN-09, CLIM-01
INV-196         Veronica Perez         20181219-0009         GEN-03, GEN-11, GEN-09, CLIM-01	INV-195	James Smith	20181219-0009	GEN-03, GEN-11, GEN-09, CLIM-01
	INV-196	Veronica Perez	20181219-0009	GEN-03, GEN-11, GEN-09, CLIM-01

Letter Code	<b>Commenter Name/Affiliation</b>	Accession Number	Comment Code(s)
INV-197	Teresa French	20181219-0009	GEN-03, GEN-11, GEN-09, CLIM-01
INV-198	Kathryn Brown	20181219-0009	GEN-03, GEN-11, GEN-09, CLIM-01
INV-199	Mary Hancock	20181219-0009	GEN-03, GEN-11, GEN-09, CLIM-01
INV-200	Liz LaFour	20181219-0009	GEN-03, GEN-11, GEN-09, CLIM-01
INV-201	Cindy Symington	20181219-0010	GEN-08, GEN-03, GEN-11, GEN-09, CLIM-01
INV-202	Shannon Grounds	20181219-0010	GEN-03, GEN-11, GEN-09, CLIM-01
INV-203	Denise Bickford	20181219-0010	GEN-03, GEN-11, GEN-09, CLIM-01
INV-204	Sierra King	20181219-0010	GEN-03, GEN-11, GEN-09, CLIM-01
INV-205	Barbara Rogers	20181219-0010	GEN-03, GEN-11, GEN-09, CLIM-01
INV-206	Sally Mcafee	20181219-0010	GEN-03, GEN-11, GEN-09, CLIM-01
INV-207	Stephanie Doyle	20181219-0010	GEN-03, GEN-11, GEN-09, CLIM-01
INV-208	John Edwards	20181219-0010	GEN-03, GEN-11, GEN-09, CLIM-01
INV-209	Max Anderson	20181219-0010	GEN-03, GEN-11, GEN-09, CLIM-01
INV-210	Maritza Rodriguez	20181219-0010	GEN-03, GEN-11, GEN-09, CLIM-01
INV-211	Danielle Cole	20181219-0010	GEN-03, GEN-11, GEN-09, CLIM-01
INV-212	John Clary	20181219-0010	GEN-08, GEN-03, GEN-11, GEN-09, CLIM-01
INV-213	U Sakoglu	20181219-0010	GEN-03, GEN-11, GEN-09, CLIM-01
INV-214	U Sakoglu	20181219-0010	GEN-03, GEN-11, GEN-09, CLIM-01
INV-215	Claudio Salazar	20181219-0010	GEN-03, GEN-11, GEN-09, CLIM-01
INV-216	Tracy Zadwick	20181219-0010	GEN-03, GEN-11, GEN-09, CLIM-01
INV-217	Judy Perkins	20181219-0010	GEN-03, GEN-11, GEN-09, CLIM-01
INV-218	Jacqui Hamlett	20181219-0010	GEN-03, GEN-11, GEN-09, CLIM-01
INV-219	Carolyn Downs	20181219-0010	GEN-03, GEN-11, GEN-09, CLIM-01
INV-220	Kathryn Burns	20181219-0010	GEN-03, GEN-11, GEN-09, CLIM-01
INV-221	Ilene Dillon-Fink	20181219-0010	GEN-03, GEN-11, GEN-09, CLIM-01
INV-222	John Guest	20181219-0010	GEN-03, GEN-11, GEN-09, CLIM-01
INV-223	Justin Bautista	20181219-0010	GEN-08, GEN-03, GEN-11, GEN-09, CLIM-01
INV-224	Rosemary Carson	20181219-0010	GEN-03, GEN-11, GEN-09, CLIM-01
INV-225	Jed Mccuistion	20181219-0010	GEN-03, GEN-11, GEN-09, CLIM-01
INV-226	Pam Sohan	20181219-0010	GEN-03, GEN-11, GEN-09, CLIM-01
INV-227	Ana Reza	20181219-0011	GEN-03, GEN-11, GEN-09, CLIM-01
INV-228	Suzy Eide	20181219-0011	GEN-08, GEN-03, GEN-11, GEN-09, CLIM-01
INV-229	FM	20181219-0011	GEN-03, GEN-11, GEN-09, CLIM-01

INV-230         Carol Creech         20181219-0011         GEN-03, GEN-11, GEN-09, CLIM-01           INV-231         Linda Hataway         20181219-0011         GEN-03, GEN-11, GEN-09, CLIM-01           INV-233         Patricia Thomson         20181219-0011         GEN-03, GEN-11, GEN-09, CLIM-01           INV-233         Donna B Matthews         20181219-0011         GEN-03, GEN-11, GEN-09, CLIM-01           INV-234         Donna B Matthews         20181219-0011         GEN-03, GEN-11, GEN-09, CLIM-01           INV-235         Katheryn Rogers         20181219-0011         GEN-03, GEN-11, GEN-09, CLIM-01           INV-236         Richard Walsh         20181219-0011         GEN-03, GEN-11, GEN-09, CLIM-01           INV-237         Terry Mckeegan         20181219-0011         GEN-03, GEN-11, GEN-09, CLIM-01           INV-238         J Tablot         20181219-0011         GEN-03, GEN-11, GEN-09, CLIM-01           INV-240         Dennis Deacon         20181219-0011         GEN-03, GEN-11, GEN-09, CLIM-01           INV-241         Jane Lundquist         20181219-0011         GEN-03, GEN-11, GEN-09, CLIM-01           INV-243         Lynda Arredon         20181219-0011         GEN-03, GEN-11, GEN-09, CLIM-01           INV-244         Gaadalupe Yanez         20181219-0011         GEN-03, GEN-11, GEN-09, CLIM-01 <td< th=""><th>Letter Code</th><th><b>Commenter Name/Affiliation</b></th><th>Accession Number</th><th>Comment Code(s)</th></td<>	Letter Code	<b>Commenter Name/Affiliation</b>	Accession Number	Comment Code(s)
INV-232         Lilli Pell         20181219-0011         GEN-03, GEN-11           INV-233         Patricia Thomson         20181219-0011         GEN-03, GEN-11, GEN-09, CLIM-01           INV-234         Donna B Matthews         20181219-0011         GEN-03, GEN-11, GEN-09, CLIM-01           INV-235         Katheryn Rogers         20181219-0011         GEN-03, GEN-11, GEN-09, CLIM-01           INV-236         Richard Walsh         20181219-0011         GEN-03, GEN-11, GEN-09, CLIM-01           INV-237         Terry Mc&cegan         20181219-0011         GEN-03, GEN-11, GEN-09, CLIM-01           INV-238         J Tabot         20181219-0011         GEN-03, GEN-11, GEN-09, CLIM-01           INV-239         Lisa Barrett         20181219-0011         GEN-03, GEN-11, GEN-09, CLIM-01           INV-241         Jane Lundquist         20181219-0011         GEN-03, GEN-11, GEN-09, CLIM-01           INV-242         Linda Cooke         20181219-0011         GEN-03, GEN-11, GEN-09, CLIM-01           INV-244         Guadalupe Yanez         20181219-0011         GEN-03, GEN-11, GEN-09, CLIM-01           INV-244         Guadalupe Yanez         20181219-0011         GEN-03, GEN-11, GEN-09, CLIM-01           INV-245         Laura Carbonncau         20181219-0011         GEN-03, GEN-11, GEN-09, CLIM-01           INV-247	INV-230	Carol Creech	20181219-0011	GEN-03, GEN-11, GEN-09, CLIM-01
INV-233         Patricia Thomson         20181219-0011         GEN-03, GEN-11, GEN-09, CLIM-01           INV-234         Donna B Mathews         20181219-0011         GEN-03, GEN-11, GEN-09, CLIM-01           INV-235         Katheryn Rogers         20181219-0011         GEN-03, GEN-11, GEN-09, CLIM-01           INV-236         Richard Walsh         20181219-0011         GEN-03, GEN-11, GEN-09, CLIM-01           INV-237         Terry Mckeegan         20181219-0011         GEN-03, GEN-11, GEN-09, CLIM-01           INV-238         J Talbot         20181219-0011         GEN-03, GEN-11, GEN-09, CLIM-01           INV-230         Dennis Deacon         20181219-0011         GEN-03, GEN-11, GEN-09, CLIM-01           INV-241         Jane Lundquist         20181219-0011         GEN-03, GEN-11, GEN-09, CLIM-01           INV-242         Linda Cooke         20181219-0011         GEN-03, GEN-11, GEN-09, CLIM-01           INV-244         Guadalupe Yancz         20181219-0011         GEN-03, GEN-11, GEN-09, CLIM-01           INV-245         Laura Carbonneau         20181219-0011         GEN-03, GEN-11, GEN-09, CLIM-01           INV-245         Laura Carbonneau         20181219-0011         GEN-03, GEN-11, GEN-09, CLM-01           INV-246         Fatimah Quraali         20181219-0011         GEN-03, GEN-11, GEN-09, CLM-01 <t< td=""><td>INV-231</td><td>Linda Hataway</td><td>20181219-0011</td><td>GEN-03, GEN-11, GEN-09, CLIM-01</td></t<>	INV-231	Linda Hataway	20181219-0011	GEN-03, GEN-11, GEN-09, CLIM-01
INV-234         Donna B Mathews         20181219-0011         GEN-03, GEN-11, GEN-09, CLIM-01           INV-235         Katheryn Rogers         20181219-0011         GEN-03, GEN-11, GEN-09, CLIM-01           INV-236         Richard Walsh         20181219-0011         GEN-01, GEN-09, CLIM-01           INV-237         Terry Mckeegan         20181219-0011         GEN-01, GEN-01, GEN-01, GEN-03, GEN-11, GEN-09, CLIM-01           INV-238         J Talbot         20181219-0011         GEN-03, GEN-11, GEN-09, CLIM-01           INV-240         Dennis Deacon         20181219-0011         GEN-03, GEN-11, GEN-09, CLIM-01           INV-241         Jane Lundquist         20181219-0011         GEN-03, GEN-11, GEN-09, CLIM-01           INV-242         Linda Cooke         20181219-0011         GEN-03, GEN-11, GEN-09, CLIM-01           INV-243         Lynda Arredon         20181219-0011         GEN-03, GEN-11, GEN-09, CLM-01           INV-244         Guadalupe Yanez         20181219-0011         GEN-03, GEN-11, GEN-09, CLM-01           INV-245         Laura Carbonneau         20181219-0011         GEN-03, GEN-11, GEN-09, CLM-01           INV-246         Fatimah Quraali         20181219-0011         GEN-03, GEN-11, GEN-09, CLM-01           INV-248         Bobby & Roby Odom         20181219-0011         GEN-03, GEN-11, GEN-09, CLM-01	INV-232	Lilli Pell	20181219-0011	GEN-03, GEN-11
INV-235         Katheryn Rogers         20181219-0011         GEN-03, GEN-11, GEN-09, CLIM-01           INV-236         Richard Walsh         20181219-0011         GEN-03, GEN-11, GEN-09, CLIM-01           INV-237         Terry Mckeegan         20181219-0011         GEN-03, GEN-11, GEN-09, CLIM-01           INV-238         J Talbot         20181219-0011         GEN-03, GEN-11, GEN-09, CLIM-01           INV-239         Lisa Barrett         20181219-0011         GEN-03, GEN-11, GEN-09, CLIM-01           INV-240         Dennis Deacon         20181219-0011         GEN-03, GEN-11, GEN-09, CLIM-01           INV-241         Jane Lundquist         20181219-0011         GEN-03, GEN-11, GEN-09, CLIM-01           INV-242         Linda Cooke         20181219-0011         GEN-03, GEN-11, GEN-09, CLIM-01           INV-244         Guadalupe Yanez         20181219-0011         GEN-03, GEN-11, GEN-09, CLIM-01           INV-245         Laura Carbonneau         20181219-0011         GEN-03, GEN-11, GEN-09, CLIM-01           INV-246         Fatimah Quraali         20181219-0011         GEN-03, GEN-11, GEN-09, CLIM-01           INV-247         Particia Stella         20181219-0011         GEN-03, GEN-11, GEN-09, CLIM-01           INV-248         Bobby & Roby Odom         20181219-0011         GEN-03, GEN-11, GEN-09, CLIM-01 <td< td=""><td>INV-233</td><td>Patricia Thomson</td><td>20181219-0011</td><td>GEN-03, GEN-11, GEN-09, CLIM-01</td></td<>	INV-233	Patricia Thomson	20181219-0011	GEN-03, GEN-11, GEN-09, CLIM-01
INV-236         Richard Walsh         20181219-0011         GEN-03, GEN-11, GEN-09, CLIM-01           INV-237         Terry McKeegan         20181219-0011         GEN-01, GEN-03, GEN-11, GEN-09, CLIM-01           INV-238         J Talbot         20181219-0011         GEN-03, GEN-11, GEN-09, CLIM-01           INV-239         Lisa Barrett         20181219-0011         GEN-03, GEN-11, GEN-09, CLIM-01           INV-240         Dennis Deacon         20181219-0011         GEN-03, GEN-11, GEN-09, CLIM-01           INV-241         Jane Lundquist         20181219-0011         GEN-03, GEN-11, GEN-09, CLIM-01           INV-242         Linda Cooke         20181219-0011         GEN-03, GEN-11, GEN-09, CLIM-01           INV-244         Guadalupe Yanez         20181219-0011         GEN-03, GEN-11, GEN-09, CLIM-01           INV-245         Laura Carbonneau         20181219-0011         GEN-03, GEN-11, GEN-09, CLIM-01           INV-246         Fatimah Quraali         20181219-0011         GEN-03, GEN-11, GEN-09, CLIM-01           INV-247         Particia Stella         20181219-0011         GEN-03, GEN-11, GEN-09, CLIM-01           INV-248         Bobby & Roby Odom         20181219-0011         GEN-03, GEN-11, GEN-09, CLIM-01           INV-249         Alan Ogden         20181219-0013         GEN-03, GEN-11, GEN-09, CLIM-01	INV-234	Donna B Matthews	20181219-0011	GEN-03, GEN-11, GEN-09, CLIM-01
INV-237         Terry Mckeegan         20181219-0011         GEN-01, GEN-03, GEN-11, GEN-09, CLIM-01           INV-238         J Talbot         20181219-0011         GEN-03, GEN-11, GEN-09, CLIM-01           INV-239         Lisa Barrett         20181219-0011         GEN-03, GEN-11, GEN-09, CLIM-01           INV-240         Dennis Deacon         20181219-0011         GEN-03, GEN-11, GEN-09, CLIM-01           INV-241         Janc Lundquist         20181219-0011         GEN-03, GEN-11, GEN-09, CLIM-01           INV-242         Linda Cooke         20181219-0011         GEN-03, GEN-11, GEN-09, CLIM-01           INV-243         Lynda Arredon         20181219-0011         GEN-03, GEN-11, GEN-09, CLIM-01           INV-244         Guadalupe Yanez         20181219-0011         GEN-03, GEN-11, GEN-09, CLIM-01           INV-245         Laura Carbonneau         20181219-0011         GEN-03, GEN-11, GEN-09, CLIM-01           INV-246         Fatimah Quraali         20181219-0011         GEN-03, GEN-11, GEN-09, CLIM-01           INV-247         Particia Stella         20181219-0011         GEN-03, GEN-11, GEN-09, CLIM-01           INV-248         Bobby & Roby Odom         20181219-0011         GEN-03, GEN-11, GEN-09, CLIM-01           INV-250         Margaret Tatum         20181219-0013         GEN-03, GEN-11, GEN-09, CLIM-01	INV-235	Katheryn Rogers	20181219-0011	GEN-03, GEN-11, GEN-09, CLIM-01
INV-238         J Tabot         20181219-0011         GEN-03, GEN-11, GEN-09, CLIM-01           INV-239         Lisa Barrett         20181219-0011         GEN-03, GEN-11, GEN-09, CLIM-01           INV-240         Dennis Deacon         20181219-0011         GEN-03, GEN-11, GEN-09, CLIM-01           INV-241         Jane Lundquist         20181219-0011         GEN-03, GEN-11, GEN-09, CLIM-01           INV-242         Linda Cooke         20181219-0011         GEN-03, GEN-11, GEN-09, CLIM-01           INV-243         Lynda Arredon         20181219-0011         GEN-03, GEN-11, GEN-09, CLIM-01           INV-244         Guadalupe Yanez         20181219-0011         GEN-03, GEN-11, GEN-09, CLIM-01           INV-245         Laura Carbonneau         20181219-0011         GEN-03, GEN-11, GEN-09, CLIM-01           INV-245         Laura Carbonneau         20181219-0011         GEN-03, GEN-11, GEN-09, CLIM-01           INV-246         Fatimah Quraali         20181219-0011         GEN-03, GEN-11, GEN-09, CLIM-01           INV-247         Particia Stella         20181219-0011         GEN-03, GEN-11, GEN-09, CLIM-01           INV-248         Bobby & Roby Odom         20181219-0011         GEN-03, GEN-11, GEN-09, CLIM-01           INV-250         Margaret Tatum         20181219-0013         GEN-03, GEN-11, GEN-09, CLIM-01 <td< td=""><td>INV-236</td><td>Richard Walsh</td><td>20181219-0011</td><td>GEN-03, GEN-11, GEN-09, CLIM-01</td></td<>	INV-236	Richard Walsh	20181219-0011	GEN-03, GEN-11, GEN-09, CLIM-01
INV-239         Lisa Barrett         20181219-0011         GEN-03, GEN-11, GEN-09, CLIM-01           INV-240         Dennis Deacon         20181219-0011         GEN-03, GEN-11, GEN-09, CLIM-01           INV-241         Jane Lundquist         20181219-0011         GEN-03, GEN-11, GEN-09, CLIM-01           INV-242         Linda Cooke         20181219-0011         GEN-03, GEN-11, GEN-09, CLIM-01           INV-243         Lynda Arredon         20181219-0011         GEN-03, GEN-11, GEN-09, CLIM-01           INV-244         Guadalupe Yanez         20181219-0011         GEN-03, GEN-11, GEN-09, CLIM-01           INV-245         Laura Carbonneau         20181219-0011         GEN-03, GEN-11, GEN-09, CLIM-01           INV-246         Fatimah Quraali         20181219-0011         GEN-03, GEN-11, GEN-09, CLIM-01           INV-247         Particia Stella         20181219-0011         GEN-03, GEN-11, GEN-09, CLIM-01           INV-248         Bobby & Roby Odom         20181219-0011         GEN-03, GEN-11, GEN-09, CLIM-01           INV-249         Alan Ogden         20181219-0011         GEN-03, GEN-11, GEN-09, CLIM-01           INV-250         Margaret Taum         20181219-0013         GEN-03, GEN-11, GEN-09, CLIM-01           INV-251         Kathleen Younghans         20181219-0013         GEN-03, GEN-11, GEN-09, CLIM-01	INV-237	Terry Mckeegan	20181219-0011	GEN-01, GEN-03, GEN-11, GEN-09, CLIM-01
INV-240         Dennis Deacon         20181219-0011         GEN-03, GEN-11, GEN-09, CLIM-01           INV-241         Jane Lundquist         20181219-0011         GEN-03, GEN-11, GEN-09, CLIM-01           INV-242         Linda Cooke         20181219-0011         GEN-03, GEN-11, GEN-09, CLIM-01           INV-243         Lynda Arredon         20181219-0011         GEN-03, GEN-11, GEN-09, CLIM-01           INV-244         Guadalupe Yanez         20181219-0011         GEN-03, GEN-11, GEN-09, CLIM-01           INV-245         Laura Carbonneau         20181219-0011         GEN-03, GEN-11, GEN-09, CLIM-01           INV-246         Fatimah Quraali         20181219-0011         GEN-03, GEN-11, GEN-09, CLIM-01           INV-247         Particia Stella         20181219-0011         GEN-03, GEN-11, GEN-09, CLIM-01           INV-248         Bobby & Roby Odom         20181219-0011         GEN-03, GEN-11, GEN-09, CLIM-01           INV-249         Alan Ogden         20181219-0011         GEN-03, GEN-11, GEN-09, CLIM-01           INV-250         Margaret Tatum         20181219-0011         GEN-03, GEN-11, GEN-09, CLIM-01           INV-251         Kathleen Younghans         20181219-0013         GEN-03, GEN-11, GEN-09, CLIM-01           INV-252         Bettic Winsett         20181219-0013         GEN-03, GEN-11, GEN-09, CLIM-01	INV-238	J Talbot	20181219-0011	GEN-03, GEN-11, GEN-09, CLIM-01
INV-241         Jane Lundquist         20181219-0011         GEN-03, GEN-11, GEN-09, CLIM-01           INV-242         Linda Cooke         20181219-0011         GEN-03, GEN-11, GEN-09, CLIM-01           INV-243         Lynda Arredon         20181219-0011         GEN-03, GEN-11, GEN-09, CLIM-01           INV-244         Guadalupe Yanez         20181219-0011         GEN-03, GEN-11, GEN-09, CLIM-01           INV-245         Laura Carbonneau         20181219-0011         GEN-03, GEN-11, GEN-09, CLIM-01           INV-246         Fatimah Quraali         20181219-0011         GEN-03, GEN-11, GEN-09, CLIM-01           INV-247         Particia Stella         20181219-0011         GEN-03, GEN-11, GEN-09, CLIM-01           INV-248         Bobby & Roby Odom         20181219-0011         GEN-03, GEN-11, GEN-09, CLIM-01           INV-249         Alan Ogden         20181219-0011         GEN-03, GEN-11, GEN-09, CLIM-01           INV-250         Margaret Tatum         20181219-0013         GEN-03, GEN-11, GEN-09, CLIM-01           INV-251         Kathleen Younghans         20181219-0013         GEN-03, GEN-11, GEN-09, CLIM-01           INV-252         Bettie Winsett         20181219-0013         GEN-03, GEN-11, GEN-09, CLIM-01           INV-254         Stephen Stoker         20181219-0013         GEN-03, GEN-11, GEN-09, CLIM-01	INV-239	Lisa Barrett	20181219-0011	GEN-03, GEN-11, GEN-09, CLIM-01
INV-242         Linda Cooke         20181219-0011         GEN-03, GEN-11, GEN-09, CLIM-01           INV-243         Lynda Arredon         20181219-0011         GEN-03, GEN-11, GEN-09, CLIM-01           INV-244         Guadalupe Yanez         20181219-0011         GEN-03, GEN-11, GEN-09, CLIM-01           INV-245         Laura Carbonneau         20181219-0011         GEN-03, GEN-11, GEN-09, CLIM-01           INV-246         Fatimah Quraali         20181219-0011         GEN-03, GEN-11, GEN-09, CLIM-01           INV-247         Particia Stella         20181219-0011         GEN-03, GEN-11, GEN-09, CLIM-01           INV-248         Bobby & Roby Odom         20181219-0011         GEN-03, GEN-11, GEN-09, CLIM-01           INV-249         Alan Ogden         20181219-0011         GEN-03, GEN-11, GEN-09, CLIM-01           INV-250         Margaret Tatum         20181219-0011         GEN-03, GEN-11, GEN-09, CLIM-01           INV-251         Kathleen Younghans         20181219-0013         GEN-03, GEN-11, GEN-09, CLIM-01           INV-252         Bettie Winsett         20181219-0013         GEN-03, GEN-11, GEN-09, CLIM-01           INV-253         Theresa Martinez         20181219-0013         GEN-03, GEN-11, GEN-09, CLIM-01           INV-254         Stephen Stoker         20181219-0013         GEN-03, GEN-11, GEN-09, CLIM-01	INV-240	Dennis Deacon	20181219-0011	GEN-03, GEN-11, GEN-09, CLIM-01
INV-243         Lynda Arredon         20181219-0011         GEN-03, GEN-11, GEN-09, CLIM-01           INV-244         Guadalupe Yanez         20181219-0011         GEN-03, GEN-11, GEN-09, CLIM-01           INV-245         Laura Carbonneau         20181219-0011         GEN-03, GEN-11, GEN-09, CLIM-01           INV-246         Fatimah Quraali         20181219-0011         GEN-03, GEN-11, GEN-09, CLIM-01           INV-247         Particia Stella         20181219-0011         GEN-03, GEN-11, GEN-09, CLIM-01           INV-248         Bobby & Roby Odom         20181219-0011         GEN-03, GEN-11, GEN-09, CLIM-01           INV-249         Alan Ogden         20181219-0011         GEN-03, GEN-11, GEN-09, CLIM-01           INV-250         Margaret Tatum         20181219-0011         GEN-03, GEN-11, GEN-09, CLIM-01           INV-251         Kathleen Younghans         20181219-0013         GEN-03, GEN-11, GEN-09, CLIM-01           INV-252         Bettie Winsett         20181219-0013         GEN-03, GEN-11, GEN-09, CLIM-01           INV-253         Theresa Martinez         20181219-0013         GEN-03, GEN-11, GEN-09, CLIM-01           INV-254         Stephen Stoker         20181219-0013         GEN-03, GEN-11, GEN-09, CLIM-01           INV-255         Frederick Chase         20181219-0013         GEN-03, GEN-11, GEN-09, CLIM-01 <t< td=""><td>INV-241</td><td>Jane Lundquist</td><td>20181219-0011</td><td>GEN-03, GEN-11, GEN-09, CLIM-01</td></t<>	INV-241	Jane Lundquist	20181219-0011	GEN-03, GEN-11, GEN-09, CLIM-01
INV-244         Guadalupe Yanez         20181219-0011         GEN-03, GEN-11, GEN-09, CLIM-01           INV-245         Laura Carbonneau         20181219-0011         GEN-03, GEN-11, GEN-09, CLIM-01           INV-246         Fatimah Quraali         20181219-0011         GEN-03, GEN-11, GEN-09, CLIM-01           INV-247         Particia Stella         20181219-0011         GEN-03, GEN-11, GEN-09, CLIM-01           INV-248         Bobby & Roby Odom         20181219-0011         GEN-03, GEN-11, GEN-09, CLIM-01           INV-249         Alan Ogden         20181219-0011         GEN-03, GEN-11, GEN-09, CLIM-01           INV-249         Margaret Tatum         20181219-0011         GEN-03, GEN-11, GEN-09, CLIM-01           INV-250         Margaret Tatum         20181219-0013         GEN-03, GEN-11, GEN-09, CLIM-01           INV-251         Kathleen Younghans         20181219-0013         GEN-03, GEN-11, GEN-09, CLIM-01           INV-252         Bettie Winsett         20181219-0013         GEN-03, GEN-11, GEN-09, CLIM-01           INV-254         Stephen Stoker         20181219-0013         GEN-03, GEN-11, GEN-09, CLIM-01           INV-255         Frederick Chase         20181219-0013         GEN-03, GEN-11, GEN-09, CLIM-01           INV-256         Debra Mccawley         20181219-0013         GEN-03, GEN-11, GEN-09, CLIM-01 <tr< td=""><td>INV-242</td><td>Linda Cooke</td><td>20181219-0011</td><td>GEN-03, GEN-11, GEN-09, CLIM-01</td></tr<>	INV-242	Linda Cooke	20181219-0011	GEN-03, GEN-11, GEN-09, CLIM-01
INV-245         Laura Carbonneau         20181219-0011         GEN-08, GEN-03, GEN-11, GEN-09, CLIM-01           INV-246         Fatimah Quraali         20181219-0011         GEN-03, GEN-11, GEN-09, CLIM-01           INV-247         Particia Stella         20181219-0011         GEN-03, GEN-11, GEN-09, CLIM-01           INV-248         Bobby & Roby Odom         20181219-0011         GEN-03, GEN-11, GEN-09, CLIM-01           INV-249         Alan Ogden         20181219-0011         GEN-03, GEN-11, GEN-09, CLIM-01           INV-250         Margaret Tatum         20181219-0011         GEN-03, GEN-11, GEN-09, CLIM-01           INV-251         Kathleen Younghans         20181219-0013         GEN-03, GEN-11, GEN-09, CLIM-01           INV-252         Bettie Winsett         20181219-0013         GEN-03, GEN-11, GEN-09, CLIM-01           INV-253         Theresa Martinez         20181219-0013         GEN-03, GEN-11, GEN-09, CLIM-01           INV-254         Stephen Stoker         20181219-0013         GEN-03, GEN-11, GEN-09, CLIM-01           INV-255         Frederick Chase         20181219-0013         GEN-03, GEN-11, GEN-09, CLIM-01           INV-256         Debra Mccawley         20181219-0013         GEN-03, GEN-11, GEN-09, CLIM-01           INV-257         Allison Vitek         20181219-0013         GEN-03, GEN-11, GEN-09, CLIM-01	INV-243	Lynda Arredon	20181219-0011	GEN-03, GEN-11, GEN-09, CLIM-01
INV-246         Fatimah Quraali         20181219-0011         GEN-03, GEN-11, GEN-09, CLIM-01           INV-247         Particia Stella         20181219-0011         GEN-03, GEN-11, GEN-09, CLIM-01           INV-248         Bobby & Roby Odom         20181219-0011         GEN-03, GEN-11, GEN-09, CLIM-01           INV-249         Alan Ogden         20181219-0011         GEN-03, GEN-11, GEN-09, CLIM-01           INV-250         Margaret Tatum         20181219-0011         GEN-03, GEN-11, GEN-09, CLIM-01           INV-251         Kathleen Younghans         20181219-0013         GEN-03, GEN-11, GEN-09, CLIM-01           INV-252         Bettie Winsett         20181219-0013         GEN-03, GEN-11, GEN-09, CLIM-01           INV-253         Theresa Martinez         20181219-0013         GEN-03, GEN-11, GEN-09, CLIM-01           INV-254         Stephen Stoker         20181219-0013         GEN-03, GEN-11, GEN-09, CLIM-01           INV-255         Frederick Chase         20181219-0013         GEN-03, GEN-11, GEN-09, CLIM-01           INV-256         Debra Mccawley         20181219-0013         GEN-03, GEN-11, GEN-09, CLIM-01           INV-257         Allison Vitek         20181219-0013         GEN-03, GEN-11, GEN-09, CLIM-01           INV-258         Cynthia Meyer         20181219-0013         GEN-03, GEN-11, GEN-09, CLIM-01	INV-244	Guadalupe Yanez	20181219-0011	GEN-03, GEN-11, GEN-09, CLIM-01
INV-247         Particia Stella         20181219-0011         GEN-03, GEN-11, GEN-09, CLIM-01           INV-248         Bobby & Roby Odom         20181219-0011         GEN-03, GEN-11, GEN-09, CLIM-01           INV-249         Alan Ogden         20181219-0011         GEN-03, GEN-11, GEN-09, CLIM-01           INV-250         Margaret Tatum         20181219-0011         GEN-03, GEN-11, GEN-09, CLIM-01           INV-251         Kathleen Younghans         20181219-0013         GEN-03, GEN-11, GEN-09, CLIM-01           INV-252         Bettie Winsett         20181219-0013         GEN-03, GEN-11, GEN-09, CLIM-01           INV-253         Theresa Martinez         20181219-0013         GEN-03, GEN-11, GEN-09, CLIM-01           INV-254         Stephen Stoker         20181219-0013         GEN-03, GEN-11, GEN-09, CLIM-01           INV-255         Frederick Chase         20181219-0013         GEN-03, GEN-11, GEN-09, CLIM-01           INV-256         Debra Mccawley         20181219-0013         GEN-03, GEN-11, GEN-09, CLIM-01           INV-257         Allison Vitek         20181219-0013         GEN-03, GEN-11, GEN-09, CLIM-01           INV-258         Cynthia Meyer         20181219-0013         GEN-03, GEN-11, GEN-09, CLIM-01           INV-259         Gail Williams         20181219-0013         GEN-03, GEN-11, GEN-09, CLIM-01	INV-245	Laura Carbonneau	20181219-0011	GEN-08, GEN-03, GEN-11, GEN-09, CLIM-01
INV-248         Bobby & Roby Odom         20181219-0011         GEN-03, GEN-11, GEN-09, CLIM-01           INV-249         Alan Ogden         20181219-0011         GEN-03, GEN-11, GEN-09, CLIM-01           INV-250         Margaret Tatum         20181219-0011         GEN-03, GEN-11, GEN-09, CLIM-01           INV-251         Kathleen Younghans         20181219-0013         GEN-03, GEN-11, GEN-09, CLIM-01           INV-252         Bettie Winsett         20181219-0013         GEN-03, GEN-11, GEN-09, CLIM-01           INV-253         Theresa Martinez         20181219-0013         GEN-03, GEN-11, GEN-09, CLIM-01           INV-254         Stephen Stoker         20181219-0013         GEN-03, GEN-11, GEN-09, CLIM-01           INV-255         Frederick Chase         20181219-0013         GEN-03, GEN-11, GEN-09, CLIM-01           INV-256         Debra Mccawley         20181219-0013         GEN-03, GEN-11, GEN-09, CLIM-01           INV-257         Allison Vitek         20181219-0013         GEN-03, GEN-11, GEN-09, CLIM-01           INV-258         Cynthia Meyer         20181219-0013         GEN-03, GEN-11, GEN-09, CLIM-01           INV-259         Gail Williams         20181219-0013         GEN-03, GEN-11, GEN-09, CLIM-01           INV-260         Gail Williams         20181219-0013         GEN-03, GEN-11, GEN-09, CLIM-01	INV-246	Fatimah Quraali	20181219-0011	GEN-03, GEN-11, GEN-09, CLIM-01
INV-249Alan Ogden20181219-0011GEN-03, GEN-11, GEN-09, CLIM-01INV-250Margaret Tatum20181219-0011GEN-03, GEN-11, GEN-09, CLIM-01INV-251Kathleen Younghans20181219-0013GEN-03, GEN-11, GEN-09, CLIM-01INV-252Bettie Winsett20181219-0013GEN-03, GEN-11, GEN-09, CLIM-01INV-253Theresa Martinez20181219-0013GEN-03, GEN-11, GEN-09, CLIM-01INV-254Stephen Stoker20181219-0013GEN-03, GEN-11, GEN-09, CLIM-01INV-255Frederick Chase20181219-0013GEN-03, GEN-11, GEN-09, CLIM-01INV-256Debra Mccawley20181219-0013GEN-03, GEN-11, GEN-09, CLIM-01INV-257Allison Vitek20181219-0013GEN-03, GEN-11, GEN-09, CLIM-01INV-258Cynthia Meyer20181219-0013GEN-03, GEN-11, GEN-09, CLIM-01INV-259Gail Williams20181219-0013GEN-03, GEN-11, GEN-09, CLIM-01INV-260Gail Williams20181219-0013GEN-03, GEN-11, GEN-09, CLIM-01INV-261Michael Mager20181219-0013GEN-03, GEN-11, GEN-09, CLIM-01	INV-247	Particia Stella	20181219-0011	GEN-03, GEN-11, GEN-09, CLIM-01
INV-250         Margaret Tatum         20181219-0011         GEN-03, GEN-11, GEN-09, CLIM-01           INV-251         Kathleen Younghans         20181219-0013         GEN-03, GEN-11, GEN-09, CLIM-01           INV-252         Bettie Winsett         20181219-0013         GEN-03, GEN-11, GEN-09, CLIM-01           INV-253         Theresa Martinez         20181219-0013         GEN-08, GEN-03, GEN-11, GEN-09, CLIM-01           INV-254         Stephen Stoker         20181219-0013         GEN-03, GEN-11, GEN-09, CLIM-01           INV-255         Frederick Chase         20181219-0013         GEN-03, GEN-11, GEN-09, CLIM-01           INV-256         Debra Mccawley         20181219-0013         GEN-03, GEN-11, GEN-09, CLIM-01           INV-257         Allison Vitek         20181219-0013         GEN-03, GEN-11, GEN-09, CLIM-01           INV-258         Cynthia Meyer         20181219-0013         GEN-03, GEN-11, GEN-09, CLIM-01           INV-259         Gail Williams         20181219-0013         GEN-03, GEN-11, GEN-09, CLIM-01           INV-260         Gail Williams         20181219-0013         GEN-03, GEN-11, GEN-09, CLIM-01           INV-261         Michael Mager         20181219-0013         GEN-03, GEN-11, GEN-09, CLIM-01	INV-248	Bobby & Roby Odom	20181219-0011	GEN-03, GEN-11, GEN-09, CLIM-01
INV-251         Kathleen Younghans         20181219-0013         GEN-03, GEN-11, GEN-09, CLIM-01           INV-252         Bettie Winsett         20181219-0013         GEN-03, GEN-11, GEN-09, CLIM-01           INV-253         Theresa Martinez         20181219-0013         GEN-03, GEN-11, GEN-09, CLIM-01           INV-254         Stephen Stoker         20181219-0013         GEN-03, GEN-11, GEN-09, CLIM-01           INV-255         Frederick Chase         20181219-0013         GEN-03, GEN-11, GEN-09, CLIM-01           INV-256         Debra Mccawley         20181219-0013         GEN-03, GEN-11, GEN-09, CLIM-01           INV-257         Allison Vitek         20181219-0013         GEN-03, GEN-11, GEN-09, CLIM-01           INV-258         Cynthia Meyer         20181219-0013         GEN-03, GEN-11, GEN-09, CLIM-01           INV-259         Gail Williams         20181219-0013         GEN-03, GEN-11, GEN-09, CLIM-01           INV-260         Gail Williams         20181219-0013         GEN-03, GEN-11, GEN-09, CLIM-01           INV-261         Michael Mager         20181219-0013         GEN-03, GEN-11, GEN-09, CLIM-01	INV-249	Alan Ogden	20181219-0011	GEN-03, GEN-11, GEN-09, CLIM-01
INV-252         Bettie Winsett         20181219-0013         GEN-03, GEN-11, GEN-09, CLIM-01           INV-253         Theresa Martinez         20181219-0013         GEN-08, GEN-03, GEN-11, GEN-09, CLIM-01           INV-254         Stephen Stoker         20181219-0013         GEN-03, GEN-11, GEN-09, CLIM-01           INV-255         Frederick Chase         20181219-0013         GEN-03, GEN-11, GEN-09, CLIM-01           INV-256         Debra Mccawley         20181219-0013         GEN-03, GEN-11, GEN-09, CLIM-01           INV-257         Allison Vitek         20181219-0013         GEN-03, GEN-11, GEN-09, CLIM-01           INV-258         Cynthia Meyer         20181219-0013         GEN-03, GEN-11, GEN-09, CLIM-01           INV-259         Gail Williams         20181219-0013         GEN-03, GEN-11, GEN-09, CLIM-01           INV-260         Gail Williams         20181219-0013         GEN-03, GEN-11, GEN-09, CLIM-01           INV-261         Michael Mager         20181219-0013         GEN-03, GEN-11, GEN-09, CLIM-01	INV-250	Margaret Tatum	20181219-0011	GEN-03, GEN-11, GEN-09, CLIM-01
INV-253Theresa Martinez20181219-0013GEN-08, GEN-03, GEN-11, GEN-09, CLIM-01INV-254Stephen Stoker20181219-0013GEN-03, GEN-11, GEN-09, CLIM-01INV-255Frederick Chase20181219-0013GEN-03, GEN-11, GEN-09, CLIM-01INV-256Debra Mccawley20181219-0013GEN-03, GEN-11, GEN-09, CLIM-01INV-257Allison Vitek20181219-0013GEN-03, GEN-11, GEN-09, CLIM-01INV-258Cynthia Meyer20181219-0013GEN-03, GEN-11, GEN-09, CLIM-01INV-259Gail Williams20181219-0013GEN-03, GEN-11, GEN-09, CLIM-01INV-260Gail Williams20181219-0013GEN-03, GEN-11, GEN-09, CLIM-01INV-261Michael Mager20181219-0013GEN-03, GEN-11, GEN-09, CLIM-01	INV-251	Kathleen Younghans	20181219-0013	GEN-03, GEN-11, GEN-09, CLIM-01
INV-254         Stephen Stoker         20181219-0013         GEN-03, GEN-11, GEN-09, CLIM-01           INV-255         Frederick Chase         20181219-0013         GEN-03, GEN-11, GEN-09, CLIM-01           INV-256         Debra Mccawley         20181219-0013         GEN-03, GEN-11, GEN-09, CLIM-01           INV-257         Allison Vitek         20181219-0013         GEN-03, GEN-11, GEN-09, CLIM-01           INV-258         Cynthia Meyer         20181219-0013         GEN-03, GEN-11, GEN-09, CLIM-01           INV-259         Gail Williams         20181219-0013         GEN-03, GEN-11, GEN-09, CLIM-01           INV-260         Gail Williams         20181219-0013         GEN-03, GEN-11, GEN-09, CLIM-01           INV-261         Michael Mager         20181219-0013         GEN-03, GEN-11, GEN-09, CLIM-01	INV-252	Bettie Winsett	20181219-0013	GEN-03, GEN-11, GEN-09, CLIM-01
INV-255         Frederick Chase         20181219-0013         GEN-03, GEN-11, GEN-09, CLIM-01           INV-256         Debra Mccawley         20181219-0013         GEN-03, GEN-11, GEN-09, CLIM-01           INV-257         Allison Vitek         20181219-0013         GEN-03, GEN-11, GEN-09, CLIM-01           INV-258         Cynthia Meyer         20181219-0013         GEN-03, GEN-11, GEN-09, CLIM-01           INV-259         Gail Williams         20181219-0013         GEN-03, GEN-11, GEN-09, CLIM-01           INV-260         Gail Williams         20181219-0013         GEN-03, GEN-11, GEN-09, CLIM-01           INV-261         Michael Mager         20181219-0013         GEN-03, GEN-11, GEN-09, CLIM-01	INV-253	Theresa Martinez	20181219-0013	GEN-08, GEN-03, GEN-11, GEN-09, CLIM-01
INV-256         Debra Mccawley         20181219-0013         GEN-03, GEN-11, GEN-09, CLIM-01           INV-257         Allison Vitek         20181219-0013         GEN-08, GEN-03, GEN-11, GEN-09, CLIM-01           INV-258         Cynthia Meyer         20181219-0013         GEN-03, GEN-11, GEN-09, CLIM-01           INV-259         Gail Williams         20181219-0013         GEN-03, GEN-11, GEN-09, CLIM-01           INV-260         Gail Williams         20181219-0013         GEN-03, GEN-11, GEN-09, CLIM-01           INV-261         Michael Mager         20181219-0013         GEN-03, GEN-11, GEN-09, CLIM-01	INV-254	Stephen Stoker	20181219-0013	GEN-03, GEN-11, GEN-09, CLIM-01
INV-257         Allison Vitek         20181219-0013         GEN-08, GEN-03, GEN-11, GEN-09, CLIM-01           INV-258         Cynthia Meyer         20181219-0013         GEN-03, GEN-11, GEN-09, CLIM-01           INV-259         Gail Williams         20181219-0013         GEN-03, GEN-11, GEN-09, CLIM-01           INV-260         Gail Williams         20181219-0013         GEN-03, GEN-11, GEN-09, CLIM-01           INV-261         Michael Mager         20181219-0013         GEN-03, GEN-11, GEN-09, CLIM-01	INV-255	Frederick Chase	20181219-0013	GEN-03, GEN-11, GEN-09, CLIM-01
INV-258         Cynthia Meyer         20181219-0013         GEN-03, GEN-11, GEN-09, CLIM-01           INV-259         Gail Williams         20181219-0013         GEN-03, GEN-11, GEN-09, CLIM-01           INV-260         Gail Williams         20181219-0013         GEN-03, GEN-11, GEN-09, CLIM-01           INV-261         Michael Mager         20181219-0013         GEN-03, GEN-11, GEN-09, CLIM-01	INV-256	Debra Mccawley	20181219-0013	GEN-03, GEN-11, GEN-09, CLIM-01
INV-259         Gail Williams         20181219-0013         GEN-03, GEN-11, GEN-09, CLIM-01           INV-260         Gail Williams         20181219-0013         GEN-03, GEN-11, GEN-09, CLIM-01           INV-261         Michael Mager         20181219-0013         GEN-03, GEN-11, GEN-09, CLIM-01	INV-257	Allison Vitek	20181219-0013	GEN-08, GEN-03, GEN-11, GEN-09, CLIM-01
INV-260         Gail Williams         20181219-0013         GEN-03, GEN-11, GEN-09, CLIM-01           INV-261         Michael Mager         20181219-0013         GEN-03, GEN-11, GEN-09, CLIM-01	INV-258	Cynthia Meyer	20181219-0013	GEN-03, GEN-11, GEN-09, CLIM-01
INV-261         Michael Mager         20181219-0013         GEN-03, GEN-11, GEN-09, CLIM-01	INV-259	Gail Williams	20181219-0013	GEN-03, GEN-11, GEN-09, CLIM-01
	INV-260	Gail Williams	20181219-0013	GEN-03, GEN-11, GEN-09, CLIM-01
INV-262         Darvin Oliver         20181219-0013         GEN-03, GEN-11, GEN-09, CLIM-01	INV-261	Michael Mager	20181219-0013	GEN-03, GEN-11, GEN-09, CLIM-01
	INV-262	Darvin Oliver	20181219-0013	GEN-03, GEN-11, GEN-09, CLIM-01

Letter Code	<b>Commenter Name/Affiliation</b>	Accession Number	Comment Code(s)
INV-263	Cathy Ramsey	20181219-0013	GEN-03, GEN-11, GEN-09, CLIM-01
INV-264	Bhuvanesh Bhatt	20181219-0013	GEN-08, GEN-03, GEN-11, GEN-09, CLIM-01
INV-265	Ashley Jones	20181219-0013	GEN-03, GEN-11, GEN-09, CLIM-01
INV-266	Betty Mcdugald	20181219-0013	GEN-03, GEN-11, GEN-09, CLIM-01
INV-267	Linda Charlton	20181219-0013	GEN-03, GEN-11, GEN-09, CLIM-01
INV-268	Brandy Gibbs	20181219-0013	GEN-03, GEN-11, GEN-09, CLIM-01
INV-269	Christian Rodriguez	20181219-0013	GEN-08, GEN-03, GEN-11, GEN-09, CLIM-01
INV-270	Ruth Keitz	20181219-0013	GEN-03, GEN-11, GEN-09, CLIM-01
INV-271	Greg Grubb	20181219-0013	GEN-03, GEN-11, GEN-09, CLIM-01
INV-272	Adriana Gonzalez	20181219-0013	GEN-03, GEN-11, GEN-09, CLIM-01
INV-273	Doug Simmer	20181219-0013	GEN-03, GEN-11, GEN-09, CLIM-01
INV-274	Beth Ann Sikes	20181219-0013	GEN-03, GEN-11, GEN-09, CLIM-01
INV-275	Megan O'Connell	20181219-0013	GEN-03, GEN-11, GEN-09, CLIM-01
INV-276	Richard Schlenk	20181219-0014	GEN-03, GEN-11, GEN-09, CLIM-01
INV-277	Jeremiah Stith	20181219-0014	GEN-03, GEN-11, GEN-09, CLIM-01
INV-278	Chris Soignier	20181219-0014	GEN-08, GEN-03, GEN-11, GEN-09, CLIM-01
INV-279	Enedelia Salinas	20181219-0014	GEN-03, GEN-11, GEN-09, CLIM-01
INV-280	Melanie Schuchart	20181219-0014	GEN-03, GEN-11, GEN-09, CLIM-01
INV-281	Ashley Beard	20181219-0014	GEN-03, GEN-11, GEN-09, CLIM-01
INV-282	Michelle Esposito	20181219-0014	GEN-03, GEN-11, GEN-09, CLIM-01
INV-283	Jonathan Sanders	20181219-0014	GEN-03, GEN-11, GEN-09, CLIM-01
INV-284	Nancy Latner	20181219-0014	GEN-03, GEN-11, GEN-09, CLIM-01
INV-285	Colleen Theriot	20181219-0014	GEN-08, GEN-03, GEN-11, GEN-09, CLIM-01
INV-286	Pam Wetzels	20181219-0014	GEN-03, GEN-11, GEN-09, CLIM-01
INV-287	Missy Elley	20181219-0014	GEN-03, GEN-11, GEN-09, CLIM-01
INV-288	Anthony Sanchez	20181219-0014	GEN-03, GEN-11, GEN-09, CLIM-01
INV-289	Hernan Ortega	20181219-0014	GEN-03, GEN-11, GEN-09, CLIM-01
INV-290	Grace Pruitt	20181219-0014	GEN-03, GEN-11, GEN-09, CLIM-01
INV-291	June Jensen	20181219-0014	GEN-03, GEN-11, GEN-09, CLIM-01
INV-292	Grace Cagle	20181219-0014	GEN-03, GEN-11, GEN-09, CLIM-01
INV-293	Jean Rothfusz	20181219-0014	GEN-03, GEN-11, GEN-09, CLIM-01
INV-294	Marisol Cervantes	20181219-0014	GEN-03, GEN-11, GEN-09, CLIM-01
INV-295	Terri Rose	20181219-0014	GEN-08, GEN-03, GEN-11, GEN-09, CLIM-01

INV-296         Alison Kirsch         20181219:0014         GEN-03, GEN-11, GEN-09, CLIM-01           INV-297         Tina Therlaque         20181219:0014         GEN-03, GEN-11, GEN-09, CLIM-01           INV-299         Diamond Flores         20181219:0014         GEN-03, GEN-11, GEN-09, CLIM-01           INV-299         Diamond Flores         20181219:0014         GEN-03, GEN-11, GEN-09, CLIM-01           INV-300         Debra Francis         20181219:0015         GEN-03, GEN-11, GEN-09, CLIM-01           INV-301         Lindu Hahus         20181219:0015         GEN-03, GEN-11, GEN-09, CLIM-01           INV-302         Mariel Q Davis         20181219:0015         GEN-03, GEN-11, GEN-09, CLIM-01           INV-303         Brian Schill         20181219:0015         GEN-03, GEN-11, GEN-09, CLIM-01           INV-304         David Powell         20181219:0015         GEN-03, GEN-11, GEN-09, CLIM-01           INV-305         Jennifer Nichols         20181219:0015         GEN-03, GEN-11, GEN-09, CLIM-01           INV-306         Gaye Holden         20181219:0015         GEN-03, GEN-11, GEN-09, CLIM-01           INV-307         Rebekah Farrell         20181219:0015         GEN-03, GEN-11, GEN-09, CLIM-01           INV-308         Suzanne Gil         20181219:0015         GEN-03, GEN-11, GEN-09, CLIM-01           INV-310	Letter Code	<b>Commenter Name/Affiliation</b>	Accession Number	Comment Code(s)
INV-298         Elizabeth Burnette         20181219-0014         GEN-03, GEN-11, GEN-09, CLIM-01           INV-299         Diamond Flores         20181219-0014         GEN-03, GEN-11, GEN-09, CLIM-01           INV-300         Debra Francis         20181219-0015         GEN-03, GEN-11, GEN-09, CLIM-01           INV-301         Linda Habus         20181219-0015         GEN-03, GEN-11, GEN-09, CLIM-01           INV-302         Mariel Q Davis         20181219-0015         GEN-03, GEN-11, GEN-09, CLIM-01           INV-303         Brian Schill         20181219-0015         GEN-03, GEN-11, GEN-09, CLIM-01           INV-304         David Powell         20181219-0015         GEN-03, GEN-11, GEN-09, CLIM-01           INV-305         Jennifer Nichols         20181219-0015         GEN-03, GEN-11, GEN-09, CLIM-01           INV-306         Gaye Holden         20181219-0015         GEN-03, GEN-11, GEN-09, CLIM-01           INV-307         Rebekah Farrell         20181219-0015         GEN-03, GEN-11, GEN-09, CLIM-01           INV-308         Suzanne Gil         20181219-0015         GEN-03, GEN-11, GEN-09, CLIM-01           INV-310         Debra Hollinger         20181219-0015         GEN-03, GEN-11, GEN-09, CLIM-01           INV-313         David Mohan         20181219-0015         GEN-03, GEN-11, GEN-09, CLIM-01           INV-	INV-296	Alison Kirsch	20181219-0014	GEN-03, GEN-11, GEN-09, CLIM-01
INV-299         Diamond Flores         20181219-0014         GEN-03, GEN-11, GEN-09, CLIM-01           INV-300         Debra Francis         20181219-0015         GEN-03, GEN-11, GEN-09, CLIM-01           INV-301         Linda Hahus         20181219-0015         GEN-03, GEN-11, GEN-09, CLIM-01           INV-302         Mariel Q Davis         20181219-0015         GEN-03, GEN-11, GEN-09, CLIM-01           INV-303         Brian Schill         20181219-0015         GEN-03, GEN-11, GEN-09, CLIM-01           INV-304         David Powell         20181219-0015         GEN-03, GEN-11, GEN-09, CLIM-01           INV-305         Jennifer Nichols         20181219-0015         GEN-03, GEN-11, GEN-09, CLIM-01           INV-306         Gaye Holden         20181219-0015         GEN-03, GEN-11, GEN-09, CLIM-01           INV-307         Rebekah Farrell         20181219-0015         GEN-03, GEN-11, GEN-09, CLIM-01           INV-308         Robert Baubs         20181219-0015         GEN-03, GEN-11, GEN-09, CLIM-01           INV-309         Suzance Gil         20181219-0015         GEN-03, GEN-11, GEN-09, CLIM-01           INV-310         Debra Hollinger         20181219-0015         GEN-03, GEN-11, GEN-09, CLIM-01           INV-313         David Mohan         20181219-0015         GEN-03, GEN-11, GEN-09, CLIM-01           INV-314 <td>INV-297</td> <td>Tina Therlaque</td> <td>20181219-0014</td> <td>GEN-03, GEN-11, GEN-09, CLIM-01</td>	INV-297	Tina Therlaque	20181219-0014	GEN-03, GEN-11, GEN-09, CLIM-01
INV-300         Debra Francis         20181219-0014         GEN-03, GEN-11, GEN-09, CLIM-01           INV-301         Linda Hahus         20181219-0015         GEN-03, GEN-11, GEN-09, CLIM-01           INV-302         Mariel Q Davis         20181219-0015         GEN-03, GEN-11, GEN-09, CLIM-01           INV-302         Brian Schill         20181219-0015         GEN-03, GEN-11, GEN-09, CLIM-01           INV-304         David Powell         20181219-0015         GEN-03, GEN-11, GEN-09, CLIM-01           INV-305         Jennifer Nichols         20181219-0015         GEN-03, GEN-11, GEN-09, CLIM-01           INV-306         Gaye Holden         20181219-0015         GEN-03, GEN-11, GEN-09, CLIM-01           INV-307         Rebeka Farell         20181219-0015         GEN-03, GEN-11, GEN-09, CLIM-01           INV-308         Robert Bauhs         20181219-0015         GEN-03, GEN-11, GEN-09, CLIM-01           INV-309         Suzanne Gil         20181219-0015         GEN-03, GEN-11, GEN-09, CLIM-01           INV-310         Debra Hollinger         20181219-0015         GEN-03, GEN-11, GEN-09, CLIM-01           INV-312         Gary Aten         20181219-0015         GEN-03, GEN-11, GEN-09, CLIM-01           INV-313         David Mohan         20181219-0015         GEN-03, GEN-11, GEN-09, CLIM-01           INV-314	INV-298	Elizabeth Burnette	20181219-0014	GEN-03, GEN-11, GEN-09, CLIM-01
INV-301         Linda Hahus         20181219-0015         GEN-03, GEN-11, GEN-09, CLIM-01           INV-302         Mariel Q Davis         20181219-0015         GEN-08, GEN-03, GEN-11, GEN-09, CLIM-01           INV-303         Brian Schill         20181219-0015         GEN-03, GEN-11, GEN-09, CLIM-01           INV-304         David Powell         20181219-0015         GEN-03, GEN-11, GEN-09, CLIM-01           INV-305         Jennifer Nichols         20181219-0015         GEN-03, GEN-11, GEN-09, CLIM-01           INV-306         Gaye Holden         20181219-0015         GEN-03, GEN-11, GEN-09, CLIM-01           INV-307         Rebekah Farrell         20181219-0015         GEN-03, GEN-11, GEN-09, CLIM-01           INV-308         Robert Bauhs         20181219-0015         GEN-03, GEN-11, GEN-09, CLIM-01           INV-308         Robert Bauhs         20181219-0015         GEN-03, GEN-11, GEN-09, CLIM-01           INV-310         Debra Hollinger         20181219-0015         GEN-03, GEN-11, GEN-09, CLIM-01           INV-312         Gary Aten         20181219-0015         GEN-03, GEN-11, GEN-09, CLIM-01           INV-312         Gary Aten         20181219-0015         GEN-03, GEN-11, GEN-09, CLIM-01           INV-314         Bianca Marcuccino-Walsh         20181219-0015         GEN-03, GEN-11, GEN-09, CLIM-01 <t< td=""><td>INV-299</td><td>Diamond Flores</td><td>20181219-0014</td><td>GEN-03, GEN-11, GEN-09, CLIM-01</td></t<>	INV-299	Diamond Flores	20181219-0014	GEN-03, GEN-11, GEN-09, CLIM-01
INV-302         Mariel Q Davis         20181219-0015         GEN-08, GEN-03, GEN-11, GEN-09, CLIM-01           INV-303         Brian Schill         20181219-0015         GEN-03, GEN-11, GEN-09, CLIM-01           INV-304         David Powell         20181219-0015         GEN-03, GEN-11, GEN-09, CLIM-01           INV-305         Jennifer Nichols         20181219-0015         GEN-03, GEN-11, GEN-09, CLIM-01           INV-306         Gaye Holden         20181219-0015         GEN-03, GEN-11, GEN-09, CLIM-01           INV-307         Rebekah Farrell         20181219-0015         GEN-03, GEN-11, GEN-09, CLIM-01           INV-308         Robert Bauhs         20181219-0015         GEN-03, GEN-11, GEN-09, CLIM-01           INV-309         Suzanne Gil         20181219-0015         GEN-03, GEN-11, GEN-09, CLIM-01           INV-310         Debra Hollinger         20181219-0015         GEN-03, GEN-11, GEN-09, CLIM-01           INV-311         Carol Denning         20181219-0015         GEN-03, GEN-11, GEN-09, CLIM-01           INV-313         David Mohan         20181219-0015         GEN-03, GEN-11, GEN-09, CLIM-01           INV-314         Bianca Marcuccino-Walsh         20181219-0015         GEN-03, GEN-11, GEN-09, CLIM-01           INV-315         Marie Palos         20181219-0015         GEN-03, GEN-11, GEN-09, CLIM-01	INV-300	Debra Francis	20181219-0014	GEN-03, GEN-11, GEN-09, CLIM-01
INV-303         Brian Schill         20181219-0015         GEN-03, GEN-11, GEN-09, CLIM-01           INV-304         David Powell         20181219-0015         GEN-03, GEN-11, GEN-09, CLIM-01           INV-305         Jennifer Nichols         20181219-0015         GEN-03, GEN-11, GEN-09, CLIM-01           INV-306         Gaye Holden         20181219-0015         GEN-03, GEN-11, GEN-09, CLIM-01           INV-307         Rebekah Farrell         20181219-0015         GEN-03, GEN-11, GEN-09, CLIM-01           INV-308         Robert Bauhs         20181219-0015         GEN-03, GEN-11, GEN-09, CLIM-01           INV-309         Suzanne Gil         20181219-0015         GEN-03, GEN-11, GEN-09, CLIM-01           INV-310         Debra Hollinger         20181219-0015         GEN-03, GEN-11, GEN-09, CLIM-01           INV-311         Carol Denning         20181219-0015         GEN-03, GEN-11, GEN-09, CLIM-01           INV-313         David Mohan         20181219-0015         GEN-03, GEN-11, GEN-09, CLIM-01           INV-314         Bianca Marcuccino-Walsh         20181219-0015         GEN-03, GEN-11, GEN-09, CLIM-01           INV-315         Marie Palos         20181219-0015         GEN-03, GEN-11, GEN-09, CLIM-01           INV-316         Ling Zhu         20181219-0015         GEN-03, GEN-11, GEN-09, CLIM-01           INV-317	INV-301	Linda Hahus	20181219-0015	GEN-03, GEN-11, GEN-09, CLIM-01
INV-304         David Powell         20181219-0015         GEN-03, GEN-11, GEN-09, CLIM-01           INV-305         Jennifer Nichols         20181219-0015         GEN-03, GEN-11, GEN-09, CLIM-01           INV-306         Gaye Holden         20181219-0015         GEN-03, GEN-11, GEN-09, CLIM-01           INV-307         Rebekah Farrell         20181219-0015         GEN-03, GEN-11, GEN-09, CLIM-01           INV-308         Robert Bauhs         20181219-0015         GEN-03, GEN-11, GEN-09, CLIM-01           INV-309         Suzanne Gil         20181219-0015         GEN-03, GEN-11, GEN-09, CLIM-01           INV-310         Debra Hollinger         20181219-0015         GEN-03, GEN-11, GEN-09, CLIM-01           INV-311         Carol Denning         20181219-0015         GEN-03, GEN-11, GEN-09, CLIM-01           INV-312         Gary Aten         20181219-0015         GEN-03, GEN-11, GEN-09, CLIM-01           INV-313         David Mohan         20181219-0015         GEN-03, GEN-11, GEN-09, CLIM-01           INV-314         Bianca Marcuccino-Walsh         20181219-0015         GEN-03, GEN-11, GEN-09, CLIM-01           INV-315         Marie Palos         20181219-0015         GEN-03, GEN-11, GEN-09, CLIM-01           INV-316         Ling Zhu         20181219-0015         GEN-03, GEN-11, GEN-09, CLIM-01           INV-318 <td>INV-302</td> <td>Mariel Q Davis</td> <td>20181219-0015</td> <td>GEN-08, GEN-03, GEN-11, GEN-09, CLIM-01</td>	INV-302	Mariel Q Davis	20181219-0015	GEN-08, GEN-03, GEN-11, GEN-09, CLIM-01
INV-305         Jennifer Nichols         20181219-0015         GEN-03, GEN-11, GEN-09, CLIM-01           INV-306         Gaye Holden         20181219-0015         GEN-03, GEN-11, GEN-09, CLIM-01           INV-307         Rebekah Farrell         20181219-0015         GEN-03, GEN-11, GEN-09, CLIM-01           INV-308         Robert Bauhs         20181219-0015         GEN-03, GEN-11, GEN-09, CLIM-01           INV-309         Suzame Gil         20181219-0015         GEN-03, GEN-11, GEN-09, CLIM-01           INV-310         Debra Hollinger         20181219-0015         GEN-03, GEN-11, GEN-09, CLIM-01           INV-311         Carol Denning         20181219-0015         GEN-03, GEN-11, GEN-09, CLIM-01           INV-312         Gary Aten         20181219-0015         GEN-03, GEN-11, GEN-09, CLIM-01           INV-313         David Mohan         20181219-0015         GEN-03, GEN-11, GEN-09, CLIM-01           INV-314         Bianca Marcuccino-Walsh         20181219-0015         GEN-03, GEN-11, GEN-09, CLIM-01           INV-314         Bianca Marcuccino-Walsh         20181219-0015         GEN-03, GEN-11, GEN-09, CLIM-01           INV-315         Marie Palos         20181219-0015         GEN-03, GEN-11, GEN-09, CLIM-01           INV-316         Ling Zhu         20181219-0015         GEN-03, GEN-11, GEN-09, CLIM-01	INV-303	Brian Schill	20181219-0015	GEN-03, GEN-11, GEN-09, CLIM-01
INV-306         Gaye Holden         20181219-0015         GEN-03, GEN-11, GEN-09, CLIM-01           INV-307         Rebekah Farrell         20181219-0015         GEN-03, GEN-11, GEN-09, CLIM-01           INV-308         Robert Bauhs         20181219-0015         GEN-03, GEN-11, GEN-09, CLIM-01           INV-309         Suzanne Gil         20181219-0015         GEN-03, GEN-11, GEN-09, CLIM-01           INV-310         Debra Hollinger         20181219-0015         GEN-03, GEN-11, GEN-09, CLIM-01           INV-311         Carol Denning         20181219-0015         GEN-03, GEN-11, GEN-09, CLIM-01           INV-312         Gary Aten         20181219-0015         GEN-03, GEN-11, GEN-09, CLIM-01           INV-313         David Mohan         20181219-0015         GEN-03, GEN-11, GEN-09, CLIM-01           INV-314         Bianca Marcuccino-Walsh         20181219-0015         GEN-03, GEN-11, GEN-09, CLIM-01           INV-315         Marie Palos         20181219-0015         GEN-03, GEN-11, GEN-09, CLIM-01           INV-315         Marie Palos         20181219-0015         GEN-03, GEN-11, GEN-09, CLIM-01           INV-314         Bianca Marcuccino-Walsh         20181219-0015         GEN-03, GEN-11, GEN-09, CLIM-01           INV-315         Marie Palos         20181219-0015         GEN-03, GEN-11, GEN-09, CLIM-01           I	INV-304	David Powell	20181219-0015	GEN-03, GEN-11, GEN-09, CLIM-01
INV-307         Rebekah Farrell         20181219-0015         GEN-03, GEN-11, GEN-09, CLIM-01           INV-308         Robert Bauhs         20181219-0015         GEN-03, GEN-11, GEN-09, CLIM-01           INV-309         Suzanne Gil         20181219-0015         GEN-03, GEN-11, GEN-09, CLIM-01           INV-310         Debra Hollinger         20181219-0015         GEN-03, GEN-11, GEN-09, CLIM-01           INV-311         Carol Denning         20181219-0015         GEN-03, GEN-11, GEN-09, CLIM-01           INV-312         Gary Aten         20181219-0015         GEN-03, GEN-11, GEN-09, CLIM-01           INV-313         David Mohan         20181219-0015         GEN-03, GEN-11, GEN-09, CLIM-01           INV-314         Bianca Marcuccino-Walsh         20181219-0015         GEN-03, GEN-11, GEN-09, CLIM-01           INV-315         Marie Palos         20181219-0015         GEN-03, GEN-11, GEN-09, CLIM-01           INV-316         Ling Zhu         20181219-0015         GEN-03, GEN-11, GEN-09, CLIM-01           INV-317         Michael & Jeanne Galvin         20181219-0015         GEN-03, GEN-11, GEN-09, CLIM-01           INV-318         judith Bentancourt         20181219-0015         GEN-03, GEN-11, GEN-09, CLIM-01           INV-320         Raynae Baker         20181219-0015         GEN-03, GEN-11, GEN-09, CLIM-01	INV-305	Jennifer Nichols	20181219-0015	GEN-03, GEN-11, GEN-09, CLIM-01
INV-308         Robert Bauhs         20181219-0015         GEN-03, GEN-11, GEN-09, CLIM-01           INV-309         Suzanne Gil         20181219-0015         GEN-03, GEN-11, GEN-09, CLIM-01           INV-310         Debra Hollinger         20181219-0015         GEN-03, GEN-11, GEN-09, CLIM-01           INV-311         Carol Denning         20181219-0015         GEN-03, GEN-11, GEN-09, CLIM-01           INV-312         Gary Aten         20181219-0015         GEN-03, GEN-11, GEN-09, CLIM-01           INV-313         David Mohan         20181219-0015         GEN-03, GEN-11, GEN-09, CLIM-01           INV-314         Bianca Marcuccino-Walsh         20181219-0015         GEN-03, GEN-11, GEN-09, CLIM-01           INV-315         Marie Palos         20181219-0015         GEN-03, GEN-11, GEN-09, CLIM-01           INV-316         Ling Zhu         20181219-0015         GEN-03, GEN-11, GEN-09, CLIM-01           INV-317         Michael & Jeanne Galvin         20181219-0015         GEN-03, GEN-11, GEN-09, CLIM-01           INV-319         Susan Thorn         20181219-0015         GEN-03, GEN-11, GEN-09, CLIM-01           INV-320         Raynae Baker         20181219-0015         GEN-03, GEN-11, GEN-09, CLIM-01           INV-321         Jensie Madden         20181219-0015         GEN-03, GEN-11, GEN-09, CLIM-01           INV-3	INV-306	Gaye Holden	20181219-0015	GEN-03, GEN-11, GEN-09, CLIM-01
INV-309         Suzanne Gil         20181219-0015         GEN-03, GEN-11, GEN-09, CLIM-01           INV-310         Debra Hollinger         20181219-0015         GEN-03, GEN-11, GEN-09, CLIM-01           INV-311         Carol Denning         20181219-0015         GEN-03, GEN-11, GEN-09, CLIM-01           INV-312         Gary Aten         20181219-0015         GEN-03, GEN-11, GEN-09, CLIM-01           INV-313         David Mohan         20181219-0015         GEN-03, GEN-11, GEN-09, CLIM-01           INV-314         Bianca Marcuccino-Walsh         20181219-0015         GEN-03, GEN-11, GEN-09, CLIM-01           INV-315         Marie Palos         20181219-0015         GEN-03, GEN-11, GEN-09, CLIM-01           INV-316         Ling Zhu         20181219-0015         GEN-03, GEN-11, GEN-09, CLIM-01           INV-317         Michael & Jeanne Galvin         20181219-0015         GEN-03, GEN-11, GEN-09, CLIM-01           INV-318         judith Bentancourt         20181219-0015         GEN-03, GEN-11, GEN-09, CLIM-01           INV-320         Raynae Baker         20181219-0015         GEN-03, GEN-11, GEN-09, CLIM-01           INV-321         Jensie Madden         20181219-0015         GEN-03, GEN-11, GEN-09, CLIM-01           INV-322         Linda Olsoe         20181219-0015         GEN-03, GEN-11, GEN-09, CLIM-01 <td< td=""><td>INV-307</td><td>Rebekah Farrell</td><td>20181219-0015</td><td>GEN-03, GEN-11, GEN-09, CLIM-01</td></td<>	INV-307	Rebekah Farrell	20181219-0015	GEN-03, GEN-11, GEN-09, CLIM-01
INV-310         Debra Hollinger         20181219-0015         GEN-03, GEN-11, GEN-09, CLIM-01           INV-311         Carol Denning         20181219-0015         GEN-03, GEN-11, GEN-09, CLIM-01           INV-312         Gary Aten         20181219-0015         GEN-03, GEN-11, GEN-09, CLIM-01           INV-313         David Mohan         20181219-0015         GEN-03, GEN-11, GEN-09, CLIM-01           INV-314         Bianca Marcuccino-Walsh         20181219-0015         GEN-03, GEN-11, GEN-09, CLIM-01           INV-315         Marie Palos         20181219-0015         GEN-03, GEN-11, GEN-09, CLIM-01           INV-316         Ling Zhu         20181219-0015         GEN-03, GEN-11, GEN-09, CLIM-01           INV-317         Michael & Jeanne Galvin         20181219-0015         GEN-03, GEN-11, GEN-09, CLIM-01           INV-318         judith Bentancourt         20181219-0015         GEN-03, GEN-11, GEN-09, CLIM-01           INV-319         Susan Thorn         20181219-0015         GEN-03, GEN-11, GEN-09, CLIM-01           INV-320         Raynae Baker         20181219-0015         GEN-03, GEN-11, GEN-09, CLIM-01           INV-322         Linda Olsoe         20181219-0015         GEN-03, GEN-11, GEN-09, CLIM-01           INV-323         Elizabeth Venable         20181219-0015         GEN-03, GEN-11, GEN-09, CLIM-01	INV-308	Robert Bauhs	20181219-0015	GEN-03, GEN-11, GEN-09, CLIM-01
INV-311         Carol Denning         20181219-0015         GEN-03, GEN-11, GEN-09, CLIM-01           INV-312         Gary Aten         20181219-0015         GEN-03, GEN-11, GEN-09, CLIM-01           INV-313         David Mohan         20181219-0015         GEN-03, GEN-11, GEN-09, CLIM-01           INV-314         Bianca Marcuccino-Walsh         20181219-0015         GEN-03, GEN-11, GEN-09, CLIM-01           INV-315         Marie Palos         20181219-0015         GEN-03, GEN-11, GEN-09, CLIM-01           INV-316         Ling Zhu         20181219-0015         GEN-03, GEN-11, GEN-09, CLIM-01           INV-317         Michael & Jeanne Galvin         20181219-0015         GEN-03, GEN-11, GEN-09, CLIM-01           INV-318         judith Bentancourt         20181219-0015         GEN-03, GEN-11, GEN-09, CLIM-01           INV-319         Susan Thorn         20181219-0015         GEN-03, GEN-11, GEN-09, CLIM-01           INV-320         Raynae Baker         20181219-0015         GEN-03, GEN-11, GEN-09, CLIM-01           INV-321         Jensie Madden         20181219-0015         GEN-03, GEN-11, GEN-09, CLIM-01           INV-322         Linda Olsoe         20181219-0015         GEN-03, GEN-11, GEN-09, CLIM-01           INV-323         Elizabeth Venable         20181219-0015         GEN-03, GEN-11, GEN-09, CLIM-01           <	INV-309	Suzanne Gil	20181219-0015	GEN-03, GEN-11, GEN-09, CLIM-01
INV-312         Gary Aten         20181219-0015         GEN-03, GEN-11, GEN-09, CLIM-01           INV-313         David Mohan         20181219-0015         GEN-03, GEN-11, GEN-09, CLIM-01           INV-314         Bianca Marcuccino-Walsh         20181219-0015         GEN-03, GEN-11, GEN-09, CLIM-01           INV-315         Marie Palos         20181219-0015         GEN-03, GEN-11, GEN-09, CLIM-01           INV-315         Marie Palos         20181219-0015         GEN-03, GEN-11, GEN-09, CLIM-01           INV-316         Ling Zhu         20181219-0015         GEN-03, GEN-11, GEN-09, CLIM-01           INV-317         Michael & Jeanne Galvin         20181219-0015         GEN-03, GEN-11, GEN-09, CLIM-01           INV-318         judith Bentancourt         20181219-0015         GEN-03, GEN-11, GEN-09, CLIM-01           INV-319         Susan Thorn         20181219-0015         GEN-03, GEN-11, GEN-09, CLIM-01           INV-320         Raynae Baker         20181219-0015         GEN-03, GEN-11, GEN-09, CLIM-01           INV-321         Jensie Madden         20181219-0015         GEN-03, GEN-11, GEN-09, CLIM-01           INV-322         Linda Olsoe         20181219-0015         GEN-03, GEN-11, GEN-09, CLIM-01           INV-323         Elizabeth Venable         20181219-0015         GEN-03, GEN-11, GEN-09, CLIM-01 <td< td=""><td>INV-310</td><td>Debra Hollinger</td><td>20181219-0015</td><td>GEN-03, GEN-11, GEN-09, CLIM-01</td></td<>	INV-310	Debra Hollinger	20181219-0015	GEN-03, GEN-11, GEN-09, CLIM-01
INV-313         David Mohan         20181219-0015         GEN-03, GEN-11, GEN-09, CLIM-01           INV-314         Bianca Marcuccino-Walsh         20181219-0015         GEN-03, GEN-11, GEN-09, CLIM-01           INV-315         Marie Palos         20181219-0015         GEN-03, GEN-11, GEN-09, CLIM-01           INV-316         Ling Zhu         20181219-0015         GEN-03, GEN-11, GEN-09, CLIM-01           INV-316         Jing Zhu         20181219-0015         GEN-03, GEN-11, GEN-09, CLIM-01           INV-317         Michael & Jeanne Galvin         20181219-0015         GEN-03, GEN-11, GEN-09, CLIM-01           INV-318         judith Bentancourt         20181219-0015         GEN-03, GEN-11, GEN-09, CLIM-01           INV-319         Susan Thorn         20181219-0015         GEN-03, GEN-11, GEN-09, CLIM-01           INV-320         Raynae Baker         20181219-0015         GEN-03, GEN-11, GEN-09, CLIM-01           INV-321         Jensie Madden         20181219-0015         GEN-03, GEN-11, GEN-09, CLIM-01           INV-322         Linda Olsoe         20181219-0015         GEN-03, GEN-11, GEN-09, CLIM-01           INV-323         Elizabeth Venable         20181219-0015         GEN-03, GEN-11, GEN-09, CLIM-01           INV-324         Eugenia Schuler         20181219-0015         GEN-03, GEN-11, GEN-09, CLIM-01	INV-311	Carol Denning	20181219-0015	GEN-03, GEN-11, GEN-09, CLIM-01
INV-314         Bianca Marcuccino-Walsh         20181219-0015         GEN-03, GEN-11, GEN-09, CLIM-01           INV-315         Marie Palos         20181219-0015         GEN-03, GEN-11, GEN-09, CLIM-01           INV-316         Ling Zhu         20181219-0015         GEN-03, GEN-11, GEN-09, CLIM-01           INV-317         Michael & Jeanne Galvin         20181219-0015         GEN-03, GEN-11, GEN-09, CLIM-01           INV-318         judith Bentancourt         20181219-0015         GEN-03, GEN-11, GEN-09, CLIM-01           INV-319         Susan Thorn         20181219-0015         GEN-03, GEN-11, GEN-09, CLIM-01           INV-320         Raynae Baker         20181219-0015         GEN-03, GEN-11, GEN-09, CLIM-01           INV-321         Jensie Madden         20181219-0015         GEN-03, GEN-11, GEN-09, CLIM-01           INV-322         Linda Olsoe         20181219-0015         GEN-03, GEN-11, GEN-09, CLIM-01           INV-323         Elizabeth Venable         20181219-0015         GEN-03, GEN-11, GEN-09, CLIM-01           INV-324         Eugenia Schuler         20181219-0015         GEN-03, GEN-11, GEN-09, CLIM-01           INV-325         Jack Elam         20181219-0015         GEN-03, GEN-11, GEN-09, CLIM-01           INV-326         Camilla Figueroa         20181219-0015         GEN-03, GEN-11, GEN-09, CLIM-01	INV-312	Gary Aten	20181219-0015	GEN-03, GEN-11, GEN-09, CLIM-01
INV-315Marie Palos20181219-0015GEN-03, GEN-11, GEN-09, CLIM-01INV-316Ling Zhu20181219-0015GEN-03, GEN-11, GEN-09, CLIM-01INV-317Michael & Jeanne Galvin20181219-0015GEN-03, GEN-11, GEN-09, CLIM-01INV-318judith Bentancourt20181219-0015GEN-03, GEN-11, GEN-09, CLIM-01INV-319Susan Thorn20181219-0015GEN-03, GEN-11, GEN-09, CLIM-01INV-320Raynae Baker20181219-0015GEN-03, GEN-11, GEN-09, CLIM-01INV-321Jensie Madden20181219-0015GEN-03, GEN-11, GEN-09, CLIM-01INV-322Linda Olsoe20181219-0015GEN-03, GEN-11, GEN-09, CLIM-01INV-323Elizabeth Venable20181219-0015GEN-03, GEN-11, GEN-09, CLIM-01INV-324Eugenia Schuler20181219-0015GEN-03, GEN-11, GEN-09, CLIM-01INV-325Jack Elam20181219-0015GEN-03, GEN-11, GEN-09, CLIM-01INV-326Camilla Figueroa20181219-0016GEN-03, GEN-11, GEN-09, CLIM-01INV-327David Mulcihy20181219-0016GEN-03, GEN-11, GEN-09, CLIM-01	INV-313	David Mohan	20181219-0015	GEN-03, GEN-11, GEN-09, CLIM-01
INV-316Ling Zhu20181219-0015GEN-03, GEN-11, GEN-09, CLIM-01INV-317Michael & Jeanne Galvin20181219-0015GEN-03, GEN-11, GEN-09, CLIM-01INV-318judith Bentancourt20181219-0015GEN-03, GEN-11, GEN-09, CLIM-01INV-319Susan Thorn20181219-0015GEN-03, GEN-11, GEN-09, CLIM-01INV-320Raynae Baker20181219-0015GEN-03, GEN-11, GEN-09, CLIM-01INV-321Jensie Madden20181219-0015GEN-03, GEN-11, GEN-09, CLIM-01INV-322Linda Olsoe20181219-0015GEN-03, GEN-11, GEN-09, CLIM-01INV-323Elizabeth Venable20181219-0015GEN-03, GEN-11, GEN-09, CLIM-01INV-324Eugenia Schuler20181219-0015GEN-03, GEN-11, GEN-09, CLIM-01INV-325Jack Elam20181219-0015GEN-03, GEN-11, GEN-09, CLIM-01INV-326Camilla Figueroa20181219-0016GEN-03, GEN-11, GEN-09, CLIM-01INV-327David Mulcihy20181219-0016GEN-03, GEN-11, GEN-09, CLIM-01	INV-314	Bianca Marcuccino-Walsh	20181219-0015	GEN-03, GEN-11, GEN-09, CLIM-01
INV-317         Michael & Jeanne Galvin         20181219-0015         GEN-03, GEN-11, GEN-09, CLIM-01           INV-318         judith Bentancourt         20181219-0015         GEN-03, GEN-11, GEN-09, CLIM-01           INV-319         Susan Thorn         20181219-0015         GEN-03, GEN-11, GEN-09, CLIM-01           INV-320         Raynae Baker         20181219-0015         GEN-03, GEN-11, GEN-09, CLIM-01           INV-321         Jensie Madden         20181219-0015         GEN-03, GEN-11, GEN-09, CLIM-01           INV-322         Linda Olsoe         20181219-0015         GEN-03, GEN-11, GEN-09, CLIM-01           INV-323         Elizabeth Venable         20181219-0015         GEN-03, GEN-11, GEN-09, CLIM-01           INV-324         Eugenia Schuler         20181219-0015         GEN-03, GEN-11, GEN-09, CLIM-01           INV-325         Jack Elam         20181219-0015         GEN-03, GEN-11, GEN-09, CLIM-01           INV-326         Camilla Figueroa         20181219-0015         GEN-03, GEN-11, GEN-09, CLIM-01           INV-327         David Mulcihy         20181219-0016         GEN-03, GEN-11, GEN-09, CLIM-01	INV-315	Marie Palos	20181219-0015	GEN-03, GEN-11, GEN-09, CLIM-01
INV-318judith Bentancourt20181219-0015GEN-03, GEN-11, GEN-09, CLIM-01INV-319Susan Thorn20181219-0015GEN-03, GEN-11, GEN-09, CLIM-01INV-320Raynae Baker20181219-0015GEN-03, GEN-11, GEN-09, CLIM-01INV-321Jensie Madden20181219-0015GEN-03, GEN-11, GEN-09, CLIM-01INV-322Linda Olsoe20181219-0015GEN-03, GEN-11, GEN-09, CLIM-01INV-323Elizabeth Venable20181219-0015GEN-03, GEN-11, GEN-09, CLIM-01INV-324Eugenia Schuler20181219-0015GEN-03, GEN-11, GEN-09, CLIM-01INV-325Jack Elam20181219-0015GEN-03, GEN-11, GEN-09, CLIM-01INV-326Camilla Figueroa20181219-0016GEN-03, GEN-11, GEN-09, CLIM-01INV-327David Mulcihy20181219-0016GEN-03, GEN-11, GEN-09, CLIM-01	INV-316	Ling Zhu	20181219-0015	GEN-03, GEN-11, GEN-09, CLIM-01
INV-319         Susan Thorn         20181219-0015         GEN-03, GEN-11, GEN-09, CLIM-01           INV-320         Raynae Baker         20181219-0015         GEN-03, GEN-11, GEN-09, CLIM-01           INV-321         Jensie Madden         20181219-0015         GEN-03, GEN-11, GEN-09, CLIM-01           INV-322         Linda Olsoe         20181219-0015         GEN-03, GEN-11, GEN-09, CLIM-01           INV-323         Elizabeth Venable         20181219-0015         GEN-03, GEN-11, GEN-09, CLIM-01           INV-324         Eugenia Schuler         20181219-0015         GEN-03, GEN-11, GEN-09, CLIM-01           INV-325         Jack Elam         20181219-0015         GEN-03, GEN-11, GEN-09, CLIM-01           INV-326         Camilla Figueroa         20181219-0016         GEN-03, GEN-11, GEN-09, CLIM-01           INV-327         David Mulcihy         20181219-0016         GEN-03, GEN-11, GEN-09, CLIM-01	INV-317	Michael & Jeanne Galvin	20181219-0015	GEN-03, GEN-11, GEN-09, CLIM-01
INV-320         Raynae Baker         20181219-0015         GEN-03, GEN-11, GEN-09, CLIM-01           INV-321         Jensie Madden         20181219-0015         GEN-03, GEN-11, GEN-09, CLIM-01           INV-322         Linda Olsoe         20181219-0015         GEN-03, GEN-11, GEN-09, CLIM-01           INV-323         Elizabeth Venable         20181219-0015         GEN-03, GEN-11, GEN-09, CLIM-01           INV-324         Eugenia Schuler         20181219-0015         GEN-03, GEN-11, GEN-09, CLIM-01           INV-325         Jack Elam         20181219-0015         GEN-03, GEN-11, GEN-09, CLIM-01           INV-326         Camilla Figueroa         20181219-0016         GEN-03, GEN-11, GEN-09, CLIM-01           INV-327         David Mulcihy         20181219-0016         GEN-03, GEN-11, GEN-09, CLIM-01	INV-318	judith Bentancourt	20181219-0015	GEN-03, GEN-11, GEN-09, CLIM-01
INV-321         Jensie Madden         20181219-0015         GEN-03, GEN-11, GEN-09, CLIM-01           INV-322         Linda Olsoe         20181219-0015         GEN-03, GEN-11, GEN-09, CLIM-01           INV-323         Elizabeth Venable         20181219-0015         GEN-08, GEN-03, GEN-11, GEN-09, CLIM-01           INV-324         Eugenia Schuler         20181219-0015         GEN-03, GEN-11, GEN-09, CLIM-01           INV-325         Jack Elam         20181219-0015         GEN-03, GEN-11, GEN-09, CLIM-01           INV-326         Camilla Figueroa         20181219-0016         GEN-03, GEN-11, GEN-09, CLIM-01           INV-327         David Mulcihy         20181219-0016         GEN-03, GEN-11, GEN-09, CLIM-01	INV-319	Susan Thorn	20181219-0015	GEN-03, GEN-11, GEN-09, CLIM-01
INV-322Linda Olsoe20181219-0015GEN-03, GEN-11, GEN-09, CLIM-01INV-323Elizabeth Venable20181219-0015GEN-08, GEN-03, GEN-11, GEN-09, CLIM-01INV-324Eugenia Schuler20181219-0015GEN-03, GEN-11, GEN-09, CLIM-01INV-325Jack Elam20181219-0015GEN-03, GEN-11, GEN-09, CLIM-01INV-326Camilla Figueroa20181219-0016GEN-03, GEN-11, GEN-09, CLIM-01INV-327David Mulcihy20181219-0016GEN-03, GEN-11, GEN-09, CLIM-01	INV-320	Raynae Baker	20181219-0015	GEN-03, GEN-11, GEN-09, CLIM-01
INV-323         Elizabeth Venable         20181219-0015         GEN-08, GEN-03, GEN-11, GEN-09, CLIM-01           INV-324         Eugenia Schuler         20181219-0015         GEN-03, GEN-11, GEN-09, CLIM-01           INV-325         Jack Elam         20181219-0015         GEN-03, GEN-11, GEN-09, CLIM-01           INV-326         Camilla Figueroa         20181219-0016         GEN-03, GEN-11, GEN-09, CLIM-01           INV-327         David Mulcihy         20181219-0016         GEN-03, GEN-11, GEN-09, CLIM-01	INV-321	Jensie Madden	20181219-0015	GEN-03, GEN-11, GEN-09, CLIM-01
INV-324         Eugenia Schuler         20181219-0015         GEN-03, GEN-11, GEN-09, CLIM-01           INV-325         Jack Elam         20181219-0015         GEN-03, GEN-11, GEN-09, CLIM-01           INV-326         Camilla Figueroa         20181219-0016         GEN-03, GEN-11, GEN-09, CLIM-01           INV-327         David Mulcihy         20181219-0016         GEN-03, GEN-11, GEN-09, CLIM-01	INV-322	Linda Olsoe	20181219-0015	GEN-03, GEN-11, GEN-09, CLIM-01
INV-325         Jack Elam         20181219-0015         GEN-03, GEN-11, GEN-09, CLIM-01           INV-326         Camilla Figueroa         20181219-0016         GEN-03, GEN-11, GEN-09, CLIM-01           INV-327         David Mulcihy         20181219-0016         GEN-03, GEN-11, GEN-09, CLIM-01	INV-323	Elizabeth Venable	20181219-0015	GEN-08, GEN-03, GEN-11, GEN-09, CLIM-01
INV-326         Camilla Figueroa         20181219-0016         GEN-03, GEN-11, GEN-09, CLIM-01           INV-327         David Mulcihy         20181219-0016         GEN-03, GEN-11, GEN-09, CLIM-01	INV-324	Eugenia Schuler	20181219-0015	GEN-03, GEN-11, GEN-09, CLIM-01
INV-327         David Mulcihy         20181219-0016         GEN-03, GEN-11, GEN-09, CLIM-01	INV-325	Jack Elam	20181219-0015	GEN-03, GEN-11, GEN-09, CLIM-01
· · · · · · · · · · · · · · · · · · ·	INV-326	Camilla Figueroa	20181219-0016	GEN-03, GEN-11, GEN-09, CLIM-01
INV-328         Phyllis Sanders         20181219-0016         GEN-03, GEN-11, GEN-09, CLIM-01	INV-327	David Mulcihy	20181219-0016	GEN-03, GEN-11, GEN-09, CLIM-01
	INV-328	Phyllis Sanders	20181219-0016	GEN-03, GEN-11, GEN-09, CLIM-01

INV-329         No Name Given         20181219-0016         GEN-03, GEN-11, GEN-09, CLIM-01           INV-330         Mackenzie Crone         20181219-0016         GEN-03, GEN-11, GEN-09, CLIM-01           INV-331         Roberto Salazar         20181219-0016         GEN-03, GEN-11, GEN-09, CLIM-01           INV-332         Martha Honey         20181219-0016         GEN-03, GEN-11, GEN-09, CLIM-01           INV-334         Linda Brust         20181219-0016         GEN-03, GEN-11, GEN-09, CLIM-01           INV-334         Linda Brust         20181219-0016         GEN-03, GEN-11, GEN-09, CLIM-01           INV-335         David Michalek         20181219-0016         GEN-03, GEN-11, GEN-09, CLIM-01           INV-336         David Michalek         20181219-0016         GEN-03, GEN-11, GEN-09, CLIM-01           INV-337         Jane Jatinen         20181219-0016         GEN-03, GEN-11, GEN-09, CLIM-01           INV-339         James Rice         20181219-0016         GEN-03, GEN-11, GEN-09, CLIM-01           INV-340         Ann Kaiser         20181219-0016         GEN-03, GEN-11, GEN-09, CLIM-01           INV-344         Marite Hamm         20181219-0016         GEN-03, GEN-11, GEN-09, CLIM-01           INV-344         Lone Marrinec         20181219-0016         GEN-03, GEN-11, GEN-09, CLIM-01           INV-344	Letter Code	<b>Commenter Name/Affiliation</b>	Accession Number	Comment Code(s)
INV-331         Roberto Salazar         20181219-0016         GEN-03, GEN-11, GEN-09, CLIM-01           INV-332         Martha Honcy         20181219-0016         GEN-03, GEN-11, GEN-09, CLIM-01           INV-333         Morgan Mayes         20181219-0016         GEN-03, GEN-11, GEN-09, CLIM-01           INV-334         Linda Brust         20181219-0016         GEN-03, GEN-11, GEN-09, CLIM-01           INV-335         Frank Blake         20181219-0016         GEN-03, GEN-11, GEN-09, CLIM-01           INV-337         Jane Jatinen         20181219-0016         GEN-03, GEN-11, GEN-09, CLIM-01           INV-337         Jane Jatinen         20181219-0016         GEN-03, GEN-11, GEN-09, CLIM-01           INV-339         James Rice         20181219-0016         GEN-03, GEN-11, GEN-09, CLIM-01           INV-340         Ann Kaiser         20181219-0016         GEN-03, GEN-11, GEN-09, CLIM-01           INV-342         Lonne Martinec         20181219-0016         GEN-03, GEN-11, GEN-09, CLIM-01           INV-343         Kurtis Castellanos         20181219-0016         GEN-03, GEN-11, GEN-09, CLIM-01           INV-344         Alma Mata         20181219-0016         GEN-03, GEN-11, GEN-09, CLIM-01           INV-345         Krisis Mary         20181219-0016         GEN-03, GEN-11, GEN-09, CLIM-01           INV-346	INV-329	No Name Given	20181219-0016	GEN-03, GEN-11, GEN-09, CLIM-01
INV-332         Martha Honey         20181219-0016         GEN-03, GEN-11, GEN-09, CLIM-01           INV-333         Morgan Mayes         20181219-0016         GEN-03, GEN-11, GEN-09, CLIM-01           INV-334         Linda Brust         20181219-0016         GEN-03, GEN-11, GEN-09, CLIM-01           INV-335         Frank Blake         20181219-0016         GEN-03, GEN-11, GEN-09, CLIM-01           INV-335         David Michalek         20181219-0016         GEN-03, GEN-11, GEN-09, CLIM-01           INV-335         Jame Jatinen         20181219-0016         GEN-03, GEN-11, GEN-09, CLIM-01           INV-335         Jame Jatinen         20181219-0016         GEN-03, GEN-11, GEN-09, CLIM-01           INV-334         Bull Rogers         20181219-0016         GEN-03, GEN-11, GEN-09, CLIM-01           INV-340         Ann Kaiser         20181219-0016         GEN-03, GEN-11, GEN-09, CLIM-01           INV-341         Marie Hamm         20181219-0016         GEN-03, GEN-11, GEN-09, CLIM-01           INV-343         Kurtis Castellanos         20181219-0016         GEN-03, GEN-11, GEN-09, CLIM-01           INV-345         Kursis Castellanos         20181219-0016         GEN-03, GEN-11, GEN-09, CLIM-01           INV-344         Alma Mata         20181219-0016         GEN-03, GEN-11, GEN-09, CLIM-01           INV-345	INV-330	Mackenzie Crone	20181219-0016	GEN-08, GEN-03, GEN-11, GEN-09, CLIM-01
INV-333         Morgan Mayes         20181219-0016         GEN-03, GEN-11, GEN-09, CLIM-01           INV-334         Linda Brust         20181219-0016         GEN-03, GEN-11, GEN-09, CLIM-01           INV-335         Frank Blake         20181219-0016         GEN-03, GEN-11, GEN-09, CLIM-01           INV-335         David Michalek         20181219-0016         GEN-03, GEN-11, GEN-09, CLIM-01           INV-337         Jane Jatinen         20181219-0016         GEN-03, GEN-11, GEN-09, CLIM-01           INV-339         James Rice         20181219-0016         GEN-03, GEN-11, GEN-09, CLIM-01           INV-339         James Rice         20181219-0016         GEN-03, GEN-11, GEN-09, CLIM-01           INV-340         Ann Kaiser         20181219-0016         GEN-03, GEN-11, GEN-09, CLIM-01           INV-341         Marie Hamm         20181219-0016         GEN-03, GEN-11, GEN-09, CLIM-01           INV-342         Lonne Martinec         20181219-0016         GEN-03, GEN-11, GEN-09, CLIM-01           INV-343         Kuris Castellanos         20181219-0016         GEN-03, GEN-11, GEN-09, CLIM-01           INV-344         Alma Mata         20181219-0016         GEN-03, GEN-11, GEN-09, CLIM-01           INV-345         Krissie Marty         20181219-0016         GEN-03, GEN-11, GEN-09, CLIM-01           INV-346 <td< td=""><td>INV-331</td><td>Roberto Salazar</td><td>20181219-0016</td><td>GEN-03, GEN-11, GEN-09, CLIM-01</td></td<>	INV-331	Roberto Salazar	20181219-0016	GEN-03, GEN-11, GEN-09, CLIM-01
INV-334         Linda Brust         20181219-0016         GEN-03, GEN-11, GEN-09, CLIM-01           INV-335         Frank Blake         20181219-0016         GEN-03, GEN-11, GEN-09, CLIM-01           INV-336         David Michalek         20181219-0016         GEN-03, GEN-11, GEN-09, CLIM-01           INV-337         Jane Jatinen         20181219-0016         GEN-03, GEN-11, GEN-09, CLIM-01           INV-337         Jane Jatinen         20181219-0016         GEN-03, GEN-11, GEN-09, CLIM-01           INV-339         James Rice         20181219-0016         GEN-03, GEN-11, GEN-09, CLIM-01           INV-340         Ann Kaiser         20181219-0016         GEN-03, GEN-11, GEN-09, CLIM-01           INV-341         Marie Hamm         20181219-0016         GEN-03, GEN-11, GEN-09, CLIM-01           INV-342         Lonne Martinec         20181219-0016         GEN-03, GEN-11, GEN-09, CLIM-01           INV-343         Kurtis Castellanos         20181219-0016         GEN-03, GEN-11, GEN-09, CLIM-01           INV-344         Alma Mata         20181219-0016         GEN-03, GEN-11, GEN-09, CLIM-01           INV-345         Krissie Marty         20181219-0016         GEN-03, GEN-11, GEN-09, CLIM-01           INV-344         Linda Greene         20181219-0016         GEN-03, GEN-11, GEN-09, CLIM-01           INV-347	INV-332	Martha Honey	20181219-0016	GEN-03, GEN-11, GEN-09, CLIM-01
INV-335         Frank Blake         20181219-0016         GEN-03, GEN-11, GEN-09, CLIM-01           INV-336         David Michalek         20181219-0016         GEN-03, GEN-11, GEN-09, CLIM-01           INV-337         Jane Jatinen         20181219-0016         GEN-03, GEN-11, GEN-09, CLIM-01           INV-338         Bill Rogers         20181219-0016         GEN-03, GEN-11, GEN-09, CLIM-01           INV-339         James Rice         20181219-0016         GEN-03, GEN-11, GEN-09, CLIM-01           INV-340         Ann Kaiser         20181219-0016         GEN-03, GEN-11, GEN-09, CLIM-01           INV-341         Marie Hamm         20181219-0016         GEN-03, GEN-11, GEN-09, CLIM-01           INV-342         Lonne Martinec         20181219-0016         GEN-03, GEN-11, GEN-09, CLIM-01           INV-344         Alma Mata         20181219-0016         GEN-03, GEN-11, GEN-09, CLIM-01           INV-345         Kritsis Castellanos         20181219-0016         GEN-03, GEN-11, GEN-09, CLIM-01           INV-345         Krissie Marty         20181219-0016         GEN-03, GEN-11, GEN-09, CLIM-01           INV-346         Linda Greene         20181219-0016         GEN-03, GEN-11, GEN-09, CLIM-01           INV-347         Reynolds Reynolds         20181219-0016         GEN-03, GEN-11, GEN-09, CLIM-01           INV-349	INV-333	Morgan Mayes	20181219-0016	GEN-03, GEN-11, GEN-09, CLIM-01
INV-336         David Michalek         20181219-0016         GEN-03, GEN-11, GEN-09, CLIM-01           INV-337         Jane Jatinen         20181219-0016         GEN-03, GEN-11, GEN-09, CLIM-01           INV-338         Bill Rogers         20181219-0016         GEN-03, GEN-11, GEN-09, CLIM-01           INV-339         James Rice         20181219-0016         GEN-03, GEN-11, GEN-09, CLIM-01           INV-340         Ann Kaiser         20181219-0016         GEN-03, GEN-11, GEN-09, CLIM-01           INV-341         Marie Hamm         20181219-0016         GEN-03, GEN-11, GEN-09, CLIM-01           INV-342         Lonne Martinec         20181219-0016         GEN-03, GEN-11, GEN-09, CLIM-01           INV-344         Alma Mata         20181219-0016         GEN-03, GEN-11, GEN-09, CLIM-01           INV-345         Krissie Marty         20181219-0016         GEN-03, GEN-11, GEN-09, CLIM-01           INV-346         Linda Greene         20181219-0016         GEN-03, GEN-11, GEN-09, CLIM-01           INV-348         Sophia Melendez         20181219-0016         GEN-03, GEN-11, GEN-09, CLIM-01           INV-348         Sophia Melendez         20181219-0016         GEN-03, GEN-11, GEN-09, CLIM-01           INV-350         Pan Jaso         20181219-0016         GEN-03, GEN-11, GEN-09, CLIM-01           INV-351 <td< td=""><td>INV-334</td><td>Linda Brust</td><td>20181219-0016</td><td>GEN-03, GEN-11, GEN-09, CLIM-01</td></td<>	INV-334	Linda Brust	20181219-0016	GEN-03, GEN-11, GEN-09, CLIM-01
INV-337         Jane Jatinen         20181219-0016         GEN-03, GEN-11, GEN-09, CLIM-01           INV-338         Bill Rogers         20181219-0016         GEN-03, GEN-11, GEN-09, CLIM-01           INV-339         James Rice         20181219-0016         GEN-03, GEN-11, GEN-09, CLIM-01           INV-340         Ann Kaiser         20181219-0016         GEN-03, GEN-11, GEN-09, CLIM-01           INV-341         Marie Hamm         20181219-0016         GEN-03, GEN-11, GEN-09, CLIM-01           INV-342         Lonne Martinec         20181219-0016         GEN-03, GEN-11, GEN-09, CLIM-01           INV-343         Kurtis Castellanos         20181219-0016         GEN-03, GEN-11, GEN-09, CLIM-01           INV-344         Alma Mata         20181219-0016         GEN-03, GEN-11, GEN-09, CLIM-01           INV-345         Krissie Marty         20181219-0016         GEN-03, GEN-11, GEN-09, CLIM-01           INV-345         Krissie Marty         20181219-0016         GEN-03, GEN-11, GEN-09, CLIM-01           INV-346         Linda Greene         20181219-0016         GEN-03, GEN-11, GEN-09, CLIM-01           INV-348         Sophia Melendez         20181219-0016         GEN-03, GEN-11, GEN-09, CLIM-01           INV-350         Pam Jaso         20181219-0016         GEN-03, GEN-11, GEN-09, CLIM-01           INV-351         <	INV-335	Frank Blake	20181219-0016	GEN-03, GEN-11, GEN-09, CLIM-01
INV-338         Bill Rogers         20181219-0016         GEN-08, GEN-03, GEN-11, GEN-09, CLIM-01           INV-339         James Rice         20181219-0016         GEN-03, GEN-11, GEN-09, CLIM-01           INV-340         Ann Kaiser         20181219-0016         GEN-03, GEN-11, GEN-09, CLIM-01           INV-341         Marie Hamm         20181219-0016         GEN-03, GEN-11, GEN-09, CLIM-01           INV-342         Lone Martinec         20181219-0016         GEN-03, GEN-11, GEN-09, CLIM-01           INV-343         Kurtis Castellanos         20181219-0016         GEN-03, GEN-11, GEN-09, CLIM-01           INV-344         Alma Mata         20181219-0016         GEN-03, GEN-11, GEN-09, CLIM-01           INV-345         Krissie Marty         20181219-0016         GEN-03, GEN-11, GEN-09, CLIM-01           INV-346         Linda Greene         20181219-0016         GEN-03, GEN-11, GEN-09, CLIM-01           INV-348         Sophia Melendez         20181219-0016         GEN-03, GEN-11, GEN-09, CLIM-01           INV-348         Sophia Melendez         20181219-0016         GEN-03, GEN-11, GEN-09, CLIM-01           INV-350         Pam Jaso         20181219-0016         GEN-03, GEN-11, GEN-09, CLIM-01           INV-351         Sara Straube         20181219-0017         GEN-03, GEN-11, GEN-09, CLIM-01           INV-352	INV-336	David Michalek	20181219-0016	GEN-03, GEN-11, GEN-09, CLIM-01
INV-339         James Rice         20181219-0016         GEN-03, GEN-11, GEN-09, CLIM-01           INV-340         Ann Kaiser         20181219-0016         GEN-03, GEN-11, GEN-09, CLIM-01           INV-341         Marie Hamm         20181219-0016         GEN-03, GEN-11, GEN-09, CLIM-01           INV-342         Lonne Martinec         20181219-0016         GEN-03, GEN-11, GEN-09, CLIM-01           INV-343         Kurtis Castellanos         20181219-0016         GEN-03, GEN-11, GEN-09, CLIM-01           INV-344         Alma Mata         20181219-0016         GEN-03, GEN-11, GEN-09, CLIM-01           INV-344         Alma Mata         20181219-0016         GEN-03, GEN-11, GEN-09, CLIM-01           INV-345         Krissie Marty         20181219-0016         GEN-03, GEN-11, GEN-09, CLIM-01           INV-346         Linda Greene         20181219-0016         GEN-03, GEN-11, GEN-09, CLIM-01           INV-347         Reynolds Reynolds         20181219-0016         GEN-03, GEN-11, GEN-09, CLIM-01           INV-348         Sophia Mclendez         20181219-0016         GEN-03, GEN-11, GEN-09, CLIM-01           INV-349         David Dorsey         20181219-0017         GEN-03, GEN-11, GEN-09, CLIM-01           INV-351         Sara Straube         20181219-0017         GEN-03, GEN-11, GEN-09, CLIM-01           INV-352	INV-337	Jane Jatinen	20181219-0016	GEN-03, GEN-11, GEN-09, CLIM-01
INV-340         Ann Kaiser         20181219-0016         GEN-03, GEN-11, GEN-09, CLIM-01           INV-341         Marie Hamm         20181219-0016         GEN-03, GEN-11, GEN-09, CLIM-01           INV-342         Lonne Martinec         20181219-0016         GEN-03, GEN-11, GEN-09, CLIM-01           INV-343         Kurtis Castellanos         20181219-0016         GEN-03, GEN-11, GEN-09, CLIM-01           INV-344         Alma Mata         20181219-0016         GEN-03, GEN-11, GEN-09, CLIM-01           INV-345         Krissie Marty         20181219-0016         GEN-03, GEN-11, GEN-09, CLIM-01           INV-346         Linda Greene         20181219-0016         GEN-03, GEN-11, GEN-09, CLIM-01           INV-347         Reynolds Reynolds         20181219-0016         GEN-03, GEN-11, GEN-09, CLIM-01           INV-348         Sophia Melendez         20181219-0016         GEN-03, GEN-11, GEN-09, CLIM-01           INV-349         David Dorsey         20181219-0016         GEN-03, GEN-11, GEN-09, CLIM-01           INV-350         Pam Jaso         20181219-0016         GEN-03, GEN-11, GEN-09, CLIM-01           INV-351         Sara Straube         20181219-0017         GEN-03, GEN-11, GEN-09, CLIM-01           INV-352         Pat Johnson         20181219-0017         GEN-03, GEN-11, GEN-09, CLIM-01           INV-353	INV-338	Bill Rogers	20181219-0016	GEN-08, GEN-03, GEN-11, GEN-09, CLIM-01
INV-341         Marie Hamm         20181219-0016         GEN-03, GEN-11, GEN-09, CLIM-01           INV-342         Lonne Martinec         20181219-0016         GEN-03, GEN-11, GEN-09, CLIM-01           INV-343         Kurtis Castellanos         20181219-0016         GEN-03, GEN-11, GEN-09, CLIM-01           INV-344         Alma Mata         20181219-0016         GEN-03, GEN-11, GEN-09, CLIM-01           INV-345         Krissie Marty         20181219-0016         GEN-03, GEN-11, GEN-09, CLIM-01           INV-346         Linda Greene         20181219-0016         GEN-03, GEN-11, GEN-09, CLIM-01           INV-347         Reynolds Reynolds         20181219-0016         GEN-03, GEN-11, GEN-09, CLIM-01           INV-348         Sophia Melendez         20181219-0016         GEN-03, GEN-11, GEN-09, CLIM-01           INV-349         David Dorsey         20181219-0016         GEN-03, GEN-11, GEN-09, CLIM-01           INV-350         Pam Jaso         20181219-0016         GEN-03, GEN-11, GEN-09, CLIM-01           INV-351         Sara Straube         20181219-0017         GEN-03, GEN-11, GEN-09, CLIM-01           INV-352         Pat Johnson         20181219-0017         GEN-03, GEN-11, GEN-09, CLIM-01           INV-354         Kay Mcbrayer         20181219-0017         GEN-03, GEN-11, GEN-09, CLIM-01           INV-355	INV-339	James Rice	20181219-0016	GEN-03, GEN-11, GEN-09, CLIM-01
INV-342         Lonne Martinec         20181219-0016         GEN-03, GEN-11, GEN-09, CLIM-01           INV-343         Kurtis Castellanos         20181219-0016         GEN-03, GEN-11, GEN-09, CLIM-01           INV-344         Alma Mata         20181219-0016         GEN-03, GEN-11, GEN-09, CLIM-01           INV-344         Alma Mata         20181219-0016         GEN-03, GEN-11, GEN-09, CLIM-01           INV-345         Krissie Marty         20181219-0016         GEN-03, GEN-11, GEN-09, CLIM-01           INV-346         Linda Greene         20181219-0016         GEN-03, GEN-11, GEN-09, CLIM-01           INV-347         Reynolds Reynolds         20181219-0016         GEN-03, GEN-11, GEN-09, CLIM-01           INV-348         Sophia Melendez         20181219-0016         GEN-03, GEN-11, GEN-09, CLIM-01           INV-349         David Dorsey         20181219-0016         GEN-03, GEN-11, GEN-09, CLIM-01           INV-350         Pam Jaso         20181219-0016         GEN-03, GEN-11, GEN-09, CLIM-01           INV-351         Sara Straube         20181219-0017         GEN-03, GEN-11, GEN-09, CLIM-01           INV-352         Pat Johnson         20181219-0017         GEN-03, GEN-11, GEN-09, CLIM-01           INV-354         Kay Mcbrayer         20181219-0017         GEN-03, GEN-11, GEN-09, CLIM-01           INV-355	INV-340	Ann Kaiser	20181219-0016	GEN-03, GEN-11, GEN-09, CLIM-01
INV-343         Kurtis Castellanos         20181219-0016         GEN-03, GEN-11, GEN-09, CLIM-01           INV-344         Alma Mata         20181219-0016         GEN-03, GEN-11, GEN-09, CLIM-01           INV-345         Krissie Marty         20181219-0016         GEN-03, GEN-11, GEN-09, CLIM-01           INV-346         Linda Greene         20181219-0016         GEN-03, GEN-11, GEN-09, CLIM-01           INV-347         Reynolds Reynolds         20181219-0016         GEN-03, GEN-11, GEN-09, CLIM-01           INV-348         Sophia Melendez         20181219-0016         GEN-03, GEN-11, GEN-09, CLIM-01           INV-349         David Dorsey         20181219-0016         GEN-03, GEN-11, GEN-09, CLIM-01           INV-350         Pam Jaso         20181219-0016         GEN-03, GEN-11, GEN-09, CLIM-01           INV-351         Sara Straube         20181219-0017         GEN-03, GEN-11, GEN-09, CLIM-01           INV-352         Pat Johnson         20181219-0017         GEN-03, GEN-11, GEN-09, CLIM-01           INV-353         Judith Stueve         20181219-0017         GEN-03, GEN-11, GEN-09, CLIM-01           INV-354         Kay Mcbrayer         20181219-0017         GEN-03, GEN-11, GEN-09, CLIM-01           INV-355         CJ Vaughn         20181219-0017         GEN-03, GEN-11, GEN-09,           INV-356 <td< td=""><td>INV-341</td><td>Marie Hamm</td><td>20181219-0016</td><td>GEN-03, GEN-11, GEN-09, CLIM-01</td></td<>	INV-341	Marie Hamm	20181219-0016	GEN-03, GEN-11, GEN-09, CLIM-01
INV-344         Alma Mata         20181219-0016         GEN-03, GEN-11, GEN-09, CLIM-01           INV-345         Krissie Marty         20181219-0016         GEN-03, GEN-11, GEN-09, CLIM-01           INV-346         Linda Greene         20181219-0016         GEN-03, GEN-11, GEN-09, CLIM-01           INV-347         Reynolds Reynolds         20181219-0016         GEN-03, GEN-11, GEN-09, CLIM-01           INV-348         Sophia Melendez         20181219-0016         GEN-03, GEN-11, GEN-09, CLIM-01           INV-349         David Dorsey         20181219-0016         GEN-03, GEN-11, GEN-09, CLIM-01           INV-350         Pam Jaso         20181219-0016         GEN-03, GEN-11, GEN-09, CLIM-01           INV-351         Sara Straube         20181219-0017         GEN-03, GEN-11, GEN-09, CLIM-01           INV-352         Pat Johnson         20181219-0017         GEN-03, GEN-11, GEN-09, CLIM-01           INV-353         Judith Stueve         20181219-0017         GEN-03, GEN-11, GEN-09, CLIM-01           INV-354         Kay Mcbrayer         20181219-0017         GEN-03, GEN-11, GEN-09, CLIM-01           INV-355         CJ Vaughn         20181219-0017         GEN-03, GEN-11, GEN-09, CLIM-01           INV-355         CJ Vaughn         20181219-0017         GEN-03, GEN-11, GEN-09, CLIM-01           INV-356	INV-342	Lonne Martinec	20181219-0016	GEN-03, GEN-11, GEN-09, CLIM-01
INV-345         Krissie Marty         20181219-0016         GEN-03, GEN-11, GEN-09, CLIM-01           INV-346         Linda Greene         20181219-0016         GEN-03, GEN-11, GEN-09, CLIM-01           INV-347         Reynolds Reynolds         20181219-0016         GEN-03, GEN-11, GEN-09, CLIM-01           INV-348         Sophia Melendez         20181219-0016         GEN-03, GEN-11, GEN-09, CLIM-01           INV-349         David Dorsey         20181219-0016         GEN-03, GEN-11, GEN-09, CLIM-01           INV-350         Pam Jaso         20181219-0016         GEN-03, GEN-11, GEN-09, CLIM-01           INV-351         Sara Straube         20181219-0017         GEN-03, GEN-11, GEN-09, CLIM-01           INV-352         Pat Johnson         20181219-0017         GEN-03, GEN-11, GEN-09, CLIM-01           INV-353         Judith Stueve         20181219-0017         GEN-03, GEN-11, GEN-09, CLIM-01           INV-354         Kay Mcbrayer         20181219-0017         GEN-03, GEN-11, GEN-09, CLIM-01           INV-355         CJ Vaughn         20181219-0017         GEN-03, GEN-11, GEN-09, CLIM-01           INV-356         Debbie Hyde         20181219-0017         GEN-03, GEN-11, GEN-09, CLIM-01           INV-358         Clif Jordan         20181219-0017         GEN-03, GEN-11, GEN-09, CLIM-01           INV-359	INV-343	Kurtis Castellanos	20181219-0016	GEN-03, GEN-11, GEN-09, CLIM-01
INV-346Linda Greene20181219-0016GEN-03, GEN-11, GEN-09, CLIM-01INV-347Reynolds Reynolds20181219-0016GEN-03, GEN-11, GEN-09, CLIM-01INV-348Sophia Melendez20181219-0016GEN-03, GEN-11, GEN-09, CLIM-01INV-349David Dorsey20181219-0016GEN-03, GEN-11, GEN-09, CLIM-01INV-350Pam Jaso20181219-0016GEN-03, GEN-11, GEN-09, CLIM-01INV-351Sara Straube20181219-0017GEN-03, GEN-11, GEN-09, CLIM-01INV-352Pat Johnson20181219-0017GEN-03, GEN-11, GEN-09, CLIM-01INV-353Judith Stueve20181219-0017GEN-03, GEN-11, GEN-09, CLIM-01INV-354Kay Mcbrayer20181219-0017GEN-03, GEN-11, GEN-09, CLIM-01INV-355CJ Vaughn20181219-0017GEN-03, GEN-11, GEN-09, CLIM-01INV-356Debbie Hyde20181219-0017GEN-03, GEN-11, GEN-09, CLIM-01INV-357Sharon Haywood20181219-0017GEN-03, GEN-11, GEN-09, CLIM-01INV-358Clif Jordan20181219-0017GEN-03, GEN-11, GEN-09, CLIM-01INV-359Rebecca Mccuistion20181219-0017GEN-03, GEN-11, GEN-09, CLIM-01INV-360Samuela Walker20181219-0017GEN-03, GEN-11, GEN-09, CLIM-01	INV-344	Alma Mata	20181219-0016	GEN-03, GEN-11, GEN-09, CLIM-01
INV-347Reynolds Reynolds20181219-0016GEN-03, GEN-11, GEN-09, CLIM-01INV-348Sophia Melendez20181219-0016GEN-03, GEN-11, GEN-09, CLIM-01INV-349David Dorsey20181219-0016GEN-03, GEN-11, GEN-09, CLIM-01INV-350Pam Jaso20181219-0016GEN-03, GEN-11, GEN-09, CLIM-01INV-351Sara Straube20181219-0017GEN-03, GEN-11, GEN-09, CLIM-01INV-352Pat Johnson20181219-0017GEN-03, GEN-11, GEN-09, CLIM-01INV-353Judith Stueve20181219-0017GEN-03, GEN-11, GEN-09, CLIM-01INV-354Kay Mcbrayer20181219-0017GEN-03, GEN-11, GEN-09, CLIM-01INV-355CJ Vaughn20181219-0017GEN-03, GEN-11, GEN-09, CLIM-01INV-356Debbie Hyde20181219-0017GEN-08, GEN-03, GEN-11, GEN-09,INV-357Sharon Haywood20181219-0017GEN-03, GEN-11, GEN-09, CLIM-01INV-358Clif Jordan20181219-0017GEN-03, GEN-11, GEN-09, CLIM-01INV-359Rebecca Mccuistion20181219-0017GEN-03, GEN-11, GEN-09, CLIM-01INV-360Samuela Walker20181219-0017GEN-03, GEN-11, GEN-09, CLIM-01	INV-345	Krissie Marty	20181219-0016	GEN-03, GEN-11, GEN-09, CLIM-01
INV-348Sophia Melendez20181219-0016GEN-03, GEN-11, GEN-09, CLIM-01INV-349David Dorsey20181219-0016GEN-03, GEN-11, GEN-09, CLIM-01INV-350Pam Jaso20181219-0016GEN-03, GEN-11, GEN-09, CLIM-01INV-351Sara Straube20181219-0017GEN-03, GEN-11, GEN-09, CLIM-01INV-352Pat Johnson20181219-0017GEN-03, GEN-11, GEN-09, CLIM-01INV-353Judith Stueve20181219-0017GEN-03, GEN-11, GEN-09, CLIM-01INV-354Kay Mcbrayer20181219-0017GEN-03, GEN-11, GEN-09, CLIM-01INV-355CJ Vaughn20181219-0017GEN-03, GEN-11, GEN-09, CLIM-01INV-356Debbie Hyde20181219-0017GEN-03, GEN-11, GEN-09, CLIM-01INV-357Sharon Haywood20181219-0017GEN-03, GEN-11, GEN-09, CLIM-01INV-358Clif Jordan20181219-0017GEN-03, GEN-11, GEN-09, CLIM-01INV-359Rebecca Mccuistion20181219-0017GEN-03, GEN-11, GEN-09, CLIM-01INV-360Samuela Walker20181219-0017GEN-03, GEN-11, GEN-09, CLIM-01	INV-346	Linda Greene	20181219-0016	GEN-03, GEN-11, GEN-09, CLIM-01
INV-349         David Dorsey         20181219-0016         GEN-03, GEN-11, GEN-09, CLIM-01           INV-350         Pam Jaso         20181219-0016         GEN-03, GEN-11, GEN-09, CLIM-01           INV-351         Sara Straube         20181219-0017         GEN-03, GEN-11, GEN-09, CLIM-01           INV-352         Pat Johnson         20181219-0017         GEN-03, GEN-11, GEN-09, CLIM-01           INV-352         Pat Johnson         20181219-0017         GEN-03, GEN-11, GEN-09, CLIM-01           INV-353         Judith Stueve         20181219-0017         GEN-03, GEN-11, GEN-09, CLIM-01           INV-354         Kay Mcbrayer         20181219-0017         GEN-03, GEN-11, GEN-09, CLIM-01           INV-355         CJ Vaughn         20181219-0017         GEN-03, GEN-11, GEN-09, CLIM-01           INV-356         Debbie Hyde         20181219-0017         GEN-03, GEN-11, GEN-09, CLIM-01           INV-357         Sharon Haywood         20181219-0017         GEN-03, GEN-11, GEN-09, CLIM-01           INV-358         Clif Jordan         20181219-0017         GEN-03, GEN-11, GEN-09, CLIM-01           INV-359         Rebecca Mccuistion         20181219-0017         GEN-03, GEN-11, GEN-09, CLIM-01           INV-360         Samuela Walker         20181219-0017         GEN-03, GEN-11, GEN-09, CLIM-01	INV-347	Reynolds Reynolds	20181219-0016	GEN-03, GEN-11, GEN-09, CLIM-01
INV-350         Pam Jaso         20181219-0016         GEN-03, GEN-11, GEN-09, CLIM-01           INV-351         Sara Straube         20181219-0017         GEN-03, GEN-11, GEN-09, CLIM-01           INV-352         Pat Johnson         20181219-0017         GEN-03, GEN-11, GEN-09, CLIM-01           INV-353         Judith Stueve         20181219-0017         GEN-03, GEN-11, GEN-09, CLIM-01           INV-354         Kay Mcbrayer         20181219-0017         GEN-03, GEN-11, GEN-09, CLIM-01           INV-355         CJ Vaughn         20181219-0017         GEN-03, GEN-11, GEN-09, CLIM-01           INV-356         Debbie Hyde         20181219-0017         GEN-03, GEN-11, GEN-09,           INV-357         Sharon Haywood         20181219-0017         GEN-03, GEN-11, GEN-09, CLIM-01           INV-358         Clif Jordan         20181219-0017         GEN-03, GEN-11, GEN-09, CLIM-01           INV-359         Rebecca Mccuistion         20181219-0017         GEN-03, GEN-11, GEN-09, CLIM-01           INV-360         Samuela Walker         20181219-0017         GEN-03, GEN-11, GEN-09, CLIM-01	INV-348	Sophia Melendez	20181219-0016	GEN-03, GEN-11, GEN-09, CLIM-01
INV-351Sara Straube20181219-0017GEN-03, GEN-11, GEN-09, CLIM-01INV-352Pat Johnson20181219-0017GEN-03, GEN-11, GEN-09, CLIM-01INV-353Judith Stueve20181219-0017GEN-03, GEN-11, GEN-09, CLIM-01INV-354Kay Mcbrayer20181219-0017GEN-03, GEN-11, GEN-09, CLIM-01INV-355CJ Vaughn20181219-0017GEN-08, GEN-03, GEN-11, GEN-09,INV-356Debbie Hyde20181219-0017GEN-08, GEN-03, GEN-11, GEN-09,INV-357Sharon Haywood20181219-0017GEN-03, GEN-11, GEN-09, CLIM-01INV-358Clif Jordan20181219-0017GEN-03, GEN-11, GEN-09, CLIM-01INV-359Rebecca Mccuistion20181219-0017GEN-03, GEN-11, GEN-09, CLIM-01INV-360Samuela Walker20181219-0017GEN-03, GEN-11, GEN-09, CLIM-01	INV-349	David Dorsey	20181219-0016	GEN-03, GEN-11, GEN-09, CLIM-01
INV-352Pat Johnson20181219-0017GEN-03, GEN-11, GEN-09, CLIM-01INV-353Judith Stueve20181219-0017GEN-03, GEN-11, GEN-09, CLIM-01INV-354Kay Mcbrayer20181219-0017GEN-03, GEN-11, GEN-09, CLIM-01INV-355CJ Vaughn20181219-0017GEN-08, GEN-03, GEN-11, GEN-09,INV-356Debbie Hyde20181219-0017GEN-08, GEN-03, GEN-11, GEN-09,INV-357Sharon Haywood20181219-0017GEN-03, GEN-11, GEN-09, CLIM-01INV-358Clif Jordan20181219-0017GEN-03, GEN-11, GEN-09, CLIM-01INV-359Rebecca Mccuistion20181219-0017GEN-03, GEN-11, GEN-09, CLIM-01INV-360Samuela Walker20181219-0017GEN-03, GEN-11, GEN-09, CLIM-01	INV-350	Pam Jaso	20181219-0016	GEN-03, GEN-11, GEN-09, CLIM-01
INV-353Judith Stueve20181219-0017GEN-03, GEN-11, GEN-09, CLIM-01INV-354Kay Mcbrayer20181219-0017GEN-03, GEN-11, GEN-09, CLIM-01INV-355CJ Vaughn20181219-0017GEN-08, GEN-03, GEN-11, GEN-09,INV-356Debbie Hyde20181219-0017GEN-08, GEN-03, GEN-11, GEN-09,INV-357Sharon Haywood20181219-0017GEN-03, GEN-11, GEN-09, CLIM-01INV-358Clif Jordan20181219-0017GEN-03, GEN-11, GEN-09, CLIM-01INV-359Rebecca Mccuistion20181219-0017GEN-03, GEN-11, GEN-09, CLIM-01INV-360Samuela Walker20181219-0017GEN-03, GEN-11, GEN-09, CLIM-01	INV-351	Sara Straube	20181219-0017	GEN-03, GEN-11, GEN-09, CLIM-01
INV-354Kay Mcbrayer20181219-0017GEN-03, GEN-11, GEN-09, CLIM-01INV-355CJ Vaughn20181219-0017GEN-08, GEN-03, GEN-11, GEN-09,INV-356Debbie Hyde20181219-0017GEN-08, GEN-03, GEN-11, GEN-09,INV-357Sharon Haywood20181219-0017GEN-03, GEN-11, GEN-09, CLIM-01INV-358Clif Jordan20181219-0017GEN-03, GEN-11, GEN-09, CLIM-01INV-359Rebecca Mccuistion20181219-0017GEN-03, GEN-11, GEN-09, CLIM-01INV-360Samuela Walker20181219-0017GEN-03, GEN-11, GEN-09, CLIM-01	INV-352	Pat Johnson	20181219-0017	GEN-03, GEN-11, GEN-09, CLIM-01
INV-355         CJ Vaughn         20181219-0017         GEN-08, GEN-03, GEN-11, GEN-09,           INV-356         Debbie Hyde         20181219-0017         GEN-08, GEN-03, GEN-11, GEN-09,           INV-357         Sharon Haywood         20181219-0017         GEN-03, GEN-11, GEN-09, CLIM-01           INV-358         Clif Jordan         20181219-0017         GEN-03, GEN-11, GEN-09, CLIM-01           INV-359         Rebecca Mccuistion         20181219-0017         GEN-03, GEN-11, GEN-09, CLIM-01           INV-360         Samuela Walker         20181219-0017         GEN-03, GEN-11, GEN-09, CLIM-01	INV-353	Judith Stueve	20181219-0017	GEN-03, GEN-11, GEN-09, CLIM-01
INV-356         Debbie Hyde         20181219-0017         GEN-08, GEN-03, GEN-11, GEN-09,           INV-357         Sharon Haywood         20181219-0017         GEN-03, GEN-11, GEN-09, CLIM-01           INV-358         Clif Jordan         20181219-0017         GEN-03, GEN-11, GEN-09, CLIM-01           INV-359         Rebecca Mccuistion         20181219-0017         GEN-03, GEN-11, GEN-09, CLIM-01           INV-360         Samuela Walker         20181219-0017         GEN-03, GEN-11, GEN-09, CLIM-01	INV-354	Kay Mcbrayer	20181219-0017	GEN-03, GEN-11, GEN-09, CLIM-01
INV-357         Sharon Haywood         20181219-0017         GEN-03, GEN-11, GEN-09, CLIM-01           INV-358         Clif Jordan         20181219-0017         GEN-03, GEN-11, GEN-09, CLIM-01           INV-359         Rebecca Mccuistion         20181219-0017         GEN-03, GEN-11, GEN-09, CLIM-01           INV-360         Samuela Walker         20181219-0017         GEN-03, GEN-11, GEN-09, CLIM-01	INV-355	CJ Vaughn	20181219-0017	GEN-08, GEN-03, GEN-11, GEN-09,
INV-358         Clif Jordan         20181219-0017         GEN-03, GEN-11, GEN-09, CLIM-01           INV-359         Rebecca Mccuistion         20181219-0017         GEN-03, GEN-11, GEN-09, CLIM-01           INV-360         Samuela Walker         20181219-0017         GEN-03, GEN-11, GEN-09, CLIM-01	INV-356	Debbie Hyde	20181219-0017	GEN-08, GEN-03, GEN-11, GEN-09,
INV-359         Rebecca Mccuistion         20181219-0017         GEN-03, GEN-11, GEN-09, CLIM-01           INV-360         Samuela Walker         20181219-0017         GEN-03, GEN-11, GEN-09, CLIM-01	INV-357	Sharon Haywood	20181219-0017	GEN-03, GEN-11, GEN-09, CLIM-01
INV-360         Samuela Walker         20181219-0017         GEN-03, GEN-11, GEN-09, CLIM-01	INV-358	Clif Jordan	20181219-0017	GEN-03, GEN-11, GEN-09, CLIM-01
	INV-359	Rebecca Mccuistion	20181219-0017	GEN-03, GEN-11, GEN-09, CLIM-01
INV-361         Margaret Schulenberg         20181219-0017         GEN-03, GEN-11, GEN-09, CLIM-01	INV-360	Samuela Walker	20181219-0017	GEN-03, GEN-11, GEN-09, CLIM-01
	INV-361	Margaret Schulenberg	20181219-0017	GEN-03, GEN-11, GEN-09, CLIM-01

Letter Code	<b>Commenter Name/Affiliation</b>	Accession Number	Comment Code(s)
INV-362	Susan Bussa	20181219-0017	GEN-03, GEN-11, GEN-09, CLIM-01
INV-363	Linda Fielder	20181219-0017	GEN-03, GEN-11, GEN-09, CLIM-01
INV-364	Bonnie Clements	20181219-0017	GEN-03, GEN-11, GEN-09, CLIM-01
INV-365	Martha Eberle	20181219-0017	GEN-03, GEN-11, GEN-09, CLIM-01
INV-366	Isys Chamberlain	20181219-0017	GEN-03, GEN-11, GEN-09, CLIM-01
INV-367	John Hanson	20181219-0017	GEN-03, GEN-11, GEN-09, CLIM-01
INV-368	Andrew Hernandez	20181219-0017	GEN-03, GEN-11, GEN-09, CLIM-01
INV-369	Tresa Colston	20181219-0017	GEN-03, GEN-11, GEN-09, CLIM-01
INV-370	Beverly Walker	20181219-0017	GEN-03, GEN-11, GEN-09, CLIM-01
INV-371	James Flanagan	20181219-0017	GEN-03, GEN-11, GEN-09, CLIM-01
INV-372	Thomas Nicholazzo	20181219-0017	GEN-03, GEN-11, GEN-09, CLIM-01
INV-373	Cindy Arellano	20181219-0017	GEN-03, GEN-11, GEN-09, CLIM-01
INV-374	Omar Elizondo	20181219-0017	GEN-03, GEN-11, GEN-09, CLIM-01
INV-375	Regina Stanley	20181219-0017	GEN-03, GEN-11, GEN-09, CLIM-01
INV-376	Pam Sohan	20181219-0018	GEN-03, GEN-11, GEN-09, CLIM-01
INV-377	Roberta Beckman	20181219-0018	GEN-03, GEN-11, GEN-09, CLIM-01
INV-378	Austin Gray	20181219-0018	GEN-03, GEN-11, GEN-09, CLIM-01
INV-379	Karen Sterling	20181219-0018	GEN-03, GEN-11, GEN-09, CLIM-01
INV-380	Carolyn Croom	20181219-0018	GEN-03, GEN-11, GEN-09, CLIM-01
INV-381	Marj Sears	20181219-0018	GEN-03, GEN-11, GEN-09, CLIM-01
INV-382	Micki Cansino Gerardi	20181219-0018	GEN-08, GEN-03, GEN-11, GEN-09, CLIM-01
INV-383	Henry Jackson	20181219-0018	GEN-03, GEN-11, GEN-09, CLIM-01
INV-384	Ken Odell	20181219-0018	GEN-03, GEN-11, GEN-09, CLIM-01
INV-385	Becky Browning	20181219-0018	GEN-08, GEN-03, GEN-11, GEN-09, CLIM-01
INV-386	Victoria Patterson	20181219-0018	GEN-03, GEN-11, GEN-09, CLIM-01
INV-387	Tandie van Den Berg	20181219-0018	GEN-03, GEN-11, GEN-09, CLIM-01
INV-388	Mary Cohron	20181219-0018	GEN-03, GEN-11, GEN-09, CLIM-01
INV-389	Sandra Arzola	20181219-0018	GEN-03, GEN-11, GEN-09, CLIM-01
INV-390	Sandi Hebley	20181219-0018	GEN-08, GEN-03, GEN-11, GEN-09, CLIM-01
INV-391	Jan Smith	20181219-0018	GEN-08, GEN-03, GEN-11, GEN-09, CLIM-01
INV-392	Carol Gerson	20181219-0018	GEN-03, GEN-11, GEN-09, CLIM-01
INV-393	Joanna Symmonds	20181219-0018	GEN-03, GEN-11, GEN-09, CLIM-01
INV-394	Jane Abrams	20181219-0018	GEN-03, GEN-11, GEN-09, CLIM-01

Letter Code	<b>Commenter Name/Affiliation</b>	Accession Number	<b>Comment Code(s)</b>
INV-395	Sharon Matz	20181219-0018	GEN-03, GEN-11, GEN-09, CLIM-01
INV-396	Anita Pauwels	20181219-0018	GEN-03, GEN-11, GEN-09, CLIM-01
INV-397	Richard Caldwell	20181219-0018	GEN-03, GEN-11, GEN-09, CLIM-01
INV-398	Debbie Rothermel	20181219-0018	GEN-03, GEN-11, GEN-09, CLIM-01
INV-399	Anthony Murray	20181219-0018	GEN-03, GEN-11, GEN-09, CLIM-01
INV-400	Claud & Sharon Bramblett	20181219-0018	GEN-03, GEN-11, GEN-09, CLIM-01
INV-401	Gary Kasper	20181219-0019	GEN-03, GEN-11, GEN-09, CLIM-01
INV-402	Vera Stern	20181219-0019	GEN-03, GEN-11, GEN-09, CLIM-01
INV-403	William Parham	20181219-0019	GEN-03, GEN-11, GEN-09, CLIM-01
INV-404	Michelle Emmitt	20181219-0019	GEN-03, GEN-11, GEN-09, CLIM-01
INV-405	Ms. Shawn Troxell	20181219-0019	GEN-08, GEN-03, GEN-11, GEN-09, CLIM-01
INV-406	Diana Wheeler	20181219-0019	GEN-03, GEN-11, GEN-09, CLIM-01
INV-407	L. Felder	20181219-0019	GEN-03, GEN-11, GEN-09, CLIM-01
INV-408	Catherine Croom	20181219-0019	GEN-03, GEN-11, GEN-09, CLIM-01
INV-409	Gilberto Lopez	20181219-0019	GEN-08, GEN-03, GEN-11, GEN-09, CLIM-01
INV-410	John Langston	20181219-0019	GEN-06, GEN-03, GEN-11, GEN-09,
INV-411	Janet Phillips	20181219-0019	GEN-03, GEN-11, GEN-09, CLIM-01
INV-412	Veronica Perez	20181219-0019	GEN-03, GEN-11, GEN-09, CLIM-01
INV-413	Rick Provencio	20181219-0019	GEN-03, GEN-11, GEN-09, CLIM-01
INV-414	Luis Zepeda	20181219-0019	GEN-03, GEN-11, GEN-09, CLIM-01
INV-415	Johnny Whitright	20181219-0019	GEN-08, GEN-03, GEN-11, GEN-09, CLIM-01
INV-416	Tracey Bonner	20181219-0019	GEN-03, GEN-11, GEN-09, CLIM-01
INV-417	Susan Cooper	20181219-0019	GEN-03, GEN-11, GEN-09, CLIM-01
INV-418	Margaret Tatum	20181219-0019	GEN-03, GEN-11, GEN-09, CLIM-01
INV-419	Charles Spencer	20181219-0019	GEN-03, GEN-11, GEN-09, CLIM-01
INV-420	Pam Sonnen	20181219-0019	GEN-03, GEN-11, GEN-09, CLIM-01
INV-421	Diane Adams	20181219-0019	GEN-03, GEN-11, GEN-09, CLIM-01
INV-422	Guadalupe Yanez	20181219-0019	GEN-03, GEN-11, GEN-09, CLIM-01
INV-423	Richard Walsh	20181219-0019	GEN-03, GEN-11, GEN-09, CLIM-01
INV-424	Neal Baron	20181219-0019	GEN-03, GEN-11, GEN-09, CLIM-01
INV-425	Robert Perry	20181219-0019	GEN-03, GEN-11, GEN-09, CLIM-01
INV-426	Robert Gary	20181219-0020	GEN-03, GEN-11, GEN-09, CLIM-01
INV-427	Carina Ramirez	20181219-0020	GEN-03, GEN-11, GEN-09, CLIM-01

INV-428         Terri McClung         20181219-0020         GEN-03, GEN-11, GEN-09, CLIM-01           INV-429         Charles Spencer         20181219-0020         GEN-03, GEN-11, GEN-09, CLIM-01           INV-431         Jerry Mylius         20181219-0020         GEN-03, GEN-11, GEN-09, CLIM-01           INV-433         Zara Barron         20181219-0020         GEN-03, GEN-11, GEN-09, CLIM-01           INV-433         Cris Nelson         20181219-0020         GEN-03, GEN-11, GEN-09, CLIM-01           INV-434         Laura Sander         20181219-0020         GEN-03, GEN-11, GEN-09, CLIM-01           INV-435         Tracey Bonner         20181219-0020         GEN-03, GEN-11, GEN-09, CLIM-01           INV-436         Neal Baron         20181219-0020         GEN-03, GEN-11, GEN-09, CLIM-01           INV-437         Amy Maaxwell         20181219-0020         GEN-03, GEN-11, GEN-09, CLIM-01           INV-438         Sabrina Cook         20181219-0020         GEN-03, GEN-11, GEN-09, CLIM-01           INV-439         Walter Breymann         20181219-0020         GEN-03, GEN-11, GEN-09, CLIM-01           INV-441         Christopher Hathaway         20181219-0020         GEN-03, GEN-11, GEN-09, CLIM-01           INV-444         Julie Mayfield         20181219-0020         GEN-03, GEN-11, GEN-09, CLIM-01           INV-444	Letter Code	<b>Commenter Name/Affiliation</b>	Accession Number	Comment Code(s)
INV-430         Tracy Memillan         20181219-0020         GEN-03, GEN-11, GEN-09, CLIM-01           INV-431         Jerry Mylius         20181219-0020         GEN-03, GEN-11, GEN-09, CLIM-01           INV-432         Zara Barron         20181219-0020         GEN-03, GEN-11, GEN-09, CLIM-01           INV-432         Cris Nelson         20181219-0020         GEN-03, GEN-11, GEN-09, CLIM-01           INV-434         Laura Sander         20181219-0020         GEN-03, GEN-11, GEN-09, CLIM-01           INV-435         Tracey Bonner         20181219-0020         GEN-03, GEN-11, GEN-09, CLIM-01           INV-436         Neal Baron         20181219-0020         GEN-03, GEN-11, GEN-09, CLIM-01           INV-437         Amy Maxwell         20181219-0020         GEN-03, GEN-11, GEN-09, CLIM-01           INV-438         Sabrina Cook         20181219-0020         GEN-03, GEN-11, GEN-09, CLIM-01           INV-439         Walter Breymann         20181219-0020         GEN-03, GEN-11, GEN-09, CLIM-01           INV-441         Christopher Hathaway         20181219-0020         GEN-03, GEN-11, GEN-09, CLIM-01           INV-444         Julic Mayfield         20181219-0020         GEN-03, GEN-11, GEN-09, CLIM-01           INV-445         Diane Adams         20181219-0020         GEN-03, GEN-11, GEN-09, CLIM-01           INV-445 <td>INV-428</td> <td>Terri McClung</td> <td>20181219-0020</td> <td>GEN-03, GEN-11, GEN-09, CLIM-01</td>	INV-428	Terri McClung	20181219-0020	GEN-03, GEN-11, GEN-09, CLIM-01
INV-431         Jerry Mylius         20181219-0020         GEN-03, GEN-11, GEN-09, CLIM-01           INV-432         Zara Barron         20181219-0020         GEN-03, GEN-11, GEN-09, CLIM-01           INV-433         Cris Nelson         20181219-0020         GEN-03, GEN-11, GEN-09, CLIM-01           INV-434         Laura Sander         20181219-0020         GEN-03, GEN-11, GEN-09, CLIM-01           INV-435         Tracey Bonner         20181219-0020         GEN-03, GEN-11, GEN-09, CLIM-01           INV-436         Neal Baron         20181219-0020         GEN-03, GEN-11, GEN-09, CLIM-01           INV-436         Neal Baron         20181219-0020         GEN-03, GEN-11, GEN-09, CLIM-01           INV-437         Amy Maxvell         20181219-0020         GEN-03, GEN-11, GEN-09, CLIM-01           INV-439         Walter Breymann         20181219-0020         GEN-03, GEN-11, GEN-09, CLIM-01           INV-440         Jerry Bailcy         20181219-0020         GEN-03, GEN-11, GEN-09, CLIM-01           INV-441         Christopher Hathaway         20181219-0020         GEN-03, GEN-11, GEN-09, CLIM-01           INV-442         Edward Lackcy         20181219-0020         GEN-03, GEN-11, GEN-09, CLM-01           INV-444         Julie Mayfield         20181219-0020         GEN-03, GEN-11, GEN-09, CLM-01           INV-445	INV-429	Charles Spencer	20181219-0020	GEN-03, GEN-11, GEN-09, CLIM-01
INV-432         Zara Barron         20181219-0020         GEN-03, GEN-11, GEN-09, CLIM-01           INV-433         Cris Nelson         20181219-0020         GEN-03, GEN-11, GEN-09, CLIM-01           INV-434         Laura Sander         20181219-0020         GEN-03, GEN-11, GEN-09, CLIM-01           INV-435         Tracey Bonner         20181219-0020         GEN-03, GEN-11, GEN-09, CLIM-01           INV-436         Neal Baron         20181219-0020         GEN-03, GEN-11, GEN-09, CLIM-01           INV-437         Amy Maxwell         20181219-0020         GEN-03, GEN-11, GEN-09, CLIM-01           INV-438         Sabrina Cook         20181219-0020         GEN-03, GEN-11, GEN-09, CLIM-01           INV-439         Walter Breymann         20181219-0020         GEN-03, GEN-11, GEN-09, CLIM-01           INV-440         Jerry Bailey         20181219-0020         GEN-03, GEN-11, GEN-09, CLIM-01           INV-441         Christopher Hathaway         20181219-0020         GEN-03, GEN-11, GEN-09, CLIM-01           INV-442         Edward Lackey         20181219-0020         GEN-03, GEN-11, GEN-09, CLIM-01           INV-444         Julie Mayfield         20181219-0020         GEN-03, GEN-11, GEN-09, CLIM-01           INV-444         Julie Mayfield         20181219-0020         GEN-03, GEN-11, GEN-09, CLIM-01           INV-444 </td <td>INV-430</td> <td>Tracy Mcmillan</td> <td>20181219-0020</td> <td>GEN-03, GEN-11, GEN-09, CLIM-01</td>	INV-430	Tracy Mcmillan	20181219-0020	GEN-03, GEN-11, GEN-09, CLIM-01
INV-433         Cris Nelson         20181219-0020         GEN-03, GEN-11, GEN-09, CLIM-01           INV-434         Laura Sander         20181219-0020         GEN-03, GEN-11, GEN-09, CLIM-01           INV-435         Tracey Bonner         20181219-0020         GEN-03, GEN-11, GEN-09, CLIM-01           INV-436         Neal Baron         20181219-0020         GEN-03, GEN-11, GEN-09, CLIM-01           INV-437         Amy Maxwell         20181219-0020         GEN-03, GEN-11, GEN-09, CLIM-01           INV-438         Sabrina Cook         20181219-0020         GEN-03, GEN-11, GEN-09, CLIM-01           INV-439         Walter Breymann         20181219-0020         GEN-03, GEN-11, GEN-09, CLIM-01           INV-440         Jerry Bailey         20181219-0020         GEN-03, GEN-11, GEN-09, CLIM-01           INV-441         Christopher Hathaway         20181219-0020         GEN-03, GEN-11, GEN-09, CLIM-01           INV-442         Edward Lackey         20181219-0020         GEN-03, GEN-11, GEN-09, CLIM-01           INV-443         Laura Brush         20181219-0020         GEN-03, GEN-11, GEN-09, CLIM-01           INV-444         Julie Mayfield         20181219-0020         GEN-03, GEN-11, GEN-09, CLIM-01           INV-445         Diane Adams         20181219-0020         GEN-03, GEN-11, GEN-09, CLIM-01           INV-446	INV-431	Jerry Mylius	20181219-0020	GEN-03, GEN-11, GEN-09, CLIM-01
INV-434         Laura Sander         20181219-0020         GEN-03, GEN-11, GEN-09, CLIM-01           INV-435         Tracey Bonner         20181219-0020         GEN-03, GEN-11, GEN-09, CLIM-01           INV-436         Neal Baron         20181219-0020         GEN-03, GEN-11, GEN-09, CLIM-01           INV-437         Amy Maxwell         20181219-0020         GEN-03, GEN-11, GEN-09, CLIM-01           INV-438         Sabrina Cook         20181219-0020         GEN-03, GEN-11, GEN-09, CLIM-01           INV-439         Walter Breymann         20181219-0020         GEN-08, GEN-03, GEN-11, GEN-09, CLIM-01           INV-440         Jerry Bailey         20181219-0020         GEN-03, GEN-11, GEN-09, CLIM-01           INV-441         Christopher Hathaway         20181219-0020         GEN-03, GEN-11, GEN-09, CLIM-01           INV-442         Edward Lackey         20181219-0020         GEN-03, GEN-11, GEN-09, CLIM-01           INV-443         Laura Brush         20181219-0020         GEN-03, GEN-11, GEN-09, CLIM-01           INV-444         Julie Mayfield         20181219-0020         GEN-03, GEN-11, GEN-09, CLIM-01           INV-445         Diane Adams         20181219-0020         GEN-03, GEN-11, GEN-09, CLIM-01           INV-444         Julie Mayfield         20181219-0020         GEN-03, GEN-11, GEN-09, CLIM-01           I	INV-432	Zara Barron	20181219-0020	GEN-03, GEN-11, GEN-09, CLIM-01
INV-435         Tracey Bonner         20181219-0020         GEN-03, GEN-11, GEN-09, CLIM-01           INV-436         Neal Baron         20181219-0020         GEN-03, GEN-11, GEN-09, CLIM-01           INV-437         Amy Maxwell         20181219-0020         GEN-03, GEN-11, GEN-09, CLIM-01           INV-438         Sabrina Cook         20181219-0020         GEN-03, GEN-11, GEN-09, CLIM-01           INV-438         Sabrina Cook         20181219-0020         GEN-03, GEN-11, GEN-09, CLIM-01           INV-440         Jerry Bailey         20181219-0020         GEN-03, GEN-11, GEN-09, CLIM-01           INV-441         Christopher Hathaway         20181219-0020         GEN-03, GEN-11, GEN-09, CLIM-01           INV-442         Edward Lackey         20181219-0020         GEN-03, GEN-11, GEN-09, CLIM-01           INV-443         Laura Brush         20181219-0020         GEN-03, GEN-11, GEN-09, CLIM-01           INV-444         Julie Mayfield         20181219-0020         GEN-03, GEN-11, GEN-09, CLM-01           INV-445         Diane Adams         20181219-0020         GEN-03, GEN-11, GEN-09, CLM-01           INV-444         Julie Mayfield         20181219-0020         GEN-03, GEN-11, GEN-09, CLM-01           INV-445         Diane Adams         20181219-0020         GEN-03, GEN-11, GEN-09, CLM-01           INV-445	INV-433	Cris Nelson	20181219-0020	GEN-03, GEN-11, GEN-09, CLIM-01
INV-436         Neal Baron         20181219-0020         GEN-03, GEN-11, GEN-09, CLIM-01           INV-437         Amy Maxwell         20181219-0020         GEN-03, GEN-11, GEN-09, CLIM-01           INV-438         Sabrina Cook         20181219-0020         GEN-03, GEN-11, GEN-09, CLIM-01           INV-439         Walter Breymann         20181219-0020         GEN-03, GEN-11, GEN-09, CLIM-01           INV-440         Jerry Bailey         20181219-0020         GEN-03, GEN-11, GEN-09, CLIM-01           INV-441         Christopher Hathaway         20181219-0020         GEN-03, GEN-11, GEN-09, CLIM-01           INV-442         Edward Lackey         20181219-0020         GEN-03, GEN-11, GEN-09, CLIM-01           INV-443         Laura Brush         20181219-0020         GEN-03, GEN-11, GEN-09, CLIM-01           INV-444         Julie Mayfield         20181219-0020         GEN-03, GEN-11, GEN-09, CLIM-01           INV-445         Diane Adams         20181219-0020         GEN-03, GEN-11, GEN-09, CLIM-01           INV-445         Diane Adams         20181219-0020         GEN-03, GEN-11, GEN-09, CLIM-01           INV-444         Jule Mayfield         20181219-0020         GEN-03, GEN-11, GEN-09, CLIM-01           INV-445         Diane Adams         20181219-0020         GEN-03, GEN-11, GEN-09, CLIM-01           INV-445	INV-434	Laura Sander	20181219-0020	GEN-03, GEN-11, GEN-09, CLIM-01
INV-437         Amy Maxwell         20181219-0020         GEN-03, GEN-11, GEN-09, CLIM-01           INV-438         Sabrina Cook         20181219-0020         GEN-03, GEN-11, GEN-09, CLIM-01           INV-439         Walter Breymann         20181219-0020         GEN-03, GEN-11, GEN-09, CLIM-01           INV-440         Jerry Bailey         20181219-0020         GEN-03, GEN-11, GEN-09, CLIM-01           INV-441         Christopher Hathaway         20181219-0020         GEN-03, GEN-11, GEN-09, CLIM-01           INV-442         Edward Lackey         20181219-0020         GEN-03, GEN-11, GEN-09, CLIM-01           INV-443         Laura Brush         20181219-0020         GEN-03, GEN-11, GEN-09, CLIM-01           INV-444         Julie Mayfield         20181219-0020         GEN-03, GEN-11, GEN-09, CLIM-01           INV-445         Diane Adams         20181219-0020         GEN-03, GEN-11, GEN-09, CLIM-01           INV-446         Jo Boies         20181219-0020         GEN-03, GEN-11, GEN-09, CLM-01           INV-446         Jo Boies         20181219-0020         GEN-03, GEN-11, GEN-09, CLM-01           INV-447         Choky Alvarez         20181219-0020         GEN-03, GEN-11, GEN-09, CLM-01           INV-448         Gary Hild         20181219-0020         GEN-03, GEN-11, GEN-09, CLM-01           INV-450 <td< td=""><td>INV-435</td><td>Tracey Bonner</td><td>20181219-0020</td><td>GEN-03, GEN-11, GEN-09, CLIM-01</td></td<>	INV-435	Tracey Bonner	20181219-0020	GEN-03, GEN-11, GEN-09, CLIM-01
INV-438         Sabrina Cook         20181219-0020         GEN-03, GEN-11, GEN-09, CLIM-01           INV-439         Walter Breymann         20181219-0020         GEN-08, GEN-03, GEN-11, GEN-09, CLIM-01           INV-440         Jerry Bailey         20181219-0020         GEN-03, GEN-11, GEN-09, CLIM-01           INV-441         Christopher Hathaway         20181219-0020         GEN-03, GEN-11, GEN-09, CLIM-01           INV-442         Edward Lackey         20181219-0020         GEN-03, GEN-11, GEN-09, CLIM-01           INV-443         Laura Brush         20181219-0020         GEN-03, GEN-11, GEN-09, CLIM-01           INV-444         Julie Mayfield         20181219-0020         GEN-03, GEN-11, GEN-09, CLIM-01           INV-445         Diane Adams         20181219-0020         GEN-03, GEN-11, GEN-09, CLIM-01           INV-445         Diane Adams         20181219-0020         GEN-03, GEN-11, GEN-09, CLIM-01           INV-446         Jo Boies         20181219-0020         GEN-03, GEN-11, GEN-09, CLIM-01           INV-447         Choky Alvarez         20181219-0020         GEN-03, GEN-11, GEN-09, CLIM-01           INV-448         Gary Hild         20181219-0020         GEN-03, GEN-11, GEN-09, CLIM-01           INV-449         Susan Hradsky         20181219-0020         GEN-03, GEN-11, GEN-09, CLIM-01           INV-450	INV-436	Neal Baron	20181219-0020	GEN-03, GEN-11, GEN-09, CLIM-01
INV-439         Walter Breymann         20181219-0020         GEN-08, GEN-03, GEN-11, GEN-09, CLIM-01           INV-440         Jerry Bailey         20181219-0020         GEN-03, GEN-11, GEN-09, CLIM-01           INV-441         Christopher Hathaway         20181219-0020         GEN-03, GEN-11, GEN-09, CLIM-01           INV-442         Edward Lackey         20181219-0020         GEN-03, GEN-11, GEN-09, CLIM-01           INV-443         Laura Brush         20181219-0020         GEN-03, GEN-11, GEN-09, CLIM-01           INV-444         Julie Mayfield         20181219-0020         GEN-03, GEN-11, GEN-09, CLIM-01           INV-445         Diane Adams         20181219-0020         GEN-03, GEN-11, GEN-09, CLIM-01           INV-446         Jo Boies         20181219-0020         GEN-03, GEN-11, GEN-09, CLIM-01           INV-447         Choky Alvarez         20181219-0020         GEN-03, GEN-11, GEN-09, CLIM-01           INV-448         Gary Hild         20181219-0020         GEN-03, GEN-11, GEN-09, CLIM-01           INV-449         Susan Hradsky         20181219-0020         GEN-03, GEN-11, GEN-09, CLIM-01           INV-449         Susan Hradsky         20181219-0020         GEN-03, GEN-11, GEN-09, CLIM-01           INV-450         Nelda Salinas         20181219-0020         GEN-03, GEN-11, GEN-09, CLIM-01           INV-	INV-437	Amy Maxwell	20181219-0020	GEN-03, GEN-11, GEN-09, CLIM-01
INV-440         Jerry Bailey         20181219-0020         GEN-03, GEN-11, GEN-09, CLIM-01           INV-441         Christopher Hathaway         20181219-0020         GEN-03, GEN-11, GEN-09, CLIM-01           INV-442         Edward Lackey         20181219-0020         GEN-03, GEN-11, GEN-09, CLIM-01           INV-443         Laura Brush         20181219-0020         GEN-03, GEN-11, GEN-09, CLIM-01           INV-444         Julie Mayfield         20181219-0020         GEN-03, GEN-11, GEN-09, CLIM-01           INV-445         Diane Adams         20181219-0020         GEN-03, GEN-11, GEN-09, CLIM-01           INV-445         Diane Adams         20181219-0020         GEN-03, GEN-11, GEN-09, CLIM-01           INV-446         Jo Boies         20181219-0020         GEN-03, GEN-11, GEN-09, CLIM-01           INV-447         Choky Alvarez         20181219-0020         GEN-03, GEN-11, GEN-09, CLIM-01           INV-448         Gary Hild         20181219-0020         GEN-03, GEN-11, GEN-09, CLIM-01           INV-449         Susan Hradsky         20181219-0020         GEN-03, GEN-11, GEN-09, CLIM-01           INV-450         Nelda Salinas         20181219-0020         GEN-03, GEN-11, GEN-09, CLIM-01           INV-451         Ed Breidenbach         20181219-0020         GEN-03, GEN-11, GEN-09, CLIM-01           INV-452	INV-438	Sabrina Cook	20181219-0020	GEN-03, GEN-11, GEN-09, CLIM-01
INV-441         Christopher Hathaway         20181219-0020         GEN-03, GEN-11, GEN-09, CLIM-01           INV-442         Edward Lackey         20181219-0020         GEN-03, GEN-11, GEN-09, CLIM-01           INV-443         Laura Brush         20181219-0020         GEN-03, GEN-11, GEN-09, CLIM-01           INV-444         Julie Mayfield         20181219-0020         GEN-03, GEN-11, GEN-09, CLIM-01           INV-444         Julie Mayfield         20181219-0020         GEN-03, GEN-11, GEN-09, CLIM-01           INV-445         Diane Adams         20181219-0020         GEN-03, GEN-11, GEN-09, CLIM-01           INV-446         Jo Boies         20181219-0020         GEN-03, GEN-11, GEN-09, CLIM-01           INV-447         Choky Alvarez         20181219-0020         GEN-03, GEN-11, GEN-09, CLIM-01           INV-448         Gary Hild         20181219-0020         GEN-03, GEN-11, GEN-09, CLIM-01           INV-448         Gary Hild         20181219-0020         GEN-03, GEN-11, GEN-09, CLIM-01           INV-449         Susan Hradsky         20181219-0020         GEN-03, GEN-11, GEN-09, CLIM-01           INV-450         Nelda Salinas         20181219-0020         GEN-03, GEN-11, GEN-09, CLIM-01           INV-451         Ed Breidenbach         20181219-0021         GEN-03, GEN-11, GEN-09, CLIM-01           INV-452	INV-439	Walter Breymann	20181219-0020	GEN-08, GEN-03, GEN-11, GEN-09, CLIM-01
INV-442         Edward Lackey         20181219-0020         GEN-03, GEN-11, GEN-09, CLIM-01           INV-443         Laura Brush         20181219-0020         GEN-03, GEN-11, GEN-09, CLIM-01           INV-444         Julie Mayfield         20181219-0020         GEN-03, GEN-11, GEN-09, CLIM-01           INV-445         Diane Adams         20181219-0020         GEN-03, GEN-11, GEN-09, CLIM-01           INV-445         Diane Adams         20181219-0020         GEN-03, GEN-11, GEN-09, CLIM-01           INV-446         Jo Boies         20181219-0020         GEN-03, GEN-11, GEN-09, CLIM-01           INV-447         Choky Alvarez         20181219-0020         GEN-03, GEN-11, GEN-09, CLIM-01           INV-448         Gary Hild         20181219-0020         GEN-03, GEN-11, GEN-09, CLIM-01           INV-449         Susan Hradsky         20181219-0020         GEN-03, GEN-11, GEN-09, CLIM-01           INV-450         Nelda Salinas         20181219-0020         GEN-03, GEN-11, GEN-09, CLIM-01           INV-451         Ed Breidenbach         20181219-0020         GEN-03, GEN-11, GEN-09, CLIM-01           INV-452         Rhonda Boehm         20181219-0021         GEN-03, GEN-11, GEN-09, CLIM-01           INV-454         Mary Tietjen         20181219-0021         GEN-03, GEN-11, GEN-09, CLIM-01           INV-455 <t< td=""><td>INV-440</td><td>Jerry Bailey</td><td>20181219-0020</td><td>GEN-03, GEN-11, GEN-09, CLIM-01</td></t<>	INV-440	Jerry Bailey	20181219-0020	GEN-03, GEN-11, GEN-09, CLIM-01
INV-443         Laura Brush         20181219-0020         GEN-03, GEN-11, GEN-09, CLIM-01           INV-444         Julic Mayfield         20181219-0020         GEN-03, GEN-11, GEN-09, CLIM-01           INV-445         Diane Adams         20181219-0020         GEN-03, GEN-11, GEN-09, CLIM-01           INV-445         Diane Adams         20181219-0020         GEN-03, GEN-11, GEN-09, CLIM-01           INV-446         Jo Boies         20181219-0020         GEN-03, GEN-11, GEN-09, CLIM-01           INV-447         Choky Alvarez         20181219-0020         GEN-03, GEN-11, GEN-09, CLIM-01           INV-448         Gary Hild         20181219-0020         GEN-03, GEN-11, GEN-09, CLIM-01           INV-449         Susan Hradsky         20181219-0020         GEN-03, GEN-11, GEN-09, CLIM-01           INV-450         Nelda Salinas         20181219-0020         GEN-03, GEN-11, GEN-09, CLIM-01           INV-451         Ed Breidenbach         20181219-0020         GEN-03, GEN-11, GEN-09, CLIM-01           INV-452         Rhonda Boehm         20181219-0020         GEN-03, GEN-11, GEN-09, CLIM-01           INV-453         Margaret Little         20181219-0021         GEN-03, GEN-11, GEN-09, CLIM-01           INV-454         Mary Tietjen         20181219-0021         GEN-03, GEN-11, GEN-09, CLIM-01           INV-455	INV-441	Christopher Hathaway	20181219-0020	GEN-03, GEN-11, GEN-09, CLIM-01
INV-444         Julie Mayfield         20181219-0020         GEN-03, GEN-11, GEN-09, CLIM-01           INV-445         Diane Adams         20181219-0020         GEN-03, GEN-11, GEN-09, CLIM-01           INV-446         Jo Boies         20181219-0020         GEN-03, GEN-11, GEN-09, CLIM-01           INV-447         Choky Alvarez         20181219-0020         GEN-03, GEN-11, GEN-09, CLIM-01           INV-448         Gary Hild         20181219-0020         GEN-03, GEN-11, GEN-09, CLIM-01           INV-449         Susan Hradsky         20181219-0020         GEN-03, GEN-11, GEN-09, CLIM-01           INV-450         Nelda Salinas         20181219-0020         GEN-03, GEN-11, GEN-09, CLIM-01           INV-450         Nelda Salinas         20181219-0020         GEN-03, GEN-11, GEN-09, CLIM-01           INV-451         Ed Breidenbach         20181219-0020         GEN-03, GEN-11, GEN-09, CLIM-01           INV-452         Rhonda Boehm         20181219-0020         GEN-03, GEN-11, GEN-09, CLIM-01           INV-453         Margaret Little         20181219-0021         GEN-03, GEN-11, GEN-09, CLIM-01           INV-454         Mary Tietjen         20181219-0021         GEN-03, GEN-11, GEN-09, CLIM-01           INV-455         Sarah Simpson         20181219-0021         GEN-03, GEN-11, GEN-09, CLIM-01           INV-456	INV-442	Edward Lackey	20181219-0020	GEN-03, GEN-11, GEN-09, CLIM-01
INV-445Diane Adams20181219-0020GEN-03, GEN-11, GEN-09, CLIM-01INV-446Jo Boies20181219-0020GEN-03, GEN-11, GEN-09, CLIM-01INV-447Choky Alvarez20181219-0020GEN-03, GEN-11, GEN-09, CLIM-01INV-448Gary Hild20181219-0020GEN-03, GEN-11, GEN-09, CLIM-01INV-449Susan Hradsky20181219-0020GEN-03, GEN-11, GEN-09, CLIM-01INV-450Nelda Salinas20181219-0020GEN-03, GEN-11, GEN-09, CLIM-01INV-451Ed Breidenbach20181219-0020GEN-03, GEN-11, GEN-09, CLIM-01INV-452Rhonda Boehm20181219-0020GEN-03, GEN-11, GEN-09, CLIM-01INV-453Margaret Little20181219-0020GEN-03, GEN-11, GEN-09, CLIM-01INV-454Mary Tietjen20181219-0021GEN-03, GEN-11, GEN-09, CLIM-01INV-455Sarah Simpson20181219-0021GEN-03, GEN-11, GEN-09, CLIM-01INV-456Craig Parker20181219-0021GEN-03, GEN-11, GEN-09, CLIM-01INV-457Sharon Daly20181219-0021GEN-03, GEN-11, GEN-09, CLIM-01INV-458Teresa Stoever20181219-0021GEN-03, GEN-11, GEN-09, CLIM-01INV-459No Name Given20181219-0021GEN-03, GEN-03, GEN-11, GEN-09, CLIM-01	INV-443	Laura Brush	20181219-0020	GEN-03, GEN-11, GEN-09, CLIM-01
INV-446         Jo Boies         20181219-0020         GEN-03, GEN-11, GEN-09, CLIM-01           INV-447         Choky Alvarez         20181219-0020         GEN-03, GEN-11, GEN-09, CLIM-01           INV-448         Gary Hild         20181219-0020         GEN-03, GEN-11, GEN-09, CLIM-01           INV-449         Susan Hradsky         20181219-0020         GEN-03, GEN-11, GEN-09, CLIM-01           INV-450         Nelda Salinas         20181219-0020         GEN-03, GEN-11, GEN-09, CLIM-01           INV-451         Ed Breidenbach         20181219-0020         GEN-03, GEN-11, GEN-09, CLIM-01           INV-452         Rhonda Boehm         20181219-0020         GEN-03, GEN-11, GEN-09, CLIM-01           INV-453         Margaret Little         20181219-0020         GEN-03, GEN-11, GEN-09, CLIM-01           INV-454         Margaret Little         20181219-0021         GEN-03, GEN-11, GEN-09, CLIM-01           INV-454         Margaret Little         20181219-0021         GEN-03, GEN-11, GEN-09, CLIM-01           INV-455         Sarah Simpson         20181219-0021         GEN-08, GEN-03, GEN-11, GEN-09, CLIM-01           INV-456         Craig Parker         20181219-0021         GEN-03, GEN-11, GEN-09, CLIM-01           INV-457         Sharon Daly         20181219-0021         GEN-03, GEN-11, GEN-09, CLIM-01           INV-45	INV-444	Julie Mayfield	20181219-0020	GEN-03, GEN-11, GEN-09, CLIM-01
INV-447Choky Alvarez20181219-0020GEN-03, GEN-11, GEN-09, CLIM-01INV-448Gary Hild20181219-0020GEN-03, GEN-11, GEN-09, CLIM-01INV-449Susan Hradsky20181219-0020GEN-03, GEN-11, GEN-09, CLIM-01INV-450Nelda Salinas20181219-0020GEN-03, GEN-11, GEN-09, CLIM-01INV-451Ed Breidenbach20181219-0020GEN-03, GEN-11, GEN-09, CLIM-01INV-452Rhonda Boehm20181219-0020GEN-03, GEN-11, GEN-09, CLIM-01INV-453Margaret Little20181219-0021GEN-03, GEN-11, GEN-09, CLIM-01INV-454Mary Tietjen20181219-0021GEN-08, GEN-03, GEN-11, GEN-09, CLIM-01INV-455Sarah Simpson20181219-0021GEN-08, GEN-03, GEN-11, GEN-09, CLIM-01INV-456Craig Parker20181219-0021GEN-08, GEN-03, GEN-11, GEN-09, CLIM-01INV-457Sharon Daly20181219-0021GEN-08, GEN-03, GEN-11, GEN-09, CLIM-01INV-458Teresa Stoever20181219-0021GEN-08, GEN-03, GEN-11, GEN-09, CLIM-01INV-459No Name Given20181219-0021GEN-08, GEN-03, GEN-11, GEN-09, CLIM-01	INV-445	Diane Adams	20181219-0020	GEN-03, GEN-11, GEN-09, CLIM-01
INV-448         Gary Hild         20181219-0020         GEN-08, GEN-03, GEN-11, GEN-09, CLIM-01           INV-449         Susan Hradsky         20181219-0020         GEN-03, GEN-11, GEN-09, CLIM-01           INV-450         Nelda Salinas         20181219-0020         GEN-03, GEN-11, GEN-09, CLIM-01           INV-451         Ed Breidenbach         20181219-0020         GEN-03, GEN-11, GEN-09, CLIM-01           INV-452         Rhonda Boehm         20181219-0020         GEN-03, GEN-11, GEN-09, CLIM-01           INV-453         Margaret Little         20181219-0020         GEN-03, GEN-11, GEN-09, CLIM-01           INV-454         Margaret Little         20181219-0021         GEN-03, GEN-11, GEN-09, CLIM-01           INV-455         Sarah Simpson         20181219-0021         GEN-03, GEN-11, GEN-09, CLIM-01           INV-456         Craig Parker         20181219-0021         GEN-08, GEN-03, GEN-11, GEN-09, CLIM-01           INV-456         Craig Parker         20181219-0021         GEN-08, GEN-03, GEN-11, GEN-09, CLIM-01           INV-457         Sharon Daly         20181219-0021         GEN-08, GEN-03, GEN-11, GEN-09, CLIM-01           INV-458         Teresa Stoever         20181219-0021         GEN-08, GEN-03, GEN-11, GEN-09, CLIM-01           INV-459         No Name Given         20181219-0021         GEN-08, GEN-03, GEN-11, GEN-09, CLIM-01	INV-446	Jo Boies	20181219-0020	GEN-03, GEN-11, GEN-09, CLIM-01
INV-449         Susan Hradsky         20181219-0020         GEN-03, GEN-11, GEN-09, CLIM-01           INV-450         Nelda Salinas         20181219-0020         GEN-03, GEN-11, GEN-09, CLIM-01           INV-451         Ed Breidenbach         20181219-0020         GEN-03, GEN-11, GEN-09, CLIM-01           INV-452         Rhonda Boehm         20181219-0020         GEN-03, GEN-11, GEN-09, CLIM-01           INV-452         Rhonda Boehm         20181219-0020         GEN-03, GEN-11, GEN-09, CLIM-01           INV-453         Margaret Little         20181219-0021         GEN-03, GEN-11, GEN-09, CLIM-01           INV-454         Mary Tietjen         20181219-0021         GEN-08, GEN-03, GEN-11, GEN-09, CLIM-01           INV-455         Sarah Simpson         20181219-0021         GEN-08, GEN-03, GEN-11, GEN-09, CLIM-01           INV-456         Craig Parker         20181219-0021         GEN-03, GEN-11, GEN-09, CLIM-01           INV-457         Sharon Daly         20181219-0021         GEN-03, GEN-11, GEN-09, CLIM-01           INV-458         Teresa Stoever         20181219-0021         GEN-08, GEN-03, GEN-11, GEN-09, CLIM-01           INV-459         No Name Given         20181219-0021         GEN-08, GEN-03, GEN-11, GEN-09, CLIM-01	INV-447	Choky Alvarez	20181219-0020	GEN-03, GEN-11, GEN-09, CLIM-01
INV-450Nelda Salinas20181219-0020GEN-03, GEN-11, GEN-09, CLIM-01INV-451Ed Breidenbach20181219-0020GEN-03, GEN-11, GEN-09, CLIM-01INV-452Rhonda Boehm20181219-0020GEN-03, GEN-11, GEN-09, CLIM-01INV-453Margaret Little20181219-0021GEN-03, GEN-11, GEN-09, CLIM-01INV-454Mary Tietjen20181219-0021GEN-08, GEN-03, GEN-11, GEN-09, CLIM-01INV-455Sarah Simpson20181219-0021GEN-08, GEN-03, GEN-11, GEN-09, CLIM-01INV-456Craig Parker20181219-0021GEN-03, GEN-11, GEN-09, CLIM-01INV-457Sharon Daly20181219-0021GEN-08, GEN-03, GEN-11, GEN-09, CLIM-01INV-458Teresa Stoever20181219-0021GEN-08, GEN-03, GEN-11, GEN-09, CLIM-01INV-459No Name Given20181219-0021GEN-08, GEN-03, GEN-11, GEN-09, CLIM-01	INV-448	Gary Hild	20181219-0020	GEN-08, GEN-03, GEN-11, GEN-09, CLIM-01
INV-451Ed Breidenbach20181219-0020GEN-03, GEN-11, GEN-09, CLIM-01INV-452Rhonda Boehm20181219-0020GEN-03, GEN-11, GEN-09, CLIM-01INV-453Margaret Little20181219-0021GEN-03, GEN-11, GEN-09, CLIM-01INV-454Mary Tietjen20181219-0021GEN-08, GEN-03, GEN-11, GEN-09, CLIM-01INV-455Sarah Simpson20181219-0021GEN-08, GEN-03, GEN-11, GEN-09, CLIM-01INV-456Craig Parker20181219-0021GEN-03, GEN-11, GEN-09, CLIM-01INV-457Sharon Daly20181219-0021GEN-08, GEN-03, GEN-11, GEN-09, CLIM-01INV-458Teresa Stoever20181219-0021GEN-08, GEN-03, GEN-11, GEN-09, CLIM-01INV-459No Name Given20181219-0021GEN-08, GEN-03, GEN-11, GEN-09, CLIM-01	INV-449	Susan Hradsky	20181219-0020	GEN-03, GEN-11, GEN-09, CLIM-01
INV-452Rhonda Boehm20181219-0020GEN-03, GEN-11, GEN-09, CLIM-01INV-453Margaret Little20181219-0021GEN-03, GEN-11, GEN-09, CLIM-01INV-454Mary Tietjen20181219-0021GEN-08, GEN-03, GEN-11, GEN-09, CLIM-01INV-455Sarah Simpson20181219-0021GEN-08, GEN-03, GEN-11, GEN-09, CLIM-01INV-456Craig Parker20181219-0021GEN-03, GEN-11, GEN-09, CLIM-01INV-457Sharon Daly20181219-0021GEN-08, GEN-03, GEN-11, GEN-09, CLIM-01INV-458Teresa Stoever20181219-0021GEN-08, GEN-03, GEN-11, GEN-09, CLIM-01INV-459No Name Given20181219-0021GEN-08, GEN-03, GEN-11, GEN-09, CLIM-01	INV-450	Nelda Salinas	20181219-0020	GEN-03, GEN-11, GEN-09, CLIM-01
INV-453Margaret Little20181219-0021GEN-03, GEN-11, GEN-09, CLIM-01INV-454Mary Tietjen20181219-0021GEN-08, GEN-03, GEN-11, GEN-09, CLIM-01INV-455Sarah Simpson20181219-0021GEN-08, GEN-03, GEN-11, GEN-09, CLIM-01INV-456Craig Parker20181219-0021GEN-03, GEN-11, GEN-09, CLIM-01INV-457Sharon Daly20181219-0021GEN-08, GEN-03, GEN-11, GEN-09, CLIM-01INV-458Teresa Stoever20181219-0021GEN-08, GEN-03, GEN-11, GEN-09, CLIM-01INV-459No Name Given20181219-0021GEN-08, GEN-03, GEN-11, GEN-09, CLIM-01	INV-451	Ed Breidenbach	20181219-0020	GEN-03, GEN-11, GEN-09, CLIM-01
INV-454         Mary Tietjen         20181219-0021         GEN-08, GEN-03, GEN-11, GEN-09, CLIM-01           INV-455         Sarah Simpson         20181219-0021         GEN-08, GEN-03, GEN-11, GEN-09, CLIM-01           INV-456         Craig Parker         20181219-0021         GEN-03, GEN-11, GEN-09, CLIM-01           INV-457         Sharon Daly         20181219-0021         GEN-08, GEN-03, GEN-11, GEN-09, CLIM-01           INV-458         Teresa Stoever         20181219-0021         GEN-08, GEN-03, GEN-11, GEN-09, CLIM-01           INV-459         No Name Given         20181219-0021         GEN-08, GEN-03, GEN-11, GEN-09, CLIM-01	INV-452	Rhonda Boehm	20181219-0020	GEN-03, GEN-11, GEN-09, CLIM-01
INV-455         Sarah Simpson         20181219-0021         GEN-08, GEN-03, GEN-11, GEN-09, CLIM-01           INV-456         Craig Parker         20181219-0021         GEN-03, GEN-11, GEN-09, CLIM-01           INV-457         Sharon Daly         20181219-0021         GEN-08, GEN-03, GEN-11, GEN-09, CLIM-01           INV-458         Teresa Stoever         20181219-0021         GEN-08, GEN-03, GEN-11, GEN-09, CLIM-01           INV-459         No Name Given         20181219-0021         GEN-08, GEN-03, GEN-11, GEN-09, CLIM-01	INV-453	Margaret Little	20181219-0021	GEN-03, GEN-11, GEN-09, CLIM-01
INV-456         Craig Parker         20181219-0021         GEN-03, GEN-11, GEN-09, CLIM-01           INV-457         Sharon Daly         20181219-0021         GEN-08, GEN-03, GEN-11, GEN-09, CLIM-01           INV-458         Teresa Stoever         20181219-0021         GEN-08, GEN-03, GEN-11, GEN-09, CLIM-01           INV-459         No Name Given         20181219-0021         GEN-08, GEN-03, GEN-11, GEN-09, CLIM-01	INV-454	Mary Tietjen	20181219-0021	GEN-08, GEN-03, GEN-11, GEN-09, CLIM-01
INV-457         Sharon Daly         20181219-0021         GEN-08, GEN-03, GEN-11, GEN-09, CLIM-01           INV-458         Teresa Stoever         20181219-0021         GEN-08, GEN-03, GEN-11, GEN-09, CLIM-01           INV-459         No Name Given         20181219-0021         GEN-08, GEN-03, GEN-11, GEN-09, CLIM-01	INV-455	Sarah Simpson	20181219-0021	GEN-08, GEN-03, GEN-11, GEN-09, CLIM-01
INV-458         Teresa Stoever         20181219-0021         GEN-08, GEN-03, GEN-11, GEN-09, CLIM-01           INV-459         No Name Given         20181219-0021         GEN-08, GEN-03, GEN-11, GEN-09, CLIM-01	INV-456	Craig Parker	20181219-0021	GEN-03, GEN-11, GEN-09, CLIM-01
INV-459         No Name Given         20181219-0021         GEN-08, GEN-03, GEN-11, GEN-09, CLIM-01	INV-457	Sharon Daly	20181219-0021	GEN-08, GEN-03, GEN-11, GEN-09, CLIM-01
	INV-458	Teresa Stoever	20181219-0021	GEN-08, GEN-03, GEN-11, GEN-09, CLIM-01
INV-460         Sandra Sparks         20181219-0021         GEN-03, GEN-11, GEN-09, CLIM-01	INV-459	No Name Given	20181219-0021	GEN-08, GEN-03, GEN-11, GEN-09, CLIM-01
	INV-460	Sandra Sparks	20181219-0021	GEN-03, GEN-11, GEN-09, CLIM-01

INV-461         Karen Grosse-Ramirez         20181219-0021         GEN-03, GEN-11, GEN-09, CLIM-01           INV-462         J F Yee         20181219-0021         GEN-03, GEN-11, GEN-09, CLIM-01           INV-463         Pamela Hardwick         20181219-0021         GEN-03, GEN-11, GEN-09, CLIM-01           INV-464         Ron Unger         20181219-0021         GEN-03, GEN-11, GEN-09, CLIM-01           INV-465         David Carter         20181219-0021         GEN-03, GEN-11, GEN-09, CLIM-01           INV-466         Jose De Souza         20181219-0021         GEN-03, GEN-11, GEN-09, CLIM-01           INV-466         Aforso SaldaOa         20181219-0021         GEN-03, GEN-11, GEN-09, CLIM-01           INV-468         Afforso SaldaOa         20181219-0021         GEN-03, GEN-11, GEN-09, CLIM-01           INV-476         Machael Peterson         20181219-0021         GEN-03, GEN-11, GEN-09, CLIM-01           INV-471         Noe Acevedo         20181219-0021         GEN-03, GEN-11, GEN-09, CLIM-01           INV-472         Juan Tejeda         20181219-0021         GEN-03, GEN-11, GEN-09, CLIM-01           INV-474         Archana Purushotham         20181219-0021         GEN-03, GEN-11, GEN-09, CLIM-01           INV-475         Sybii Morgan         20181219-0021         GEN-03, GEN-11, GEN-09, CLIM-01           INV	Letter Code	<b>Commenter Name/Affiliation</b>	Accession Number	Comment Code(s)
INV-463         Pamela Hardwick         20181219-0021         GEN-03, GEN-11, GEN-09, CLIM-01           INV-464         Ron Unger         20181219-0021         GEN-03, GEN-11, GEN-09, CLIM-01           INV-465         David Carter         20181219-0021         GEN-03, GEN-11, GEN-09, CLIM-01           INV-465         Jose De Souza         20181219-0021         GEN-03, GEN-11, GEN-09, CLIM-01           INV-467         Rebecca Sims         20181219-0021         GEN-03, GEN-11, GEN-09, CLIM-01           INV-468         Alfonso SaldaÓa         20181219-0021         GEN-03, GEN-11, GEN-09, CLIM-01           INV-469         Santiago Gomez         20181219-0021         GEN-03, GEN-11, GEN-09, CLIM-01           INV-470         Michael Pterson         20181219-0021         GEN-03, GEN-11, GEN-09, CLIM-01           INV-471         Noc Acevedo         20181219-0021         GEN-03, GEN-11, GEN-09, CLIM-01           INV-472         Juan Tejeda         20181219-0021         GEN-03, GEN-11, GEN-09, CLIM-01           INV-474         Archana Purushotham         20181219-0021         GEN-03, GEN-11, GEN-09, CLIM-01           INV-475         Sybil Morgan         20181219-0021         GEN-03, GEN-11, GEN-09, CLIM-01           INV-476         Susan Cooper         20181219-0021         GEN-03, GEN-11, GEN-09, CLIM-01           INV-478	INV-461	Karen Grosse-Ramirez	20181219-0021	GEN-03, GEN-11, GEN-09, CLIM-01
INV-464         Ron Unger         20181219-0021         GEN-03, GEN-11, GEN-09, CLIM-01           INV-465         David Carter         20181219-0021         GEN-03, GEN-11, GEN-09, CLIM-01           INV-466         Jose De Souza         20181219-0021         GEN-03, GEN-11, GEN-09, CLIM-01           INV-467         Rebecca Sims         20181219-0021         GEN-03, GEN-11, GEN-09, CLIM-01           INV-468         Alfonso SaldaÖa         20181219-0021         GEN-03, GEN-11, GEN-09, CLIM-01           INV-469         Santiago Gomez         20181219-0021         GEN-03, GEN-11, GEN-09, CLIM-01           INV-470         Michael Peterson         20181219-0021         GEN-03, GEN-11, GEN-09, CLIM-01           INV-471         Noe Acevedo         20181219-0021         GEN-03, GEN-11, GEN-09, CLIM-01           INV-472         Juan Tejeda         20181219-0021         GEN-03, GEN-11, GEN-09, CLIM-01           INV-473         Maria Anna Esparza         20181219-0021         GEN-03, GEN-11, GEN-09, CLIM-01           INV-475         Sybil Morgan         20181219-0021         GEN-03, GEN-11, GEN-09, CLIM-01           INV-476         Susan Cooper         20181219-0021         GEN-03, GEN-11, GEN-09, CLIM-01           INV-477         Mary Miller         20181219-0022         GEN-03, GEN-11, GEN-09, CLIM-01           INV-476 <td>INV-462</td> <td>J E Yee</td> <td>20181219-0021</td> <td>GEN-03, GEN-11, GEN-09, CLIM-01</td>	INV-462	J E Yee	20181219-0021	GEN-03, GEN-11, GEN-09, CLIM-01
INV-465         David Carter         20181219-0021         GEN-03, GEN-11, GEN-09, CLIM-01           INV-466         Jose De Souza         20181219-0021         GEN-03, GEN-11, GEN-09, CLIM-01           INV-467         Rebecca Sims         20181219-0021         GEN-03, GEN-11, GEN-09, CLIM-01           INV-466         Alfonso SaldaÕa         20181219-0021         GEN-03, GEN-11, GEN-09, CLIM-01           INV-469         Santiago Gomez         20181219-0021         GEN-03, GEN-11, GEN-09, CLIM-01           INV-470         Michael Peterson         20181219-0021         GEN-03, GEN-11, GEN-09, CLIM-01           INV-471         Noc Acevedo         20181219-0021         GEN-03, GEN-11, GEN-09, CLIM-01           INV-473         Maria Anna Esparza         20181219-0021         GEN-03, GEN-11, GEN-09, CLIM-01           INV-474         Archana Purushotham         20181219-0021         GEN-03, GEN-11, GEN-09, CLIM-01           INV-475         Sybii Morgan         20181219-0021         GEN-03, GEN-11, GEN-09, CLIM-01           INV-476         Susar Cooper         20181219-0021         GEN-03, GEN-11, GEN-09, CLIM-01           INV-477         Mary Miller         20181219-0022         GEN-03, GEN-11, GEN-09, CLM-01           INV-479         Gwynne Caroscilla         20181219-0022         GEN-03, GEN-11, GEN-09, CLM-01           <	INV-463	Pamela Hardwick	20181219-0021	GEN-03, GEN-11, GEN-09, CLIM-01
INV-466         Jose De Souza         20181219-0021         ALTS-04, GEN-03, GEN-11, GEN-09, CLIM-01           INV-467         Rebecca Sims         20181219-0021         GEN-03, GEN-11, GEN-09, CLIM-01           INV-468         Alfonso SaldaÒa         20181219-0021         GEN-03, GEN-11, GEN-09, CLIM-01           INV-469         Santiago Gomez         20181219-0021         GEN-03, GEN-11, GEN-09, CLIM-01           INV-470         Michael Peterson         20181219-0021         GEN-03, GEN-11, GEN-09, CLIM-01           INV-471         Noe Acevedo         20181219-0021         GEN-03, GEN-11, GEN-09, CLIM-01           INV-472         Juan Tejeda         20181219-0021         GEN-03, GEN-11, GEN-09, CLIM-01           INV-473         Maria Anna Esparza         20181219-0021         GEN-03, GEN-11, GEN-09, CLIM-01           INV-474         Archana Purushotham         20181219-0021         GEN-03, GEN-11, GEN-09, CLIM-01           INV-475         Sybil Morgan         20181219-0021         GEN-03, GEN-11, GEN-09, CLIM-01           INV-476         Susan Cooper         20181219-0021         GEN-03, GEN-11, GEN-09, CLIM-01           INV-479         Gwymne Carosella         20181219-0022         GEN-03, GEN-11, GEN-09, CLIM-01           INV-479         Gwymne Carosella         20181219-0022         GEN-03, GEN-11, GEN-09, CLIM-01	INV-464	Ron Unger	20181219-0021	GEN-03, GEN-11, GEN-09, CLIM-01
INV-467         Rebecca Sims         20181219-0021         GEN-03, GEN-11, GEN-09, CLIM-01           INV-468         Alfonso SaldaÕa         20181219-0021         GEN-03, GEN-11, GEN-09, CLIM-01           INV-469         Santiago Gomez         20181219-0021         GEN-03, GEN-11, GEN-09, CLIM-01           INV-470         Michael Peterson         20181219-0021         GEN-03, GEN-11, GEN-09, CLIM-01           INV-471         Noe Acevedo         20181219-0021         GEN-03, GEN-11, GEN-09, CLIM-01           INV-472         Juan Tejeda         20181219-0021         GEN-03, GEN-11, GEN-09, CLIM-01           INV-473         Maria Anna Esparza         20181219-0021         GEN-03, GEN-11, GEN-09, CLIM-01           INV-474         Archana Purushotham         20181219-0021         GEN-03, GEN-11, GEN-09, CLM-01           INV-475         Sybil Morgan         20181219-0021         GEN-03, GEN-11, GEN-09, CLM-01           INV-476         Susan Cooper         20181219-0021         GEN-03, GEN-11, GEN-09, CLM-01           INV-477         Mary Miller         20181219-0021         GEN-03, GEN-11, GEN-09, CLM-01           INV-478         Crystal Bowling         20181219-0022         GEN-03, GEN-11, GEN-09, CLM-01           INV-478         Crystal Bowling         20181219-0022         GEN-03, GEN-11, GEN-09, CLM-01           IN	INV-465	David Carter	20181219-0021	GEN-03, GEN-11, GEN-09, CLIM-01
INV-468         Alfonso SaldaÒa         20181219-0021         GEN-08, GEN-03, GEN-11, GEN-09, CLIM-01           INV-469         Santiago Gomez         20181219-0021         GEN-03, GEN-11, GEN-09, CLIM-01           INV-470         Michael Peterson         20181219-0021         GEN-03, GEN-11, GEN-09, CLIM-01           INV-471         Noe Acevedo         20181219-0021         GEN-03, GEN-11, GEN-09, CLIM-01           INV-472         Juan Tejeda         20181219-0021         GEN-03, GEN-11, GEN-09, CLIM-01           INV-473         Maria Anna Esparza         20181219-0021         GEN-03, GEN-11, GEN-09, CLIM-01           INV-474         Archana Purushotham         20181219-0021         GEN-03, GEN-11, GEN-09, CLIM-01           INV-475         Sybil Morgan         20181219-0021         GEN-03, GEN-11, GEN-09, CLIM-01           INV-476         Susan Cooper         20181219-0021         GEN-03, GEN-11, GEN-09, CLIM-01           INV-477         Mary Miller         20181219-0021         GEN-03, GEN-11, GEN-09, CLIM-01           INV-478         Crystal Bowling         20181219-0022         GEN-03, GEN-11, GEN-09, CLIM-01           INV-478         Crystal Bowling         20181219-0022         GEN-03, GEN-11, GEN-09, CLIM-01           INV-480         Evelyn Myler         20181219-0022         GEN-03, GEN-11, GEN-09, CLIM-01	INV-466	Jose De Souza	20181219-0021	ALTS-04, GEN-03, GEN-11, GEN-09, CLIM-01
INV-469         Santiago Gomez         20181219-0021         GEN-03, GEN-11, GEN-09, CLIM-01           INV-470         Michael Peterson         20181219-0021         GEN-03, GEN-11, GEN-09, CLIM-01           INV-471         Noc Accvedo         20181219-0021         GEN-03, GEN-11, GEN-09, CLIM-01           INV-472         Juan Tejeda         20181219-0021         GEN-03, GEN-11, GEN-09, CLIM-01           INV-473         Maria Anna Esparza         20181219-0021         GEN-03, GEN-11, GEN-09, CLIM-01           INV-474         Archana Purushotham         20181219-0021         GEN-03, GEN-11, GEN-09, CLIM-01           INV-475         Sybil Morgan         20181219-0021         GEN-03, GEN-11, GEN-09, CLIM-01           INV-476         Susan Cooper         20181219-0021         GEN-03, GEN-11, GEN-09, CLIM-01           INV-477         Mary Miller         20181219-0021         GEN-03, GEN-11, GEN-09, CLIM-01           INV-477         Mary Miller         20181219-0021         GEN-03, GEN-11, GEN-09, CLIM-01           INV-478         Crystal Bowling         20181219-0022         GEN-03, GEN-11, GEN-09, CLIM-01           INV-479         Gwynne Carosella         20181219-0022         GEN-03, GEN-11, GEN-09, CLIM-01           INV-480         Evelyn Myler         20181219-0022         GEN-03, GEN-11, GEN-09, CLM-01	INV-467	Rebecca Sims	20181219-0021	GEN-03, GEN-11, GEN-09, CLIM-01
INV-470         Michael Peterson         20181219-0021         GEN-03, GEN-11, GEN-09, CLIM-01           INV-471         Noe Acevedo         20181219-0021         GEN-03, GEN-11, GEN-09, CLIM-01           INV-472         Juan Tejeda         20181219-0021         GEN-03, GEN-11, GEN-09, CLIM-01           INV-473         Maria Anna Esparza         20181219-0021         GEN-03, GEN-11, GEN-09, CLIM-01           INV-474         Archana Purushotham         20181219-0021         GEN-03, GEN-11, GEN-09, CLIM-01           INV-475         Sybil Morgan         20181219-0021         GEN-03, GEN-11, GEN-09, CLIM-01           INV-476         Susan Cooper         20181219-0021         GEN-03, GEN-11, GEN-09, CLIM-01           INV-477         Mary Miller         20181219-0021         GEN-03, GEN-11, GEN-09, CLIM-01           INV-478         Crystal Bowling         20181219-0021         GEN-03, GEN-11, GEN-09, CLIM-01           INV-479         Gwynne Carosella         20181219-0022         GEN-03, GEN-11, GEN-09, CLIM-01           INV-480         Evelyn Myler         20181219-0022         GEN-03, GEN-11, GEN-09, CLIM-01           INV-481         Iris Waser         20181219-0022         GEN-03, GEN-11, GEN-09, CLIM-01           INV-482         Carol Fly         20181219-0022         GEN-03, GEN-11, GEN-09, CLIM-01           INV-4	INV-468	Alfonso SaldaÒa	20181219-0021	GEN-08, GEN-03, GEN-11, GEN-09, CLIM-01
INV-471         Noe Acevedo         20181219-0021         GEN-03, GEN-11, GEN-09, CLIM-01           INV-472         Juan Tejeda         20181219-0021         GEN-03, GEN-11, GEN-09, CLIM-01           INV-473         Maria Anna Esparza         20181219-0021         GEN-03, GEN-11, GEN-09, CLIM-01           INV-474         Archana Purushotham         20181219-0021         GEN-03, GEN-11, GEN-09, CLIM-01           INV-475         Sybil Morgan         20181219-0021         GEN-03, GEN-11, GEN-09, CLIM-01           INV-476         Susan Cooper         20181219-0021         GEN-03, GEN-11, GEN-09, CLIM-01           INV-477         Mary Miller         20181219-0021         GEN-03, GEN-11, GEN-09, CLIM-01           INV-478         Crystal Bowling         20181219-0021         GEN-03, GEN-11, GEN-09, CLIM-01           INV-479         Gwynne Carosella         20181219-0022         GEN-03, GEN-11, GEN-09, CLIM-01           INV-480         Evelyn Myler         20181219-0022         GEN-03, GEN-11, GEN-09, CLIM-01           INV-481         Iris Waser         20181219-0022         GEN-03, GEN-11, GEN-09, CLIM-01           INV-481         Joc Lopez         20181219-0022         GEN-03, GEN-11, GEN-09, CLIM-01           INV-484         Sarah Fawcett         20181219-0022         GEN-03, GEN-11, GEN-09, CLIM-01           INV-484<	INV-469	Santiago Gomez	20181219-0021	GEN-03, GEN-11, GEN-09, CLIM-01
INV-472         Juan Tejeda         20181219-0021         GEN-03, GEN-11, GEN-09, CLIM-01           INV-473         Maria Anna Esparza         20181219-0021         GEN-03, GEN-11, GEN-09, CLIM-01           INV-474         Archana Purushotham         20181219-0021         GEN-03, GEN-11, GEN-09, CLIM-01           INV-475         Sybil Morgan         20181219-0021         GEN-03, GEN-11, GEN-09, CLIM-01           INV-476         Susan Cooper         20181219-0021         GEN-03, GEN-11, GEN-09, CLIM-01           INV-477         Mary Miller         20181219-0021         GEN-03, GEN-11, GEN-09, CLIM-01           INV-477         Mary Miller         20181219-0021         GEN-03, GEN-11, GEN-09, CLIM-01           INV-479         Gwynne Carosella         20181219-0022         GEN-03, GEN-11, GEN-09, CLIM-01           INV-480         Evelyn Myler         20181219-0022         GEN-03, GEN-11, GEN-09, CLIM-01           INV-481         Iris Waser         20181219-0022         GEN-03, GEN-11, GEN-09, CLIM-01           INV-482         Carol Fly         20181219-0022         GEN-03, GEN-11, GEN-09, CLM-01           INV-483         Joe Lopez         20181219-0022         GEN-03, GEN-11, GEN-09, CLM-01           INV-484         Sarah Fawcett         20181219-0022         GEN-03, GEN-11, GEN-09, CLM-01           INV-485	INV-470	Michael Peterson	20181219-0021	GEN-03, GEN-11, GEN-09, CLIM-01
INV-473         Maria Anna Esparza         20181219-0021         GEN-03, GEN-11, GEN-09, CLIM-01           INV-474         Archana Purushotham         20181219-0021         GEN-03, GEN-11, GEN-09, CLIM-01           INV-475         Sybil Morgan         20181219-0021         GEN-03, GEN-11, GEN-09, CLIM-01           INV-475         Susan Cooper         20181219-0021         GEN-03, GEN-11, GEN-09, CLIM-01           INV-476         Susan Cooper         20181219-0021         GEN-03, GEN-11, GEN-09, CLIM-01           INV-477         Mary Miller         20181219-0021         GEN-03, GEN-11, GEN-09, CLIM-01           INV-478         Crystal Bowling         20181219-0022         GEN-03, GEN-11, GEN-09, CLIM-01           INV-479         Gwynne Carosella         20181219-0022         GEN-03, GEN-11, GEN-09, CLIM-01           INV-480         Evelyn Myler         20181219-0022         GEN-03, GEN-11, GEN-09, CLIM-01           INV-481         Iris Waser         20181219-0022         GEN-03, GEN-11, GEN-09, CLIM-01           INV-482         Carol Fly         20181219-0022         GEN-03, GEN-11, GEN-09, CLIM-01           INV-484         Sarah Fawcett         20181219-0022         GEN-03, GEN-11, GEN-09, CLIM-01           INV-485         Noe Acevedo         20181219-0022         GEN-03, GEN-11, GEN-09, CLIM-01           INV-486	INV-471	Noe Acevedo	20181219-0021	GEN-03, GEN-11, GEN-09, CLIM-01
INV-474         Archana Purushotham         20181219-0021         GEN-03, GEN-11, GEN-09, CLIM-01           INV-475         Sybil Morgan         20181219-0021         GEN-03, GEN-11, GEN-09, CLIM-01           INV-476         Susan Cooper         20181219-0021         GEN-03, GEN-11, GEN-09, CLIM-01           INV-477         Mary Miller         20181219-0021         GEN-03, GEN-11, GEN-09, CLIM-01           INV-477         Mary Miller         20181219-0021         GEN-03, GEN-11, GEN-09, CLIM-01           INV-478         Crystal Bowling         20181219-0022         GEN-03, GEN-11, GEN-09, CLIM-01           INV-479         Gwynne Carosella         20181219-0022         GEN-03, GEN-11, GEN-09, CLIM-01           INV-480         Evelyn Myler         20181219-0022         GEN-03, GEN-11, GEN-09, CLIM-01           INV-481         Iris Waser         20181219-0022         GEN-03, GEN-11, GEN-09, CLIM-01           INV-481         Iris Waser         20181219-0022         GEN-03, GEN-11, GEN-09, CLIM-01           INV-482         Carol Fly         20181219-0022         GEN-03, GEN-11, GEN-09, CLIM-01           INV-484         Sarah Fawcett         20181219-0022         GEN-03, GEN-11, GEN-09, CLIM-01           INV-485         Noe Acevedo         20181219-0022         GEN-03, GEN-11, GEN-09, CLIM-01           INV-486	INV-472	Juan Tejeda	20181219-0021	GEN-03, GEN-11, GEN-09, CLIM-01
INV-475         Sybil Morgan         20181219-0021         GEN-03, GEN-11, GEN-09, CLIM-01           INV-476         Susan Cooper         20181219-0021         GEN-03, GEN-11, GEN-09, CLIM-01           INV-477         Mary Miller         20181219-0021         GEN-03, GEN-11, GEN-09, CLIM-01           INV-477         Mary Miller         20181219-0021         GEN-03, GEN-11, GEN-09, CLIM-01           INV-478         Crystal Bowling         20181219-0022         GEN-03, GEN-11, GEN-09, CLIM-01           INV-479         Gwynne Carosella         20181219-0022         GEN-03, GEN-11, GEN-09, CLIM-01           INV-480         Evelyn Myler         20181219-0022         GEN-03, GEN-11, GEN-09, CLIM-01           INV-481         Iris Waser         20181219-0022         GEN-03, GEN-11, GEN-09, CLIM-01           INV-481         Iris Waser         20181219-0022         GEN-03, GEN-11, GEN-09, CLIM-01           INV-482         Carol Fly         20181219-0022         GEN-03, GEN-11, GEN-09, CLIM-01           INV-483         Joe Lopez         20181219-0022         GEN-03, GEN-11, GEN-09, CLIM-01           INV-484         Sarah Fawcett         20181219-0022         GEN-03, GEN-11, GEN-09, CLIM-01           INV-485         Noe Acevedo         20181219-0022         GEN-03, GEN-11, GEN-09, CLIM-01           INV-486         K	INV-473	Maria Anna Esparza	20181219-0021	GEN-03, GEN-11, GEN-09, CLIM-01
INV-476         Susan Cooper         20181219-0021         GEN-03, GEN-11, GEN-09, CLIM-01           INV-477         Mary Miller         20181219-0021         GEN-03, GEN-11, GEN-09, CLIM-01           INV-477         Mary Miller         20181219-0021         GEN-03, GEN-11, GEN-09, CLIM-01           INV-478         Crystal Bowling         20181219-0022         GEN-03, GEN-11, GEN-09, CLIM-01           INV-479         Gwynne Carosella         20181219-0022         GEN-03, GEN-11, GEN-09, CLIM-01           INV-480         Evelyn Myler         20181219-0022         GEN-03, GEN-11, GEN-09, CLIM-01           INV-480         Evelyn Myler         20181219-0022         GEN-03, GEN-11, GEN-09, CLIM-01           INV-481         Iris Waser         20181219-0022         GEN-03, GEN-11, GEN-09, CLIM-01           INV-482         Carol Fly         20181219-0022         GEN-03, GEN-11, GEN-09, CLIM-01           INV-482         Carol Fly         20181219-0022         GEN-03, GEN-11, GEN-09, CLIM-01           INV-484         Sarah Fawcett         20181219-0022         GEN-03, GEN-11, GEN-09, CLIM-01           INV-485         Noe Acevedo         20181219-0022         GEN-03, GEN-11, GEN-09, CLIM-01           INV-485         Noe Acevedo         20181219-0022         GEN-03, GEN-11, GEN-09, CLIM-01           INV-486	INV-474	Archana Purushotham	20181219-0021	GEN-03, GEN-11, GEN-09, CLIM-01
INV-477Mary Miller20181219-0021GEN-03, GEN-11, GEN-09, CLIM-01INV-478Crystal Bowling20181219-0021GEN-08, GEN-03, GEN-11, GEN-09, CLIM-01INV-479Gwynne Carosella20181219-0022GEN-03, GEN-11, GEN-09, CLIM-01INV-480Evelyn Myler20181219-0022GEN-03, GEN-11, GEN-09, CLIM-01INV-481Iris Waser20181219-0022GEN-03, GEN-11, GEN-09, CLIM-01INV-482Carol Fly20181219-0022GEN-03, GEN-11, GEN-09, CLIM-01INV-483Joe Lopez20181219-0022GEN-03, GEN-11, GEN-09, CLIM-01INV-484Sarah Fawcett20181219-0022GEN-03, GEN-11, GEN-09, CLIM-01INV-485Noe Acevedo20181219-0022GEN-03, GEN-11, GEN-09, CLIM-01INV-486Kent and Karol Middleton20181219-0022GEN-03, GEN-11, GEN-09, CLIM-01INV-487Sarah Bijoy20181219-0022GEN-03, GEN-11, GEN-09, CLIM-01INV-488Winnie J. Tate Morgan20181219-0022GEN-03, GEN-11, GEN-09, CLIM-01INV-489Kathy Goodwin20181219-0022GEN-03, GEN-11, GEN-09, CLIM-01INV-490Jana Harter20181219-0022GEN-03, GEN-11, GEN-09, CLIM-01INV-491Rev Luis Ignacia Gameros M Div20181219-0022GEN-03, GEN-11, GEN-09, CLIM-01INV-492Dan Everly20181219-0022GEN-03, GEN-11, GEN-09, CLIM-01	INV-475	Sybil Morgan	20181219-0021	GEN-03, GEN-11, GEN-09, CLIM-01
INV-478Crystal Bowling20181219-0021GEN-08, GEN-03, GEN-11, GEN-09, CLIM-01INV-479Gwynne Carosella20181219-0022GEN-03, GEN-11, GEN-09, CLIM-01INV-480Evelyn Myler20181219-0022GEN-03, GEN-11, GEN-09, CLIM-01INV-481Iris Waser20181219-0022GEN-03, GEN-11, GEN-09, CLIM-01INV-482Carol Fly20181219-0022GEN-03, GEN-11, GEN-09, CLIM-01INV-483Joe Lopez20181219-0022GEN-03, GEN-11, GEN-09, CLIM-01INV-484Sarah Fawcett20181219-0022GEN-03, GEN-11, GEN-09, CLIM-01INV-485Noe Acevedo20181219-0022GEN-03, GEN-11, GEN-09, CLIM-01INV-486Kent and Karol Middleton20181219-0022GEN-03, GEN-11, GEN-09, CLIM-01INV-487Sarah Bijoy20181219-0022GEN-03, GEN-11, GEN-09, CLIM-01INV-488Winnie J. Tate Morgan20181219-0022GEN-03, GEN-11, GEN-09, CLIM-01INV-489Kathy Goodwin20181219-0022GEN-03, GEN-11, GEN-09, CLIM-01INV-490Jana Harter20181219-0022GEN-03, GEN-11, GEN-09, CLIM-01INV-491Rev Luis Ignacia Gameros M Div20181219-0022GEN-03, GEN-11, GEN-09, CLIM-01INV-492Dan Everly20181219-0022GEN-03, GEN-11, GEN-09, CLIM-01	INV-476	Susan Cooper	20181219-0021	GEN-03, GEN-11, GEN-09, CLIM-01
INV-479         Gwynne Carosella         20181219-0022         GEN-03, GEN-11, GEN-09, CLIM-01           INV-480         Evelyn Myler         20181219-0022         GEN-03, GEN-11, GEN-09, CLIM-01           INV-481         Iris Waser         20181219-0022         GEN-03, GEN-11, GEN-09, CLIM-01           INV-482         Carol Fly         20181219-0022         GEN-03, GEN-11, GEN-09, CLIM-01           INV-482         Carol Fly         20181219-0022         GEN-03, GEN-11, GEN-09, CLIM-01           INV-483         Joe Lopez         20181219-0022         GEN-03, GEN-11, GEN-09, CLIM-01           INV-484         Sarah Fawcett         20181219-0022         GEN-03, GEN-11, GEN-09, CLIM-01           INV-485         Noe Acevedo         20181219-0022         GEN-03, GEN-11, GEN-09, CLIM-01           INV-486         Kent and Karol Middleton         20181219-0022         GEN-03, GEN-11, GEN-09, CLIM-01           INV-487         Sarah Bijoy         20181219-0022         GEN-03, GEN-11, GEN-09, CLIM-01           INV-488         Winnie J. Tate Morgan         20181219-0022         GEN-03, GEN-11, GEN-09, CLIM-01           INV-489         Kathy Goodwin         20181219-0022         GEN-03, GEN-11, GEN-09, CLIM-01           INV-490         Jana Harter         20181219-0022         GEN-03, GEN-11, GEN-09, CLIM-01           INV-491<	INV-477	Mary Miller	20181219-0021	GEN-03, GEN-11, GEN-09, CLIM-01
INV-480Evelyn Myler20181219-0022GEN-03, GEN-11, GEN-09, CLIM-01INV-481Iris Waser20181219-0022GEN-03, GEN-11, GEN-09, CLIM-01INV-482Carol Fly20181219-0022GEN-03, GEN-11, GEN-09, CLIM-01INV-483Joe Lopez20181219-0022GEN-03, GEN-11, GEN-09, CLIM-01INV-484Sarah Fawcett20181219-0022GEN-03, GEN-11, GEN-09, CLIM-01INV-485Noe Acevedo20181219-0022GEN-03, GEN-11, GEN-09, CLIM-01INV-486Kent and Karol Middleton20181219-0022GEN-03, GEN-11, GEN-09, CLIM-01INV-487Sarah Bijoy20181219-0022GEN-03, GEN-11, GEN-09, CLIM-01INV-488Winnie J. Tate Morgan20181219-0022GEN-03, GEN-11, GEN-09, CLIM-01INV-489Kathy Goodwin20181219-0022GEN-03, GEN-11, GEN-09, CLIM-01INV-490Jana Harter20181219-0022GEN-03, GEN-11, GEN-09, CLIM-01INV-491Rev Luis Ignacia Gameros M Div20181219-0022GEN-03, GEN-11, GEN-09, CLIM-01INV-492Dan Everly20181219-0022GEN-03, GEN-11, GEN-09, CLIM-01	INV-478	Crystal Bowling	20181219-0021	GEN-08, GEN-03, GEN-11, GEN-09, CLIM-01
INV-481         Iris Waser         20181219-0022         GEN-03, GEN-11, GEN-09, CLIM-01           INV-482         Carol Fly         20181219-0022         GEN-03, GEN-11, GEN-09, CLIM-01           INV-483         Joe Lopez         20181219-0022         GEN-03, GEN-11, GEN-09, CLIM-01           INV-484         Sarah Fawcett         20181219-0022         GEN-03, GEN-11, GEN-09, CLIM-01           INV-485         Noe Acevedo         20181219-0022         GEN-03, GEN-11, GEN-09, CLIM-01           INV-486         Kent and Karol Middleton         20181219-0022         GEN-03, GEN-11, GEN-09, CLIM-01           INV-487         Sarah Bijoy         20181219-0022         GEN-03, GEN-11, GEN-09, CLIM-01           INV-488         Winnie J. Tate Morgan         20181219-0022         GEN-03, GEN-11, GEN-09, CLIM-01           INV-489         Kathy Goodwin         20181219-0022         GEN-03, GEN-11, GEN-09, CLIM-01           INV-489         Kathy Goodwin         20181219-0022         GEN-03, GEN-11, GEN-09, CLIM-01           INV-490         Jana Harter         20181219-0022         GEN-03, GEN-11, GEN-09, CLIM-01           INV-491         Rev Luis Ignacia Gameros M Div         20181219-0022         GEN-03, GEN-11, GEN-09, CLIM-01           INV-492         Dan Everly         20181219-0022         GEN-03, GEN-11, GEN-09, CLIM-01	INV-479	Gwynne Carosella	20181219-0022	GEN-03, GEN-11, GEN-09, CLIM-01
INV-482         Carol Fly         20181219-0022         GEN-03, GEN-11, GEN-09, CLIM-01           INV-483         Joe Lopez         20181219-0022         GEN-03, GEN-11, GEN-09, CLIM-01           INV-484         Sarah Fawcett         20181219-0022         GEN-03, GEN-11, GEN-09, CLIM-01           INV-485         Noe Acevedo         20181219-0022         GEN-03, GEN-11, GEN-09, CLIM-01           INV-485         Noe Acevedo         20181219-0022         GEN-03, GEN-11, GEN-09, CLIM-01           INV-486         Kent and Karol Middleton         20181219-0022         GEN-03, GEN-11, GEN-09, CLIM-01           INV-487         Sarah Bijoy         20181219-0022         GEN-03, GEN-11, GEN-09, CLIM-01           INV-488         Winnie J. Tate Morgan         20181219-0022         GEN-03, GEN-11, GEN-09, CLIM-01           INV-489         Kathy Goodwin         20181219-0022         GEN-03, GEN-11, GEN-09, CLIM-01           INV-490         Jana Harter         20181219-0022         GEN-03, GEN-11, GEN-09, CLIM-01           INV-491         Rev Luis Ignacia Gameros M Div         20181219-0022         GEN-03, GEN-11, GEN-09, CLIM-01           INV-492         Dan Everly         20181219-0022         GEN-03, GEN-11, GEN-09, CLIM-01	INV-480	Evelyn Myler	20181219-0022	GEN-03, GEN-11, GEN-09, CLIM-01
INV-483Joe Lopez20181219-0022GEN-03, GEN-11, GEN-09, CLIM-01INV-484Sarah Fawcett20181219-0022GEN-03, GEN-11, GEN-09, CLIM-01INV-485Noe Acevedo20181219-0022GEN-03, GEN-11, GEN-09, CLIM-01INV-486Kent and Karol Middleton20181219-0022GEN-03, GEN-11, GEN-09, CLIM-01INV-487Sarah Bijoy20181219-0022GEN-03, GEN-11, GEN-09, CLIM-01INV-488Winnie J. Tate Morgan20181219-0022GEN-03, GEN-11, GEN-09, CLIM-01INV-489Kathy Goodwin20181219-0022GEN-03, GEN-11, GEN-09, CLIM-01INV-490Jana Harter20181219-0022GEN-03, GEN-11, GEN-09, CLIM-01INV-491Rev Luis Ignacia Gameros M Div20181219-0022GEN-03, GEN-11, GEN-09, CLIM-01INV-492Dan Everly20181219-0022GEN-03, GEN-11, GEN-09, CLIM-01	INV-481	Iris Waser	20181219-0022	GEN-03, GEN-11, GEN-09, CLIM-01
INV-484         Sarah Fawcett         20181219-0022         GEN-03, GEN-11, GEN-09, CLIM-01           INV-485         Noe Acevedo         20181219-0022         GEN-03, GEN-11, GEN-09, CLIM-01           INV-486         Kent and Karol Middleton         20181219-0022         GEN-03, GEN-11, GEN-09, CLIM-01           INV-487         Sarah Bijoy         20181219-0022         GEN-03, GEN-11, GEN-09, CLIM-01           INV-488         Winnie J. Tate Morgan         20181219-0022         GEN-03, GEN-11, GEN-09, CLIM-01           INV-489         Kathy Goodwin         20181219-0022         GEN-03, GEN-11, GEN-09, CLIM-01           INV-490         Jana Harter         20181219-0022         GEN-03, GEN-11, GEN-09, CLIM-01           INV-491         Rev Luis Ignacia Gameros M Div         20181219-0022         GEN-03, GEN-11, GEN-09, CLIM-01           INV-492         Dan Everly         20181219-0022         GEN-03, GEN-11, GEN-09, CLIM-01	INV-482	Carol Fly	20181219-0022	GEN-03, GEN-11, GEN-09, CLIM-01
INV-485Noe Acevedo20181219-0022GEN-03, GEN-11, GEN-09, CLIM-01INV-486Kent and Karol Middleton20181219-0022GEN-03, GEN-11, GEN-09, CLIM-01INV-487Sarah Bijoy20181219-0022GEN-08, GEN-03, GEN-11, GEN-09, CLIM-01INV-488Winnie J. Tate Morgan20181219-0022GEN-03, GEN-11, GEN-09, CLIM-01INV-489Kathy Goodwin20181219-0022GEN-03, GEN-11, GEN-09, CLIM-01INV-490Jana Harter20181219-0022GEN-03, GEN-11, GEN-09, CLIM-01INV-491Rev Luis Ignacia Gameros M Div20181219-0022GEN-03, GEN-11, GEN-09, CLIM-01INV-492Dan Everly20181219-0022GEN-03, GEN-11, GEN-09, CLIM-01	INV-483	Joe Lopez	20181219-0022	GEN-03, GEN-11, GEN-09, CLIM-01
INV-486         Kent and Karol Middleton         20181219-0022         GEN-03, GEN-11, GEN-09, CLIM-01           INV-487         Sarah Bijoy         20181219-0022         GEN-08, GEN-03, GEN-11, GEN-09, CLIM-01           INV-488         Winnie J. Tate Morgan         20181219-0022         GEN-03, GEN-11, GEN-09, CLIM-01           INV-489         Kathy Goodwin         20181219-0022         GEN-03, GEN-11, GEN-09, CLIM-01           INV-490         Jana Harter         20181219-0022         GEN-03, GEN-11, GEN-09, CLIM-01           INV-491         Rev Luis Ignacia Gameros M Div         20181219-0022         GEN-03, GEN-11, GEN-09, CLIM-01           INV-492         Dan Everly         20181219-0022         GEN-03, GEN-11, GEN-09, CLIM-01	INV-484	Sarah Fawcett	20181219-0022	GEN-03, GEN-11, GEN-09, CLIM-01
INV-487         Sarah Bijoy         20181219-0022         GEN-08, GEN-03, GEN-11, GEN-09, CLIM-01           INV-488         Winnie J. Tate Morgan         20181219-0022         GEN-03, GEN-11, GEN-09, CLIM-01           INV-489         Kathy Goodwin         20181219-0022         GEN-03, GEN-11, GEN-09, CLIM-01           INV-490         Jana Harter         20181219-0022         GEN-03, GEN-11, GEN-09, CLIM-01           INV-491         Rev Luis Ignacia Gameros M Div         20181219-0022         GEN-03, GEN-11, GEN-09, CLIM-01           INV-492         Dan Everly         20181219-0022         GEN-03, GEN-11, GEN-09, CLIM-01	INV-485	Noe Acevedo	20181219-0022	GEN-03, GEN-11, GEN-09, CLIM-01
INV-488         Winnie J. Tate Morgan         20181219-0022         GEN-03, GEN-11, GEN-09, CLIM-01           INV-489         Kathy Goodwin         20181219-0022         GEN-03, GEN-11, GEN-09, CLIM-01           INV-490         Jana Harter         20181219-0022         GEN-03, GEN-11, GEN-09, CLIM-01           INV-491         Rev Luis Ignacia Gameros M Div         20181219-0022         GEN-03, GEN-11, GEN-09, CLIM-01           INV-492         Dan Everly         20181219-0022         GEN-03, GEN-11, GEN-09, CLIM-01	INV-486	Kent and Karol Middleton	20181219-0022	GEN-03, GEN-11, GEN-09, CLIM-01
INV-489         Kathy Goodwin         20181219-0022         GEN-03, GEN-11, GEN-09, CLIM-01           INV-490         Jana Harter         20181219-0022         GEN-03, GEN-11, GEN-09, CLIM-01           INV-491         Rev Luis Ignacia Gameros M Div         20181219-0022         GEN-03, GEN-11, GEN-09, CLIM-01           INV-492         Dan Everly         20181219-0022         GEN-03, GEN-11, GEN-09, CLIM-01	INV-487	Sarah Bijoy	20181219-0022	GEN-08, GEN-03, GEN-11, GEN-09, CLIM-01
INV-490         Jana Harter         20181219-0022         GEN-03, GEN-11, GEN-09, CLIM-01           INV-491         Rev Luis Ignacia Gameros M Div         20181219-0022         GEN-03, GEN-11, GEN-09, CLIM-01           INV-492         Dan Everly         20181219-0022         GEN-03, GEN-11, GEN-09, CLIM-01	INV-488	Winnie J. Tate Morgan	20181219-0022	GEN-03, GEN-11, GEN-09, CLIM-01
INV-491         Rev Luis Ignacia Gameros M Div         20181219-0022         GEN-03, GEN-11, GEN-09, CLIM-01           INV-492         Dan Everly         20181219-0022         GEN-03, GEN-11, GEN-09, CLIM-01	INV-489	Kathy Goodwin	20181219-0022	GEN-03, GEN-11, GEN-09, CLIM-01
INV-492         Dan Everly         20181219-0022         GEN-03, GEN-11, GEN-09, CLIM-01	INV-490	Jana Harter	20181219-0022	GEN-03, GEN-11, GEN-09, CLIM-01
	INV-491	Rev Luis Ignacia Gameros M Div	20181219-0022	GEN-03, GEN-11, GEN-09, CLIM-01
INV-493         Jill Bailey         20181219-0022         GEN-03, GEN-11, GEN-09, CLIM-01	INV-492	Dan Everly	20181219-0022	GEN-03, GEN-11, GEN-09, CLIM-01
	INV-493	Jill Bailey	20181219-0022	GEN-03, GEN-11, GEN-09, CLIM-01

INV-494         Lariss Manescu         20181219-0022         GEN-03, GEN-11, GEN-09, CLIM-01           INV-495         Eileen Welch         20181219-0022         GEN-03, GEN-11, GEN-09, CLIM-01           INV-495         Lori Wiliams         20181219-0022         GEN-03, GEN-11, GEN-09, CLIM-01           INV-497         Justin Bosler         20181219-0022         GEN-03, GEN-11, GEN-09, CLIM-01           INV-498         Lean Hopkins         20181219-0022         GEN-03, GEN-11, GEN-09, CLIM-01           INV-499         Klementyna Bryte         20181219-0022         GEN-03, GEN-11, GEN-09, CLIM-01           INV-500         Janc Leatherman Van Praag         20181219-0022         GEN-03, GEN-11, GEN-09, CLIM-01           INV-501         Cynthia Percz         20181219-0022         GEN-03, GEN-11, GEN-09, CLIM-01           INV-502         No name given         20181219-0023         GEN-03, GEN-11, GEN-09, CLIM-01           INV-504         Diane & Michael Wonio         20181219-0023         GEN-03, GEN-11, GEN-09, CLIM-01           INV-505         Patricia Gonzales         20181219-0023         GEN-03, GEN-11, GEN-09, CLIM-01           INV-506         Biasheth Sommer         20181219-0023         GEN-03, GEN-11, GEN-09, CLIM-01           INV-507         Sid Totten         20181219-0023         GEN-03, GEN-11, GEN-09, CLIM-01      <	Letter Code	<b>Commenter Name/Affiliation</b>	Accession Number	Comment Code(s)
INV-496         Lori Wiliams         20181219-0022         GEN-03, GEN-11, GEN-09, CLIM-01           INV-497         Justin Bosler         20181219-0022         GEN-03, GEN-11, GEN-09, CLIM-01           INV-498         Jcan Hopkins         20181219-0022         GEN-03, GEN-11, GEN-09, CLIM-01           INV-498         Klementyna Bryte         20181219-0022         GEN-03, GEN-11, GEN-09, CLIM-01           INV-500         Jane Leatherman Van Praag         20181219-0022         GEN-03, GEN-11, GEN-09, CLIM-01           INV-501         Cynthia Percz         20181219-0022         GEN-03, GEN-11, GEN-09, CLIM-01           INV-502         No name given         20181219-0022         GEN-03, GEN-11, GEN-09, CLIM-01           INV-504         Diane & Michael Wonio         20181219-0023         GEN-03, GEN-11, GEN-09, CLIM-01           INV-505         Patricia Gonzales         20181219-0023         GEN-03, GEN-11, GEN-09, CLIM-01           INV-506         Susa Mckinley         20181219-0023         GEN-03, GEN-11, GEN-09, CLIM-01           INV-507         Sid Totten         20181219-0023         GEN-03, GEN-11, GEN-09, CLIM-01           INV-508         Elisabeth Sommer         20181219-0023         GEN-03, GEN-11, GEN-09, CLIM-01           INV-510         Beth Wernick         20181219-0023         GEN-03, GEN-11, GEN-09, CLIM-01      <	INV-494	Larisa Manescu	20181219-0022	GEN-03, GEN-11, GEN-09, CLIM-01
INV-497         Justin Bosler         20181219-0022         GEN-03, GEN-11, GEN-09, CLIM-01           INV-498         Jean Hopkins         20181219-0022         GEN-03, GEN-11, GEN-09, CLIM-01           INV-499         Klementyna Bryte         20181219-0022         GEN-03, GEN-11, GEN-09, CLIM-01           INV-500         Jane Leatherman Van Praag         20181219-0022         GEN-03, GEN-11, GEN-09, CLIM-01           INV-501         Cynthia Perez         20181219-0022         GEN-03, GEN-11, GEN-09, CLIM-01           INV-502         No name given         20181219-0022         GEN-03, GEN-11, GEN-09, CLIM-01           INV-504         Diane & Michael Wonio         20181219-0023         GEN-03, GEN-11, GEN-09, CLIM-01           INV-505         Patricia Gonzales         20181219-0023         GEN-03, GEN-11, GEN-09, CLIM-01           INV-506         Susa Mckinley         20181219-0023         GEN-03, GEN-11, GEN-09, CLIM-01           INV-507         Sid Totten         20181219-0023         GEN-03, GEN-11, GEN-09, CLIM-01           INV-508         Elisabeth Sommer         20181219-0023         GEN-03, GEN-11, GEN-09, CLIM-01           INV-509         Roger Neumann         20181219-0023         GEN-03, GEN-11, GEN-09, CLIM-01           INV-510         Beth Wernick         20181219-0023         GEN-03, GEN-11, GEN-09, CLIM-01	INV-495	Eileen Welch	20181219-0022	GEN-03, GEN-11, GEN-09, CLIM-01
INV-498         Jean Hopkins         20181219-0022         GEN-03, GEN-11, GEN-09, CLIM-01           INV-499         Klementyna Bryte         20181219-0022         GEN-03, GEN-11, GEN-09, CLIM-01           INV-500         Jane Leatherman Van Praag         20181219-0022         GEN-03, GEN-11, GEN-09, CLIM-01           INV-500         Cynthia Perez         20181219-0022         GEN-03, GEN-11, GEN-09, CLIM-01           INV-502         No name given         20181219-0022         GEN-03, GEN-11, GEN-09, CLIM-01           INV-503         Lesa Tyson         20181219-0023         GEN-03, GEN-11, GEN-09, CLIM-01           INV-504         Diane & Michael Wonio         20181219-0023         GEN-03, GEN-11, GEN-09, CLIM-01           INV-505         Susa Mckinley         20181219-0023         GEN-03, GEN-11, GEN-09, CLIM-01           INV-506         Susa Mckinley         20181219-0023         GEN-03, GEN-11, GEN-09, CLIM-01           INV-507         Sid Totten         20181219-0023         GEN-03, GEN-11, GEN-09, CLIM-01           INV-508         Elisabeth Sommer         20181219-0023         GEN-03, GEN-11, GEN-09, CLIM-01           INV-510         Beth Wernick         20181219-0023         GEN-03, GEN-11, GEN-09, CLIM-01           INV-511         P.S. Allison         20181219-0023         GEN-03, GEN-11, GEN-09, CLIM-01	INV-496	Lori Wiliams	20181219-0022	GEN-03, GEN-11, GEN-09, CLIM-01
INV-499         Klementyna Bryte         20181219-0022         GEN-03, GEN-11, GEN-09, CLIM-01           INV-500         Jane Leatherman Van Praag         20181219-0022         GEN-03, GEN-11, GEN-09, CLIM-01           INV-501         Cynthia Perez         20181219-0022         GEN-03, GEN-11, GEN-09, CLIM-01           INV-502         No name given         20181219-0022         GEN-03, GEN-11, GEN-09, CLIM-01           INV-504         Diane & Michael Wonio         20181219-0023         GEN-03, GEN-11, GEN-09, CLIM-01           INV-505         Patricia Gonzales         20181219-0023         GEN-03, GEN-11, GEN-09, CLIM-01           INV-506         Susa Mckinley         20181219-0023         GEN-03, GEN-11, GEN-09, CLIM-01           INV-507         Sid Totlen         20181219-0023         GEN-03, GEN-11, GEN-09, CLIM-01           INV-508         Elisabeth Sommer         20181219-0023         GEN-03, GEN-11, GEN-09, CLIM-01           INV-509         Roger Neumann         20181219-0023         GEN-03, GEN-11, GEN-09, CLIM-01           INV-510         Beth Wernick         20181219-0023         GEN-03, GEN-11, GEN-09, CLIM-01           INV-511         P.S. Allison         20181219-0023         GEN-03, GEN-11, GEN-09, CLIM-01           INV-512         Eric Meyer         20181219-0023         GEN-03, GEN-11, GEN-09, CLIM-01 <tr< td=""><td>INV-497</td><td>Justin Bosler</td><td>20181219-0022</td><td>GEN-03, GEN-11, GEN-09, CLIM-01</td></tr<>	INV-497	Justin Bosler	20181219-0022	GEN-03, GEN-11, GEN-09, CLIM-01
INV-500         Jane Leatherman Van Praag         20181219-0022         GEN-03, GEN-11, GEN-09, CLIM-01           INV-501         Cynthia Perez         20181219-0022         GEN-03, GEN-11, GEN-09, CLIM-01           INV-502         No name given         20181219-0022         GEN-03, GEN-11, GEN-09, CLIM-01           INV-502         Lesa Tyson         20181219-0022         GEN-03, GEN-11, GEN-09, CLIM-01           INV-504         Diane & Michael Wonio         20181219-0023         GEN-03, GEN-11, GEN-09, CLIM-01           INV-505         Patricia Gonzales         20181219-0023         GEN-03, GEN-11, GEN-09, CLIM-01           INV-506         Susa Mckinley         20181219-0023         GEN-03, GEN-11, GEN-09, CLIM-01           INV-507         Sid Totten         20181219-0023         GEN-03, GEN-11, GEN-09, CLIM-01           INV-508         Elisabeth Sommer         20181219-0023         GEN-03, GEN-11, GEN-09, CLIM-01           INV-510         Beth Wernick         20181219-0023         GEN-03, GEN-11, GEN-09, CLIM-01           INV-511         P.S. Allison         20181219-0023         GEN-03, GEN-11, GEN-09, CLIM-01           INV-513         Meredith Meguire         20181219-0023         GEN-03, GEN-11, GEN-09, CLIM-01           INV-514         Philip Scott         20181219-0023         GEN-03, GEN-11, GEN-09, CLIM-01	INV-498	Jean Hopkins	20181219-0022	GEN-03, GEN-11, GEN-09, CLIM-01
INV-501         Cynthia Perez         20181219-0022         GEN-03, GEN-11, GEN-09, CLIM-01           INV-502         No name given         20181219-0022         GEN-03, GEN-11, GEN-09, CLIM-01           INV-503         Lesa Tyson         20181219-0023         GEN-03, GEN-11, GEN-09, CLIM-01           INV-504         Diane & Michael Wonio         20181219-0023         GEN-03, GEN-11, GEN-09, CLIM-01           INV-505         Patricia Gonzales         20181219-0023         GEN-03, GEN-11, GEN-09, CLIM-01           INV-506         Susa Mckinley         20181219-0023         GEN-03, GEN-11, GEN-09, CLIM-01           INV-507         Sid Totten         20181219-0023         GEN-03, GEN-11, GEN-09, CLIM-01           INV-508         Elisabeth Sommer         20181219-0023         GEN-03, GEN-11, GEN-09, CLIM-01           INV-509         Roger Neumann         20181219-0023         GEN-03, GEN-11, GEN-09, CLIM-01           INV-510         Beth Wernick         20181219-0023         GEN-03, GEN-11, GEN-09, CLIM-01           INV-511         P.S. Allison         20181219-0023         GEN-03, GEN-11, GEN-09, CLIM-01           INV-512         Eric Meyer         20181219-0023         GEN-03, GEN-11, GEN-09, CLIM-01           INV-513         Meredith Meguire         20181219-0023         GEN-03, GEN-11, GEN-09, CLIM-01           I	INV-499	Klementyna Bryte	20181219-0022	GEN-03, GEN-11, GEN-09, CLIM-01
INV-502         No name given         20181219-0022         GEN-03, GEN-11, GEN-09, CLIM-01           INV-503         Lesa Tyson         20181219-0023         GEN-03, GEN-11, GEN-09, CLIM-01           INV-504         Diane & Michael Wonio         20181219-0023         GEN-03, GEN-11, GEN-09, CLIM-01           INV-505         Patricia Gonzales         20181219-0023         GEN-03, GEN-11, GEN-09, CLIM-01           INV-506         Susa Mckinley         20181219-0023         GEN-03, GEN-11, GEN-09, CLIM-01           INV-507         Sid Totten         20181219-0023         GEN-03, GEN-11, GEN-09, CLIM-01           INV-508         Elisabeth Sommer         20181219-0023         GEN-03, GEN-11, GEN-09, CLIM-01           INV-509         Roger Neumann         20181219-0023         GEN-03, GEN-11, GEN-09, CLIM-01           INV-510         Beth Wernick         20181219-0023         GEN-03, GEN-11, GEN-09, CLIM-01           INV-511         P.S. Allison         20181219-0023         GEN-03, GEN-11, GEN-09, CLIM-01           INV-513         Meredith Mcguire         20181219-0023         GEN-03, GEN-11, GEN-09, CLIM-01           INV-514         Philip Scott         20181219-0023         GEN-03, GEN-11, GEN-09, CLIM-01           INV-515         Rachel Stroud         20181219-0023         GEN-03, GEN-11, GEN-09, CLIM-01 <td< td=""><td>INV-500</td><td>Jane Leatherman Van Praag</td><td>20181219-0022</td><td>GEN-03, GEN-11, GEN-09, CLIM-01</td></td<>	INV-500	Jane Leatherman Van Praag	20181219-0022	GEN-03, GEN-11, GEN-09, CLIM-01
INV-503         Lesa Tyson         20181219-0022         GEN-03, GEN-11, GEN-09, CLIM-01           INV-504         Diane & Michael Wonio         20181219-0023         GEN-03, GEN-11, GEN-09, CLIM-01           INV-505         Patricia Gonzales         20181219-0023         GEN-03, GEN-11, GEN-09, CLIM-01           INV-506         Susa Mckinley         20181219-0023         GEN-03, GEN-11, GEN-09, CLIM-01           INV-507         Sid Totten         20181219-0023         GEN-03, GEN-11, GEN-09, CLIM-01           INV-508         Elisabeth Sommer         20181219-0023         GEN-03, GEN-11, GEN-09, CLIM-01           INV-509         Roger Neumann         20181219-0023         GEN-03, GEN-11, GEN-09, CLIM-01           INV-510         Beth Wernick         20181219-0023         GEN-03, GEN-11, GEN-09, CLIM-01           INV-511         P.S. Allison         20181219-0023         GEN-03, GEN-11, GEN-09, CLIM-01           INV-512         Eric Meyer         20181219-0023         GEN-03, GEN-11, GEN-09, CLIM-01           INV-514         Philip Scott         20181219-0023         GEN-03, GEN-11, GEN-09, CLIM-01           INV-514         Philip Scott         20181219-0023         GEN-03, GEN-11, GEN-09, CLIM-01           INV-515         Rachel Stroud         20181219-0023         GEN-03, GEN-11, GEN-09, CLIM-01           INV-51	INV-501	Cynthia Perez	20181219-0022	GEN-03, GEN-11, GEN-09, CLIM-01
INV-504         Diane & Michael Wonio         20181219-0023         GEN-03, GEN-11, GEN-09, CLIM-01           INV-505         Patricia Gonzales         20181219-0023         GEN-03, GEN-11, GEN-09, CLIM-01           INV-506         Susa Mckinley         20181219-0023         GEN-03, GEN-11, GEN-09, CLIM-01           INV-507         Sid Totten         20181219-0023         GEN-03, GEN-11, GEN-09, CLIM-01           INV-508         Elisabeth Sommer         20181219-0023         GEN-03, GEN-11, GEN-09, CLIM-01           INV-509         Roger Neumann         20181219-0023         GEN-03, GEN-11, GEN-09, CLIM-01           INV-510         Beth Wernick         20181219-0023         GEN-03, GEN-11, GEN-09, CLIM-01           INV-511         P.S. Allison         20181219-0023         GEN-03, GEN-11, GEN-09, CLIM-01           INV-512         Eric Meyer         20181219-0023         GEN-03, GEN-11, GEN-09, CLIM-01           INV-513         Meredith Mcguire         20181219-0023         GEN-03, GEN-11, GEN-09, CLIM-01           INV-514         Philip Scott         20181219-0023         GEN-03, GEN-11, GEN-09, CLIM-01           INV-515         Rachel Stroud         20181219-0023         GEN-03, GEN-11, GEN-09, CLIM-01           INV-516         Allison Metzger         20181219-0023         GEN-03, GEN-11, GEN-09, CLIM-01           <	INV-502	No name given	20181219-0022	GEN-03, GEN-11, GEN-09, CLIM-01
INV-505         Patricia Gonzales         20181219-0023         GEN-03, GEN-11, GEN-09, CLIM-01           INV-506         Susa Mckinley         20181219-0023         GEN-03, GEN-11, GEN-09, CLIM-01           INV-507         Sid Toten         20181219-0023         GEN-03, GEN-11, GEN-09, CLIM-01           INV-508         Elisabeth Sommer         20181219-0023         GEN-03, GEN-11, GEN-09, CLIM-01           INV-509         Roger Neumann         20181219-0023         GEN-03, GEN-11, GEN-09, CLIM-01           INV-510         Beth Wernick         20181219-0023         GEN-03, GEN-11, GEN-09, CLIM-01           INV-511         P.S. Allison         20181219-0023         GEN-03, GEN-11, GEN-09, CLIM-01           INV-512         Eric Meyer         20181219-0023         GEN-03, GEN-11, GEN-09, CLIM-01           INV-513         Meredith Mcguire         20181219-0023         GEN-03, GEN-11, GEN-09, CLIM-01           INV-514         Philip Scott         20181219-0023         GEN-03, GEN-11, GEN-09, CLIM-01           INV-515         Rachel Stroud         20181219-0023         GEN-03, GEN-11, GEN-09, CLIM-01           INV-516         Allison Metzger         20181219-0023         GEN-03, GEN-11, GEN-09, CLIM-01           INV-517         Cathy Carpentier         20181219-0023         GEN-03, GEN-11, GEN-09, CLIM-01           INV	INV-503	Lesa Tyson	20181219-0022	GEN-03, GEN-11, GEN-09, CLIM-01
INV-506         Susa Mckinley         20181219-0023         GEN-03, GEN-11, GEN-09, CLIM-01           INV-507         Sid Totten         20181219-0023         GEN-03, GEN-11, GEN-09, CLIM-01           INV-508         Elisabeth Sommer         20181219-0023         GEN-03, GEN-11, GEN-09, CLIM-01           INV-509         Roger Neumann         20181219-0023         GEN-03, GEN-11, GEN-09, CLIM-01           INV-510         Beth Wernick         20181219-0023         GEN-03, GEN-11, GEN-09, CLIM-01           INV-511         P.S. Allison         20181219-0023         GEN-03, GEN-11, GEN-09, CLIM-01           INV-512         Eric Meyer         20181219-0023         GEN-03, GEN-11, GEN-09, CLIM-01           INV-513         Meredith Meguire         20181219-0023         GEN-03, GEN-11, GEN-09, CLIM-01           INV-514         Philip Scott         20181219-0023         GEN-03, GEN-11, GEN-09, CLIM-01           INV-515         Rachel Stroud         20181219-0023         GEN-03, GEN-11, GEN-09, CLIM-01           INV-516         Allison Metzger         20181219-0023         GEN-03, GEN-11, GEN-09, CLIM-01           INV-516         Allison Metzger         20181219-0023         GEN-03, GEN-11, GEN-09, CLIM-01           INV-517         Cathy Carpentier         20181219-0023         GEN-03, GEN-11, GEN-09, CLIM-01           INV-	INV-504	Diane & Michael Wonio	20181219-0023	GEN-03, GEN-11, GEN-09, CLIM-01
INV-507         Sid Totten         20181219-0023         GEN-03, GEN-11, GEN-09, CLIM-01           INV-508         Elisabeth Sommer         20181219-0023         GEN-14, GEN-03, GEN-11, GEN-09, CLIM-01           INV-509         Roger Neumann         20181219-0023         GEN-03, GEN-11, GEN-09, CLIM-01           INV-510         Beth Wernick         20181219-0023         GEN-03, GEN-11, GEN-09, CLIM-01           INV-511         P.S. Allison         20181219-0023         GEN-03, GEN-11, GEN-09, CLIM-01           INV-512         Eric Meyer         20181219-0023         GEN-03, GEN-11, GEN-09, CLIM-01           INV-513         Meredith Mcguire         20181219-0023         GEN-03, GEN-11, GEN-09, CLIM-01           INV-514         Philip Scott         20181219-0023         GEN-03, GEN-11, GEN-09, CLIM-01           INV-515         Rachel Stroud         20181219-0023         GEN-03, GEN-11, GEN-09, CLIM-01           INV-516         Allison Metzger         20181219-0023         GEN-03, GEN-11, GEN-09, CLIM-01           INV-516         Allison Metzger         20181219-0023         GEN-03, GEN-11, GEN-09, CLIM-01           INV-517         Cathy Carpentier         20181219-0023         GEN-03, GEN-11, GEN-09, CLIM-01           INV-519         Lisa Canorro         20181219-0023         GEN-03, GEN-11, GEN-09, CLIM-01           <	INV-505	Patricia Gonzales	20181219-0023	GEN-03, GEN-11, GEN-09, CLIM-01
INV-508         Elisabeth Sommer         20181219-0023         GEN-14, GEN-03, GEN-11, GEN-09, CLIM-01           INV-509         Roger Neumann         20181219-0023         GEN-03, GEN-11, GEN-09, CLIM-01           INV-510         Beth Wernick         20181219-0023         GEN-03, GEN-11, GEN-09, CLIM-01           INV-511         P.S. Allison         20181219-0023         GEN-03, GEN-11, GEN-09, CLIM-01           INV-512         Eric Meyer         20181219-0023         GEN-03, GEN-11, GEN-09, CLIM-01           INV-513         Meredith Mcguire         20181219-0023         GEN-03, GEN-11, GEN-09, CLIM-01           INV-514         Philip Scott         20181219-0023         GEN-03, GEN-11, GEN-09, CLIM-01           INV-515         Rachel Stroud         20181219-0023         GEN-03, GEN-11, GEN-09, CLIM-01           INV-516         Allison Metzger         20181219-0023         GEN-03, GEN-11, GEN-09, CLIM-01           INV-516         Allison Metzger         20181219-0023         GEN-03, GEN-11, GEN-09, CLIM-01           INV-517         Cathy Carpentier         20181219-0023         GEN-03, GEN-11, GEN-09, CLIM-01           INV-518         Joe Tompkins         20181219-0023         GEN-03, GEN-11, GEN-09, CLIM-01           INV-520         Stephanie Ertel         20181219-0023         GEN-03, GEN-11, GEN-09, CLIM-01	INV-506	Susa Mckinley	20181219-0023	GEN-03, GEN-11, GEN-09, CLIM-01
INV-509         Roger Neumann         20181219-0023         GEN-03, GEN-11, GEN-09, CLIM-01           INV-510         Beth Wernick         20181219-0023         GEN-03, GEN-11, GEN-09, CLIM-01           INV-511         P.S. Allison         20181219-0023         GEN-03, GEN-11, GEN-09, CLIM-01           INV-512         Eric Meyer         20181219-0023         GEN-03, GEN-11, GEN-09, CLIM-01           INV-513         Meredith Mcguire         20181219-0023         GEN-03, GEN-11, GEN-09, CLIM-01           INV-514         Philip Scott         20181219-0023         GEN-03, GEN-11, GEN-09, CLIM-01           INV-515         Rachel Stroud         20181219-0023         GEN-03, GEN-11, GEN-09, CLIM-01           INV-516         Allison Metzger         20181219-0023         GEN-03, GEN-11, GEN-09, CLIM-01           INV-516         Allison Metzger         20181219-0023         GEN-03, GEN-11, GEN-09, CLIM-01           INV-517         Cathy Carpentier         20181219-0023         GEN-03, GEN-11, GEN-09, CLIM-01           INV-518         Joe Tompkins         20181219-0023         GEN-03, GEN-11, GEN-09, CLIM-01           INV-520         Stephanie Ertel         20181219-0023         GEN-03, GEN-11, GEN-09, CLIM-01           INV-521         Patricia Patteson         20181219-0023         GEN-03, GEN-11, GEN-09, CLIM-01 <td< td=""><td>INV-507</td><td>Sid Totten</td><td>20181219-0023</td><td>GEN-03, GEN-11, GEN-09, CLIM-01</td></td<>	INV-507	Sid Totten	20181219-0023	GEN-03, GEN-11, GEN-09, CLIM-01
INV-510         Beth Wernick         20181219-0023         GEN-03, GEN-11, GEN-09, CLIM-01           INV-511         P.S. Allison         20181219-0023         GEN-03, GEN-11, GEN-09, CLIM-01           INV-512         Eric Meyer         20181219-0023         GEN-03, GEN-11, GEN-09, CLIM-01           INV-513         Meredith Mcguire         20181219-0023         GEN-03, GEN-11, GEN-09, CLIM-01           INV-514         Philip Scott         20181219-0023         GEN-03, GEN-11, GEN-09, CLIM-01           INV-515         Rachel Stroud         20181219-0023         GEN-03, GEN-11, GEN-09, CLIM-01           INV-516         Allison Metzger         20181219-0023         GEN-03, GEN-11, GEN-09, CLIM-01           INV-516         Allison Metzger         20181219-0023         GEN-03, GEN-11, GEN-09, CLIM-01           INV-517         Cathy Carpentier         20181219-0023         GEN-03, GEN-11, GEN-09, CLIM-01           INV-518         Joe Tompkins         20181219-0023         GEN-03, GEN-11, GEN-09, CLIM-01           INV-520         Stephanie Ertel         20181219-0023         GEN-03, GEN-11, GEN-09, CLIM-01           INV-521         Patricia Patteson         20181219-0023         GEN-03, GEN-11, GEN-09, CLIM-01           INV-522         Jose Gamboa         20181219-0023         GEN-03, GEN-11, GEN-09, CLIM-01           I	INV-508	Elisabeth Sommer	20181219-0023	GEN-14, GEN-03, GEN-11, GEN-09, CLIM-01
INV-511         P.S. Allison         20181219-0023         GEN-03, GEN-11, GEN-09, CLIM-01           INV-512         Eric Meyer         20181219-0023         GEN-03, GEN-11, GEN-09, CLIM-01           INV-513         Meredith Mcguire         20181219-0023         GEN-03, GEN-11, GEN-09, CLIM-01           INV-514         Philip Scott         20181219-0023         GEN-03, GEN-11, GEN-09, CLIM-01           INV-515         Rachel Stroud         20181219-0023         GEN-03, GEN-11, GEN-09, CLIM-01           INV-516         Allison Metzger         20181219-0023         GEN-03, GEN-11, GEN-09, CLIM-01           INV-516         Allison Metzger         20181219-0023         GEN-03, GEN-11, GEN-09, CLIM-01           INV-517         Cathy Carpentier         20181219-0023         GEN-03, GEN-11, GEN-09, CLIM-01           INV-518         Joe Tompkins         20181219-0023         GEN-03, GEN-11, GEN-09, CLIM-01           INV-519         Lisa Canorro         20181219-0023         GEN-03, GEN-11, GEN-09, CLIM-01           INV-520         Stephanie Ertel         20181219-0023         GEN-03, GEN-11, GEN-09, CLIM-01           INV-521         Patricia Patteson         20181219-0023         GEN-03, GEN-11, GEN-09, CLIM-01           INV-522         Jose Gamboa         20181219-0023         GEN-03, GEN-11, GEN-09, CLIM-01           I	INV-509	Roger Neumann	20181219-0023	GEN-03, GEN-11, GEN-09, CLIM-01
INV-512         Eric Meyer         20181219-0023         GEN-03, GEN-11, GEN-09, CLIM-01           INV-513         Meredith Mcguire         20181219-0023         GEN-03, GEN-11, GEN-09, CLIM-01           INV-514         Philip Scott         20181219-0023         GEN-03, GEN-11, GEN-09, CLIM-01           INV-515         Rachel Stroud         20181219-0023         GEN-03, GEN-11, GEN-09, CLIM-01           INV-516         Allison Metzger         20181219-0023         GEN-03, GEN-11, GEN-09, CLIM-01           INV-516         Allison Metzger         20181219-0023         GEN-03, GEN-11, GEN-09, CLIM-01           INV-517         Cathy Carpentier         20181219-0023         GEN-03, GEN-11, GEN-09, CLIM-01           INV-518         Joe Tompkins         20181219-0023         GEN-03, GEN-11, GEN-09, CLIM-01           INV-519         Lisa Canorro         20181219-0023         GEN-03, GEN-11, GEN-09, CLIM-01           INV-520         Stephanie Ertel         20181219-0023         GEN-03, GEN-11, GEN-09, CLIM-01           INV-521         Patricia Patteson         20181219-0023         GEN-03, GEN-11, GEN-09, CLIM-01           INV-522         Jose Gamboa         20181219-0023         GEN-03, GEN-11, GEN-09, CLIM-01           INV-523         Richard Buck         20181219-0023         GEN-03, GEN-11, GEN-09, CLIM-01           I	INV-510	Beth Wernick	20181219-0023	GEN-03, GEN-11, GEN-09, CLIM-01
INV-513         Meredith Mcguire         20181219-0023         GEN-03, GEN-11, GEN-09, CLIM-01           INV-514         Philip Scott         20181219-0023         GEN-03, GEN-11, GEN-09, CLIM-01           INV-515         Rachel Stroud         20181219-0023         GEN-03, GEN-11, GEN-09, CLIM-01           INV-516         Allison Metzger         20181219-0023         GEN-03, GEN-11, GEN-09, CLIM-01           INV-516         Allison Metzger         20181219-0023         GEN-03, GEN-11, GEN-09, CLIM-01           INV-517         Cathy Carpentier         20181219-0023         GEN-03, GEN-11, GEN-09, CLIM-01           INV-518         Joe Tompkins         20181219-0023         GEN-03, GEN-11, GEN-09, CLIM-01           INV-519         Lisa Canorro         20181219-0023         GEN-03, GEN-11, GEN-09, CLIM-01           INV-520         Stephanie Ertel         20181219-0023         GEN-03, GEN-11, GEN-09, CLIM-01           INV-521         Patricia Patteson         20181219-0023         GEN-03, GEN-11, GEN-09, CLIM-01           INV-522         Jose Gamboa         20181219-0023         GEN-03, GEN-11, GEN-09, CLIM-01           INV-523         Richard Buck         20181219-0023         GEN-03, GEN-11, GEN-09, CLIM-01           INV-524         Pamela Kurner         20181219-0023         GEN-03, GEN-11, GEN-09, CLIM-01 <t< td=""><td>INV-511</td><td>P.S. Allison</td><td>20181219-0023</td><td>GEN-03, GEN-11, GEN-09, CLIM-01</td></t<>	INV-511	P.S. Allison	20181219-0023	GEN-03, GEN-11, GEN-09, CLIM-01
INV-514         Philip Scott         20181219-0023         GEN-03, GEN-11, GEN-09, CLIM-01           INV-515         Rachel Stroud         20181219-0023         GEN-03, GEN-11, GEN-09, CLIM-01           INV-516         Allison Metzger         20181219-0023         GEN-03, GEN-11, GEN-09, CLIM-01           INV-516         Allison Metzger         20181219-0023         GEN-03, GEN-11, GEN-09, CLIM-01           INV-517         Cathy Carpentier         20181219-0023         GEN-03, GEN-11, GEN-09, CLIM-01           INV-518         Joe Tompkins         20181219-0023         GEN-03, GEN-11, GEN-09, CLIM-01           INV-519         Lisa Canorro         20181219-0023         GEN-03, GEN-11, GEN-09, CLIM-01           INV-520         Stephanie Ertel         20181219-0023         GEN-03, GEN-11, GEN-09, CLIM-01           INV-521         Patricia Patteson         20181219-0023         GEN-03, GEN-11, GEN-09, CLIM-01           INV-522         Jose Gamboa         20181219-0023         GEN-03, GEN-11, GEN-09, CLIM-01           INV-523         Richard Buck         20181219-0023         GEN-03, GEN-11, GEN-09, CLIM-01           INV-524         Pamela Kurner         20181219-0023         GEN-03, GEN-11, GEN-09, CLIM-01           INV-525         Mary Pustejovsky         20181219-0023         GEN-03, GEN-11, GEN-09, CLIM-01	INV-512	Eric Meyer	20181219-0023	GEN-03, GEN-11, GEN-09, CLIM-01
INV-515         Rachel Stroud         20181219-0023         GEN-03, GEN-11, GEN-09, CLIM-01           INV-516         Allison Metzger         20181219-0023         GEN-03, GEN-11, GEN-09, CLIM-01           INV-517         Cathy Carpentier         20181219-0023         GEN-03, GEN-11, GEN-09, CLIM-01           INV-517         Cathy Carpentier         20181219-0023         GEN-03, GEN-11, GEN-09, CLIM-01           INV-518         Joe Tompkins         20181219-0023         GEN-03, GEN-11, GEN-09, CLIM-01           INV-519         Lisa Canorro         20181219-0023         GEN-03, GEN-11, GEN-09, CLIM-01           INV-520         Stephanie Ertel         20181219-0023         GEN-03, GEN-11, GEN-09, CLIM-01           INV-521         Patricia Patteson         20181219-0023         GEN-03, GEN-11, GEN-09, CLIM-01           INV-522         Jose Gamboa         20181219-0023         GEN-03, GEN-11, GEN-09, CLIM-01           INV-523         Richard Buck         20181219-0023         GEN-03, GEN-11, GEN-09, CLIM-01           INV-524         Pamela Kurner         20181219-0023         GEN-03, GEN-11, GEN-09, CLIM-01           INV-525         Mary Pustejovsky         20181219-0023         GEN-03, GEN-11, GEN-09, CLIM-01	INV-513	Meredith Mcguire	20181219-0023	GEN-03, GEN-11, GEN-09, CLIM-01
INV-516Allison Metzger20181219-0023GEN-03, GEN-11, GEN-09, CLIM-01INV-517Cathy Carpentier20181219-0023GEN-03, GEN-11, GEN-09, CLIM-01INV-518Joe Tompkins20181219-0023GEN-03, GEN-11, GEN-09, CLIM-01INV-519Lisa Canorro20181219-0023GEN-03, GEN-11, GEN-09, CLIM-01INV-520Stephanie Ertel20181219-0023GEN-03, GEN-11, GEN-09, CLIM-01INV-521Patricia Patteson20181219-0023GEN-03, GEN-11, GEN-09, CLIM-01INV-522Jose Gamboa20181219-0023GEN-03, GEN-11, GEN-09, CLIM-01INV-523Richard Buck20181219-0023GEN-03, GEN-11, GEN-09, CLIM-01INV-524Pamela Kurner20181219-0023GEN-03, GEN-11, GEN-09, CLIM-01INV-525Mary Pustejovsky20181219-0023GEN-03, GEN-11, GEN-09, CLIM-01	INV-514	Philip Scott	20181219-0023	GEN-03, GEN-11, GEN-09, CLIM-01
INV-517         Cathy Carpentier         20181219-0023         GEN-03, GEN-11, GEN-09, CLIM-01           INV-518         Joe Tompkins         20181219-0023         GEN-03, GEN-11, GEN-09, CLIM-01           INV-519         Lisa Canorro         20181219-0023         GEN-03, GEN-11, GEN-09, CLIM-01           INV-520         Stephanie Ertel         20181219-0023         GEN-03, GEN-11, GEN-09, CLIM-01           INV-521         Patricia Patteson         20181219-0023         GEN-03, GEN-11, GEN-09, CLIM-01           INV-522         Jose Gamboa         20181219-0023         GEN-03, GEN-11, GEN-09, CLIM-01           INV-523         Richard Buck         20181219-0023         GEN-03, GEN-11, GEN-09, CLIM-01           INV-524         Pamela Kurner         20181219-0023         GEN-03, GEN-11, GEN-09, CLIM-01           INV-525         Mary Pustejovsky         20181219-0023         GEN-03, GEN-11, GEN-09, CLIM-01	INV-515	Rachel Stroud	20181219-0023	GEN-03, GEN-11, GEN-09, CLIM-01
INV-518         Joe Tompkins         20181219-0023         GEN-03, GEN-11, GEN-09, CLIM-01           INV-519         Lisa Canorro         20181219-0023         GEN-03, GEN-11, GEN-09, CLIM-01           INV-520         Stephanie Ertel         20181219-0023         GEN-03, GEN-11, GEN-09, CLIM-01           INV-521         Patricia Patteson         20181219-0023         GEN-03, GEN-11, GEN-09, CLIM-01           INV-522         Jose Gamboa         20181219-0023         GEN-03, GEN-11, GEN-09, CLIM-01           INV-523         Richard Buck         20181219-0023         GEN-03, GEN-11, GEN-09, CLIM-01           INV-524         Pamela Kurner         20181219-0023         GEN-03, GEN-11, GEN-09, CLIM-01           INV-525         Mary Pustejovsky         20181219-0023         GEN-03, GEN-11, GEN-09, CLIM-01	INV-516	Allison Metzger	20181219-0023	GEN-03, GEN-11, GEN-09, CLIM-01
INV-519         Lisa Canorro         20181219-0023         GEN-03, GEN-11, GEN-09, CLIM-01           INV-520         Stephanie Ertel         20181219-0023         GEN-03, GEN-11, GEN-09, CLIM-01           INV-521         Patricia Patteson         20181219-0023         GEN-03, GEN-11, GEN-09, CLIM-01           INV-522         Jose Gamboa         20181219-0023         GEN-03, GEN-11, GEN-09, CLIM-01           INV-523         Richard Buck         20181219-0023         GEN-03, GEN-11, GEN-09, CLIM-01           INV-524         Pamela Kurner         20181219-0023         GEN-03, GEN-11, GEN-09, CLIM-01           INV-525         Mary Pustejovsky         20181219-0023         GEN-03, GEN-11, GEN-09, CLIM-01	INV-517	Cathy Carpentier	20181219-0023	GEN-03, GEN-11, GEN-09, CLIM-01
INV-520         Stephanie Ertel         20181219-0023         GEN-03, GEN-11, GEN-09, CLIM-01           INV-521         Patricia Patteson         20181219-0023         GEN-03, GEN-11, GEN-09, CLIM-01           INV-522         Jose Gamboa         20181219-0023         GEN-03, GEN-11, GEN-09, CLIM-01           INV-523         Richard Buck         20181219-0023         GEN-03, GEN-11, GEN-09, CLIM-01           INV-524         Pamela Kurner         20181219-0023         GEN-03, GEN-11, GEN-09, CLIM-01           INV-525         Mary Pustejovsky         20181219-0023         GEN-03, GEN-11, GEN-09, CLIM-01	INV-518	Joe Tompkins	20181219-0023	GEN-03, GEN-11, GEN-09, CLIM-01
INV-521         Patricia Patteson         20181219-0023         GEN-03, GEN-11, GEN-09, CLIM-01           INV-522         Jose Gamboa         20181219-0023         GEN-03, GEN-11, GEN-09, CLIM-01           INV-523         Richard Buck         20181219-0023         GEN-03, GEN-11, GEN-09, CLIM-01           INV-524         Pamela Kurner         20181219-0023         GEN-03, GEN-11, GEN-09, CLIM-01           INV-525         Mary Pustejovsky         20181219-0023         GEN-03, GEN-11, GEN-09, CLIM-01	INV-519	Lisa Canorro	20181219-0023	GEN-03, GEN-11, GEN-09, CLIM-01
INV-522         Jose Gamboa         20181219-0023         GEN-03, GEN-11, GEN-09, CLIM-01           INV-523         Richard Buck         20181219-0023         GEN-03, GEN-11, GEN-09, CLIM-01           INV-524         Pamela Kurner         20181219-0023         GEN-03, GEN-11, GEN-09, CLIM-01           INV-525         Mary Pustejovsky         20181219-0023         GEN-03, GEN-11, GEN-09, CLIM-01	INV-520	Stephanie Ertel	20181219-0023	GEN-03, GEN-11, GEN-09, CLIM-01
INV-523         Richard Buck         20181219-0023         GEN-03, GEN-11, GEN-09, CLIM-01           INV-524         Pamela Kurner         20181219-0023         GEN-03, GEN-11, GEN-09, CLIM-01           INV-525         Mary Pustejovsky         20181219-0023         GEN-03, GEN-11, GEN-09, CLIM-01	INV-521	Patricia Patteson	20181219-0023	GEN-03, GEN-11, GEN-09, CLIM-01
INV-524         Pamela Kurner         20181219-0023         GEN-03, GEN-11, GEN-09, CLIM-01           INV-525         Mary Pustejovsky         20181219-0023         GEN-03, GEN-11, GEN-09, CLIM-01	INV-522	Jose Gamboa	20181219-0023	GEN-03, GEN-11, GEN-09, CLIM-01
INV-525         Mary Pustejovsky         20181219-0023         GEN-03, GEN-11, GEN-09, CLIM-01	INV-523	Richard Buck	20181219-0023	GEN-03, GEN-11, GEN-09, CLIM-01
	INV-524	Pamela Kurner	20181219-0023	GEN-03, GEN-11, GEN-09, CLIM-01
INV-526         Martha Mullens         20181219-0023         GEN-03, GEN-11, GEN-09, CLIM-01	INV-525	Mary Pustejovsky	20181219-0023	GEN-03, GEN-11, GEN-09, CLIM-01
	INV-526	Martha Mullens	20181219-0023	GEN-03, GEN-11, GEN-09, CLIM-01

INV-527         Margaret garza         20181219-0023         GEN-03, GEN-11, GEN-09, CLIM-01           INV-528         Diana Steinhagen         20181219-0023         GEN-03, GEN-11, GEN-09, CLIM-01           INV-520         Orima Malkhassian         20181219-0024         GEN-03, GEN-11, GEN-09, CLIM-01           INV-530         Cima Malkhassian         20181219-0024         GEN-03, GEN-11, GEN-09, CLIM-01           INV-531         Sidney Parsons         20181219-0024         GEN-03, GEN-11, GEN-09, CLIM-01           INV-532         Scott Barker         20181219-0024         GEN-03, GEN-11, GEN-09, CLIM-01           INV-533         Ann Joseph         20181219-0024         GEN-03, GEN-11, GEN-09, CLIM-01           INV-534         Ellen Willmore         20181219-0024         GEN-03, GEN-11, GEN-09, CLIM-01           INV-535         Lois Wagenseil         20181219-0024         GEN-03, GEN-11, GEN-09, CLIM-01           INV-537         Janice Hewitt         20181219-0024         GEN-03, GEN-11, GEN-09, CLIM-01           INV-538         Brad First         20181219-0024         GEN-03, GEN-11, GEN-09, CLIM-01           INV-540         Debra Coleman         20181219-0024         GEN-03, GEN-11, GEN-09, CLIM-01           INV-544         John Lethco         20181219-0024         GEN-03, GEN-11, GEN-09, CLIM-01           INV	Letter Code	<b>Commenter Name/Affiliation</b>	Accession Number	Comment Code(s)
INV-529         Don Hammond         20181219-0023         GEN-03, GEN-11, GEN-09, CLIM-01           INV-530         Cima Malkhassian         20181219-0024         GEN-03, GEN-11, GEN-09, CLIM-01           INV-531         Sidney Parsons         20181219-0024         GEN-03, GEN-11, GEN-09, CLIM-01           INV-533         Scott Barker         20181219-0024         GEN-03, GEN-11, GEN-09, CLIM-01           INV-533         Ann Joseph         20181219-0024         GEN-03, GEN-11, GEN-09, CLIM-01           INV-534         Ellen Willmore         20181219-0024         GEN-03, GEN-11, GEN-09, CLIM-01           INV-535         Lois Wagenseil         20181219-0024         GEN-03, GEN-11, GEN-09, CLIM-01           INV-536         Jeff Stone         20181219-0024         GEN-03, GEN-11, GEN-09, CLIM-01           INV-537         Janice Hewitt         20181219-0024         GEN-03, GEN-11, GEN-09, CLIM-01           INV-538         Brad First         20181219-0024         GEN-03, GEN-11, GEN-09, CLIM-01           INV-540         Debra Coleman         20181219-0024         GEN-03, GEN-11, GEN-09, CLIM-01           INV-541         John Lethco         20181219-0024         GEN-03, GEN-11, GEN-09, CLIM-01           INV-544         E Ingraham         20181219-0024         GEN-03, GEN-11, GEN-09, CLIM-01           INV-545	INV-527	Margaret garza	20181219-0023	GEN-03, GEN-11, GEN-09, CLIM-01
INV-530         Cima Malkhassian         20181219-0024         GEN-03, GEN-11, GEN-09, CLIM-01           INV-531         Sidney Parsons         20181219-0024         GEN-03, GEN-11, GEN-09, CLIM-01           INV-532         Scott Barker         20181219-0024         GEN-03, GEN-11, GEN-09, CLIM-01           INV-533         Ann Joseph         20181219-0024         GEN-03, GEN-11, GEN-09, CLIM-01           INV-534         Ellen Wilmore         20181219-0024         GEN-03, GEN-11, GEN-09, CLIM-01           INV-535         Lois Wagensell         20181219-0024         GEN-03, GEN-11, GEN-09, CLIM-01           INV-536         Jeff Stone         20181219-0024         GEN-03, GEN-11, GEN-09, CLIM-01           INV-537         Janice Hewitt         20181219-0024         GEN-03, GEN-11, GEN-09, CLIM-01           INV-538         Brad First         20181219-0024         GEN-03, GEN-11, GEN-09, CLIM-01           INV-539         Twila Willis         20181219-0024         GEN-03, GEN-11, GEN-09, CLIM-01           INV-541         John Lethco         20181219-0024         GEN-03, GEN-11, GEN-09, CLIM-01           INV-542         Marilyn Endres         20181219-0024         GEN-03, GEN-11, GEN-09, CLIM-01           INV-544         E Ingraham         20181219-0024         GEN-03, GEN-11, GEN-09, CLIM-01           INV-545	INV-528	Diana Steinhagen	20181219-0023	GEN-03, GEN-11, GEN-09, CLIM-01
INV-531         Sidney Parsons         20181219-0024         GEN-03, GEN-11, GEN-09, CLIM-01           INV-532         Scott Barker         20181219-0024         GEN-03, GEN-11, GEN-09, CLIM-01           INV-533         Ann Joseph         20181219-0024         GEN-03, GEN-11, GEN-09, CLIM-01           INV-534         Ellen Willmore         20181219-0024         GEN-03, GEN-11, GEN-09, CLIM-01           INV-535         Lois Wagenseil         20181219-0024         GEN-03, GEN-11, GEN-09, CLIM-01           INV-536         Jeff Stone         20181219-0024         GEN-03, GEN-11, GEN-09, CLIM-01           INV-537         Janice Hewitt         20181219-0024         GEN-03, GEN-11, GEN-09, CLIM-01           INV-538         Brad First         20181219-0024         GEN-03, GEN-11, GEN-09, CLIM-01           INV-540         Debra Coleman         20181219-0024         GEN-03, GEN-11, GEN-09, CLIM-01           INV-541         John Lethco         20181219-0024         GEN-03, GEN-11, GEN-09, CLIM-01           INV-543         Mary McDonald         20181219-0024         GEN-03, GEN-11, GEN-09, CLIM-01           INV-544         E Ingraham         20181219-0024         GEN-03, GEN-11, GEN-09, CLIM-01           INV-545         Choryl Watson         20181219-0024         GEN-03, GEN-11, GEN-09, CLIM-01           INV-546	INV-529	Don Hammond	20181219-0023	GEN-03, GEN-11, GEN-09, CLIM-01
INV-532         Scott Barker         20181219-0024         GEN-03, GEN-11, GEN-09, CLIM-01           INV-533         Ann Joseph         20181219-0024         GEN-03, GEN-11, GEN-09, CLIM-01           INV-534         Ellen Willmore         20181219-0024         GEN-03, GEN-11, GEN-09, CLIM-01           INV-535         Lois Wagenseil         20181219-0024         GEN-03, GEN-11, GEN-09, CLIM-01           INV-536         Jeff Stone         20181219-0024         GEN-03, GEN-11, GEN-09, CLIM-01           INV-537         Janice Hewitt         20181219-0024         GEN-03, GEN-11, GEN-09, CLIM-01           INV-538         Brad First         20181219-0024         GEN-03, GEN-11, GEN-09, CLIM-01           INV-539         Twila Willis         20181219-0024         GEN-03, GEN-11, GEN-09, CLIM-01           INV-540         Debra Coleman         20181219-0024         GEN-03, GEN-11, GEN-09, CLIM-01           INV-541         John Lethco         20181219-0024         GEN-03, GEN-11, GEN-09, CLIM-01           INV-542         Mariy McDonald         20181219-0024         GEN-03, GEN-11, GEN-09, CLIM-01           INV-544         E Ingraham         20181219-0024         GEN-03, GEN-11, GEN-09, CLIM-01           INV-545         Cheryl Watson         20181219-0024         GEN-03, GEN-11, GEN-09, CLIM-01           INV-546	INV-530	Cima Malkhassian	20181219-0024	GEN-03, GEN-11, GEN-09, CLIM-01
INV-533         Ann Joseph         20181219-0024         GEN-03, GEN-11, GEN-09, CLIM-01           INV-534         Ellen Willmore         20181219-0024         GEN-03, GEN-11, GEN-09, CLIM-01           INV-535         Lois Wagenseil         20181219-0024         GEN-03, GEN-11, GEN-09, CLIM-01           INV-536         Jeff Stone         20181219-0024         GEN-03, GEN-11, GEN-09, CLIM-01           INV-537         Janice Hewitt         20181219-0024         GEN-03, GEN-11, GEN-09, CLIM-01           INV-538         Brad First         20181219-0024         GEN-03, GEN-11, GEN-09, CLIM-01           INV-539         Twila Willis         20181219-0024         GEN-03, GEN-11, GEN-09, CLIM-01           INV-540         Debra Coleman         20181219-0024         GEN-03, GEN-11, GEN-09, CLIM-01           INV-541         John Lethco         20181219-0024         GEN-03, GEN-11, GEN-09, CLIM-01           INV-542         Marilyn Endres         20181219-0024         GEN-03, GEN-11, GEN-09, CLIM-01           INV-543         Mary McDonald         20181219-0024         GEN-03, GEN-11, GEN-09, CLIM-01           INV-544         E Ingraham         20181219-0024         GEN-03, GEN-11, GEN-09, CLIM-01           INV-545         Cheryl Watson         20181219-0024         GEN-03, GEN-11, GEN-09, CLIM-01           INV-546	INV-531	Sidney Parsons	20181219-0024	GEN-03, GEN-11, GEN-09, CLIM-01
INV-534         Ellen Wilmore         20181219-0024         GEN-03, GEN-11, GEN-09, CLIM-01           INV-535         Lois Wagenseil         20181219-0024         GEN-08, GEN-03, GEN-11, GEN-09, CLIM-01           INV-536         Jeff Stone         20181219-0024         GEN-03, GEN-11, GEN-09, CLIM-01           INV-537         Janice Hewitt         20181219-0024         GEN-03, GEN-11, GEN-09, CLIM-01           INV-538         Brad First         20181219-0024         GEN-03, GEN-11, GEN-09, CLIM-01           INV-539         Twila Willis         20181219-0024         GEN-03, GEN-11, GEN-09, CLIM-01           INV-540         Debra Coleman         20181219-0024         GEN-03, GEN-11, GEN-09, CLIM-01           INV-541         John Lethco         20181219-0024         GEN-03, GEN-11, GEN-09, CLIM-01           INV-544         Marly McDonald         20181219-0024         GEN-03, GEN-11, GEN-09, CLIM-01           INV-545         Cheryl Watson         20181219-0024         GEN-03, GEN-11, GEN-09, CLIM-01           INV-545         Cheryl Watson         20181219-0024         GEN-03, GEN-11, GEN-09, CLIM-01           INV-546         kayla Muzquiz         20181219-0024         GEN-03, GEN-11, GEN-09, CLIM-01           INV-547         Celeste Rosales         20181219-0024         GEN-03, GEN-11, GEN-09, CLIM-01           INV-5	INV-532	Scott Barker	20181219-0024	GEN-03, GEN-11, GEN-09, CLIM-01
INV-535         Lois Wagenseil         20181219-0024         GEN-08, GEN-03, GEN-11, GEN-09, CLIM-01           INV-536         Jeff Stone         20181219-0024         GEN-03, GEN-11, GEN-09, CLIM-01           INV-537         Janice Hewitt         20181219-0024         GEN-03, GEN-11, GEN-09, CLIM-01           INV-538         Brad First         20181219-0024         GEN-03, GEN-11, GEN-09, CLIM-01           INV-539         Twila Willis         20181219-0024         GEN-03, GEN-11, GEN-09, CLIM-01           INV-540         Debra Coleman         20181219-0024         GEN-03, GEN-11, GEN-09, CLIM-01           INV-541         John Lethco         20181219-0024         GEN-03, GEN-11, GEN-09, CLIM-01           INV-542         Marilyn Endres         20181219-0024         GEN-03, GEN-11, GEN-09, CLIM-01           INV-544         E Ingraham         20181219-0024         GEN-03, GEN-11, GEN-09, CLIM-01           INV-545         Cheryl Watson         20181219-0024         GEN-03, GEN-11, GEN-09, CLIM-01           INV-546         Kayla Muzquiz         20181219-0024         GEN-03, GEN-11, GEN-09, CLIM-01           INV-547         Celeste Rosales         20181219-0024         GEN-03, GEN-11, GEN-09, CLIM-01           INV-548         Patty Adams         20181219-0024         GEN-03, GEN-11, GEN-09, CLIM-01           INV-554 <td>INV-533</td> <td>Ann Joseph</td> <td>20181219-0024</td> <td>GEN-03, GEN-11, GEN-09, CLIM-01</td>	INV-533	Ann Joseph	20181219-0024	GEN-03, GEN-11, GEN-09, CLIM-01
INV-536         Jeff Stone         20181219-0024         GEN-03, GEN-11, GEN-09, CLIM-01           INV-537         Janice Hewitt         20181219-0024         GEN-03, GEN-11, GEN-09, CLIM-01           INV-538         Brad First         20181219-0024         GEN-03, GEN-11, GEN-09, CLIM-01           INV-539         Twila Willis         20181219-0024         GEN-03, GEN-11, GEN-09, CLIM-01           INV-540         Debra Coleman         20181219-0024         GEN-03, GEN-11, GEN-09, CLIM-01           INV-541         John Lethco         20181219-0024         GEN-03, GEN-11, GEN-09, CLIM-01           INV-542         Marilyn Endres         20181219-0024         GEN-03, GEN-11, GEN-09, CLIM-01           INV-543         Mary McDonald         20181219-0024         GEN-03, GEN-11, GEN-09, CLIM-01           INV-544         Elngraham         20181219-0024         GEN-03, GEN-11, GEN-09, CLIM-01           INV-545         Cheryl Watson         20181219-0024         GEN-03, GEN-11, GEN-09, CLIM-01           INV-545         Cheryl Watson         20181219-0024         GEN-03, GEN-11, GEN-09, CLIM-01           INV-546         Kayla Muzquiz         20181219-0024         GEN-03, GEN-11, GEN-09, CLIM-01           INV-547         Celeste Rosales         20181219-0024         GEN-03, GEN-11, GEN-09, CLIM-01           INV-554	INV-534	Ellen Willmore	20181219-0024	GEN-03, GEN-11, GEN-09, CLIM-01
INV-537         Janice Hewitt         20181219-0024         GEN-03, GEN-11, GEN-09, CLIM-01           INV-538         Brad First         20181219-0024         GEN-03, GEN-11, GEN-09, CLIM-01           INV-539         Twila Willis         20181219-0024         GEN-03, GEN-11, GEN-09, CLIM-01           INV-540         Debra Coleman         20181219-0024         GEN-03, GEN-11, GEN-09, CLIM-01           INV-541         John Lethco         20181219-0024         GEN-03, GEN-11, GEN-09, CLIM-01           INV-542         Mariyn Endres         20181219-0024         GEN-03, GEN-11, GEN-09, CLIM-01           INV-543         Mary McDonald         20181219-0024         GEN-03, GEN-11, GEN-09, CLIM-01           INV-544         E Ingraham         20181219-0024         GEN-03, GEN-11, GEN-09, CLIM-01           INV-545         Cheryl Watson         20181219-0024         GEN-03, GEN-11, GEN-09, CLIM-01           INV-546         Kayla Muzquiz         20181219-0024         GEN-03, GEN-11, GEN-09, CLIM-01           INV-547         Celeste Rosales         20181219-0024         GEN-03, GEN-11, GEN-09, CLIM-01           INV-548         Patty Adams         20181219-0024         GEN-03, GEN-11, GEN-09, CLIM-01           INV-550         Susie Thompson         20181219-0024         GEN-03, GEN-11, GEN-09, CLIM-01           INV-551	INV-535	Lois Wagenseil	20181219-0024	GEN-08, GEN-03, GEN-11, GEN-09, CLIM-01
INV-538         Brad First         20181219-0024         GEN-03, GEN-11, GEN-09, CLIM-01           INV-539         Twila Willis         20181219-0024         GEN-03, GEN-11, GEN-09, CLIM-01           INV-540         Debra Coleman         20181219-0024         GEN-03, GEN-11, GEN-09, CLIM-01           INV-541         John Lethco         20181219-0024         GEN-03, GEN-11, GEN-09, CLIM-01           INV-542         Marilyn Endres         20181219-0024         GEN-03, GEN-11, GEN-09, CLIM-01           INV-544         Engraham         20181219-0024         GEN-03, GEN-11, GEN-09, CLIM-01           INV-545         Cheryl Watson         20181219-0024         GEN-03, GEN-11, GEN-09, CLIM-01           INV-546         Kayla Muzquiz         20181219-0024         GEN-03, GEN-11, GEN-09, CLIM-01           INV-547         Celeste Rosales         20181219-0024         GEN-03, GEN-11, GEN-09, CLIM-01           INV-548         Patty Adams         20181219-0024         GEN-03, GEN-11, GEN-09, CLIM-01           INV-549         Lisa Parisi         20181219-0024         GEN-03, GEN-11, GEN-09, CLIM-01           INV-549         Lisa Parisi         20181219-0024         GEN-03, GEN-11, GEN-09, CLIM-01           INV-550         Susie Thompson         20181219-0024         GEN-03, GEN-11, GEN-09, CLIM-01           INV-551	INV-536	Jeff Stone	20181219-0024	GEN-03, GEN-11, GEN-09, CLIM-01
INV-539         Twila Willis         20181219-0024         GEN-03, GEN-11, GEN-09, CLIM-01           INV-540         Debra Coleman         20181219-0024         GEN-03, GEN-11, GEN-09, CLIM-01           INV-541         John Lethco         20181219-0024         GEN-03, GEN-11, GEN-09, CLIM-01           INV-542         Marilyn Endres         20181219-0024         GEN-03, GEN-11, GEN-09, CLIM-01           INV-543         Mary McDonald         20181219-0024         GEN-03, GEN-11, GEN-09, CLIM-01           INV-544         E Ingraham         20181219-0024         GEN-03, GEN-11, GEN-09, CLIM-01           INV-545         Cheryl Watson         20181219-0024         GEN-03, GEN-11, GEN-09, CLIM-01           INV-546         Kayla Muzquiz         20181219-0024         GEN-03, GEN-11, GEN-09, CLIM-01           INV-547         Celeste Rosales         20181219-0024         GEN-03, GEN-11, GEN-09, CLIM-01           INV-548         Patty Adams         20181219-0024         GEN-03, GEN-11, GEN-09, CLIM-01           INV-549         Lisa Parisi         20181219-0024         GEN-03, GEN-11, GEN-09, CLIM-01           INV-550         Susie Thompson         20181219-0024         GEN-03, GEN-11, GEN-09, CLIM-01           INV-551         Trinity Cobb         20181219-0024         GEN-03, GEN-11, GEN-09, CLIM-01           INV-552	INV-537	Janice Hewitt	20181219-0024	GEN-03, GEN-11, GEN-09, CLIM-01
INV-540         Debra Coleman         20181219-0024         GEN-03, GEN-11, GEN-09, CLIM-01           INV-541         John Lethco         20181219-0024         GEN-03, GEN-11, GEN-09, CLIM-01           INV-542         Marilyn Endres         20181219-0024         GEN-03, GEN-11, GEN-09, CLIM-01           INV-543         Mary McDonald         20181219-0024         GEN-03, GEN-11, GEN-09, CLIM-01           INV-544         E Ingraham         20181219-0024         GEN-03, GEN-11, GEN-09, CLIM-01           INV-545         Cheryl Watson         20181219-0024         GEN-03, GEN-11, GEN-09, CLIM-01           INV-546         Kayla Muzquiz         20181219-0024         GEN-03, GEN-11, GEN-09, CLIM-01           INV-547         Celeste Rosales         20181219-0024         GEN-03, GEN-11, GEN-09, CLIM-01           INV-547         Celeste Rosales         20181219-0024         GEN-03, GEN-11, GEN-09, CLIM-01           INV-549         Lisa Parisi         20181219-0024         GEN-03, GEN-11, GEN-09, CLIM-01           INV-550         Susie Thompson         20181219-0024         GEN-03, GEN-11, GEN-09, CLIM-01           INV-551         Trinity Cobb         20181219-0024         GEN-03, GEN-11, GEN-09, CLIM-01           INV-552         Shelby Scarbrough         20181219-0024         GEN-03, GEN-11, GEN-09, CLIM-01           INV-55	INV-538	Brad First	20181219-0024	GEN-03, GEN-11, GEN-09, CLIM-01
INV-541         John Lethco         20181219-0024         GEN-03, GEN-11, GEN-09, CLIM-01           INV-542         Marilyn Endres         20181219-0024         GEN-03, GEN-11, GEN-09, CLIM-01           INV-543         Mary McDonald         20181219-0024         GEN-03, GEN-11, GEN-09, CLIM-01           INV-544         E Ingraham         20181219-0024         GEN-03, GEN-11, GEN-09, CLIM-01           INV-545         Cheryl Watson         20181219-0024         GEN-03, GEN-11, GEN-09, CLIM-01           INV-546         Kayla Muzquiz         20181219-0024         GEN-03, GEN-11, GEN-09, CLIM-01           INV-547         Celeste Rosales         20181219-0024         GEN-03, GEN-11, GEN-09, CLIM-01           INV-548         Patty Adams         20181219-0024         GEN-03, GEN-11, GEN-09, CLIM-01           INV-549         Lisa Parisi         20181219-0024         GEN-03, GEN-11, GEN-09, CLIM-01           INV-550         Susie Thompson         20181219-0024         GEN-03, GEN-11, GEN-09, CLIM-01           INV-551         Trinity Cobb         20181219-0024         GEN-03, GEN-11, GEN-09, CLIM-01           INV-552         Shelby Scarbrough         20181219-0024         GEN-03, GEN-11, GEN-09, CLIM-01           INV-553         Stewart Yaros         20181219-0024         GEN-03, GEN-11, GEN-09, CLIM-01           INV-554 <td>INV-539</td> <td>Twila Willis</td> <td>20181219-0024</td> <td>GEN-03, GEN-11, GEN-09, CLIM-01</td>	INV-539	Twila Willis	20181219-0024	GEN-03, GEN-11, GEN-09, CLIM-01
INV-542         Marilyn Endres         20181219-0024         GEN-03, GEN-11, GEN-09, CLIM-01           INV-543         Mary McDonald         20181219-0024         GEN-03, GEN-11, GEN-09, CLIM-01           INV-544         E Ingraham         20181219-0024         GEN-03, GEN-11, GEN-09, CLIM-01           INV-545         Cheryl Watson         20181219-0024         GEN-03, GEN-11, GEN-09, CLIM-01           INV-546         Kayla Muzquiz         20181219-0024         GEN-03, GEN-11, GEN-09, CLIM-01           INV-547         Celeste Rosales         20181219-0024         GEN-03, GEN-11, GEN-09, CLIM-01           INV-548         Patty Adams         20181219-0024         GEN-03, GEN-11, GEN-09, CLIM-01           INV-548         Patty Adams         20181219-0024         GEN-03, GEN-11, GEN-09, CLIM-01           INV-549         Lisa Parisi         20181219-0024         GEN-03, GEN-11, GEN-09, CLIM-01           INV-550         Susie Thompson         20181219-0024         GEN-03, GEN-11, GEN-09, CLIM-01           INV-551         Trinity Cobb         20181219-0024         GEN-03, GEN-11, GEN-09, CLIM-01           INV-552         Shelby Scarbrough         20181219-0024         GEN-03, GEN-11, GEN-09, CLIM-01           INV-553         Stewart Yaros         20181219-0024         GEN-03, GEN-11, GEN-09, CLIM-01           INV-554 <td>INV-540</td> <td>Debra Coleman</td> <td>20181219-0024</td> <td>GEN-03, GEN-11, GEN-09, CLIM-01</td>	INV-540	Debra Coleman	20181219-0024	GEN-03, GEN-11, GEN-09, CLIM-01
INV-543         Mary McDonald         20181219-0024         GEN-03, GEN-11, GEN-09, CLIM-01           INV-544         E Ingraham         20181219-0024         GEN-03, GEN-11, GEN-09, CLIM-01           INV-545         Cheryl Watson         20181219-0024         GEN-03, GEN-11, GEN-09, CLIM-01           INV-546         Kayla Muzquiz         20181219-0024         GEN-03, GEN-11, GEN-09, CLIM-01           INV-546         Kayla Muzquiz         20181219-0024         GEN-03, GEN-11, GEN-09, CLIM-01           INV-547         Celeste Rosales         20181219-0024         GEN-03, GEN-11, GEN-09, CLIM-01           INV-548         Patty Adams         20181219-0024         GEN-03, GEN-11, GEN-09, CLIM-01           INV-549         Lisa Parisi         20181219-0024         GEN-03, GEN-11, GEN-09, CLIM-01           INV-550         Susie Thompson         20181219-0024         GEN-03, GEN-11, GEN-09, CLIM-01           INV-551         Trinity Cobb         20181219-0024         GEN-03, GEN-11, GEN-09, CLIM-01           INV-552         Shelby Scarbrough         20181219-0024         GEN-03, GEN-11, GEN-09, CLIM-01           INV-553         Stewart Yaros         20181219-0024         GEN-03, GEN-11, GEN-09, CLIM-01           INV-555         Sari Albornoz         20181219-0024         GEN-03, GEN-11, GEN-09, CLIM-01           INV-555 </td <td>INV-541</td> <td>John Lethco</td> <td>20181219-0024</td> <td>GEN-03, GEN-11, GEN-09, CLIM-01</td>	INV-541	John Lethco	20181219-0024	GEN-03, GEN-11, GEN-09, CLIM-01
INV-544         E Ingraham         20181219-0024         GEN-03, GEN-11, GEN-09, CLIM-01           INV-545         Cheryl Watson         20181219-0024         GEN-03, GEN-11, GEN-09, CLIM-01           INV-546         Kayla Muzquiz         20181219-0024         GEN-03, GEN-11, GEN-09, CLIM-01           INV-547         Celeste Rosales         20181219-0024         GEN-03, GEN-11, GEN-09, CLIM-01           INV-548         Patty Adams         20181219-0024         GEN-03, GEN-11, GEN-09, CLIM-01           INV-549         Lisa Parisi         20181219-0024         GEN-03, GEN-11, GEN-09, CLIM-01           INV-550         Susie Thompson         20181219-0024         GEN-03, GEN-11, GEN-09, CLIM-01           INV-551         Trinity Cobb         20181219-0024         GEN-03, GEN-11, GEN-09, CLIM-01           INV-552         Shelby Scarbrough         20181219-0024         GEN-03, GEN-11, GEN-09, CLIM-01           INV-553         Stewart Yaros         20181219-0024         GEN-03, GEN-11, GEN-09, CLIM-01           INV-554         Lillian Nance         20181219-0024         GEN-03, GEN-11, GEN-09, CLIM-01           INV-555         Sari Albornoz         20181219-0024         GEN-03, GEN-11, GEN-09, CLIM-01           INV-556         Monique Mcintyre         20181219-0025         GEN-03, GEN-11, GEN-09, CLIM-01           INV-55	INV-542	Marilyn Endres	20181219-0024	GEN-03, GEN-11, GEN-09, CLIM-01
INV-545         Cheryl Watson         20181219-0024         GEN-08, GEN-03, GEN-11, GEN-09, CLIM-01           INV-546         Kayla Muzquiz         20181219-0024         GEN-03, GEN-11, GEN-09, CLIM-01           INV-547         Celeste Rosales         20181219-0024         GEN-03, GEN-11, GEN-09, CLIM-01           INV-548         Patty Adams         20181219-0024         GEN-03, GEN-11, GEN-09, CLIM-01           INV-549         Lisa Parisi         20181219-0024         GEN-03, GEN-11, GEN-09, CLIM-01           INV-550         Susie Thompson         20181219-0024         GEN-03, GEN-11, GEN-09, CLIM-01           INV-551         Trinity Cobb         20181219-0024         GEN-03, GEN-11, GEN-09, CLIM-01           INV-552         Shelby Scarbrough         20181219-0024         GEN-03, GEN-11, GEN-09, CLIM-01           INV-553         Stewart Yaros         20181219-0024         GEN-03, GEN-11, GEN-09, CLIM-01           INV-554         Lillian Nance         20181219-0024         GEN-03, GEN-11, GEN-09, CLIM-01           INV-555         Sari Albornoz         20181219-0024         GEN-03, GEN-11, GEN-09, CLIM-01           INV-556         Monique Meintyre         20181219-0024         GEN-03, GEN-11, GEN-09, CLIM-01           INV-557         Susan Daugherty         20181219-0025         GEN-03, GEN-11, GEN-09, CLIM-01	INV-543	Mary McDonald	20181219-0024	GEN-03, GEN-11, GEN-09, CLIM-01
INV-546Kayla Muzquiz20181219-0024GEN-03, GEN-11, GEN-09, CLIM-01INV-547Celeste Rosales20181219-0024GEN-03, GEN-11, GEN-09, CLIM-01INV-548Patty Adams20181219-0024GEN-03, GEN-11, GEN-09, CLIM-01INV-549Lisa Parisi20181219-0024GEN-03, GEN-11, GEN-09, CLIM-01INV-550Susie Thompson20181219-0024GEN-03, GEN-11, GEN-09, CLIM-01INV-551Trinity Cobb20181219-0024GEN-03, GEN-11, GEN-09, CLIM-01INV-552Shelby Scarbrough20181219-0024GEN-03, GEN-11, GEN-09, CLIM-01INV-553Stewart Yaros20181219-0024GEN-03, GEN-11, GEN-09, CLIM-01INV-554Lillian Nance20181219-0024GEN-03, GEN-11, GEN-09, CLIM-01INV-555Sari Albornoz20181219-0024GEN-03, GEN-11, GEN-09, CLIM-01INV-556Monique Mcintyre20181219-0025GEN-03, GEN-11, GEN-09, CLIM-01INV-557Susan Daugherty20181219-0025GEN-03, GEN-11, GEN-09, CLIM-01INV-558Ginger Himelright20181219-0025GEN-03, GEN-11, GEN-09, CLIM-01	INV-544	E Ingraham	20181219-0024	GEN-03, GEN-11, GEN-09, CLIM-01
INV-547Celeste Rosales20181219-0024GEN-03, GEN-11, GEN-09, CLIM-01INV-548Patty Adams20181219-0024GEN-03, GEN-11, GEN-09, CLIM-01INV-549Lisa Parisi20181219-0024GEN-03, GEN-11, GEN-09, CLIM-01INV-550Susie Thompson20181219-0024GEN-03, GEN-11, GEN-09, CLIM-01INV-551Trinity Cobb20181219-0024GEN-03, GEN-11, GEN-09, CLIM-01INV-552Shelby Scarbrough20181219-0024GEN-03, GEN-11, GEN-09, CLIM-01INV-553Stewart Yaros20181219-0024GEN-03, GEN-11, GEN-09, CLIM-01INV-554Lillian Nance20181219-0024GEN-03, GEN-11, GEN-09, CLIM-01INV-555Sari Albornoz20181219-0024GEN-03, GEN-11, GEN-09, CLIM-01INV-556Monique Mcintyre20181219-0025GEN-03, GEN-11, GEN-09, CLIM-01INV-557Susan Daugherty20181219-0025GEN-03, GEN-11, GEN-09, CLIM-01INV-558Ginger Himelright20181219-0025GEN-03, GEN-11, GEN-09, CLIM-01	INV-545	Cheryl Watson	20181219-0024	GEN-08, GEN-03, GEN-11, GEN-09, CLIM-01
INV-548Patty Adams20181219-0024GEN-03, GEN-11, GEN-09, CLIM-01INV-549Lisa Parisi20181219-0024GEN-03, GEN-11, GEN-09, CLIM-01INV-550Susie Thompson20181219-0024GEN-03, GEN-11, GEN-09, CLIM-01INV-551Trinity Cobb20181219-0024GEN-03, GEN-11, GEN-09, CLIM-01INV-552Shelby Scarbrough20181219-0024GEN-03, GEN-11, GEN-09, CLIM-01INV-553Stewart Yaros20181219-0024GEN-03, GEN-11, GEN-09, CLIM-01INV-554Lillian Nance20181219-0024GEN-03, GEN-11, GEN-09, CLIM-01INV-555Sari Albornoz20181219-0024GEN-03, GEN-11, GEN-09, CLIM-01INV-556Monique Mcintyre20181219-0025GEN-03, GEN-11, GEN-09, CLIM-01INV-557Susan Daugherty20181219-0025GEN-03, GEN-11, GEN-09, CLIM-01INV-558Ginger Himelright20181219-0025GEN-03, GEN-11, GEN-09, CLIM-01	INV-546	Kayla Muzquiz	20181219-0024	GEN-03, GEN-11, GEN-09, CLIM-01
INV-549Lisa Parisi20181219-0024GEN-03, GEN-11, GEN-09, CLIM-01INV-550Susie Thompson20181219-0024GEN-03, GEN-11, GEN-09, CLIM-01INV-551Trinity Cobb20181219-0024GEN-03, GEN-11, GEN-09, CLIM-01INV-552Shelby Scarbrough20181219-0024GEN-03, GEN-11, GEN-09, CLIM-01INV-553Stewart Yaros20181219-0024GEN-03, GEN-11, GEN-09, CLIM-01INV-554Lillian Nance20181219-0024GEN-03, GEN-11, GEN-09, CLIM-01INV-555Sari Albornoz20181219-0024GEN-03, GEN-11, GEN-09, CLIM-01INV-556Monique Mcintyre20181219-0025GEN-03, GEN-11, GEN-09, CLIM-01INV-557Susan Daugherty20181219-0025GEN-03, GEN-11, GEN-09, CLIM-01INV-558Ginger Himelright20181219-0025GEN-03, GEN-11, GEN-09, CLIM-01	INV-547	Celeste Rosales	20181219-0024	GEN-03, GEN-11, GEN-09, CLIM-01
INV-550Susie Thompson20181219-0024GEN-03, GEN-11, GEN-09, CLIM-01INV-551Trinity Cobb20181219-0024GEN-03, GEN-11, GEN-09, CLIM-01INV-552Shelby Scarbrough20181219-0024GEN-03, GEN-11, GEN-09, CLIM-01INV-553Stewart Yaros20181219-0024GEN-03, GEN-11, GEN-09, CLIM-01INV-554Lillian Nance20181219-0024GEN-03, GEN-11, GEN-09, CLIM-01INV-555Sari Albornoz20181219-0024GEN-03, GEN-11, GEN-09, CLIM-01INV-556Monique Mcintyre20181219-0025GEN-03, GEN-11, GEN-09, CLIM-01INV-557Susan Daugherty20181219-0025GEN-03, GEN-11, GEN-09, CLIM-01INV-558Ginger Himelright20181219-0025GEN-03, GEN-11, GEN-09, CLIM-01	INV-548	Patty Adams	20181219-0024	GEN-03, GEN-11, GEN-09, CLIM-01
INV-551         Trinity Cobb         20181219-0024         GEN-03, GEN-11, GEN-09, CLIM-01           INV-552         Shelby Scarbrough         20181219-0024         GEN-03, GEN-11, GEN-09, CLIM-01           INV-553         Stewart Yaros         20181219-0024         GEN-03, GEN-11, GEN-09, CLIM-01           INV-554         Lillian Nance         20181219-0024         GEN-03, GEN-11, GEN-09, CLIM-01           INV-555         Sari Albornoz         20181219-0024         GEN-03, GEN-11, GEN-09, CLIM-01           INV-556         Monique Mcintyre         20181219-0025         GEN-03, GEN-11, GEN-09, CLIM-01           INV-557         Susan Daugherty         20181219-0025         GEN-03, GEN-11, GEN-09, CLIM-01           INV-558         Ginger Himelright         20181219-0025         GEN-03, GEN-11, GEN-09, CLIM-01	INV-549	Lisa Parisi	20181219-0024	GEN-03, GEN-11, GEN-09, CLIM-01
INV-552         Shelby Scarbrough         20181219-0024         GEN-03, GEN-11, GEN-09, CLIM-01           INV-553         Stewart Yaros         20181219-0024         GEN-03, GEN-11, GEN-09, CLIM-01           INV-554         Lillian Nance         20181219-0024         GEN-03, GEN-11, GEN-09, CLIM-01           INV-555         Sari Albornoz         20181219-0024         GEN-03, GEN-11, GEN-09, CLIM-01           INV-556         Monique Mcintyre         20181219-0025         GEN-03, GEN-11, GEN-09, CLIM-01           INV-557         Susan Daugherty         20181219-0025         GEN-03, GEN-11, GEN-09, CLIM-01           INV-558         Ginger Himelright         20181219-0025         GEN-03, GEN-11, GEN-09, CLIM-01	INV-550	Susie Thompson	20181219-0024	GEN-03, GEN-11, GEN-09, CLIM-01
INV-553         Stewart Yaros         20181219-0024         GEN-03, GEN-11, GEN-09, CLIM-01           INV-554         Lillian Nance         20181219-0024         GEN-03, GEN-11, GEN-09, CLIM-01           INV-555         Sari Albornoz         20181219-0024         GEN-03, GEN-11, GEN-09, CLIM-01           INV-556         Monique Mcintyre         20181219-0025         GEN-03, GEN-11, GEN-09, CLIM-01           INV-557         Susan Daugherty         20181219-0025         GEN-03, GEN-11, GEN-09, CLIM-01           INV-558         Ginger Himelright         20181219-0025         GEN-03, GEN-11, GEN-09, CLIM-01	INV-551	Trinity Cobb	20181219-0024	GEN-03, GEN-11, GEN-09, CLIM-01
INV-554         Lillian Nance         20181219-0024         GEN-03, GEN-11, GEN-09, CLIM-01           INV-555         Sari Albornoz         20181219-0024         GEN-03, GEN-11, GEN-09, CLIM-01           INV-556         Monique Mcintyre         20181219-0025         GEN-03, GEN-11, GEN-09, CLIM-01           INV-557         Susan Daugherty         20181219-0025         GEN-03, GEN-11, GEN-09, CLIM-01           INV-558         Ginger Himelright         20181219-0025         GEN-03, GEN-11, GEN-09, CLIM-01	INV-552	Shelby Scarbrough	20181219-0024	GEN-03, GEN-11, GEN-09, CLIM-01
INV-555         Sari Albornoz         20181219-0024         GEN-03, GEN-11, GEN-09, CLIM-01           INV-556         Monique Mcintyre         20181219-0025         GEN-03, GEN-11, GEN-09, CLIM-01           INV-557         Susan Daugherty         20181219-0025         GEN-03, GEN-11, GEN-09, CLIM-01           INV-558         Ginger Himelright         20181219-0025         GEN-03, GEN-11, GEN-09, CLIM-01	INV-553	Stewart Yaros	20181219-0024	GEN-03, GEN-11, GEN-09, CLIM-01
INV-556         Monique Mcintyre         20181219-0025         GEN-03, GEN-11, GEN-09, CLIM-01           INV-557         Susan Daugherty         20181219-0025         GEN-03, GEN-11, GEN-09, CLIM-01           INV-558         Ginger Himelright         20181219-0025         GEN-03, GEN-11, GEN-09, CLIM-01	INV-554	Lillian Nance	20181219-0024	GEN-03, GEN-11, GEN-09, CLIM-01
INV-557         Susan Daugherty         20181219-0025         GEN-03, GEN-11, GEN-09, CLIM-01           INV-558         Ginger Himelright         20181219-0025         GEN-03, GEN-11, GEN-09, CLIM-01	INV-555	Sari Albornoz	20181219-0024	GEN-03, GEN-11, GEN-09, CLIM-01
INV-558         Ginger Himelright         20181219-0025         GEN-03, GEN-11, GEN-09, CLIM-01	INV-556	Monique Mcintyre	20181219-0025	GEN-03, GEN-11, GEN-09, CLIM-01
	INV-557	Susan Daugherty	20181219-0025	GEN-03, GEN-11, GEN-09, CLIM-01
INV-559         Tilsa Muldoon         20181219-0025         GEN-03, GEN-11, GEN-09, CLIM-01	INV-558	Ginger Himelright	20181219-0025	GEN-03, GEN-11, GEN-09, CLIM-01
	INV-559	Tilsa Muldoon	20181219-0025	GEN-03, GEN-11, GEN-09, CLIM-01

INV-560         Shelby Srickland         20181219-0025         CULT-01, GEN-03, GEN-11, GEN-09, CLIM-01           INV-561         Jason Vandever         20181219-0025         GEN-03, GEN-11, GEN-09, CLIM-01           INV-563         William Okain         20181219-0025         GEN-03, GEN-11, GEN-09, CLIM-01           INV-563         William Okain         20181219-0025         GEN-03, GEN-11, GEN-09, CLIM-01           INV-564         Jose Choquehuanca         20181219-0025         GEN-03, GEN-11, GEN-09, CLIM-01           INV-565         Adricums Inglis         20181219-0025         GEN-03, GEN-11, GEN-09, CLIM-01           INV-566         Miroslava Sacnz         20181219-0025         GEN-03, GEN-11, GEN-09, CLIM-01           INV-567         Diam Trudeau         20181219-0025         GEN-03, GEN-11, GEN-09, CLIM-01           INV-568         Autum Gonzalez         20181219-0025         GEN-03, GEN-11, GEN-09, CLIM-01           INV-570         Lacy Harmon         20181219-0025         GEN-03, GEN-11, GEN-09, CLIM-01           INV-571         John Boriack         20181219-0025         GEN-03, GEN-11, GEN-09, CLIM-01           INV-573         Sandy Simmons         20181219-0025         GEN-03, GEN-11, GEN-09, CLIM-01           INV-574         Nathan Stanfield         20181219-0025         GEN-03, GEN-11, GEN-09, CLIM-01	Letter Code	<b>Commenter Name/Affiliation</b>	Accession Number	Comment Code(s)
INV-562         Linda Ramos         20181219-0025         GEN-08, GEN-03, GEN-11, GEN-09, CLIM-01           INV-563         William Okain         20181219-0025         GEN-03, GEN-11, GEN-09, CLIM-01           INV-564         Jose Choquehuanca         20181219-0025         GEN-03, GEN-11, GEN-09, CLIM-01           INV-566         Miroslava Saenz         20181219-0025         GEN-03, GEN-11, GEN-09, CLIM-01           INV-566         Miroslava Saenz         20181219-0025         GEN-03, GEN-11, GEN-09, CLIM-01           INV-566         Autumn Gonzalez         20181219-0025         GEN-03, GEN-11, GEN-09, CLIM-01           INV-567         Diame Trudeau         20181219-0025         GEN-03, GEN-11, GEN-09, CLIM-01           INV-568         Autumn Gonzalez         20181219-0025         GEN-03, GEN-11, GEN-09, CLIM-01           INV-570         Lacy Harmon         20181219-0025         GEN-03, GEN-11, GEN-09, CLIM-01           INV-571         John Boriack         20181219-0025         GEN-03, GEN-11, GEN-09, CLIM-01           INV-573         Sandy Simmons         20181219-0025         GEN-03, GEN-11, GEN-09, CLIM-01           INV-574         Nathan Stanfield         20181219-0025         GEN-03, GEN-11, GEN-09, CLIM-01           INV-576         Carol Keinking         20181219-0025         GEN-03, GEN-11, GEN-09, CLIM-01	INV-560	Shelby Strickland	20181219-0025	CULT-01, GEN-03, GEN-11, GEN-09, CLIM-01
INV-563         William Okain         20181219-0025         GEN-03, GEN-11, GEN-09, CLIM-01           INV-564         Jose Choquehuanca         20181219-0025         GEN-03, GEN-11, GEN-09, CLIM-01           INV-565         Adrienne Inglis         20181219-0025         GEN-03, GEN-11, GEN-09, CLIM-01           INV-566         Miroslava Saenz         20181219-0025         GEN-03, GEN-11, GEN-09, CLIM-01           INV-567         Diane Trudeau         20181219-0025         GEN-03, GEN-11, GEN-09, CLIM-01           INV-568         Auturnn Conzalez         20181219-0025         GEN-03, GEN-11, GEN-09, CLIM-01           INV-570         Lacy Harmon         20181219-0025         GEN-03, GEN-11, GEN-09, CLIM-01           INV-571         John Boriack         20181219-0025         GEN-03, GEN-11, GEN-09, CLIM-01           INV-573         Sandy Simmons         20181219-0025         GEN-03, GEN-11, GEN-09, CLIM-01           INV-574         Mari Wilson         20181219-0025         GEN-03, GEN-11, GEN-09, CLIM-01           INV-575         Carlot Reinking         20181219-0025         GEN-03, GEN-11, GEN-09, CLIM-01           INV-576         Acogen Actiniking         20181219-0025         GEN-03, GEN-11, GEN-09, CLIM-01           INV-576         Carlot Reinking         20181219-0025         GEN-03, GEN-11, GEN-09, CLIM-01	INV-561	Jason Vandever	20181219-0025	GEN-08, GEN-03, GEN-11, GEN-09, CLIM-01
INV-564         Jose Choquehuanca         20181219-0025         GEN-03, GEN-11, GEN-09, CLIM-01           INV-565         Adrienne Inglis         20181219-0025         GEN-03, GEN-11, GEN-09, CLIM-01           INV-566         Miroslava Saenz         20181219-0025         GEN-03, GEN-11, GEN-09, CLIM-01           INV-566         June         20181219-0025         GEN-03, GEN-11, GEN-09, CLIM-01           INV-568         Autumn Gonzalez         20181219-0025         GEN-03, GEN-11, GEN-09, CLIM-01           INV-569         John Boriack         20181219-0025         GEN-03, GEN-11, GEN-09, CLIM-01           INV-570         Lucy Harmon         20181219-0025         GEN-03, GEN-11, GEN-09, CLIM-01           INV-571         John Boriack         20181219-0025         GEN-03, GEN-11, GEN-09, CLIM-01           INV-573         Sandy Simmons         20181219-0025         GEN-03, GEN-11, GEN-09, CLIM-01           INV-574         Nathan Stanfield         20181219-0025         GEN-03, GEN-11, GEN-09, CLIM-01           INV-576         Carol Reinking         20181219-0025         GEN-03, GEN-11, GEN-09, CLIM-01           INV-578         Rose Slatouski         20181219-0025         GEN-03, GEN-11, GEN-09, CLIM-01           INV-578         Rose Slatouski         20181219-0025         GEN-03, GEN-11, GEN-09, CLIM-01           INV-5	INV-562	Linda Ramos	20181219-0025	GEN-08, GEN-03, GEN-11, GEN-09, CLIM-01
INV-565         Adrienne Inglis         20181219-0025         GEN-03, GEN-11, GEN-09, CLIM-01           INV-566         Miroslava Saenz         20181219-0025         GEN-03, GEN-11, GEN-09, CLIM-01           INV-567         Diane Trudeau         20181219-0025         GEN-03, GEN-11, GEN-09, CLIM-01           INV-568         Autumn Gonzalez         20181219-0025         GEN-03, GEN-11, GEN-09, CLIM-01           INV-570         Lucy Harmon         20181219-0025         GEN-03, GEN-11, GEN-09, CLIM-01           INV-571         John Boriack         20181219-0025         GEN-03, GEN-11, GEN-09, CLIM-01           INV-572         Mari Wilson         20181219-0025         GEN-03, GEN-11, GEN-09, CLIM-01           INV-574         Nathan Stanfield         20181219-0025         GEN-03, GEN-11, GEN-09, CLIM-01           INV-574         Nathan Stanfield         20181219-0025         GEN-03, GEN-11, GEN-09, CLIM-01           INV-575         Christine Smith         20181219-0025         GEN-03, GEN-11, GEN-09, CLIM-01           INV-576         Carol Reinking         20181219-0025         GEN-03, GEN-11, GEN-09, CLIM-01           INV-577         Dog Wood         20181219-0025         GEN-03, GEN-11, GEN-09, CLIM-01           INV-578         Rose Slatouski         20181219-0025         GEN-03, GEN-11, GEN-09, CLIM-01           IN	INV-563	William Okain	20181219-0025	GEN-03, GEN-11, GEN-09, CLIM-01
INV-566         Miroslava Saenz         20181219-0025         GEN-03, GEN-11, GEN-09, CLIM-01           INV-567         Diane Trudeau         20181219-0025         GEN-03, GEN-11, GEN-09, CLIM-01           INV-568         Autumn Gonzalez         20181219-0025         GEN-03, GEN-11, GEN-09, CLIM-01           INV-569         John Boriack         20181219-0025         GEN-03, GEN-11, GEN-09, CLIM-01           INV-570         Lucy Harmon         20181219-0025         GEN-03, GEN-11, GEN-09, CLIM-01           INV-571         John Boriack         20181219-0025         GEN-03, GEN-11, GEN-09, CLIM-01           INV-572         Mari Wilson         20181219-0025         GEN-03, GEN-11, GEN-09, CLIM-01           INV-573         Sandy Simmons         20181219-0025         GEN-03, GEN-11, GEN-09, CLIM-01           INV-574         Nathan Stanfield         20181219-0025         GEN-03, GEN-11, GEN-09, CLIM-01           INV-575         Christine Smith         20181219-0025         GEN-03, GEN-11, GEN-09, CLIM-01           INV-576         Carol Reinking         20181219-0025         GEN-03, GEN-11, GEN-09, CLIM-01           INV-579         Blanca Sanchez-Navarro         20181219-0025         GEN-03, GEN-11, GEN-09, CLIM-01           INV-580         Chris Clark         20181219-0025         GEN-03, GEN-11, GEN-09, CLIM-01           <	INV-564	Jose Choquehuanca	20181219-0025	GEN-03, GEN-11, GEN-09, CLIM-01
INV-567         Diane Trudeau         20181219-0025         GEN-03, GEN-11, GEN-09, CLIM-01           INV-568         Autum Gonzalez         20181219-0025         GEN-03, GEN-11, GEN-09, CLIM-01           INV-569         John Boriack         20181219-0025         GEN-03, GEN-11, GEN-09, CLIM-01           INV-570         Lucy Harmon         20181219-0025         GEN-03, GEN-11, GEN-09, CLIM-01           INV-571         John Boriack         20181219-0025         GEN-03, GEN-11, GEN-09, CLIM-01           INV-572         Mari Wilson         20181219-0025         GEN-03, GEN-11, GEN-09, CLIM-01           INV-573         Sandy Simmons         20181219-0025         GEN-03, GEN-11, GEN-09, CLIM-01           INV-574         Nathan Stanfield         20181219-0025         GEN-03, GEN-11, GEN-09, CLIM-01           INV-575         Christine Smith         20181219-0025         GEN-03, GEN-11, GEN-09, CLIM-01           INV-576         Carol Reinking         20181219-0025         GEN-03, GEN-11, GEN-09, CLIM-01           INV-577         Dog Wood         20181219-0025         GEN-03, GEN-11, GEN-09, CLIM-01           INV-578         Rose Slatouski         20181219-0025         GEN-03, GEN-11, GEN-09, CLIM-01           INV-579         Blanca Sanchez-Navarro         20181219-0025         GEN-03, GEN-11, GEN-09, CLIM-01           IN	INV-565	Adrienne Inglis	20181219-0025	GEN-03, GEN-11, GEN-09, CLIM-01
INV-568         Autumn Gonzalez         20181219-0025         GEN-03, GEN-11, GEN-09, CLIM-01           INV-569         John Boriack         20181219-0025         GEN-03, GEN-11, GEN-09, CLIM-01           INV-570         Lucy Harmon         20181219-0025         GEN-03, GEN-11, GEN-09, CLIM-01           INV-571         John Boriack         20181219-0025         GEN-03, GEN-11, GEN-09, CLIM-01           INV-572         Mari Wilson         20181219-0025         GEN-03, GEN-11, GEN-09, CLIM-01           INV-573         Sandy Simmons         20181219-0025         GEN-03, GEN-11, GEN-09, CLIM-01           INV-574         Nathan Stanfield         20181219-0025         GEN-03, GEN-11, GEN-09, CLIM-01           INV-575         Christine Smith         20181219-0025         GEN-03, GEN-11, GEN-09, CLIM-01           INV-576         Carol Reinking         20181219-0025         GEN-03, GEN-11, GEN-09, CLIM-01           INV-577         Dog Wood         20181219-0025         GEN-03, GEN-11, GEN-09, CLIM-01           INV-578         Rose Slatouski         20181219-0025         GEN-03, GEN-11, GEN-09, CLIM-01           INV-580         Chris Clark         20181219-0025         GEN-03, GEN-11, GEN-09, CLIM-01           INV-581         Alfred Davila         20181219-0025         GEN-03, GEN-11, GEN-09, CLIM-01           INV-582	INV-566	Miroslava Saenz	20181219-0025	GEN-03, GEN-11, GEN-09, CLIM-01
INV-569         John Boriack         20181219-0025         GEN-03, GEN-11, GEN-09, CLIM-01           INV-570         Lucy Harmon         20181219-0025         GEN-03, GEN-11, GEN-09, CLIM-01           INV-571         John Boriack         20181219-0025         GEN-03, GEN-11, GEN-09, CLIM-01           INV-572         Mari Wilson         20181219-0025         GEN-03, GEN-11, GEN-09, CLIM-01           INV-573         Sandy Simmons         20181219-0025         GEN-03, GEN-11, GEN-09, CLIM-01           INV-574         Nathan Stanfield         20181219-0025         GEN-03, GEN-11, GEN-09, CLIM-01           INV-575         Christine Smith         20181219-0025         GEN-03, GEN-11, GEN-09, CLIM-01           INV-576         Carol Reinking         20181219-0025         GEN-03, GEN-11, GEN-09, CLIM-01           INV-577         Dog Wood         20181219-0025         GEN-03, GEN-11, GEN-09, CLIM-01           INV-577         Dog Wood         20181219-0025         GEN-03, GEN-11, GEN-09, CLIM-01           INV-578         Rose Slatouski         20181219-0025         GEN-03, GEN-11, GEN-09, CLIM-01           INV-580         Chris Clark         20181219-0025         GEN-03, GEN-11, GEN-09, CLIM-01           INV-581         Alfred Davila         20181219-0025         GEN-03, GEN-11, GEN-09, CLIM-01           INV-582	INV-567	Diane Trudeau	20181219-0025	GEN-03, GEN-11, GEN-09, CLIM-01
INV-570         Lucy Harmon         20181219-0025         GEN-03, GEN-11, GEN-09, CLIM-01           INV-571         John Boriack         20181219-0025         GEN-03, GEN-11, GEN-09, CLIM-01           INV-572         Mari Wilson         20181219-0025         GEN-03, GEN-11, GEN-09, CLIM-01           INV-573         Sandy Simmons         20181219-0025         GEN-03, GEN-11, GEN-09, CLIM-01           INV-574         Nathan Stanfield         20181219-0025         GEN-03, GEN-11, GEN-09, CLIM-01           INV-575         Christine Smith         20181219-0025         GEN-03, GEN-11, GEN-09, CLIM-01           INV-576         Carol Reinking         20181219-0025         GEN-03, GEN-11, GEN-09, CLIM-01           INV-577         Dog Wood         20181219-0025         GEN-03, GEN-11, GEN-09, CLIM-01           INV-578         Rose Slatouski         20181219-0025         GEN-03, GEN-11, GEN-09, CLIM-01           INV-579         Blanca Sanchez-Navarro         20181219-0025         GEN-03, GEN-11, GEN-09, CLIM-01           INV-580         Chris Clark         20181219-0025         GEN-03, GEN-11, GEN-09, CLIM-01           INV-581         Alfred Davila         20181219-0026         GEN-03, GEN-11, GEN-09, CLIM-01           INV-582         Emily Garza         20181219-0026         GEN-03, GEN-11, GEN-09, CLIM-01           INV-58	INV-568	Autumn Gonzalez	20181219-0025	GEN-03, GEN-11, GEN-09, CLIM-01
INV-571         John Boriack         20181219-0025         GEN-03, GEN-11, GEN-09, CLIM-01           INV-572         Mari Wilson         20181219-0025         GEN-03, GEN-11, GEN-09, CLIM-01           INV-573         Sandy Simmons         20181219-0025         GEN-03, GEN-11, GEN-09, CLIM-01           INV-574         Nathan Stanfield         20181219-0025         GEN-03, GEN-11, GEN-09, CLIM-01           INV-575         Christine Smith         20181219-0025         GEN-03, GEN-11, GEN-09, CLIM-01           INV-576         Carol Reinking         20181219-0025         GEN-03, GEN-11, GEN-09, CLIM-01           INV-576         Carol Reinking         20181219-0025         GEN-03, GEN-11, GEN-09, CLIM-01           INV-577         Dog Wood         20181219-0025         GEN-03, GEN-11, GEN-09, CLIM-01           INV-578         Rose Slatouski         20181219-0025         GEN-03, GEN-11, GEN-09, CLIM-01           INV-580         Chris Clark         20181219-0025         GEN-03, GEN-11, GEN-09, CLIM-01           INV-581         Alfred Davila         20181219-0025         GEN-03, GEN-11, GEN-09, CLIM-01           INV-582         Emily Garza         20181219-0026         GEN-03, GEN-11, GEN-09, CLIM-01           INV-584         Clara Boyer         20181219-0026         GEN-03, GEN-11, GEN-09, CLIM-01           INV-585	INV-569	John Boriack	20181219-0025	GEN-03, GEN-11, GEN-09, CLIM-01
INV-572         Mari Wilson         20181219-0025         GEN-03, GEN-11, GEN-09, CLIM-01           INV-573         Sandy Simmons         20181219-0025         GEN-03, GEN-11, GEN-09, CLIM-01           INV-574         Nathan Stanfield         20181219-0025         GEN-03, GEN-11, GEN-09, CLIM-01           INV-575         Christine Smith         20181219-0025         GEN-03, GEN-11, GEN-09, CLIM-01           INV-576         Carol Reinking         20181219-0025         GEN-03, GEN-11, GEN-09, CLIM-01           INV-577         Dog Wood         20181219-0025         GEN-03, GEN-11, GEN-09, CLIM-01           INV-578         Rose Slatouski         20181219-0025         GEN-03, GEN-11, GEN-09, CLIM-01           INV-579         Blanca Sanchez-Navarro         20181219-0025         GEN-03, GEN-11, GEN-09, CLIM-01           INV-579         Blanca Sanchez-Navarro         20181219-0025         GEN-03, GEN-11, GEN-09, CLIM-01           INV-580         Chris Clark         20181219-0025         GEN-03, GEN-11, GEN-09, CLIM-01           INV-581         Alfred Davila         20181219-0025         GEN-03, GEN-11, GEN-09, CLIM-01           INV-582         Emily Garza         20181219-0026         GEN-03, GEN-11, GEN-09, CLIM-01           INV-584         Clara Boyer         20181219-0026         GEN-03, GEN-11, GEN-09, CLIM-01	INV-570	Lucy Harmon	20181219-0025	GEN-03, GEN-11, GEN-09, CLIM-01
INV-573         Sandy Simmons         20181219-0025         GEN-03, GEN-11, GEN-09, CLIM-01           INV-574         Nathan Stanfield         20181219-0025         GEN-03, GEN-11, GEN-09, CLIM-01           INV-575         Christine Smith         20181219-0025         GEN-03, GEN-11, GEN-09, CLIM-01           INV-576         Carol Reinking         20181219-0025         GEN-03, GEN-11, GEN-09, CLIM-01           INV-577         Dog Wood         20181219-0025         GEN-03, GEN-11, GEN-09, CLIM-01           INV-578         Rose Slatouski         20181219-0025         GEN-03, GEN-11, GEN-09, CLIM-01           INV-579         Blanca Sanchez-Navarro         20181219-0025         GEN-03, GEN-11, GEN-09, CLIM-01           INV-580         Chris Clark         20181219-0025         GEN-03, GEN-11, GEN-09, CLIM-01           INV-580         Chris Clark         20181219-0025         GEN-03, GEN-11, GEN-09, CLIM-01           INV-581         Alfred Davila         20181219-0025         GEN-03, GEN-11, GEN-09, CLIM-01           INV-582         Emily Garza         20181219-0026         GEN-03, GEN-11, GEN-09, CLIM-01           INV-584         Clara Boyer         20181219-0026         GEN-03, GEN-11, GEN-09, CLIM-01           INV-585         Julia Landress         20181219-0026         GEN-03, GEN-11, GEN-09, CLIM-01           INV-	INV-571	John Boriack	20181219-0025	GEN-03, GEN-11, GEN-09, CLIM-01
INV-574         Nathan Stanfield         20181219-0025         GEN-03, GEN-11, GEN-09, CLIM-01           INV-575         Christine Smith         20181219-0025         GEN-03, GEN-11, GEN-09, CLIM-01           INV-576         Carol Reinking         20181219-0025         GEN-03, GEN-11, GEN-09, CLIM-01           INV-577         Dog Wood         20181219-0025         GEN-03, GEN-11, GEN-09, CLIM-01           INV-578         Rose Slatouski         20181219-0025         GEN-03, GEN-11, GEN-09, CLIM-01           INV-579         Blanca Sanchez-Navarro         20181219-0025         GEN-03, GEN-11, GEN-09, CLIM-01           INV-580         Chris Clark         20181219-0025         GEN-03, GEN-11, GEN-09, CLIM-01           INV-581         Alfred Davila         20181219-0025         GEN-03, GEN-11, GEN-09, CLIM-01           INV-582         Emily Garza         20181219-0025         GEN-03, GEN-11, GEN-09, CLIM-01           INV-583         Xylia Garcia         20181219-0026         GEN-03, GEN-11, GEN-09, CLIM-01           INV-584         Clara Boyer         20181219-0026         GEN-03, GEN-11, GEN-09, CLIM-01           INV-585         Julia Landress         20181219-0026         GEN-03, GEN-11, GEN-09, CLIM-01           INV-586         Robin Hanson         20181219-0026         GEN-03, GEN-11, GEN-09, CLIM-01           INV-	INV-572	Mari Wilson	20181219-0025	GEN-03, GEN-11, GEN-09, CLIM-01
INV-575         Christine Smith         20181219-0025         GEN-03, GEN-11, GEN-09, CLIM-01           INV-576         Carol Reinking         20181219-0025         GEN-03, GEN-11, GEN-09, CLIM-01           INV-577         Dog Wood         20181219-0025         GEN-03, GEN-11, GEN-09, CLIM-01           INV-578         Rose Slatouski         20181219-0025         GEN-03, GEN-11, GEN-09, CLIM-01           INV-579         Blanca Sanchez-Navarro         20181219-0025         GEN-03, GEN-11, GEN-09, CLIM-01           INV-580         Chris Clark         20181219-0025         GEN-03, GEN-11, GEN-09, CLIM-01           INV-581         Alfred Davila         20181219-0025         GEN-03, GEN-11, GEN-09, CLIM-01           INV-582         Emily Garza         20181219-0026         GEN-03, GEN-11, GEN-09, CLIM-01           INV-582         Emily Garza         20181219-0026         GEN-03, GEN-11, GEN-09, CLIM-01           INV-584         Clara Boyer         20181219-0026         GEN-03, GEN-11, GEN-09, CLIM-01           INV-585         Julia Landress         20181219-0026         GEN-03, GEN-11, GEN-09, CLIM-01           INV-586         Robin Hanson         20181219-0026         GEN-03, GEN-11, GEN-09, CLIM-01           INV-587         Lee Hutchings         20181219-0026         GEN-03, GEN-11, GEN-09, CLIM-01           INV-588<	INV-573	Sandy Simmons	20181219-0025	GEN-03, GEN-11, GEN-09, CLIM-01
INV-576         Carol Reinking         20181219-0025         GEN-03, GEN-11, GEN-09, CLIM-01           INV-577         Dog Wood         20181219-0025         GEN-03, GEN-11, GEN-09, CLIM-01           INV-578         Rose Slatouski         20181219-0025         GEN-03, GEN-11, GEN-09, CLIM-01           INV-579         Blanca Sanchez-Navarro         20181219-0025         GEN-03, GEN-11, GEN-09, CLIM-01           INV-580         Chris Clark         20181219-0025         GEN-03, GEN-11, GEN-09, CLIM-01           INV-581         Alfred Davila         20181219-0025         GEN-03, GEN-11, GEN-09, CLIM-01           INV-582         Emily Garza         20181219-0026         GEN-03, GEN-11, GEN-09, CLIM-01           INV-584         Clara Boyer         20181219-0026         GEN-03, GEN-11, GEN-09, CLIM-01           INV-584         Clara Boyer         20181219-0026         GEN-03, GEN-11, GEN-09, CLIM-01           INV-585         Julia Landress         20181219-0026         GEN-03, GEN-11, GEN-09, CLIM-01           INV-586         Robin Hanson         20181219-0026         GEN-03, GEN-11, GEN-09, CLIM-01           INV-587         Lee Hutchings         20181219-0026         GEN-03, GEN-11, GEN-09, CLIM-01           INV-588         Linda Cox         20181219-0026         GEN-03, GEN-11, GEN-09, CLIM-01           INV-589	INV-574	Nathan Stanfield	20181219-0025	GEN-03, GEN-11, GEN-09, CLIM-01
INV-577         Dog Wood         20181219-0025         GEN-03, GEN-11, GEN-09, CLIM-01           INV-578         Rose Slatouski         20181219-0025         GEN-03, GEN-11, GEN-09, CLIM-01           INV-579         Blanca Sanchez-Navarro         20181219-0025         GEN-03, GEN-11, GEN-09, CLIM-01           INV-579         Blanca Sanchez-Navarro         20181219-0025         GEN-03, GEN-11, GEN-09, CLIM-01           INV-580         Chris Clark         20181219-0025         GEN-03, GEN-11, GEN-09, CLIM-01           INV-581         Alfred Davila         20181219-0025         GEN-03, GEN-11, GEN-09, CLIM-01           INV-582         Emily Garza         20181219-0026         GEN-03, GEN-11, GEN-09, CLIM-01           INV-583         Xylia Garcia         20181219-0026         GEN-03, GEN-11, GEN-09, CLIM-01           INV-584         Clara Boyer         20181219-0026         GEN-03, GEN-11, GEN-09, CLIM-01           INV-585         Julia Landress         20181219-0026         GEN-03, GEN-11, GEN-09, CLIM-01           INV-586         Robin Hanson         20181219-0026         GEN-03, GEN-11, GEN-09, CLIM-01           INV-587         Lee Hutchings         20181219-0026         GEN-03, GEN-11, GEN-09, CLIM-01           INV-588         Linda Cox         20181219-0026         GEN-03, GEN-11, GEN-09, CLIM-01           INV-5	INV-575	Christine Smith	20181219-0025	GEN-03, GEN-11, GEN-09, CLIM-01
INV-578         Rose Slatouski         20181219-0025         GEN-03, GEN-11, GEN-09, CLIM-01           INV-579         Blanca Sanchez-Navarro         20181219-0025         GEN-03, GEN-11, GEN-09, CLIM-01           INV-580         Chris Clark         20181219-0025         GEN-03, GEN-11, GEN-09, CLIM-01           INV-581         Alfred Davila         20181219-0025         GEN-03, GEN-11, GEN-09, CLIM-01           INV-582         Emily Garza         20181219-0026         GEN-03, GEN-11, GEN-09, CLIM-01           INV-583         Xylia Garcia         20181219-0026         GEN-03, GEN-11, GEN-09, CLIM-01           INV-584         Clara Boyer         20181219-0026         GEN-03, GEN-11, GEN-09, CLIM-01           INV-584         Clara Boyer         20181219-0026         GEN-03, GEN-11, GEN-09, CLIM-01           INV-585         Julia Landress         20181219-0026         GEN-03, GEN-11, GEN-09, CLIM-01           INV-586         Robin Hanson         20181219-0026         GEN-03, GEN-11, GEN-09, CLIM-01           INV-587         Lee Hutchings         20181219-0026         GEN-03, GEN-11, GEN-09, CLIM-01           INV-588         Linda Cox         20181219-0026         GEN-03, GEN-11, GEN-09, CLIM-01           INV-589         Mark Goodman         20181219-0026         GEN-03, GEN-11, GEN-09, CLIM-01           INV-590	INV-576	Carol Reinking	20181219-0025	GEN-03, GEN-11, GEN-09, CLIM-01
INV-579Blanca Sanchez-Navarro20181219-0025GEN-03, GEN-11, GEN-09, CLIM-01INV-580Chris Clark20181219-0025GEN-03, GEN-11, GEN-09, CLIM-01INV-581Alfred Davila20181219-0025GEN-03, GEN-11, GEN-09, CLIM-01INV-582Emily Garza20181219-0026GEN-03, GEN-11, GEN-09, CLIM-01INV-583Xylia Garcia20181219-0026GEN-03, GEN-11, GEN-09, CLIM-01INV-584Clara Boyer20181219-0026GEN-03, GEN-11, GEN-09, CLIM-01INV-585Julia Landress20181219-0026GEN-03, GEN-11, GEN-09, CLIM-01INV-586Robin Hanson20181219-0026GEN-03, GEN-11, GEN-09, CLIM-01INV-587Lee Hutchings20181219-0026GEN-03, GEN-11, GEN-09, CLIM-01INV-588Linda Cox20181219-0026GEN-03, GEN-11, GEN-09, CLIM-01INV-589Mark Goodman20181219-0026GEN-03, GEN-11, GEN-09, CLIM-01INV-590Karen Norton20181219-0026GEN-03, GEN-11, GEN-09, CLIM-01INV-591John Lewis20181219-0026GEN-03, GEN-11, GEN-09, CLIM-01	INV-577	Dog Wood	20181219-0025	GEN-03, GEN-11, GEN-09, CLIM-01
INV-580         Chris Clark         20181219-0025         GEN-03, GEN-11, GEN-09, CLIM-01           INV-581         Alfred Davila         20181219-0025         GEN-03, GEN-11, GEN-09, CLIM-01           INV-582         Emily Garza         20181219-0026         GEN-03, GEN-11, GEN-09, CLIM-01           INV-583         Xylia Garcia         20181219-0026         GEN-03, GEN-11, GEN-09, CLIM-01           INV-584         Clara Boyer         20181219-0026         GEN-03, GEN-11, GEN-09, CLIM-01           INV-585         Julia Landress         20181219-0026         GEN-03, GEN-11, GEN-09, CLIM-01           INV-586         Robin Hanson         20181219-0026         GEN-03, GEN-11, GEN-09, CLIM-01           INV-587         Lee Hutchings         20181219-0026         GEN-03, GEN-11, GEN-09, CLIM-01           INV-588         Linda Cox         20181219-0026         GEN-03, GEN-11, GEN-09, CLIM-01           INV-589         Mark Goodman         20181219-0026         GEN-03, GEN-11, GEN-09, CLIM-01           INV-590         Karen Norton         20181219-0026         GEN-03, GEN-11, GEN-09, CLIM-01           INV-591         John Lewis         20181219-0026         GEN-03, GEN-11, GEN-09, CLIM-01	INV-578	Rose Slatouski	20181219-0025	GEN-03, GEN-11, GEN-09, CLIM-01
INV-581         Alfred Davila         20181219-0025         GEN-03, GEN-11, GEN-09, CLIM-01           INV-582         Emily Garza         20181219-0026         GEN-03, GEN-11, GEN-09, CLIM-01           INV-583         Xylia Garcia         20181219-0026         GEN-03, GEN-11, GEN-09, CLIM-01           INV-584         Clara Boyer         20181219-0026         GEN-03, GEN-11, GEN-09, CLIM-01           INV-585         Julia Landress         20181219-0026         GEN-03, GEN-11, GEN-09, CLIM-01           INV-586         Robin Hanson         20181219-0026         GEN-03, GEN-11, GEN-09, CLIM-01           INV-587         Lee Hutchings         20181219-0026         GEN-03, GEN-11, GEN-09, CLIM-01           INV-588         Linda Cox         20181219-0026         GEN-03, GEN-11, GEN-09, CLIM-01           INV-589         Mark Goodman         20181219-0026         GEN-03, GEN-11, GEN-09, CLIM-01           INV-590         Karen Norton         20181219-0026         GEN-03, GEN-11, GEN-09, CLIM-01           INV-591         John Lewis         20181219-0026         GEN-03, GEN-11, GEN-09, CLIM-01	INV-579	Blanca Sanchez-Navarro	20181219-0025	GEN-03, GEN-11, GEN-09, CLIM-01
INV-582Emily Garza20181219-0026GEN-03, GEN-11, GEN-09, CLIM-01INV-583Xylia Garcia20181219-0026GEN-03, GEN-11, GEN-09, CLIM-01INV-584Clara Boyer20181219-0026GEN-03, GEN-11, GEN-09, CLIM-01INV-585Julia Landress20181219-0026GEN-03, GEN-11, GEN-09, CLIM-01INV-586Robin Hanson20181219-0026GEN-03, GEN-11, GEN-09, CLIM-01INV-587Lee Hutchings20181219-0026GEN-03, GEN-11, GEN-09, CLIM-01INV-588Linda Cox20181219-0026GEN-03, GEN-11, GEN-09, CLIM-01INV-589Mark Goodman20181219-0026GEN-03, GEN-11, GEN-09, CLIM-01INV-590Karen Norton20181219-0026GEN-03, GEN-11, GEN-09, CLIM-01INV-591John Lewis20181219-0026GEN-03, GEN-11, GEN-09, CLIM-01	INV-580	Chris Clark	20181219-0025	GEN-03, GEN-11, GEN-09, CLIM-01
INV-583Xylia Garcia20181219-0026GEN-03, GEN-11, GEN-09, CLIM-01INV-584Clara Boyer20181219-0026GEN-03, GEN-11, GEN-09, CLIM-01INV-585Julia Landress20181219-0026GEN-03, GEN-11, GEN-09, CLIM-01INV-586Robin Hanson20181219-0026GEN-03, GEN-11, GEN-09, CLIM-01INV-587Lee Hutchings20181219-0026GEN-03, GEN-11, GEN-09, CLIM-01INV-588Linda Cox20181219-0026GEN-03, GEN-11, GEN-09, CLIM-01INV-589Mark Goodman20181219-0026GEN-03, GEN-11, GEN-09, CLIM-01INV-590Karen Norton20181219-0026GEN-03, GEN-11, GEN-09, CLIM-01INV-591John Lewis20181219-0026GEN-03, GEN-11, GEN-09, CLIM-01	INV-581	Alfred Davila	20181219-0025	GEN-03, GEN-11, GEN-09, CLIM-01
INV-584Clara Boyer20181219-0026GEN-03, GEN-11, GEN-09, CLIM-01INV-585Julia Landress20181219-0026GEN-03, GEN-11, GEN-09, CLIM-01INV-586Robin Hanson20181219-0026GEN-03, GEN-11, GEN-09, CLIM-01INV-587Lee Hutchings20181219-0026GEN-03, GEN-11, GEN-09, CLIM-01INV-588Linda Cox20181219-0026GEN-03, GEN-11, GEN-09, CLIM-01INV-589Mark Goodman20181219-0026GEN-03, GEN-11, GEN-09, CLIM-01INV-590Karen Norton20181219-0026GEN-03, GEN-11, GEN-09, CLIM-01INV-591John Lewis20181219-0026GEN-03, GEN-11, GEN-09, CLIM-01	INV-582	Emily Garza	20181219-0026	GEN-03, GEN-11, GEN-09, CLIM-01
INV-585         Julia Landress         20181219-0026         GEN-03, GEN-11, GEN-09, CLIM-01           INV-586         Robin Hanson         20181219-0026         GEN-03, GEN-11, GEN-09, CLIM-01           INV-587         Lee Hutchings         20181219-0026         GEN-03, GEN-11, GEN-09, CLIM-01           INV-588         Linda Cox         20181219-0026         GEN-03, GEN-11, GEN-09, CLIM-01           INV-589         Mark Goodman         20181219-0026         GEN-03, GEN-11, GEN-09, CLIM-01           INV-590         Karen Norton         20181219-0026         GEN-03, GEN-11, GEN-09, CLIM-01           INV-591         John Lewis         20181219-0026         GEN-03, GEN-11, GEN-09, CLIM-01	INV-583	Xylia Garcia	20181219-0026	GEN-03, GEN-11, GEN-09, CLIM-01
INV-586         Robin Hanson         20181219-0026         GEN-03, GEN-11, GEN-09, CLIM-01           INV-587         Lee Hutchings         20181219-0026         GEN-03, GEN-11, GEN-09, CLIM-01           INV-588         Linda Cox         20181219-0026         GEN-03, GEN-11, GEN-09, CLIM-01           INV-589         Mark Goodman         20181219-0026         GEN-03, GEN-11, GEN-09, CLIM-01           INV-590         Karen Norton         20181219-0026         GEN-03, GEN-11, GEN-09, CLIM-01           INV-591         John Lewis         20181219-0026         GEN-03, GEN-11, GEN-09, CLIM-01	INV-584	Clara Boyer	20181219-0026	GEN-03, GEN-11, GEN-09, CLIM-01
INV-587         Lee Hutchings         20181219-0026         GEN-03, GEN-11, GEN-09, CLIM-01           INV-588         Linda Cox         20181219-0026         GEN-03, GEN-11, GEN-09, CLIM-01           INV-589         Mark Goodman         20181219-0026         GEN-03, GEN-11, GEN-09, CLIM-01           INV-590         Karen Norton         20181219-0026         GEN-03, GEN-11, GEN-09, CLIM-01           INV-591         John Lewis         20181219-0026         GEN-03, GEN-11, GEN-09, CLIM-01	INV-585	Julia Landress	20181219-0026	GEN-03, GEN-11, GEN-09, CLIM-01
INV-588         Linda Cox         20181219-0026         GEN-03, GEN-11, GEN-09, CLIM-01           INV-589         Mark Goodman         20181219-0026         GEN-03, GEN-11, GEN-09, CLIM-01           INV-590         Karen Norton         20181219-0026         GEN-03, GEN-11, GEN-09, CLIM-01           INV-591         John Lewis         20181219-0026         GEN-03, GEN-11, GEN-09, CLIM-01	INV-586	Robin Hanson	20181219-0026	GEN-03, GEN-11, GEN-09, CLIM-01
INV-589         Mark Goodman         20181219-0026         GEN-03, GEN-11, GEN-09, CLIM-01           INV-590         Karen Norton         20181219-0026         GEN-03, GEN-11, GEN-09, CLIM-01           INV-591         John Lewis         20181219-0026         GEN-03, GEN-11, GEN-09, CLIM-01	INV-587	Lee Hutchings	20181219-0026	GEN-03, GEN-11, GEN-09, CLIM-01
INV-590         Karen Norton         20181219-0026         GEN-03, GEN-11, GEN-09, CLIM-01           INV-591         John Lewis         20181219-0026         GEN-03, GEN-11, GEN-09, CLIM-01	INV-588	Linda Cox	20181219-0026	GEN-03, GEN-11, GEN-09, CLIM-01
INV-591         John Lewis         20181219-0026         GEN-03, GEN-11, GEN-09, CLIM-01	INV-589	Mark Goodman	20181219-0026	GEN-03, GEN-11, GEN-09, CLIM-01
	INV-590	Karen Norton	20181219-0026	GEN-03, GEN-11, GEN-09, CLIM-01
INV-592         Mauri Williams         20181219-0026         GEN-03, GEN-11, GEN-09, CLIM-01	INV-591	John Lewis	20181219-0026	GEN-03, GEN-11, GEN-09, CLIM-01
	INV-592	Mauri Williams	20181219-0026	GEN-03, GEN-11, GEN-09, CLIM-01

Letter Code	<b>Commenter Name/Affiliation</b>	Accession Number	Comment Code(s)
INV-593	Susana Dunlap	20181219-0026	GEN-03, GEN-11, GEN-09, CLIM-01
INV-594	Tracey Kunkler	20181219-0026	GEN-08, GEN-03, GEN-11, GEN-09, CLIM-01
INV-595	Susan Nichols	20181219-0026	GEN-03, GEN-11, GEN-09, CLIM-01
INV-596	Tia Bostater	20181219-0026	GEN-03, GEN-11, GEN-09, CLIM-01
INV-597	Christian Richer	20181219-0026	GEN-08, GEN-03, GEN-11, GEN-09, CLIM-01
INV-598	Matt Lykken	20181219-0026	GEN-03, GEN-11, GEN-09, CLIM-01
INV-599	Carol Box	20181219-0026	GEN-03, GEN-11, GEN-09, CLIM-01
INV-600	Dan Harrison	20181219-0026	GEN-03, GEN-11, GEN-09, CLIM-01
INV-601	Bea Bee	20181219-0026	GEN-03, GEN-11, GEN-09, CLIM-01
INV-602	Pete Inman	20181219-0026	GEN-03, GEN-11, GEN-09, CLIM-01
INV-603	Al Plata	20181219-0026	GEN-03, GEN-11, GEN-09, CLIM-01
INV-604	Susan Ellis	20181219-0026	GEN-03, GEN-11, GEN-09, CLIM-01
INV-605	Becky Wharton	20181219-0026	GEN-03, GEN-11, GEN-09, CLIM-01
INV-606	Diana L Montejano	20181219-0026	GEN-03, GEN-11, GEN-09, CLIM-01
INV-607	Susan Waskey	20181219-0026	GEN-03, GEN-11, GEN-09, CLIM-01
INV-608	Terry Burns	20181219-0027	GEN-03, GEN-11, GEN-09, CLIM-01
INV-609	Carolyn Nieland	20181219-0027	GEN-03, GEN-11, GEN-09, CLIM-01
INV-610	Thomas Nieland	20181219-0027	GEN-03, GEN-11, GEN-09, CLIM-01
INV-611	Audrey Colombe	20181219-0027	GEN-03, GEN-11, GEN-09, CLIM-01
INV-612	Mary Timmons	20181219-0027	GEN-03, GEN-11, GEN-09, CLIM-01
INV-613	Kim Riggins	20181219-0027	GEN-03, GEN-11, GEN-09, CLIM-01
INV-614	K McGaughy	20181219-0027	GEN-03, GEN-11, GEN-09, CLIM-01
INV-615	Claudia Herrera	20181219-0027	GEN-03, GEN-11, GEN-09, CLIM-01
INV-616	Barbara Campbell	20181219-0027	GEN-08, GEN-03, GEN-11, GEN-09, CLIM-01
INV-617	Kate Bremer	20181219-0027	GEN-03, GEN-11, GEN-09, CLIM-01
INV-618	Michael Russell	20181219-0027	GEN-08, GEN-03, GEN-11, GEN-09, CLIM-01
INV-619	Lannie Tucker	20181219-0027	GEN-08, GEN-03, GEN-11, GEN-09, CLIM-01
INV-620	Jennifer Golden	20181219-0027	GEN-03, GEN-11, GEN-09, CLIM-01
INV-621	Kirk & Xochitl Jackson	20181219-0027	GEN-03, GEN-11, GEN-09, CLIM-01
INV-622	Michelle Rutan	20181219-0027	GEN-03, GEN-11, GEN-09, CLIM-01
INV-623	Tracy Musgrove	20181219-0027	GEN-03, GEN-11, GEN-09, CLIM-01
INV-624	Andrea Maxwell	20181219-0027	GEN-03, GEN-11, GEN-09, CLIM-01
INV-625	Khy Chapman	20181219-0027	GEN-14, GEN-03, GEN-11, GEN-09, CLIM-01

INV-626         John Wilson         20181219-0027         GEN-03, GEN-11, GEN-09, CLIM-01           INV-627         Brian Abernathy         20181219-0027         GEN-03, GEN-11, GEN-09, CLIM-01           INV-629         Teresa Iovino         20181219-0027         GEN-03, GEN-11, GEN-09, CLIM-01           INV-630         Linda Schubert         20181219-0027         GEN-03, GEN-11, GEN-09, CLIM-01           INV-631         Karen Browning         20181219-0027         GEN-03, GEN-11, GEN-09, CLIM-01           INV-632         Miguel Hernandez         20181219-0027         GEN-03, GEN-11, GEN-09, CLIM-01           INV-633         Laura Mordecai         20181219-0027         GEN-03, GEN-11, GEN-09, CLIM-01           INV-634         Thomas Garcia         20181219-0028         GEN-03, GEN-11, GEN-09, CLIM-01           INV-634         Thomas Garcia         20181219-0028         GEN-03, GEN-11, GEN-09, CLIM-01           INV-635         Rikey Walberg         20181219-0028         GEN-03, GEN-11, GEN-09, CLIM-01           INV-636         John Adler         20181219-0028         GEN-03, GEN-11, GEN-09, CLIM-01           INV-637         Teresa Summerlin         20181219-0028         GEN-03, GEN-11, GEN-09, CLIM-01           INV-648         Karen Phillips         20181219-0028         GEN-03, GEN-11, GEN-09, CLIM-01           I	Letter Code	<b>Commenter Name/Affiliation</b>	Accession Number	Comment Code(s)
INV-628         Gumecindo Villanueva         20181219-0027         GEN-03, GEN-11, GEN-09, CLIM-01           INV-629         Teresa Iovino         20181219-0027         GEN-03, GEN-11, GEN-09, CLIM-01           INV-630         Linda Schubert         20181219-0027         GEN-03, GEN-11, GEN-09, CLIM-01           INV-631         Karen Browning         20181219-0027         GEN-03, GEN-11, GEN-09, CLIM-01           INV-632         Miguel Hernandez         20181219-0027         GEN-03, GEN-11, GEN-09, CLIM-01           INV-633         Laura Mordecai         20181219-0028         GEN-11, GEN-09, CLIM-01           INV-634         Thomas Garcia         20181219-0028         GEN-03, GEN-11, GEN-09, CLIM-01           INV-634         Thomas Garcia         20181219-0028         GEN-03, GEN-11, GEN-09, CLIM-01           INV-634         Tohnakler         20181219-0028         GEN-03, GEN-11, GEN-09, CLIM-01           INV-635         Rate Phillips         20181219-0028         GEN-03, GEN-11, GEN-09, CLIM-01           INV-635         Karen Phillips         20181219-0028         GEN-03, GEN-11, GEN-09, CLIM-01           INV-640         Sarah Berner         20181219-0028         GEN-03, GEN-11, GEN-09, CLIM-01           INV-641         Shirley Sharapa         20181219-0028         GEN-03, GEN-11, GEN-09, CLIM-01           INV-6	INV-626	John Wilson	20181219-0027	GEN-03, GEN-11, GEN-09, CLIM-01
INV-629         Teresa lovino         20181219-0027         GEN-03, GEN-11, GEN-09, CLIM-01           INV-630         Linda Schubert         20181219-0027         GEN-03, GEN-11, GEN-09, CLIM-01           INV-631         Karen Browning         20181219-0027         GEN-03, GEN-11, GEN-09, CLIM-01           INV-631         Miguel Hernandez         20181219-0027         GEN-03, GEN-11, GEN-09, CLIM-01           INV-633         Laura Mordecai         20181219-0027         GEN-03, GEN-11, GEN-09, CLIM-01           INV-634         Thomas Garcia         20181219-0028         GEN-03, GEN-11, GEN-09, CLIM-01           INV-635         Riely Walberg         20181219-0028         GEN-03, GEN-11, GEN-09, CLIM-01           INV-635         John Adler         20181219-0028         GEN-03, GEN-11, GEN-09, CLIM-01           INV-636         John Adler         20181219-0028         GEN-03, GEN-11, GEN-09, CLIM-01           INV-637         Teresa Summerlin         20181219-0028         GEN-03, GEN-11, GEN-09, CLIM-01           INV-648         Antoinette Freeman         20181219-0028         GEN-03, GEN-11, GEN-09, CLIM-01           INV-640         Sarah Berner         20181219-0028         GEN-03, GEN-11, GEN-09, CLIM-01           INV-644         Mirband & Susie Way         20181219-0028         GEN-03, GEN-11, GEN-09, CLIM-01	INV-627	Brian Abernathy	20181219-0027	GEN-03, GEN-11, GEN-09, CLIM-01
INV-630         Linda Schubert         20181219-0027         GEN-03, GEN-11, GEN-09, CLIM-01           INV-631         Karen Browning         20181219-0027         GEN-03, GEN-11, GEN-09, CLIM-01           INV-632         Miguel Hernandez         20181219-0027         GEN-03, GEN-11, GEN-09, CLIM-01           INV-633         Laura Mordecai         20181219-0027         GEN-03, GEN-11, GEN-09, CLIM-01           INV-634         Thomas Garcia         20181219-0028         GEN-03, GEN-11, GEN-09, CLIM-01           INV-635         Riley Walberg         20181219-0028         GEN-03, GEN-11, GEN-09, CLIM-01           INV-636         John Adler         20181219-0028         GEN-03, GEN-11, GEN-09, CLIM-01           INV-636         John Adler         20181219-0028         GEN-03, GEN-11, GEN-09, CLIM-01           INV-637         Tereas Summertin         20181219-0028         GEN-03, GEN-11, GEN-09, CLIM-01           INV-640         Sarah Berner         20181219-0028         GEN-03, GEN-11, GEN-09, CLIM-01           INV-641         Shriey Slampa         20181219-0028         GEN-03, GEN-11, GEN-09, CLIM-01           INV-642         Michael & Susie Way         20181219-0028         GEN-03, GEN-11, GEN-09, CLIM-01           INV-644         Teresa Pietersen         20181219-0028         GEN-03, GEN-11, GEN-09, CLIM-01           <	INV-628	Gumecindo Villanueva	20181219-0027	GEN-03, GEN-11, GEN-09, CLIM-01
INV-631         Karen Browning         20181219-0027         GEN-08, GEN-03, GEN-11, GEN-09, CLIM-01           INV-632         Miguel Hernandez         20181219-0027         GEN-03, GEN-11, GEN-09, CLIM-01           INV-633         Laura Mordecai         20181219-0027         GEN-03, GEN-11, GEN-09, CLIM-01           INV-634         Thomas Garcia         20181219-0028         GEN-03, GEN-11, GEN-09, CLIM-01           INV-635         Riley Walberg         20181219-0028         GEN-03, GEN-11, GEN-09, CLIM-01           INV-636         John Adler         20181219-0028         GEN-03, GEN-11, GEN-09, CLIM-01           INV-637         Tercsa Summerlin         20181219-0028         GEN-03, GEN-11, GEN-09, CLIM-01           INV-638         Antoinette Freeman         20181219-0028         GEN-03, GEN-11, GEN-09, CLIM-01           INV-640         Sarah Berner         20181219-0028         GEN-03, GEN-11, GEN-09, CLIM-01           INV-641         Susie Way         20181219-0028         GEN-03, GEN-11, GEN-09, CLIM-01           INV-644         Michael & Susie Way         20181219-0028         GEN-03, GEN-11, GEN-09, CLIM-01           INV-644         Tercsa Pietcrsen         20181219-0028         GEN-03, GEN-11, GEN-09, CLIM-01           INV-645         John-Michael Torres         20181219-0028         GEN-03, GEN-11, GEN-09, CLIM-01	INV-629	Teresa Iovino	20181219-0027	GEN-03, GEN-11, GEN-09, CLIM-01
INV-632         Miguel Hernandez         20181219-0027         GEN-03, GEN-11, GEN-09, CLIM-01           INV-633         Laura Mordecai         20181219-0027         GEN-03, GEN-11, GEN-09, CLIM-01           INV-634         Thomas Garcia         20181219-0028         GEN-03, GEN-11, GEN-09, CLIM-01           INV-635         Riley Walberg         20181219-0028         GEN-03, GEN-11, GEN-09, CLIM-01           INV-636         John Adler         20181219-0028         GEN-03, GEN-11, GEN-09, CLIM-01           INV-637         Teresa Summerlin         20181219-0028         GEN-03, GEN-11, GEN-09, CLIM-01           INV-638         Antoinette Freeman         20181219-0028         GEN-03, GEN-11, GEN-09, CLIM-01           INV-640         Sarah Berner         20181219-0028         GEN-03, GEN-11, GEN-09, CLIM-01           INV-641         Shirley Slampa         20181219-0028         GEN-03, GEN-11, GEN-09, CLIM-01           INV-641         Skaie Way         20181219-0028         GEN-03, GEN-11, GEN-09, CLIM-01           INV-644         Teresa Pietersen         20181219-0028         GEN-03, GEN-11, GEN-09, CLIM-01           INV-645         John-Michael Torres         20181219-0028         GEN-03, GEN-11, GEN-09, CLIM-01           INV-645         John-Michael Torres         20181219-0028         GEN-03, GEN-11, GEN-09, CLIM-01	INV-630	Linda Schubert	20181219-0027	GEN-03, GEN-11, GEN-09, CLIM-01
INV-633         Laura Mordecai         20181219-0027         GEN-03, GEN-11, GEN-09, CLIM-01           INV-634         Thomas Garcia         20181219-0028         GEN-03, GEN-11, GEN-09, CLIM-01           INV-635         Riley Walberg         20181219-0028         GEN-03, GEN-11, GEN-09, CLIM-01           INV-635         John Adler         20181219-0028         GEN-03, GEN-11, GEN-09, CLIM-01           INV-637         Teresa Summerlin         20181219-0028         GEN-03, GEN-11, GEN-09, CLIM-01           INV-638         Antoinette Freeman         20181219-0028         GEN-03, GEN-11, GEN-09, CLIM-01           INV-639         Karen Phillips         20181219-0028         GEN-03, GEN-11, GEN-09, CLIM-01           INV-640         Sarah Berner         20181219-0028         GEN-03, GEN-11, GEN-09, CLIM-01           INV-641         Shirley Slampa         20181219-0028         GEN-03, GEN-11, GEN-09, CLIM-01           INV-642         Michael & Susie Way         20181219-0028         GEN-03, GEN-11, GEN-09, CLIM-01           INV-644         Teresa Pietersen         20181219-0028         GEN-03, GEN-11, GEN-09, CLIM-01           INV-644         Teresa Pietersen         20181219-0028         GEN-03, GEN-11, GEN-09, CLIM-01           INV-645         John-Michael Torres         20181219-0028         GEN-03, GEN-11, GEN-09, CLIM-01	INV-631	Karen Browning	20181219-0027	GEN-08, GEN-03, GEN-11, GEN-09, CLIM-01
INV-634         Thomas Garcia         20181219-0028         GEN-03, GEN-11, GEN-09, CLIM-01           INV-635         Riley Walberg         20181219-0028         GEN-03, GEN-11, GEN-09, CLIM-01           INV-636         John Adler         20181219-0028         GEN-03, GEN-11, GEN-09, CLIM-01           INV-637         Teresa Summerlin         20181219-0028         GEN-03, GEN-11, GEN-09, CLIM-01           INV-638         Antoinette Freeman         20181219-0028         GEN-03, GEN-11, GEN-09, CLIM-01           INV-639         Karen Phillips         20181219-0028         GEN-03, GEN-11, GEN-09, CLIM-01           INV-640         Sarah Berner         20181219-0028         GEN-03, GEN-11, GEN-09, CLIM-01           INV-641         Shirley Slampa         20181219-0028         GEN-03, GEN-11, GEN-09, CLIM-01           INV-644         Michael & Susie Way         20181219-0028         GEN-03, GEN-11, GEN-09, CLIM-01           INV-644         Teresa Pietersen         20181219-0028         GEN-03, GEN-11, GEN-09, CLIM-01           INV-644         Teresa Pietersen         20181219-0028         GEN-03, GEN-11, GEN-09, CLIM-01           INV-645         John-Michael Torres         20181219-0028         GEN-03, GEN-11, GEN-09, CLIM-01           INV-645         John-Michael Torres         20181219-0028         GEN-03, GEN-11, GEN-09, CLIM-01	INV-632	Miguel Hernandez	20181219-0027	GEN-03, GEN-11, GEN-09, CLIM-01
INV-635         Riley Walberg         20181219-0028         GEN-03, GEN-11, GEN-09, CLIM-01           INV-636         John Adler         20181219-0028         GEN-03, GEN-11, GEN-09, CLIM-01           INV-637         Teresa Summerlin         20181219-0028         GEN-03, GEN-11, GEN-09, CLIM-01           INV-637         Teresa Summerlin         20181219-0028         GEN-03, GEN-11, GEN-09, CLIM-01           INV-638         Antoinette Freeman         20181219-0028         GEN-03, GEN-11, GEN-09, CLIM-01           INV-640         Sarah Berner         20181219-0028         GEN-03, GEN-11, GEN-09, CLIM-01           INV-641         Shirley Slampa         20181219-0028         GEN-03, GEN-11, GEN-09, CLIM-01           INV-642         Michael & Susie Way         20181219-0028         GEN-03, GEN-11, GEN-09, CLIM-01           INV-644         Teresa Pietersen         20181219-0028         GEN-03, GEN-11, GEN-09, CLIM-01           INV-645         John-Michael Torres         20181219-0028         GEN-03, GEN-11, GEN-09, CLIM-01           INV-645         John-Michael Torres         20181219-0028         GEN-03, GEN-11, GEN-09, CLIM-01           INV-646         Suzanne Herzing         20181219-0028         GEN-03, GEN-11, GEN-09, CLIM-01           INV-646         Suzanne Herzing         20181219-0028         GEN-03, GEN-11, GEN-09, CLIM-01 </td <td>INV-633</td> <td>Laura Mordecai</td> <td>20181219-0027</td> <td>GEN-03, GEN-11, GEN-09, CLIM-01</td>	INV-633	Laura Mordecai	20181219-0027	GEN-03, GEN-11, GEN-09, CLIM-01
INV-636         John Adler         20181219-0028         GEN-03, GEN-11, GEN-09, CLIM-01           INV-637         Teresa Summerlin         20181219-0028         GEN-03, GEN-11, GEN-09, CLIM-01           INV-638         Antoinette Freeman         20181219-0028         GEN-03, GEN-11, GEN-09, CLIM-01           INV-638         Karen Phillips         20181219-0028         GEN-03, GEN-11, GEN-09, CLIM-01           INV-640         Sarah Berner         20181219-0028         GEN-03, GEN-11, GEN-09, CLIM-01           INV-641         Shirley Slampa         20181219-0028         GEN-03, GEN-11, GEN-09, CLIM-01           INV-642         Michael & Susie Way         20181219-0028         GEN-03, GEN-11, GEN-09, CLIM-01           INV-643         Kathyrn Davidson         20181219-0028         GEN-03, GEN-11, GEN-09, CLIM-01           INV-644         Teresa Pietersen         20181219-0028         GEN-03, GEN-11, GEN-09, CLIM-01           INV-644         Teresa Pietersen         20181219-0028         GEN-03, GEN-11, GEN-09, CLIM-01           INV-645         John-Michael Torres         20181219-0028         GEN-03, GEN-11, GEN-09, CLIM-01           INV-645         John-Michael Torres         20181219-0028         GEN-03, GEN-11, GEN-09, CLIM-01           INV-646         Kuaneth Johnson         20181219-0028         GEN-03, GEN-11, GEN-09, CLIM-01	INV-634	Thomas Garcia	20181219-0028	GEN-03, GEN-11, GEN-09, CLIM-01
INV-637         Teresa Summerlin         20181219-0028         GEN-03, GEN-11, GEN-09, CLIM-01           INV-638         Antoinette Freeman         20181219-0028         GEN-03, GEN-11, GEN-09, CLIM-01           INV-639         Karen Phillips         20181219-0028         GEN-03, GEN-11, GEN-09, CLIM-01           INV-640         Sarah Berner         20181219-0028         GEN-03, GEN-11, GEN-09, CLIM-01           INV-641         Shirley Slampa         20181219-0028         GEN-03, GEN-11, GEN-09, CLIM-01           INV-642         Michael & Susie Way         20181219-0028         GEN-03, GEN-11, GEN-09, CLIM-01           INV-643         Kathyrn Davidson         20181219-0028         GEN-03, GEN-11, GEN-09, CLIM-01           INV-644         Teresa Pietersen         20181219-0028         GEN-03, GEN-11, GEN-09, CLIM-01           INV-644         Teresa Pietersen         20181219-0028         GEN-03, GEN-11, GEN-09, CLIM-01           INV-645         John-Michael Torres         20181219-0028         GEN-03, GEN-11, GEN-09, CLIM-01           INV-646         Suzanne Herzing         20181219-0028         GEN-03, GEN-11, GEN-09, CLIM-01           INV-646         Suzanne Herzing         20181219-0028         GEN-03, GEN-11, GEN-09, CLIM-01           INV-647         Kris Manley         20181219-0028         GEN-03, GEN-11, GEN-09, CLIM-01 <td>INV-635</td> <td>Riley Walberg</td> <td>20181219-0028</td> <td>GEN-03, GEN-11, GEN-09, CLIM-01</td>	INV-635	Riley Walberg	20181219-0028	GEN-03, GEN-11, GEN-09, CLIM-01
INV-638         Antoinette Freeman         20181219-0028         GEN-03, GEN-11, GEN-09, CLIM-01           INV-639         Karen Phillips         20181219-0028         GEN-03, GEN-11, GEN-09, CLIM-01           INV-640         Sarah Berner         20181219-0028         GEN-03, GEN-11, GEN-09, CLIM-01           INV-641         Shirley Slampa         20181219-0028         GEN-03, GEN-11, GEN-09, CLIM-01           INV-642         Michael & Susie Way         20181219-0028         GEN-03, GEN-11, GEN-09, CLIM-01           INV-643         Kathyrn Davidson         20181219-0028         GEN-03, GEN-11, GEN-09, CLIM-01           INV-644         Teresa Pietersen         20181219-0028         GEN-03, GEN-11, GEN-09, CLIM-01           INV-645         John-Michael Torres         20181219-0028         GEN-03, GEN-11, GEN-09, CLIM-01           INV-645         John-Michael Torres         20181219-0028         GEN-03, GEN-11, GEN-09, CLIM-01           INV-646         Suzanne Herzing         20181219-0028         GEN-03, GEN-11, GEN-09, CLIM-01           INV-647         Kris Manley         20181219-0028         GEN-03, GEN-11, GEN-09, CLIM-01           INV-648         Kenneth Johnson         20181219-0028         GEN-03, GEN-11, GEN-09, CLIM-01           INV-650         Lauren Ide         20181219-0028         GEN-03, GEN-11, GEN-09, CLIM-01	INV-636	John Adler	20181219-0028	GEN-03, GEN-11, GEN-09, CLIM-01
INV-639         Karen Phillips         20181219-0028         GEN-08, GEN-03, GEN-11, GEN-09, CLIM-01           INV-640         Sarah Berner         20181219-0028         GEN-03, GEN-11, GEN-09, CLIM-01           INV-641         Shirley Slampa         20181219-0028         GEN-03, GEN-11, GEN-09, CLIM-01           INV-642         Michael & Susie Way         20181219-0028         GEN-03, GEN-11, GEN-09, CLIM-01           INV-643         Kathyrn Davidson         20181219-0028         GEN-03, GEN-11, GEN-09, CLIM-01           INV-644         Teresa Pietersen         20181219-0028         GEN-03, GEN-11, GEN-09, CLIM-01           INV-644         Teresa Pietersen         20181219-0028         GEN-03, GEN-11, GEN-09, CLIM-01           INV-645         John-Michael Torres         20181219-0028         GEN-03, GEN-11, GEN-09, CLIM-01           INV-646         Suzanne Herzing         20181219-0028         GEN-03, GEN-11, GEN-09, CLIM-01           INV-647         Kris Manley         20181219-0028         GEN-03, GEN-11, GEN-09, CLIM-01           INV-648         Kenneth Johnson         20181219-0028         GEN-03, GEN-11, GEN-09, CLIM-01           INV-650         Lauren Ide         20181219-0028         GEN-03, GEN-11, GEN-09, CLIM-01           INV-651         Carla Harris         20181219-0028         GEN-03, GEN-11, GEN-09, CLIM-01	INV-637	Teresa Summerlin	20181219-0028	GEN-03, GEN-11, GEN-09, CLIM-01
INV-640         Sarah Berner         20181219-0028         GEN-03, GEN-11, GEN-09, CLIM-01           INV-641         Shirley Slampa         20181219-0028         GEN-03, GEN-11, GEN-09, CLIM-01           INV-642         Michael & Susie Way         20181219-0028         GEN-03, GEN-11, GEN-09, CLIM-01           INV-643         Kathyrn Davidson         20181219-0028         GEN-03, GEN-11, GEN-09, CLIM-01           INV-644         Teresa Pietersen         20181219-0028         GEN-03, GEN-11, GEN-09, CLIM-01           INV-645         John-Michael Torres         20181219-0028         GEN-03, GEN-11, GEN-09, CLIM-01           INV-646         Suzanne Herzing         20181219-0028         GEN-03, GEN-11, GEN-09, CLIM-01           INV-646         Suzanne Herzing         20181219-0028         GEN-03, GEN-11, GEN-09, CLIM-01           INV-647         Kris Manley         20181219-0028         GEN-03, GEN-11, GEN-09, CLIM-01           INV-648         Kenneth Johnson         20181219-0028         GEN-03, GEN-11, GEN-09, CLIM-01           INV-649         Martin Terry         20181219-0028         GEN-03, GEN-11, GEN-09, CLIM-01           INV-650         Lauren Ide         20181219-0028         GEN-03, GEN-11, GEN-09, CLIM-01           INV-651         Carla Harris         20181219-0028         GEN-03, GEN-11, GEN-09, CLIM-01	INV-638	Antoinette Freeman	20181219-0028	GEN-03, GEN-11, GEN-09, CLIM-01
INV-641         Shirley Slampa         20181219-0028         GEN-03, GEN-11, GEN-09, CLIM-01           INV-642         Michael & Susie Way         20181219-0028         GEN-03, GEN-11, GEN-09, CLIM-01           INV-643         Kathyrn Davidson         20181219-0028         GEN-03, GEN-11, GEN-09, CLIM-01           INV-644         Teresa Pietersen         20181219-0028         GEN-03, GEN-11, GEN-09, CLIM-01           INV-645         John-Michael Torres         20181219-0028         GEN-03, GEN-11, GEN-09, CLIM-01           INV-646         Suzanne Herzing         20181219-0028         GEN-03, GEN-11, GEN-09, CLIM-01           INV-646         Suzanne Herzing         20181219-0028         GEN-03, GEN-11, GEN-09, CLIM-01           INV-647         Kris Manley         20181219-0028         GEN-03, GEN-11, GEN-09, CLIM-01           INV-648         Kenneth Johnson         20181219-0028         GEN-03, GEN-11, GEN-09, CLIM-01           INV-649         Martin Terry         20181219-0028         GEN-03, GEN-11, GEN-09, CLIM-01           INV-650         Lauren Ide         20181219-0028         GEN-03, GEN-11, GEN-09, CLIM-01           INV-651         Carla Harris         20181219-0028         GEN-03, GEN-11, GEN-09, CLIM-01           INV-652         L Borgen         20181219-0028         GEN-03, GEN-11, GEN-09, CLIM-01	INV-639	Karen Phillips	20181219-0028	GEN-08, GEN-03, GEN-11, GEN-09, CLIM-01
INV-642         Michael & Susie Way         20181219-0028         GEN-03, GEN-11, GEN-09, CLIM-01           INV-643         Kathyrn Davidson         20181219-0028         GEN-03, GEN-11, GEN-09, CLIM-01           INV-644         Teresa Pietersen         20181219-0028         GEN-03, GEN-11, GEN-09, CLIM-01           INV-645         John-Michael Torres         20181219-0028         GEN-03, GEN-11, GEN-09, CLIM-01           INV-646         Suzanne Herzing         20181219-0028         GEN-03, GEN-11, GEN-09, CLIM-01           INV-647         Kris Manley         20181219-0028         GEN-03, GEN-11, GEN-09, CLIM-01           INV-648         Kenneth Johnson         20181219-0028         GEN-03, GEN-11, GEN-09, CLIM-01           INV-649         Martin Terry         20181219-0028         GEN-03, GEN-11, GEN-09, CLIM-01           INV-650         Lauren Ide         20181219-0028         GEN-03, GEN-11, GEN-09, CLIM-01           INV-651         Carla Harris         20181219-0028         GEN-03, GEN-11, GEN-09, CLIM-01           INV-652         L Borgen         20181219-0028         GEN-03, GEN-11, GEN-09, CLIM-01           INV-653         Michael Gray         20181219-0028         GEN-03, GEN-11, GEN-09, CLIM-01           INV-654         Cecile Burandt         20181219-0028         GEN-03, GEN-11, GEN-09, CLIM-01 <t< td=""><td>INV-640</td><td>Sarah Berner</td><td>20181219-0028</td><td>GEN-03, GEN-11, GEN-09, CLIM-01</td></t<>	INV-640	Sarah Berner	20181219-0028	GEN-03, GEN-11, GEN-09, CLIM-01
INV-643         Kathyrn Davidson         20181219-0028         GEN-03, GEN-11, GEN-09, CLIM-01           INV-644         Teresa Pietersen         20181219-0028         GEN-03, GEN-11, GEN-09, CLIM-01           INV-645         John-Michael Torres         20181219-0028         GEN-03, GEN-11, GEN-09, CLIM-01           INV-645         John-Michael Torres         20181219-0028         GEN-03, GEN-11, GEN-09, CLIM-01           INV-646         Suzanne Herzing         20181219-0028         GEN-03, GEN-11, GEN-09, CLIM-01           INV-647         Kris Manley         20181219-0028         GEN-03, GEN-11, GEN-09, CLIM-01           INV-648         Kenneth Johnson         20181219-0028         GEN-03, GEN-11, GEN-09, CLIM-01           INV-649         Martin Terry         20181219-0028         GEN-03, GEN-11, GEN-09, CLIM-01           INV-650         Lauren Ide         20181219-0028         GEN-03, GEN-11, GEN-09, CLIM-01           INV-651         Carla Harris         20181219-0028         GEN-03, GEN-11, GEN-09, CLIM-01           INV-652         L Borgen         20181219-0028         GEN-03, GEN-11, GEN-09, CLIM-01           INV-653         Michael Gray         20181219-0028         GEN-03, GEN-11, GEN-09, CLIM-01           INV-654         Cecile Burandt         20181219-0028         GEN-03, GEN-11, GEN-09, CLIM-01 <t< td=""><td>INV-641</td><td>Shirley Slampa</td><td>20181219-0028</td><td>GEN-03, GEN-11, GEN-09, CLIM-01</td></t<>	INV-641	Shirley Slampa	20181219-0028	GEN-03, GEN-11, GEN-09, CLIM-01
INV-644         Teresa Pietersen         20181219-0028         GEN-03, GEN-11, GEN-09, CLIM-01           INV-645         John-Michael Torres         20181219-0028         GEN-03, GEN-11, GEN-09, CLIM-01           INV-646         Suzanne Herzing         20181219-0028         GEN-03, GEN-11, GEN-09, CLIM-01           INV-647         Kris Manley         20181219-0028         GEN-03, GEN-11, GEN-09, CLIM-01           INV-648         Kenneth Johnson         20181219-0028         GEN-03, GEN-11, GEN-09, CLIM-01           INV-649         Martin Terry         20181219-0028         GEN-03, GEN-11, GEN-09, CLIM-01           INV-650         Lauren Ide         20181219-0028         GEN-03, GEN-11, GEN-09, CLIM-01           INV-651         Carla Harris         20181219-0028         GEN-03, GEN-11, GEN-09, CLIM-01           INV-652         L Borgen         20181219-0028         GEN-03, GEN-11, GEN-09, CLIM-01           INV-653         Michael Gray         20181219-0028         GEN-03, GEN-11, GEN-09, CLIM-01           INV-654         Cecile Burandt         20181219-0028         GEN-03, GEN-11, GEN-09, CLIM-01           INV-655         Sylvia Pena         20181219-0028         GEN-03, GEN-11, GEN-09, CLIM-01           INV-656         Katie Irani         20181219-0028         GEN-03, GEN-11, GEN-09, CLIM-01           INV-656 <td>INV-642</td> <td>Michael &amp; Susie Way</td> <td>20181219-0028</td> <td>GEN-03, GEN-11, GEN-09, CLIM-01</td>	INV-642	Michael & Susie Way	20181219-0028	GEN-03, GEN-11, GEN-09, CLIM-01
INV-645         John-Michael Torres         20181219-0028         GEN-03, GEN-11, GEN-09, CLIM-01           INV-646         Suzanne Herzing         20181219-0028         GEN-03, GEN-11, GEN-09, CLIM-01           INV-647         Kris Manley         20181219-0028         GEN-03, GEN-11, GEN-09, CLIM-01           INV-647         Kris Manley         20181219-0028         GEN-03, GEN-11, GEN-09, CLIM-01           INV-648         Kenneth Johnson         20181219-0028         GEN-03, GEN-11, GEN-09, CLIM-01           INV-649         Martin Terry         20181219-0028         GEN-03, GEN-11, GEN-09, CLIM-01           INV-650         Lauren Ide         20181219-0028         GEN-03, GEN-11, GEN-09, CLIM-01           INV-651         Carla Harris         20181219-0028         GEN-03, GEN-11, GEN-09, CLIM-01           INV-652         L Borgen         20181219-0028         GEN-03, GEN-11, GEN-09, CLIM-01           INV-653         Michael Gray         20181219-0028         GEN-03, GEN-11, GEN-09, CLIM-01           INV-654         Cecile Burandt         20181219-0028         GEN-03, GEN-11, GEN-09, CLIM-01           INV-655         Sylvia Pena         20181219-0028         GEN-03, GEN-11, GEN-09, CLIM-01           INV-655         Sylvia Pena         20181219-0028         GEN-03, GEN-11, GEN-09, CLIM-01           INV-656	INV-643	Kathyrn Davidson	20181219-0028	GEN-03, GEN-11, GEN-09, CLIM-01
INV-646         Suzanne Herzing         20181219-0028         GEN-03, GEN-11, GEN-09, CLIM-01           INV-647         Kris Manley         20181219-0028         GEN-03, GEN-11, GEN-09, CLIM-01           INV-648         Kenneth Johnson         20181219-0028         GEN-03, GEN-11, GEN-09, CLIM-01           INV-649         Martin Terry         20181219-0028         GEN-03, GEN-11, GEN-09, CLIM-01           INV-650         Lauren Ide         20181219-0028         GEN-03, GEN-11, GEN-09, CLIM-01           INV-651         Carla Harris         20181219-0028         GEN-03, GEN-11, GEN-09, CLIM-01           INV-652         L Borgen         20181219-0028         GEN-03, GEN-11, GEN-09, CLIM-01           INV-653         Michael Gray         20181219-0028         GEN-03, GEN-11, GEN-09, CLIM-01           INV-654         Cecile Burandt         20181219-0028         GEN-03, GEN-11, GEN-09, CLIM-01           INV-655         Sylvia Pena         20181219-0028         GEN-03, GEN-11, GEN-09, CLIM-01           INV-655         Sylvia Pena         20181219-0028         GEN-03, GEN-11, GEN-09, CLIM-01           INV-656         Katie Irani         20181219-0028         GEN-03, GEN-11, GEN-09, CLIM-01           INV-657         Paul Cardwell         20181219-0028         GEN-03, GEN-11, GEN-09, CLIM-01	INV-644	Teresa Pietersen	20181219-0028	GEN-03, GEN-11, GEN-09, CLIM-01
INV-647         Kris Manley         20181219-0028         GEN-03, GEN-11, GEN-09, CLIM-01           INV-648         Kenneth Johnson         20181219-0028         GEN-03, GEN-11, GEN-09, CLIM-01           INV-649         Martin Terry         20181219-0028         GEN-03, GEN-11, GEN-09, CLIM-01           INV-650         Lauren Ide         20181219-0028         GEN-03, GEN-11, GEN-09, CLIM-01           INV-651         Carla Harris         20181219-0028         GEN-03, GEN-11, GEN-09, CLIM-01           INV-652         L Borgen         20181219-0028         GEN-03, GEN-11, GEN-09, CLIM-01           INV-653         Michael Gray         20181219-0028         GEN-03, GEN-11, GEN-09, CLIM-01           INV-654         Cecile Burandt         20181219-0028         GEN-03, GEN-11, GEN-09, CLIM-01           INV-655         Sylvia Pena         20181219-0028         GEN-03, GEN-11, GEN-09, CLIM-01           INV-655         Sylvia Pena         20181219-0028         GEN-03, GEN-11, GEN-09, CLIM-01           INV-656         Katie Irani         20181219-0028         GEN-03, GEN-11, GEN-09, CLIM-01           INV-657         Paul Cardwell         20181219-0028         GEN-03, GEN-11, GEN-09, CLIM-01	INV-645	John-Michael Torres	20181219-0028	GEN-03, GEN-11, GEN-09, CLIM-01
INV-648Kenneth Johnson20181219-0028GEN-03, GEN-11, GEN-09, CLIM-01INV-649Martin Terry20181219-0028GEN-03, GEN-11, GEN-09, CLIM-01INV-650Lauren Ide20181219-0028GEN-03, GEN-11, GEN-09, CLIM-01INV-651Carla Harris20181219-0028GEN-03, GEN-11, GEN-09, CLIM-01INV-652L Borgen20181219-0028GEN-03, GEN-11, GEN-09, CLIM-01INV-653Michael Gray20181219-0028GEN-03, GEN-11, GEN-09, CLIM-01INV-654Cecile Burandt20181219-0028GEN-03, GEN-11, GEN-09, CLIM-01INV-655Sylvia Pena20181219-0028GEN-03, GEN-11, GEN-09, CLIM-01INV-656Katie Irani20181219-0028GEN-03, GEN-11, GEN-09, CLIM-01INV-657Paul Cardwell20181219-0028GEN-03, GEN-11, GEN-09, CLIM-01	INV-646	Suzanne Herzing	20181219-0028	GEN-03, GEN-11, GEN-09, CLIM-01
INV-649Martin Terry20181219-0028GEN-03, GEN-11, GEN-09, CLIM-01INV-650Lauren Ide20181219-0028GEN-03, GEN-11, GEN-09, CLIM-01INV-651Carla Harris20181219-0028GEN-03, GEN-11, GEN-09, CLIM-01INV-652L Borgen20181219-0028GEN-03, GEN-11, GEN-09, CLIM-01INV-653Michael Gray20181219-0028GEN-03, GEN-11, GEN-09, CLIM-01INV-654Cecile Burandt20181219-0028GEN-03, GEN-11, GEN-09, CLIM-01INV-655Sylvia Pena20181219-0028GEN-03, GEN-11, GEN-09, CLIM-01INV-656Katie Irani20181219-0028GEN-03, GEN-11, GEN-09, CLIM-01INV-657Paul Cardwell20181219-0028GEN-03, GEN-11, GEN-09, CLIM-01	INV-647	Kris Manley	20181219-0028	GEN-03, GEN-11, GEN-09, CLIM-01
INV-650         Lauren Ide         20181219-0028         GEN-03, GEN-11, GEN-09, CLIM-01           INV-651         Carla Harris         20181219-0028         GEN-03, GEN-11, GEN-09, CLIM-01           INV-652         L Borgen         20181219-0028         GEN-03, GEN-11, GEN-09, CLIM-01           INV-653         Michael Gray         20181219-0028         GEN-03, GEN-11, GEN-09, CLIM-01           INV-654         Cecile Burandt         20181219-0028         GEN-03, GEN-11, GEN-09, CLIM-01           INV-655         Sylvia Pena         20181219-0028         GEN-03, GEN-11, GEN-09, CLIM-01           INV-656         Katie Irani         20181219-0028         GEN-03, GEN-11, GEN-09, CLIM-01           INV-657         Paul Cardwell         20181219-0028         GEN-03, GEN-11, GEN-09, CLIM-01	INV-648	Kenneth Johnson	20181219-0028	GEN-03, GEN-11, GEN-09, CLIM-01
INV-651         Carla Harris         20181219-0028         GEN-03, GEN-11, GEN-09, CLIM-01           INV-652         L Borgen         20181219-0028         GEN-03, GEN-11, GEN-09, CLIM-01           INV-653         Michael Gray         20181219-0028         GEN-03, GEN-11, GEN-09, CLIM-01           INV-654         Cecile Burandt         20181219-0028         GEN-03, GEN-11, GEN-09, CLIM-01           INV-655         Sylvia Pena         20181219-0028         GEN-03, GEN-11, GEN-09, CLIM-01           INV-656         Katie Irani         20181219-0028         GEN-03, GEN-11, GEN-09, CLIM-01           INV-657         Paul Cardwell         20181219-0028         GEN-03, GEN-11, GEN-09, CLIM-01	INV-649	Martin Terry	20181219-0028	GEN-03, GEN-11, GEN-09, CLIM-01
INV-652         L Borgen         20181219-0028         GEN-03, GEN-11, GEN-09, CLIM-01           INV-653         Michael Gray         20181219-0028         GEN-03, GEN-11, GEN-09, CLIM-01           INV-654         Cecile Burandt         20181219-0028         GEN-03, GEN-11, GEN-09, CLIM-01           INV-655         Sylvia Pena         20181219-0028         GEN-03, GEN-11, GEN-09, CLIM-01           INV-656         Katie Irani         20181219-0028         GEN-03, GEN-11, GEN-09, CLIM-01           INV-657         Paul Cardwell         20181219-0028         GEN-03, GEN-11, GEN-09, CLIM-01	INV-650	Lauren Ide	20181219-0028	GEN-03, GEN-11, GEN-09, CLIM-01
INV-653         Michael Gray         20181219-0028         GEN-03, GEN-11, GEN-09, CLIM-01           INV-654         Cecile Burandt         20181219-0028         GEN-03, GEN-11, GEN-09, CLIM-01           INV-655         Sylvia Pena         20181219-0028         GEN-03, GEN-11, GEN-09, CLIM-01           INV-656         Katie Irani         20181219-0028         GEN-03, GEN-11, GEN-09, CLIM-01           INV-657         Paul Cardwell         20181219-0028         GEN-03, GEN-11, GEN-09, CLIM-01	INV-651	Carla Harris	20181219-0028	GEN-03, GEN-11, GEN-09, CLIM-01
INV-654         Cecile Burandt         20181219-0028         GEN-03, GEN-11, GEN-09, CLIM-01           INV-655         Sylvia Pena         20181219-0028         GEN-03, GEN-11, GEN-09, CLIM-01           INV-656         Katie Irani         20181219-0028         GEN-03, GEN-11, GEN-09, CLIM-01           INV-656         Katie Irani         20181219-0028         GEN-03, GEN-11, GEN-09, CLIM-01           INV-657         Paul Cardwell         20181219-0028         GEN-03, GEN-11, GEN-09, CLIM-01	INV-652	L Borgen	20181219-0028	GEN-03, GEN-11, GEN-09, CLIM-01
INV-655         Sylvia Pena         20181219-0028         GEN-03, GEN-11, GEN-09, CLIM-01           INV-656         Katie Irani         20181219-0028         GEN-03, GEN-11, GEN-09, CLIM-01           INV-657         Paul Cardwell         20181219-0028         GEN-03, GEN-11, GEN-09, CLIM-01	INV-653	Michael Gray	20181219-0028	GEN-03, GEN-11, GEN-09, CLIM-01
INV-656         Katie Irani         20181219-0028         GEN-03, GEN-11, GEN-09, CLIM-01           INV-657         Paul Cardwell         20181219-0028         GEN-03, GEN-11, GEN-09, CLIM-01	INV-654	Cecile Burandt	20181219-0028	GEN-03, GEN-11, GEN-09, CLIM-01
INV-657         Paul Cardwell         20181219-0028         GEN-03, GEN-11, GEN-09, CLIM-01	INV-655	Sylvia Pena	20181219-0028	GEN-03, GEN-11, GEN-09, CLIM-01
	INV-656	Katie Irani	20181219-0028	GEN-03, GEN-11, GEN-09, CLIM-01
INV-658 Holly Holmes 20181219-0028 GEN-03, GEN-11, GEN-09, CLIM-01	INV-657	Paul Cardwell	20181219-0028	GEN-03, GEN-11, GEN-09, CLIM-01
	INV-658	Holly Holmes	20181219-0028	GEN-03, GEN-11, GEN-09, CLIM-01

INV-659         Kyle Jeffries         20181219.0028         GEN.03, GEN.11, GEN.09, CLIM-01           INV-660         Charmaine Berry         20181219.0029         GEN.03, GEN.11, GEN.09, CLIM-01           INV-661         trenis Salayar-Parada         20181219.0029         GEN.03, GEN.11, GEN.09, CLIM-01           INV-662         Tracy Briney         20181219.0029         GEN.03, GEN.11, GEN.09, CLIM-01           INV-664         Katic Drackert         20181219.0029         GEN.03, GEN.11, GEN.09, CLIM-01           INV-665         Pat Roberson         20181219.0029         GEN.03, GEN.11, GEN.09, CLIM-01           INV-666         Douglas Chalmers         20181219.0029         GEN.03, GEN.11, GEN.09, CLIM-01           INV-666         Donan Crittenden         20181219.0029         GEN.03, GEN.11, GEN.09, CLIM-01           INV-667         Donan Crittenden         20181219.0029         GEN.03, GEN.11, GEN.09, CLIM-01           INV-668         Holty Thicl         20181219.0029         GEN.03, GEN.11, GEN.09, CLIM-01           INV-670         Andrea MacRae         20181219.0029         GEN.03, GEN.11, GEN.09, CLIM-01           INV-672         Patsy Sasck         20181219.0029         GEN.03, GEN.11, GEN.09, CLIM-01           INV-673         Kent Rylander         20181219.0029         GEN.03, GEN.11, GEN.09, CLIM-01	Letter Code	<b>Commenter Name/Affiliation</b>	Accession Number	Comment Code(s)
INV-661         Irenia Salazar-Parada         20181219-0029         GEN-08, GEN-03, GEN-11, GEN-09, CLIM-01           INV-662         Tracy Briney         20181219-0029         GEN-03, GEN-11, GEN-09, CLIM-01           INV-663         Eva Coleman         20181219-0029         GEN-03, GEN-11, GEN-09, CLIM-01           INV-664         Katic Drackert         20181219-0029         GEN-03, GEN-11, GEN-09, CLIM-01           INV-665         Pat Roberson         20181219-0029         GEN-03, GEN-11, GEN-09, CLIM-01           INV-666         Douglas Chalmers         20181219-0029         GEN-03, GEN-11, GEN-09, CLIM-01           INV-666         Nancy Megrath         20181219-0029         GEN-03, GEN-11, GEN-09, CLIM-01           INV-667         Holly Thiel         20181219-0029         GEN-03, GEN-11, GEN-09, CLIM-01           INV-667         Holly Thiel         20181219-0029         GEN-03, GEN-11, GEN-09, CLIM-01           INV-670         Andrea MacRae         20181219-0029         GEN-03, GEN-11, GEN-09, CLIM-01           INV-672         Patsy Sasek         20181219-0029         GEN-03, GEN-11, GEN-09, CLIM-01           INV-673         Kent Rylander         20181219-0029         GEN-03, GEN-11, GEN-09, CLIM-01           INV-676         Karin Ascot         20181219-0029         GEN-03, GEN-11, GEN-09, CLIM-01	INV-659	Kyle Jeffries	20181219-0028	GEN-03, GEN-11, GEN-09, CLIM-01
INV-662         Tracy Briney         20181219-0029         GEN-03, GEN-11, GEN-09, CLIM-01           INV-663         Eva Coleman         20181219-0029         GEN-03, GEN-11, GEN-09, CLIM-01           INV-664         Katie Drackert         20181219-0029         GEN-03, GEN-11, GEN-09, CLIM-01           INV-665         Pat Roberson         20181219-0029         GEN-03, GEN-11, GEN-09, CLIM-01           INV-666         Douglas Chalmers         20181219-0029         GEN-03, GEN-11, GEN-09, CLIM-01           INV-666         Narey Mcgrath         20181219-0029         GEN-03, GEN-11, GEN-09, CLIM-01           INV-667         Donna Crittenden         20181219-0029         GEN-03, GEN-11, GEN-09, CLIM-01           INV-666         Holly Thiel         20181219-0029         GEN-03, GEN-11, GEN-09, CLIM-01           INV-670         Andrea MacRae         20181219-0029         GEN-03, GEN-11, GEN-09, CLIM-01           INV-671         Teresa Saldivar         20181219-0029         GEN-03, GEN-11, GEN-09, CLIM-01           INV-673         Kent Rylander         20181219-0029         GEN-03, GEN-11, GEN-09, CLIM-01           INV-674         Luis Zepcda         20181219-0029         GEN-03, GEN-11, GEN-09, CLIM-01           INV-675         Johnny Whiright         20181219-0029         GEN-03, GEN-11, GEN-09, CLIM-01           INV-6	INV-660	Charmaine Berry	20181219-0029	GEN-03, GEN-11, GEN-09, CLIM-01
INV-663         Eva Coleman         20181219-0029         GEN-03, GEN-11, GEN-09, CLIM-01           INV-664         Katie Drackert         20181219-0029         GEN-03, GEN-11, GEN-09, CLIM-01           INV-665         Pat Roberson         20181219-0029         GEN-03, GEN-11, GEN-09, CLIM-01           INV-666         Douglas Chalmers         20181219-0029         GEN-03, GEN-11, GEN-09, CLIM-01           INV-667         Donna Crittenden         20181219-0029         GEN-03, GEN-11, GEN-09, CLIM-01           INV-668         Nancy Mcgrath         20181219-0029         GEN-03, GEN-11, GEN-09, CLIM-01           INV-669         Holly Thiel         20181219-0029         GEN-03, GEN-11, GEN-09, CLIM-01           INV-671         Teresa Saldivar         20181219-0029         GEN-03, GEN-11, GEN-09, CLIM-01           INV-672         Patsy Sasek         20181219-0029         GEN-03, GEN-11, GEN-09, CLIM-01           INV-673         Kent Rylander         20181219-0029         GEN-03, GEN-11, GEN-09, CLIM-01           INV-675         Johnny Whitright         20181219-0029         GEN-03, GEN-11, GEN-09, CLM-01           INV-676         Karin Ascot         20181219-0029         GEN-03, GEN-11, GEN-09, CLM-01           INV-676         Marinsa Williams         20181219-0029         GEN-03, GEN-11, GEN-09, CLM-01           INV-6	INV-661	Irenia Salazar-Parada	20181219-0029	GEN-08, GEN-03, GEN-11, GEN-09, CLIM-01
INV-664         Katie Drackert         20181219-0029         GEN-03, GEN-11, GEN-09, CLIM-01           INV-665         Pat Roberson         20181219-0029         GEN-03, GEN-11, GEN-09, CLIM-01           INV-666         Douglas Chalmers         20181219-0029         GEN-03, GEN-11, GEN-09, CLIM-01           INV-667         Donna Crittenden         20181219-0029         GEN-03, GEN-11, GEN-09, CLIM-01           INV-668         Mancy Megrath         20181219-0029         GEN-03, GEN-11, GEN-09, CLIM-01           INV-669         Holly Thiel         20181219-0029         GEN-03, GEN-11, GEN-09, CLIM-01           INV-670         Andrea MacRae         20181219-0029         GEN-03, GEN-11, GEN-09, CLIM-01           INV-671         Teresa Sadiivar         20181219-0029         GEN-03, GEN-11, GEN-09, CLIM-01           INV-673         Kent Rylander         20181219-0029         GEN-03, GEN-11, GEN-09, CLIM-01           INV-674         Luis Zepeda         20181219-0029         GEN-03, GEN-11, GEN-09, CLIM-01           INV-675         Johnny Whitright         20181219-0029         GEN-03, GEN-11, GEN-09, CLIM-01           INV-6767         Marissa Williams         20181219-0029         GEN-03, GEN-11, GEN-09, CLIM-01           INV-678         Yvonne Zepeda         20181219-0029         GEN-03, GEN-11, GEN-09, CLIM-01           <	INV-662	Tracy Briney	20181219-0029	GEN-03, GEN-11, GEN-09, CLIM-01
INV-665         Pat Roberson         20181219-0029         GEN-03, GEN-11, GEN-09, CLIM-01           INV-666         Douglas Chalmers         20181219-0029         GEN-03, GEN-11, GEN-09, CLIM-01           INV-667         Donna Crittenden         20181219-0029         GEN-03, GEN-11, GEN-09, CLIM-01           INV-668         Nancy Megrath         20181219-0029         GEN-03, GEN-11, GEN-09, CLIM-01           INV-669         Holly Thiel         20181219-0029         GEN-03, GEN-11, GEN-09, CLIM-01           INV-670         Andrea MacRae         20181219-0029         GEN-03, GEN-11, GEN-09, CLIM-01           INV-671         Teresa Saldivar         20181219-0029         GEN-03, GEN-11, GEN-09, CLIM-01           INV-672         Patsy Sasck         20181219-0029         GEN-03, GEN-11, GEN-09, CLIM-01           INV-674         Luis Zepeda         20181219-0029         GEN-03, GEN-11, GEN-09, CLIM-01           INV-675         Johnny Whitright         20181219-0029         GEN-03, GEN-11, GEN-09, CLIM-01           INV-676         Karin Ascot         20181219-0029         GEN-03, GEN-11, GEN-09, CLIM-01           INV-677         Marksa Williams         20181219-0029         GEN-03, GEN-11, GEN-09, CLIM-01           INV-677         Marksa Williams         20181219-0029         GEN-03, GEN-11, GEN-09, CLIM-01           IN	INV-663	Eva Coleman	20181219-0029	GEN-03, GEN-11, GEN-09, CLIM-01
INV-666         Douglas Chalmers         20181219-0029         GEN-03, GEN-11, GEN-09, CLIM-01           INV-667         Donna Crittenden         20181219-0029         GEN-03, GEN-11, GEN-09, CLIM-01           INV-668         Nancy Megrath         20181219-0029         GEN-03, GEN-11, GEN-09, CLIM-01           INV-669         Holly Thiel         20181219-0029         GEN-03, GEN-11, GEN-09, CLIM-01           INV-670         Andrea MacRae         20181219-0029         GEN-03, GEN-11, GEN-09, CLIM-01           INV-671         Teresa Saldivar         20181219-0029         GEN-03, GEN-11, GEN-09, CLIM-01           INV-672         Patsy Sasek         20181219-0029         GEN-03, GEN-11, GEN-09, CLIM-01           INV-673         Kcnt Rylander         20181219-0029         GEN-03, GEN-11, GEN-09, CLIM-01           INV-674         Luis Zepeda         20181219-0029         GEN-03, GEN-11, GEN-09, CLIM-01           INV-675         Johnny Whitright         20181219-0029         GEN-03, GEN-11, GEN-09, CLIM-01           INV-676         Karin Ascot         20181219-0029         GEN-03, GEN-11, GEN-09, CLIM-01           INV-677         Marissa Williams         20181219-0029         GEN-03, GEN-11, GEN-09, CLIM-01           INV-678         Yvonne Zepeda         20181219-0029         GEN-03, GEN-11, GEN-09, CLIM-01           IN	INV-664	Katie Drackert	20181219-0029	GEN-03, GEN-11, GEN-09, CLIM-01
INV-667         Dona Crittenden         20181219-0029         GEN-03, GEN-11, GEN-09, CLIM-01           INV-668         Nancy Mcgrath         20181219-0029         GEN-03, GEN-11, GEN-09, CLIM-01           INV-669         Holly Thiel         20181219-0029         GEN-03, GEN-11, GEN-09, CLIM-01           INV-670         Andrea MacRae         20181219-0029         GEN-03, GEN-11, GEN-09, CLIM-01           INV-671         Teresa Saldivar         20181219-0029         GEN-03, GEN-11, GEN-09, CLIM-01           INV-672         Patsy Sasek         20181219-0029         GEN-03, GEN-11, GEN-09, CLIM-01           INV-673         Kent Rylander         20181219-0029         GEN-03, GEN-11, GEN-09, CLIM-01           INV-674         Luis Zepeda         20181219-0029         GEN-03, GEN-11, GEN-09, CLIM-01           INV-675         Johnny Whitright         20181219-0029         GEN-03, GEN-11, GEN-09, CLIM-01           INV-676         Karin Ascot         20181219-0029         GEN-03, GEN-11, GEN-09, CLIM-01           INV-677         Marisas Williams         20181219-0029         GEN-03, GEN-11, GEN-09, CLIM-01           INV-678         Yoone Zepeda         20181219-0029         GEN-03, GEN-11, GEN-09, CLIM-01           INV-679         Mark Russell         20181219-0029         GEN-03, GEN-11, GEN-09, CLIM-01           INV-680<	INV-665	Pat Roberson	20181219-0029	GEN-03, GEN-11, GEN-09, CLIM-01
INV-668         Nancy Mcgrath         20181219-0029         GEN-03, GEN-11, GEN-09, CLIM-01           INV-669         Holly Thiel         20181219-0029         GEN-03, GEN-11, GEN-09, CLIM-01           INV-670         Andrea MacRae         20181219-0029         GEN-03, GEN-11, GEN-09, CLIM-01           INV-671         Teresa Saldivar         20181219-0029         GEN-03, GEN-11, GEN-09, CLIM-01           INV-672         Patsy Sasek         20181219-0029         GEN-03, GEN-11, GEN-09, CLIM-01           INV-673         Kent Rylander         20181219-0029         GEN-03, GEN-11, GEN-09, CLIM-01           INV-674         Luis Zepeda         20181219-0029         GEN-03, GEN-11, GEN-09, CLIM-01           INV-675         Johnny Whitright         20181219-0029         GEN-03, GEN-11, GEN-09, CLIM-01           INV-676         Karin Ascot         20181219-0029         GEN-03, GEN-11, GEN-09, CLIM-01           INV-677         Marissa Williams         20181219-0029         GEN-03, GEN-11, GEN-09, CLIM-01           INV-678         Young Zepeda         20181219-0029         GEN-03, GEN-11, GEN-09, CLIM-01           INV-679         Mark Russell         20181219-0029         GEN-03, GEN-11, GEN-09, CLIM-01           INV-680         Girard Arcand         20181219-0029         GEN-03, GEN-11, GEN-09, CLIM-01           INV-681 <td>INV-666</td> <td>Douglas Chalmers</td> <td>20181219-0029</td> <td>GEN-03, GEN-11, GEN-09, CLIM-01</td>	INV-666	Douglas Chalmers	20181219-0029	GEN-03, GEN-11, GEN-09, CLIM-01
INV-669         Holy Thiel         20181219-0029         GEN-03, GEN-11, GEN-09, CLIM-01           INV-670         Andrea MacRae         20181219-0029         GEN-03, GEN-11, GEN-09, CLIM-01           INV-671         Teresa Saldivar         20181219-0029         AQU-09, GEN-03, GEN-11, GEN-09, CLIM-01           INV-672         Patsy Sasek         20181219-0029         GEN-03, GEN-11, GEN-09, CLIM-01           INV-673         Kent Rylander         20181219-0029         GEN-03, GEN-11, GEN-09, CLIM-01           INV-674         Luis Zepeda         20181219-0029         GEN-03, GEN-11, GEN-09, CLIM-01           INV-675         Johnny Whitright         20181219-0029         GEN-03, GEN-11, GEN-09, CLIM-01           INV-676         Karin Ascot         20181219-0029         GEN-03, GEN-11, GEN-09, CLIM-01           INV-677         Marissa Williams         20181219-0029         GEN-03, GEN-11, GEN-09, CLIM-01           INV-678         Yvonne Zepeda         20181219-0029         GEN-03, GEN-11, GEN-09, CLIM-01           INV-679         Mark Russell         20181219-0029         GEN-03, GEN-11, GEN-09, CLIM-01           INV-678         Janice Kidd         20181219-0029         GEN-03, GEN-11, GEN-09, CLIM-01           INV-681         Janice Kidd         20181219-0029         GEN-03, GEN-11, GEN-09, CLIM-01           INV-68	INV-667	Donna Crittenden	20181219-0029	GEN-03, GEN-11, GEN-09, CLIM-01
INV-670         Andrea MacRae         20181219-0029         GEN-03, GEN-11, GEN-09, CLIM-01           INV-671         Teresa Saldivar         20181219-0029         AQU-09, GEN-03, GEN-11, GEN-09, CLIM-01           INV-672         Patsy Sasek         20181219-0029         GEN-03, GEN-11, GEN-09, CLIM-01           INV-673         Kent Rylander         20181219-0029         GEN-03, GEN-11, GEN-09, CLIM-01           INV-673         Kent Rylander         20181219-0029         GEN-03, GEN-11, GEN-09, CLIM-01           INV-674         Luis Zepeda         20181219-0029         GEN-03, GEN-11, GEN-09, CLIM-01           INV-675         Johnny Whitright         20181219-0029         GEN-03, GEN-11, GEN-09, CLIM-01           INV-676         Karin Ascot         20181219-0029         GEN-03, GEN-11, GEN-09, CLIM-01           INV-677         Marissa Williams         20181219-0029         GEN-03, GEN-11, GEN-09, CLIM-01           INV-678         Yvonne Zepeda         20181219-0029         GEN-03, GEN-11, GEN-09, CLIM-01           INV-679         Mark Russell         20181219-0029         GEN-03, GEN-11, GEN-09, CLIM-01           INV-680         Girard Arcand         20181219-0029         GEN-03, GEN-11, GEN-09, CLIM-01           INV-681         Janice Kidd         20181219-0029         GEN-03, GEN-11, GEN-09, CLIM-01           I	INV-668	Nancy Mcgrath	20181219-0029	GEN-03, GEN-11, GEN-09, CLIM-01
INV-671         Teresa Saldivar         20181219-0029         AQU-09, GEN-03, GEN-11, GEN-09, CLIM-01           INV-672         Patsy Sasek         20181219-0029         GEN-03, GEN-11, GEN-09, CLIM-01           INV-673         Kent Rylander         20181219-0029         GEN-03, GEN-11, GEN-09, CLIM-01           INV-674         Luis Zepeda         20181219-0029         GEN-03, GEN-11, GEN-09, CLIM-01           INV-675         Johnny Whitright         20181219-0029         GEN-08, GEN-03, GEN-11, GEN-09, CLIM-01           INV-676         Karin Ascot         20181219-0029         GEN-03, GEN-11, GEN-09, CLIM-01           INV-676         Karin Ascot         20181219-0029         GEN-03, GEN-11, GEN-09, CLIM-01           INV-677         Marissa Williams         20181219-0029         GEN-03, GEN-11, GEN-09, CLIM-01           INV-678         Yvonne Zepeda         20181219-0029         GEN-03, GEN-11, GEN-09, CLIM-01           INV-679         Mark Russell         20181219-0029         GEN-03, GEN-11, GEN-09, CLIM-01           INV-680         Girard Arcand         20181219-0029         GEN-03, GEN-11, GEN-09, CLIM-01           INV-681         Janice Kidd         20181219-0029         GEN-03, GEN-11, GEN-09, CLIM-01           INV-682         Fran Wessel         20181219-0029         GEN-03, GEN-11, GEN-09, CLIM-01           <	INV-669	Holly Thiel	20181219-0029	GEN-03, GEN-11, GEN-09, CLIM-01
INV-672         Patsy Sasek         20181219-0029         GEN-08, GEN-03, GEN-11, GEN-09, CLIM-01           INV-673         Kent Rylander         20181219-0029         GEN-03, GEN-11, GEN-09, CLIM-01           INV-674         Luis Zepeda         20181219-0029         GEN-03, GEN-11, GEN-09, CLIM-01           INV-675         Johnny Whitright         20181219-0029         GEN-03, GEN-11, GEN-09, CLIM-01           INV-676         Karin Ascot         20181219-0029         GEN-03, GEN-11, GEN-09, CLIM-01           INV-677         Marissa Williams         20181219-0029         GEN-03, GEN-11, GEN-09, CLIM-01           INV-678         Yvonne Zepeda         20181219-0029         GEN-03, GEN-11, GEN-09, CLIM-01           INV-679         Mark Russell         20181219-0029         GEN-03, GEN-11, GEN-09, CLIM-01           INV-679         Mark Russell         20181219-0029         GEN-03, GEN-11, GEN-09, CLIM-01           INV-680         Girard Arcand         20181219-0029         GEN-03, GEN-11, GEN-09, CLIM-01           INV-681         Janice Kidd         20181219-0029         GEN-03, GEN-11, GEN-09, CLIM-01           INV-682         Fran Wessel         20181219-0029         GEN-03, GEN-11, GEN-09, CLIM-01           INV-684         Patricia Schon         20181219-0029         GEN-03, GEN-11, GEN-09, CLIM-01           INV-6	INV-670	Andrea MacRae	20181219-0029	GEN-03, GEN-11, GEN-09, CLIM-01
INV-673         Kent Rylander         20181219-0029         GEN-03, GEN-11, GEN-09, CLIM-01           INV-674         Luis Zepeda         20181219-0029         GEN-03, GEN-11, GEN-09, CLIM-01           INV-675         Johnny Whitright         20181219-0029         GEN-03, GEN-11, GEN-09, CLIM-01           INV-676         Karin Ascot         20181219-0029         GEN-03, GEN-11, GEN-09, CLIM-01           INV-676         Karin Ascot         20181219-0029         GEN-03, GEN-11, GEN-09, CLIM-01           INV-677         Marissa Williams         20181219-0029         GEN-03, GEN-11, GEN-09, CLIM-01           INV-678         Yvonne Zepeda         20181219-0029         GEN-03, GEN-11, GEN-09, CLIM-01           INV-679         Mark Russell         20181219-0029         GEN-03, GEN-11, GEN-09, CLIM-01           INV-680         Girard Arcand         20181219-0029         GEN-03, GEN-11, GEN-09, CLIM-01           INV-681         Janice Kidd         20181219-0029         GEN-03, GEN-11, GEN-09, CLIM-01           INV-682         Fran Wessel         20181219-0029         GEN-03, GEN-11, GEN-09, CLIM-01           INV-683         Elizabeth Whitlow         20181219-0029         GEN-03, GEN-11, GEN-09, CLIM-01           INV-684         Patricia Schon         20181219-0029         GEN-03, GEN-11, GEN-09, CLIM-01           INV-685<	INV-671	Teresa Saldivar	20181219-0029	AQU-09, GEN-03, GEN-11, GEN-09, CLIM-01
INV-674         Luis Zepeda         20181219-0029         GEN-03, GEN-11, GEN-09, CLIM-01           INV-675         Johnny Whitright         20181219-0029         GEN-03, GEN-11, GEN-09, CLIM-01           INV-676         Karin Ascot         20181219-0029         GEN-03, GEN-11, GEN-09, CLIM-01           INV-676         Karin Ascot         20181219-0029         GEN-03, GEN-11, GEN-09, CLIM-01           INV-677         Marissa Williams         20181219-0029         GEN-03, GEN-11, GEN-09, CLIM-01           INV-678         Y vonne Zepeda         20181219-0029         GEN-03, GEN-11, GEN-09, CLIM-01           INV-679         Mark Russell         20181219-0029         GEN-03, GEN-11, GEN-09, CLIM-01           INV-680         Girard Arcand         20181219-0029         GEN-03, GEN-11, GEN-09, CLIM-01           INV-681         Janice Kidd         20181219-0029         GEN-03, GEN-11, GEN-09, CLIM-01           INV-682         Fran Wessel         20181219-0029         GEN-03, GEN-11, GEN-09, CLIM-01           INV-683         Elizabeth Whitlow         20181219-0029         GEN-03, GEN-11, GEN-09, CLIM-01           INV-684         Patricia Schon         20181219-0029         GEN-03, GEN-11, GEN-09, CLIM-01           INV-685         Jill Buchanan         20181219-0030         GEN-03, GEN-11, GEN-09, CLIM-01           INV-686	INV-672	Patsy Sasek	20181219-0029	GEN-08, GEN-03, GEN-11, GEN-09, CLIM-01
INV-675         Johnny Whitright         20181219-0029         GEN-08, GEN-03, GEN-11, GEN-09, CLIM-01           INV-676         Karin Ascot         20181219-0029         GEN-03, GEN-11, GEN-09, CLIM-01           INV-677         Marissa Williams         20181219-0029         GEN-03, GEN-11, GEN-09, CLIM-01           INV-677         Marissa Williams         20181219-0029         GEN-03, GEN-11, GEN-09, CLIM-01           INV-678         Yvonne Zepeda         20181219-0029         GEN-03, GEN-11, GEN-09, CLIM-01           INV-679         Mark Russell         20181219-0029         GEN-03, GEN-11, GEN-09, CLIM-01           INV-680         Girard Arcand         20181219-0029         GEN-03, GEN-11, GEN-09, CLIM-01           INV-681         Janice Kidd         20181219-0029         GEN-03, GEN-11, GEN-09, CLIM-01           INV-682         Fran Wessel         20181219-0029         GEN-03, GEN-11, GEN-09, CLIM-01           INV-683         Elizabeth Whitlow         20181219-0029         GEN-03, GEN-11, GEN-09, CLIM-01           INV-684         Patricia Schon         20181219-0029         GEN-03, GEN-11, GEN-09, CLIM-01           INV-685         Jill Buchanan         20181219-0030         GEN-03, GEN-11, GEN-09, CLIM-01           INV-686         Julie Solell         20181219-0030         GEN-03, GEN-11, GEN-09, CLIM-01	INV-673	Kent Rylander	20181219-0029	GEN-03, GEN-11, GEN-09, CLIM-01
INV-676         Karin Ascot         20181219-0029         GEN-03, GEN-11, GEN-09, CLIM-01           INV-677         Marissa Williams         20181219-0029         GEN-03, GEN-11, GEN-09, CLIM-01           INV-678         Yvonne Zepeda         20181219-0029         GEN-03, GEN-11, GEN-09, CLIM-01           INV-679         Mark Russell         20181219-0029         GEN-03, GEN-11, GEN-09, CLIM-01           INV-679         Mark Russell         20181219-0029         GEN-03, GEN-11, GEN-09, CLIM-01           INV-680         Girard Arcand         20181219-0029         GEN-03, GEN-11, GEN-09, CLIM-01           INV-681         Janice Kidd         20181219-0029         GEN-03, GEN-11, GEN-09, CLIM-01           INV-682         Fran Wessel         20181219-0029         GEN-03, GEN-11, GEN-09, CLIM-01           INV-683         Elizabeth Whitlow         20181219-0029         GEN-03, GEN-11, GEN-09, CLIM-01           INV-684         Patricia Schon         20181219-0029         GEN-03, GEN-11, GEN-09, CLIM-01           INV-685         Jill Buchanan         20181219-0030         GEN-03, GEN-11, GEN-09, CLIM-01           INV-686         Julie Solell         20181219-0030         GEN-03, GEN-11, GEN-09, CLIM-01           INV-687         Kathy Rinehart         20181219-0030         GEN-03, GEN-11, GEN-09, CLIM-01           INV-688<	INV-674	Luis Zepeda	20181219-0029	GEN-03, GEN-11, GEN-09, CLIM-01
INV-677         Marissa Williams         20181219-0029         GEN-03, GEN-11, GEN-09, CLIM-01           INV-678         Yvonne Zepeda         20181219-0029         GEN-03, GEN-11, GEN-09, CLIM-01           INV-679         Mark Russell         20181219-0029         GEN-03, GEN-11, GEN-09, CLIM-01           INV-680         Girard Arcand         20181219-0029         GEN-03, GEN-11, GEN-09, CLIM-01           INV-681         Janice Kidd         20181219-0029         GEN-03, GEN-11, GEN-09, CLIM-01           INV-682         Fran Wessel         20181219-0029         GEN-03, GEN-11, GEN-09, CLIM-01           INV-682         Fran Wessel         20181219-0029         GEN-03, GEN-11, GEN-09, CLIM-01           INV-683         Elizabeth Whitlow         20181219-0029         GEN-03, GEN-11, GEN-09, CLIM-01           INV-684         Patricia Schon         20181219-0029         GEN-03, GEN-11, GEN-09, CLIM-01           INV-685         Jill Buchanan         20181219-0030         GEN-03, GEN-11, GEN-09, CLIM-01           INV-686         Julie Solell         20181219-0030         GEN-03, GEN-11, GEN-09, CLIM-01           INV-687         Kathy Rinehart         20181219-0030         GEN-03, GEN-11, GEN-09, CLIM-01           INV-688         Julia Woodward-Parker         20181219-0030         GEN-03, GEN-11, GEN-09, CLIM-01 <td< td=""><td>INV-675</td><td>Johnny Whitright</td><td>20181219-0029</td><td>GEN-08, GEN-03, GEN-11, GEN-09, CLIM-01</td></td<>	INV-675	Johnny Whitright	20181219-0029	GEN-08, GEN-03, GEN-11, GEN-09, CLIM-01
INV-678Yvonne Zepeda20181219-0029GEN-03, GEN-11, GEN-09, CLIM-01INV-679Mark Russell20181219-0029GEN-03, GEN-11, GEN-09, CLIM-01INV-680Girard Arcand20181219-0029GEN-03, GEN-11, GEN-09, CLIM-01INV-681Janice Kidd20181219-0029GEN-03, GEN-11, GEN-09, CLIM-01INV-682Fran Wessel20181219-0029GEN-03, GEN-11, GEN-09, CLIM-01INV-683Elizabeth Whitlow20181219-0029GEN-03, GEN-11, GEN-09, CLIM-01INV-684Patricia Schon20181219-0029GEN-03, GEN-11, GEN-09, CLIM-01INV-685Jill Buchanan20181219-0030GEN-03, GEN-11, GEN-09, CLIM-01INV-686Julie Solell20181219-0030GEN-03, GEN-11, GEN-09, CLIM-01INV-687Kathy Rinehart20181219-0030GEN-03, GEN-11, GEN-09, CLIM-01INV-688Julia Woodward-Parker20181219-0030GEN-03, GEN-11, GEN-09, CLIM-01INV-689Elisa Hirt20181219-0030GEN-03, GEN-11, GEN-09, CLIM-01INV-690Linda Berger20181219-0030GEN-03, GEN-11, GEN-09, CLIM-01	INV-676	Karin Ascot	20181219-0029	GEN-03, GEN-11, GEN-09, CLIM-01
INV-679         Mark Russell         20181219-0029         GEN-03, GEN-11, GEN-09, CLIM-01           INV-680         Girard Arcand         20181219-0029         GEN-03, GEN-11, GEN-09, CLIM-01           INV-681         Janice Kidd         20181219-0029         GEN-03, GEN-11, GEN-09, CLIM-01           INV-682         Fran Wessel         20181219-0029         GEN-03, GEN-11, GEN-09, CLIM-01           INV-682         Fran Wessel         20181219-0029         GEN-03, GEN-11, GEN-09, CLIM-01           INV-683         Elizabeth Whitlow         20181219-0029         GEN-03, GEN-11, GEN-09, CLIM-01           INV-684         Patricia Schon         20181219-0029         GEN-03, GEN-11, GEN-09, CLIM-01           INV-685         Jill Buchanan         20181219-0030         GEN-03, GEN-11, GEN-09, CLIM-01           INV-686         Julie Solell         20181219-0030         GEN-03, GEN-11, GEN-09, CLIM-01           INV-687         Kathy Rinehart         20181219-0030         GEN-03, GEN-11, GEN-09, CLIM-01           INV-688         Julia Woodward-Parker         20181219-0030         GEN-03, GEN-11, GEN-09, CLIM-01           INV-689         Elisa Hirt         20181219-0030         GEN-03, GEN-11, GEN-09, CLIM-01           INV-690         Linda Berger         20181219-0030         GEN-03, GEN-11, GEN-09, CLIM-01	INV-677	Marissa Williams	20181219-0029	GEN-03, GEN-11, GEN-09, CLIM-01
INV-680         Girard Arcand         20181219-0029         GEN-03, GEN-11, GEN-09, CLIM-01           INV-681         Janice Kidd         20181219-0029         GEN-03, GEN-11, GEN-09, CLIM-01           INV-682         Fran Wessel         20181219-0029         GEN-03, GEN-11, GEN-09, CLIM-01           INV-683         Elizabeth Whitlow         20181219-0029         GEN-03, GEN-11, GEN-09, CLIM-01           INV-683         Elizabeth Whitlow         20181219-0029         GEN-03, GEN-11, GEN-09, CLIM-01           INV-684         Patricia Schon         20181219-0029         GEN-03, GEN-11, GEN-09, CLIM-01           INV-685         Jill Buchanan         20181219-0030         GEN-03, GEN-11, GEN-09, CLIM-01           INV-686         Julie Solell         20181219-0030         GEN-03, GEN-11, GEN-09, CLIM-01           INV-687         Kathy Rinehart         20181219-0030         GEN-03, GEN-11, GEN-09, CLIM-01           INV-688         Julia Woodward-Parker         20181219-0030         GEN-03, GEN-11, GEN-09, CLIM-01           INV-689         Elisa Hirt         20181219-0030         GEN-03, GEN-11, GEN-09, CLIM-01           INV-690         Linda Berger         20181219-0030         GEN-03, GEN-11, GEN-09, CLIM-01	INV-678	Yvonne Zepeda	20181219-0029	GEN-03, GEN-11, GEN-09, CLIM-01
INV-681Janice Kidd20181219-0029GEN-03, GEN-11, GEN-09, CLIM-01INV-682Fran Wessel20181219-0029GEN-03, GEN-11, GEN-09, CLIM-01INV-683Elizabeth Whitlow20181219-0029GEN-03, GEN-11, GEN-09, CLIM-01INV-684Patricia Schon20181219-0029GEN-03, GEN-11, GEN-09, CLIM-01INV-685Jill Buchanan20181219-0030GEN-03, GEN-11, GEN-09, CLIM-01INV-686Julie Solell20181219-0030GEN-03, GEN-11, GEN-09, CLIM-01INV-687Kathy Rinehart20181219-0030GEN-03, GEN-11, GEN-09, CLIM-01INV-688Julia Woodward-Parker20181219-0030GEN-03, GEN-11, GEN-09, CLIM-01INV-689Elisa Hirt20181219-0030GEN-03, GEN-11, GEN-09, CLIM-01INV-690Linda Berger20181219-0030GEN-03, GEN-11, GEN-09, CLIM-01	INV-679	Mark Russell	20181219-0029	GEN-03, GEN-11, GEN-09, CLIM-01
INV-682Fran Wessel20181219-0029GEN-03, GEN-11, GEN-09, CLIM-01INV-683Elizabeth Whitlow20181219-0029GEN-03, GEN-11, GEN-09, CLIM-01INV-684Patricia Schon20181219-0029GEN-03, GEN-11, GEN-09, CLIM-01INV-685Jill Buchanan20181219-0030GEN-03, GEN-11, GEN-09, CLIM-01INV-686Julie Solell20181219-0030GEN-03, GEN-11, GEN-09, CLIM-01INV-687Kathy Rinehart20181219-0030GEN-03, GEN-11, GEN-09, CLIM-01INV-688Julia Woodward-Parker20181219-0030GEN-03, GEN-11, GEN-09, CLIM-01INV-689Elisa Hirt20181219-0030GEN-03, GEN-11, GEN-09, CLIM-01INV-690Linda Berger20181219-0030GEN-03, GEN-11, GEN-09, CLIM-01	INV-680	Girard Arcand	20181219-0029	GEN-03, GEN-11, GEN-09, CLIM-01
INV-683Elizabeth Whitlow20181219-0029GEN-03, GEN-11, GEN-09, CLIM-01INV-684Patricia Schon20181219-0029GEN-03, GEN-11, GEN-09, CLIM-01INV-685Jill Buchanan20181219-0030GEN-03, GEN-11, GEN-09, CLIM-01INV-686Julie Solell20181219-0030GEN-03, GEN-11, GEN-09, CLIM-01INV-687Kathy Rinehart20181219-0030GEN-03, GEN-11, GEN-09, CLIM-01INV-688Julia Woodward-Parker20181219-0030GEN-03, GEN-11, GEN-09, CLIM-01INV-689Elisa Hirt20181219-0030GEN-03, GEN-11, GEN-09, CLIM-01INV-690Linda Berger20181219-0030GEN-03, GEN-11, GEN-09, CLIM-01	INV-681	Janice Kidd	20181219-0029	GEN-03, GEN-11, GEN-09, CLIM-01
INV-684         Patricia Schon         20181219-0029         GEN-03, GEN-11, GEN-09, CLIM-01           INV-685         Jill Buchanan         20181219-0030         GEN-03, GEN-11, GEN-09, CLIM-01           INV-686         Julie Solell         20181219-0030         GEN-03, GEN-11, GEN-09, CLIM-01           INV-687         Kathy Rinehart         20181219-0030         GEN-03, GEN-11, GEN-09, CLIM-01           INV-688         Julia Woodward-Parker         20181219-0030         GEN-03, GEN-11, GEN-09, CLIM-01           INV-689         Elisa Hirt         20181219-0030         GEN-03, GEN-11, GEN-09, CLIM-01           INV-690         Linda Berger         20181219-0030         GEN-03, GEN-11, GEN-09, CLIM-01	INV-682	Fran Wessel	20181219-0029	GEN-03, GEN-11, GEN-09, CLIM-01
INV-685         Jill Buchanan         20181219-0030         GEN-03, GEN-11, GEN-09, CLIM-01           INV-686         Julie Solell         20181219-0030         GEN-03, GEN-11, GEN-09, CLIM-01           INV-687         Kathy Rinehart         20181219-0030         GEN-03, GEN-11, GEN-09, CLIM-01           INV-688         Julia Woodward-Parker         20181219-0030         GEN-03, GEN-11, GEN-09, CLIM-01           INV-689         Elisa Hirt         20181219-0030         GEN-03, GEN-11, GEN-09, CLIM-01           INV-690         Linda Berger         20181219-0030         GEN-03, GEN-11, GEN-09, CLIM-01	INV-683	Elizabeth Whitlow	20181219-0029	GEN-03, GEN-11, GEN-09, CLIM-01
INV-686         Julie Solell         20181219-0030         GEN-03, GEN-11, GEN-09, CLIM-01           INV-687         Kathy Rinehart         20181219-0030         GEN-03, GEN-11, GEN-09, CLIM-01           INV-688         Julia Woodward-Parker         20181219-0030         GEN-03, GEN-11, GEN-09, CLIM-01           INV-689         Elisa Hirt         20181219-0030         GEN-03, GEN-11, GEN-09, CLIM-01           INV-690         Linda Berger         20181219-0030         GEN-03, GEN-11, GEN-09, CLIM-01	INV-684	Patricia Schon	20181219-0029	GEN-03, GEN-11, GEN-09, CLIM-01
INV-687         Kathy Rinehart         20181219-0030         GEN-03, GEN-11, GEN-09, CLIM-01           INV-688         Julia Woodward-Parker         20181219-0030         GEN-03, GEN-11, GEN-09, CLIM-01           INV-689         Elisa Hirt         20181219-0030         GEN-03, GEN-11, GEN-09, CLIM-01           INV-690         Linda Berger         20181219-0030         GEN-03, GEN-11, GEN-09, CLIM-01	INV-685	Jill Buchanan	20181219-0030	GEN-03, GEN-11, GEN-09, CLIM-01
INV-688         Julia Woodward-Parker         20181219-0030         GEN-03, GEN-11, GEN-09, CLIM-01           INV-689         Elisa Hirt         20181219-0030         GEN-03, GEN-11, GEN-09, CLIM-01           INV-690         Linda Berger         20181219-0030         GEN-03, GEN-11, GEN-09, CLIM-01	INV-686	Julie Solell	20181219-0030	GEN-03, GEN-11, GEN-09, CLIM-01
INV-689         Elisa Hirt         20181219-0030         GEN-03, GEN-11, GEN-09, CLIM-01           INV-690         Linda Berger         20181219-0030         GEN-03, GEN-11, GEN-09, CLIM-01	INV-687	Kathy Rinehart	20181219-0030	GEN-03, GEN-11, GEN-09, CLIM-01
INV-690         Linda Berger         20181219-0030         GEN-03, GEN-11, GEN-09, CLIM-01	INV-688	Julia Woodward-Parker	20181219-0030	GEN-03, GEN-11, GEN-09, CLIM-01
	INV-689	Elisa Hirt	20181219-0030	GEN-03, GEN-11, GEN-09, CLIM-01
INV-691         Gloria Skillman         20181219-0030         GEN-03, GEN-11, GEN-09, CLIM-01	INV-690		20181219-0030	GEN-03, GEN-11, GEN-09, CLIM-01
	INV-691	Gloria Skillman	20181219-0030	GEN-03, GEN-11, GEN-09, CLIM-01

INV-692         Melanie Demartinis         20181219-0030         GEN-03, GEN-11, GEN-09, CLIM-01           INV-693         Karen Sprague         20181219-0030         GEN-03, GEN-11, GEN-09, CLIM-01           INV-694         Michael Collard         20181219-0030         GEN-03, GEN-11, GEN-09, CLIM-01           INV-695         James Gillum         20181219-0030         GEN-03, GEN-11, GEN-09, CLIM-01           INV-695         Barbara Anderson         20181219-0030         GEN-03, GEN-11, GEN-09, CLIM-01           INV-696         Barbara Anderson         20181219-0030         GEN-03, GEN-11, GEN-09, CLIM-01           INV-698         Valerie Hernandez         20181219-0030         GEN-03, GEN-11, GEN-09, CLIM-01           INV-709         Mary Jozwiak         20181219-0030         GEN-03, GEN-11, GEN-09, CLIM-01           INV-700         Mary Jozwiak         20181219-0030         GEN-03, GEN-11, GEN-09, CLIM-01           INV-701         Eugene Molma         20181219-0030         GEN-03, GEN-11, GEN-09, CLIM-01           INV-702         Christiana Brinton         20181219-0030         GEN-03, GEN-11, GEN-09, CLIM-01           INV-705         Katherine Feuerbacher         20181219-0030         GEN-03, GEN-11, GEN-09, CLIM-01           INV-705         Katherine Feuerbacher         20181219-0030         GEN-03, GEN-11, GEN-09, CLIM-01     <	Letter Code	<b>Commenter Name/Affiliation</b>	Accession Number	Comment Code(s)
INV-694         Michael Collard         20181219-0030         GEN-03, GEN-11, GEN-09, CLIM-01           INV-695         James Gillum         20181219-0030         GEN-03, GEN-11, GEN-09, CLIM-01           INV-696         Barbara Anderson         20181219-0030         GEN-03, GEN-11, GEN-09, CLIM-01           INV-697         Sandy York         20181219-0030         GEN-03, GEN-11, GEN-09, CLIM-01           INV-698         Valerie Hernandez         20181219-0030         GEN-03, GEN-11, GEN-09, CLIM-01           INV-709         Yolanda Birdwell         20181219-0030         GEN-03, GEN-11, GEN-09, CLIM-01           INV-700         Mary Jozwiak         20181219-0030         GEN-03, GEN-11, GEN-09, CLIM-01           INV-701         Eugene Molina         20181219-0030         GEN-03, GEN-11, GEN-09, CLIM-01           INV-702         Christiana Brinton         20181219-0030         GEN-03, GEN-11, GEN-09, CLIM-01           INV-703         J Fred Lindner         20181219-0030         GEN-03, GEN-11, GEN-09, CLIM-01           INV-705         Katherine Feuerbacher         20181219-0030         GEN-03, GEN-11, GEN-09, CLIM-01           INV-706         Any Quate         20181219-0030         GEN-03, GEN-11, GEN-09, CLIM-01           INV-706         Robert Gilliland         20181219-0030         GEN-03, GEN-11, GEN-09, CLIM-01	INV-692	Melanie Demartinis	20181219-0030	GEN-03, GEN-11, GEN-09, CLIM-01
INV-695         James Gillum         20181219-0030         GEN-03, GEN-11, GEN-09, CLIM-01           INV-696         Barbara Anderson         20181219-0030         GEN-03, GEN-11, GEN-09, CLIM-01           INV-697         Sandy York         20181219-0030         GEN-03, GEN-11, GEN-09, CLIM-01           INV-698         Valerie Hernandez         20181219-0030         GEN-03, GEN-11, GEN-09, CLIM-01           INV-699         Yolanda Birdwell         20181219-0030         GEN-03, GEN-11, GEN-09, CLIM-01           INV-700         Mary Jozwiak         20181219-0030         GEN-03, GEN-11, GEN-09, CLIM-01           INV-701         Eugee Molina         20181219-0030         GEN-03, GEN-11, GEN-09, CLIM-01           INV-702         Christiana Brinton         20181219-0030         GEN-03, GEN-11, GEN-09, CLIM-01           INV-703         J Fred Lindner         20181219-0030         GEN-03, GEN-11, GEN-09, CLM-01           INV-704         Cindy Brittain         20181219-0030         GEN-03, GEN-11, GEN-09, CLM-01           INV-705         Katherine Feuerbacher         20181219-0030         GEN-03, GEN-11, GEN-09, CLM-01           INV-706         Amy Quate         20181219-0030         GEN-03, GEN-11, GEN-09, CLM-01           INV-707         Harrier S Horton         20181219-0030         GEN-03, GEN-11, GEN-09, CLM-01	INV-693	Karen Sprague	20181219-0030	GEN-03, GEN-11, GEN-09, CLIM-01
INV-696         Barbara Anderson         20181219-0030         GEN-03, GEN-11, GEN-09, CLIM-01           INV-697         Sandy York         20181219-0030         GEN-03, GEN-11, GEN-09, CLIM-01           INV-698         Valerie Hernandez         20181219-0030         GEN-03, GEN-11, GEN-09, CLIM-01           INV-698         Yolanda Birdwell         20181219-0030         GEN-03, GEN-11, GEN-09, CLIM-01           INV-700         Mary Jozwiak         20181219-0030         GEN-03, GEN-11, GEN-09, CLIM-01           INV-701         Eugene Molina         20181219-0030         GEN-03, GEN-11, GEN-09, CLIM-01           INV-702         Christiana Brinton         20181219-0030         GEN-03, GEN-11, GEN-09, CLIM-01           INV-704         Cindy Brittain         20181219-0030         GEN-03, GEN-11, GEN-09, CLIM-01           INV-705         Katherine Feuerbacher         20181219-0030         GEN-03, GEN-11, GEN-09, CLIM-01           INV-705         Katherine Feuerbacher         20181219-0030         GEN-03, GEN-11, GEN-09, CLIM-01           INV-706         Amy Quate         20181219-0030         GEN-03, GEN-11, GEN-09, CLIM-01           INV-708         Robert Gilliland         20181219-0030         GEN-03, GEN-11, GEN-09, CLIM-01           INV-709         Deborah Williams         20181219-0030         GEN-03, GEN-11, GEN-09, CLIM-01	INV-694	Michael Collard	20181219-0030	GEN-03, GEN-11, GEN-09, CLIM-01
INV-697         Sandy York         20181219-0030         GEN-03, GEN-11, GEN-09, CLIM-01           INV-698         Valerie Hernandez         20181219-0030         GEN-03, GEN-11, GEN-09, CLIM-01           INV-699         Yolanda Birdwell         20181219-0030         GEN-03, GEN-11, GEN-09, CLIM-01           INV-700         Mary Jozviak         20181219-0030         GEN-03, GEN-11, GEN-09, CLIM-01           INV-701         Eugene Molina         20181219-0030         GEN-03, GEN-11, GEN-09, CLIM-01           INV-702         Christiana Brinton         20181219-0030         GEN-03, GEN-11, GEN-09, CLIM-01           INV-703         J Fred Lindner         20181219-0030         GEN-03, GEN-11, GEN-09, CLIM-01           INV-704         Cindy Brittain         20181219-0030         GEN-03, GEN-11, GEN-09, CLIM-01           INV-705         Katherine Feuerbacher         20181219-0030         GEN-03, GEN-11, GEN-09, CLIM-01           INV-706         Amy Quate         20181219-0030         GEN-03, GEN-11, GEN-09, CLIM-01           INV-708         Robert Gilliand         20181219-0030         GEN-03, GEN-11, GEN-09, CLIM-01           INV-708         Robert Gilliand         20181219-0030         GEN-03, GEN-11, GEN-09, CLIM-01           INV-710         Annette Mcanally         20181219-0030         GEN-03, GEN-11, GEN-09, CLIM-01	INV-695	James Gillum	20181219-0030	GEN-03, GEN-11, GEN-09, CLIM-01
INV-698         Valerie Hernandez         20181219-0030         GEN-03, GEN-11, GEN-09, CLIM-01           INV-699         Yolanda Birdwell         20181219-0030         GEN-03, GEN-11, GEN-09, CLIM-01           INV-700         Mary Jozviak         20181219-0030         GEN-03, GEN-11, GEN-09, CLIM-01           INV-701         Eugene Molina         20181219-0030         GEN-03, GEN-11, GEN-09, CLIM-01           INV-702         Christiana Brinton         20181219-0030         GEN-03, GEN-11, GEN-09, CLIM-01           INV-703         J Fred Lindner         20181219-0030         GEN-03, GEN-11, GEN-09, CLIM-01           INV-704         Cindy Brittain         20181219-0030         GEN-03, GEN-11, GEN-09, CLIM-01           INV-705         Katherine Feuerbacher         20181219-0030         GEN-03, GEN-11, GEN-09, CLIM-01           INV-706         Amy Quate         20181219-0030         GEN-03, GEN-11, GEN-09, CLIM-01           INV-707         Harriet S Horton         20181219-0030         GEN-03, GEN-11, GEN-09, CLIM-01           INV-708         Robert Gilliland         20181219-0030         GEN-03, GEN-11, GEN-09, CLIM-01           INV-710         Annette Mcanally         20181219-0030         GEN-03, GEN-11, GEN-09, CLIM-01           INV-711         Williams         20181219-0031         GEN-03, GEN-11, GEN-09, CLIM-01	INV-696	Barbara Anderson	20181219-0030	GEN-03, GEN-11, GEN-09, CLIM-01
INV-699         Yolanda Birdwell         20181219-0030         GEN-03, GEN-11, GEN-09, CLIM-01           INV-700         Mary Jozviak         20181219-0030         GEN-03, GEN-11, GEN-09, CLIM-01           INV-701         Eugene Molina         20181219-0030         GEN-03, GEN-11, GEN-09, CLIM-01           INV-702         Christiana Brinton         20181219-0030         GEN-03, GEN-11, GEN-09, CLIM-01           INV-704         Cindy Brittain         20181219-0030         GEN-03, GEN-11, GEN-09, CLIM-01           INV-705         Katherine Feuerbacher         20181219-0030         GEN-03, GEN-11, GEN-09, CLIM-01           INV-706         Amy Quate         20181219-0030         GEN-03, GEN-11, GEN-09, CLIM-01           INV-706         Amy Quate         20181219-0030         GEN-03, GEN-11, GEN-09, CLIM-01           INV-707         Harriet S Horton         20181219-0030         GEN-03, GEN-11, GEN-09, CLIM-01           INV-708         Robert Gilliland         20181219-0030         GEN-03, GEN-11, GEN-09, CLIM-01           INV-710         Annette Meanally         20181219-0030         GEN-03, GEN-11, GEN-09, CLIM-01           INV-710         Annete Meanally         20181219-0030         GEN-03, GEN-11, GEN-09, CLIM-01           INV-711         Williams         20181219-0031         GEN-03, GEN-11, GEN-09, CLIM-01	INV-697	Sandy York	20181219-0030	GEN-03, GEN-11, GEN-09, CLIM-01
INV-700         Mary Jozwiak         20181219-0030         GEN-03, GEN-11, GEN-09, CLIM-01           INV-701         Eugene Molina         20181219-0030         GEN-03, GEN-11, GEN-09, CLIM-01           INV-702         Christiana Brinton         20181219-0030         GEN-03, GEN-11, GEN-09, CLIM-01           INV-703         J Fred Lindner         20181219-0030         GEN-03, GEN-11, GEN-09, CLIM-01           INV-704         Cindy Brittain         20181219-0030         GEN-03, GEN-11, GEN-09, CLIM-01           INV-705         Katherine Feuerbacher         20181219-0030         GEN-03, GEN-11, GEN-09, CLIM-01           INV-706         Amy Quate         20181219-0030         GEN-03, GEN-11, GEN-09, CLIM-01           INV-707         Harriet S Horton         20181219-0030         GEN-03, GEN-11, GEN-09, CLIM-01           INV-708         Robert Gilliland         20181219-0030         GEN-03, GEN-11, GEN-09, CLIM-01           INV-709         Deborah Williams         20181219-0030         GEN-03, GEN-11, GEN-09, CLIM-01           INV-710         Annette Mcanally         20181219-0030         GEN-03, GEN-11, GEN-09, CLIM-01           INV-711         William Larowe         20181219-0030         GEN-03, GEN-11, GEN-09, CLIM-01           INV-712         David Larsen         20181219-0031         GEN-03, GEN-11, GEN-09, CLIM-01 <tr< td=""><td>INV-698</td><td>Valerie Hernandez</td><td>20181219-0030</td><td>GEN-03, GEN-11, GEN-09, CLIM-01</td></tr<>	INV-698	Valerie Hernandez	20181219-0030	GEN-03, GEN-11, GEN-09, CLIM-01
INV-701         Eugene Molina         20181219-0030         GEN-03, GEN-11, GEN-09, CLIM-01           INV-702         Christiana Brinton         20181219-0030         GEN-03, GEN-11, GEN-09, CLIM-01           INV-703         J Fred Lindner         20181219-0030         GEN-03, GEN-11, GEN-09, CLIM-01           INV-704         Cindy Brittain         20181219-0030         GEN-03, GEN-11, GEN-09, CLIM-01           INV-705         Katherine Feuerbacher         20181219-0030         GEN-03, GEN-11, GEN-09, CLIM-01           INV-705         Katherine Feuerbacher         20181219-0030         GEN-03, GEN-11, GEN-09, CLIM-01           INV-706         Amy Quate         20181219-0030         GEN-03, GEN-11, GEN-09, CLIM-01           INV-707         Harriet S Horton         20181219-0030         GEN-03, GEN-11, GEN-09, CLIM-01           INV-708         Robert Gililiand         20181219-0030         GEN-03, GEN-11, GEN-09, CLIM-01           INV-709         Deborah Williams         20181219-0030         GEN-03, GEN-11, GEN-09, CLIM-01           INV-710         Annette Mcanally         20181219-0030         GEN-03, GEN-11, GEN-09, CLIM-01           INV-711         William Larowe         20181219-0031         GEN-03, GEN-11, GEN-09, CLIM-01           INV-712         David Larsen         20181219-0031         GEN-03, GEN-11, GEN-09, CLIM-01 <td>INV-699</td> <td>Yolanda Birdwell</td> <td>20181219-0030</td> <td>GEN-03, GEN-11, GEN-09, CLIM-01</td>	INV-699	Yolanda Birdwell	20181219-0030	GEN-03, GEN-11, GEN-09, CLIM-01
INV-702         Christiana Brinton         20181219-0030         GEN-03, GEN-11, GEN-09, CLIM-01           INV-703         J Fred Lindner         20181219-0030         GEN-03, GEN-11, GEN-09, CLIM-01           INV-704         Cindy Brittain         20181219-0030         GEN-03, GEN-11, GEN-09, CLIM-01           INV-705         Katherine Feuerbacher         20181219-0030         GEN-03, GEN-11, GEN-09, CLIM-01           INV-706         Amy Quate         20181219-0030         GEN-03, GEN-11, GEN-09, CLIM-01           INV-707         Harriet S Horton         20181219-0030         GEN-03, GEN-11, GEN-09, CLIM-01           INV-708         Robert Gilliland         20181219-0030         GEN-03, GEN-11, GEN-09, CLIM-01           INV-709         Deborah Williams         20181219-0030         GEN-03, GEN-11, GEN-09, CLIM-01           INV-710         Annette Mcanally         20181219-0030         GEN-03, GEN-11, GEN-09, CLIM-01           INV-711         William Larowe         20181219-0030         GEN-03, GEN-11, GEN-09, CLIM-01           INV-711         William Larowe         20181219-0030         GEN-03, GEN-11, GEN-09, CLIM-01           INV-714         James Clark         20181219-0031         GEN-03, GEN-11, GEN-09, CLIM-01           INV-714         James Clark         20181219-0031         GEN-03, GEN-11, GEN-09, CLIM-01	INV-700	Mary Jozwiak	20181219-0030	GEN-03, GEN-11, GEN-09, CLIM-01
INV-703         J Fred Lindner         20181219-0030         GEN-03, GEN-11, GEN-09, CLIM-01           INV-704         Cindy Brittain         20181219-0030         GEN-03, GEN-11, GEN-09, CLIM-01           INV-705         Katherine Feuerbacher         20181219-0030         GEN-03, GEN-11, GEN-09, CLIM-01           INV-706         Amy Quate         20181219-0030         GEN-03, GEN-11, GEN-09, CLIM-01           INV-707         Harriet S Horton         20181219-0030         GEN-03, GEN-11, GEN-09, CLIM-01           INV-708         Robert Gilliland         20181219-0030         GEN-03, GEN-11, GEN-09, CLIM-01           INV-709         Deborah Williams         20181219-0030         GEN-03, GEN-11, GEN-09, CLIM-01           INV-710         Annette Mcanally         20181219-0030         GEN-03, GEN-11, GEN-09, CLIM-01           INV-711         William Larowe         20181219-0030         GEN-03, GEN-11, GEN-09, CLIM-01           INV-712         David Larsen         20181219-0031         GEN-03, GEN-11, GEN-09, CLIM-01           INV-713         Turney Maurer         20181219-0031         GEN-03, GEN-11, GEN-09, CLIM-01           INV-714         James Clark         20181219-0031         GEN-03, GEN-11, GEN-09, CLIM-01           INV-715         Joseph Krause         20181219-0031         GEN-03, GEN-11, GEN-09, CLIM-01	INV-701	Eugene Molina	20181219-0030	GEN-03, GEN-11, GEN-09, CLIM-01
INV-704         Cindy Brittain         20181219-0030         GEN-03, GEN-11, GEN-09, CLIM-01           INV-705         Katherine Feuerbacher         20181219-0030         GEN-03, GEN-11, GEN-09, CLIM-01           INV-706         Amy Quate         20181219-0030         GEN-03, GEN-11, GEN-09, CLIM-01           INV-707         Harriet S Horton         20181219-0030         GEN-03, GEN-11, GEN-09, CLIM-01           INV-708         Robert Gilliand         20181219-0030         GEN-03, GEN-11, GEN-09, CLIM-01           INV-709         Deborah Williams         20181219-0030         GEN-03, GEN-11, GEN-09, CLIM-01           INV-710         Annette Mcanally         20181219-0030         GEN-03, GEN-11, GEN-09, CLIM-01           INV-711         William Larowe         20181219-0030         GEN-03, GEN-11, GEN-09, CLIM-01           INV-712         David Larsen         20181219-0030         GEN-03, GEN-11, GEN-09, CLIM-01           INV-712         David Larsen         20181219-0031         GEN-03, GEN-11, GEN-09, CLIM-01           INV-714         James Clark         20181219-0031         GEN-03, GEN-11, GEN-09, CLIM-01           INV-715         Joseph Krause         20181219-0031         GEN-03, GEN-11, GEN-09, CLIM-01           INV-716         Olivia Vale         20181219-0031         GEN-03, GEN-11, GEN-09, CLIM-01           <	INV-702	Christiana Brinton	20181219-0030	GEN-03, GEN-11, GEN-09, CLIM-01
INV-705         Katherine Feuerbacher         20181219-0030         GEN-03, GEN-11, GEN-09, CLIM-01           INV-706         Amy Quate         20181219-0030         GEN-03, GEN-11, GEN-09, CLIM-01           INV-707         Harriet S Horton         20181219-0030         GEN-03, GEN-11, GEN-09, CLIM-01           INV-707         Harriet S Horton         20181219-0030         GEN-03, GEN-11, GEN-09, CLIM-01           INV-708         Robert Gilliland         20181219-0030         GEN-03, GEN-11, GEN-09, CLIM-01           INV-709         Deborah Williams         20181219-0030         GEN-03, GEN-11, GEN-09, CLIM-01           INV-710         Annette Mcanally         20181219-0030         GEN-03, GEN-11, GEN-09, CLIM-01           INV-711         William Larowe         20181219-0030         GEN-03, GEN-11, GEN-09, CLIM-01           INV-712         David Larsen         20181219-0030         GEN-03, GEN-11, GEN-09, CLIM-01           INV-712         David Larsen         20181219-0031         GEN-03, GEN-11, GEN-09, CLIM-01           INV-714         James Clark         20181219-0031         GEN-03, GEN-11, GEN-09, CLIM-01           INV-715         Joseph Krause         20181219-0031         GEN-03, GEN-11, GEN-09, CLIM-01           INV-716         Olivia Vale         20181219-0031         GEN-03, GEN-11, GEN-09, CLIM-01	INV-703	J Fred Lindner	20181219-0030	GEN-03, GEN-11, GEN-09, CLIM-01
INV-706         Amy Quate         20181219-0030         GEN-03, GEN-11, GEN-09, CLIM-01           INV-707         Harriet S Horton         20181219-0030         GEN-03, GEN-11, GEN-09, CLIM-01           INV-708         Robert Gilliland         20181219-0030         GEN-03, GEN-11, GEN-09, CLIM-01           INV-709         Deborah Williams         20181219-0030         GEN-03, GEN-11, GEN-09, CLIM-01           INV-710         Annette Mcanally         20181219-0030         GEN-03, GEN-11, GEN-09, CLIM-01           INV-711         William Larowe         20181219-0030         GEN-03, GEN-11, GEN-09, CLIM-01           INV-712         David Larsen         20181219-0030         GEN-03, GEN-11, GEN-09, CLIM-01           INV-713         Turney Maurer         20181219-0031         GEN-03, GEN-11, GEN-09, CLIM-01           INV-714         James Clark         20181219-0031         GEN-03, GEN-11, GEN-09, CLIM-01           INV-715         Joseph Krause         20181219-0031         GEN-03, GEN-11, GEN-09, CLIM-01           INV-716         Olivia Vale         20181219-0031         GEN-03, GEN-11, GEN-09, CLIM-01           INV-717         Jim Tucker         20181219-0031         GEN-03, GEN-11, GEN-09, CLIM-01           INV-718         Martin Penkwitz         20181219-0031         GEN-03, GEN-11, GEN-09, CLIM-01           INV-7	INV-704	Cindy Brittain	20181219-0030	GEN-03, GEN-11, GEN-09, CLIM-01
INV-707         Harriet S Horton         20181219-0030         GEN-03, GEN-11, GEN-09, CLIM-01           INV-708         Robert Gilliland         20181219-0030         GEN-03, GEN-11, GEN-09, CLIM-01           INV-709         Deborah Williams         20181219-0030         GEN-03, GEN-11, GEN-09, CLIM-01           INV-709         Deborah Williams         20181219-0030         GEN-03, GEN-11, GEN-09, CLIM-01           INV-710         Annette Mcanally         20181219-0030         GEN-03, GEN-11, GEN-09, CLIM-01           INV-711         William Larowe         20181219-0030         GEN-03, GEN-11, GEN-09, CLIM-01           INV-712         David Larsen         20181219-0031         GEN-03, GEN-11, GEN-09, CLIM-01           INV-714         James Clark         20181219-0031         GEN-03, GEN-11, GEN-09, CLIM-01           INV-715         Joseph Krause         20181219-0031         GEN-03, GEN-11, GEN-09, CLIM-01           INV-716         Olivia Vale         20181219-0031         GEN-03, GEN-11, GEN-09, CLIM-01           INV-717         Jim Tucker         20181219-0031         GEN-03, GEN-11, GEN-09, CLIM-01           INV-718         Martin Penkwitz         20181219-0031         GEN-03, GEN-11, GEN-09, CLIM-01           INV-719         Danna Mcvey         20181219-0031         GEN-03, GEN-11, GEN-09, CLIM-01	INV-705	Katherine Feuerbacher	20181219-0030	GEN-03, GEN-11, GEN-09, CLIM-01
INV-708         Robert Gilliland         20181219-0030         GEN-03, GEN-11, GEN-09, CLIM-01           INV-709         Deborah Williams         20181219-0030         GEN-03, GEN-11, GEN-09, CLIM-01           INV-710         Annette Mcanally         20181219-0030         GEN-03, GEN-11, GEN-09, CLIM-01           INV-710         Annette Mcanally         20181219-0030         GEN-03, GEN-11, GEN-09, CLIM-01           INV-711         William Larowe         20181219-0030         GEN-03, GEN-11, GEN-09, CLIM-01           INV-712         David Larsen         20181219-0031         GEN-03, GEN-11, GEN-09, CLIM-01           INV-713         Turney Maurer         20181219-0031         GEN-03, GEN-11, GEN-09, CLIM-01           INV-714         James Clark         20181219-0031         GEN-03, GEN-11, GEN-09, CLIM-01           INV-715         Joseph Krause         20181219-0031         GEN-03, GEN-11, GEN-09, CLIM-01           INV-716         Olivia Vale         20181219-0031         GEN-03, GEN-11, GEN-09, CLIM-01           INV-717         Jim Tucker         20181219-0031         GEN-03, GEN-11, GEN-09, CLIM-01           INV-718         Martin Penkwitz         20181219-0031         GEN-03, GEN-11, GEN-09, CLIM-01           INV-719         Danna Mcvey         20181219-0031         GEN-03, GEN-11, GEN-09, CLIM-01           INV	INV-706	Amy Quate	20181219-0030	GEN-03, GEN-11, GEN-09, CLIM-01
INV-709         Deborah Williams         20181219-0030         GEN-03, GEN-11, GEN-09, CLIM-01           INV-710         Annette Mcanally         20181219-0030         GEN-03, GEN-11, GEN-09, CLIM-01           INV-711         William Larowe         20181219-0030         GEN-03, GEN-11, GEN-09, CLIM-01           INV-712         David Larsen         20181219-0030         GEN-03, GEN-11, GEN-09, CLIM-01           INV-713         Turney Maurer         20181219-0031         GEN-03, GEN-11, GEN-09, CLIM-01           INV-714         James Clark         20181219-0031         GEN-03, GEN-11, GEN-09, CLIM-01           INV-715         Joseph Krause         20181219-0031         GEN-03, GEN-11, GEN-09, CLIM-01           INV-716         Olivia Vale         20181219-0031         GEN-03, GEN-11, GEN-09, CLIM-01           INV-717         Jim Tucker         20181219-0031         GEN-03, GEN-11, GEN-09, CLIM-01           INV-718         Martin Penkwitz         20181219-0031         GEN-03, GEN-11, GEN-09, CLIM-01           INV-719         Danna Mcvey         20181219-0031         GEN-03, GEN-11, GEN-09, CLIM-01           INV-720         Stacey Schodek         20181219-0031         GEN-03, GEN-11, GEN-09, CLIM-01           INV-721         J Wells         20181219-0031         GEN-03, GEN-11, GEN-09, CLIM-01           INV-722	INV-707	Harriet S Horton	20181219-0030	GEN-03, GEN-11, GEN-09, CLIM-01
INV-710         Annette Mcanally         20181219-0030         GEN-03, GEN-11, GEN-09, CLIM-01           INV-711         William Larowe         20181219-0030         GEN-03, GEN-11, GEN-09, CLIM-01           INV-712         David Larsen         20181219-0030         GEN-03, GEN-11, GEN-09, CLIM-01           INV-713         Turney Maurer         20181219-0031         GEN-03, GEN-11, GEN-09, CLIM-01           INV-714         James Clark         20181219-0031         GEN-03, GEN-11, GEN-09, CLIM-01           INV-715         Joseph Krause         20181219-0031         GEN-03, GEN-11, GEN-09, CLIM-01           INV-716         Olivia Vale         20181219-0031         GEN-03, GEN-11, GEN-09, CLIM-01           INV-717         Jim Tucker         20181219-0031         GEN-03, GEN-11, GEN-09, CLIM-01           INV-718         Martin Penkwitz         20181219-0031         GEN-03, GEN-11, GEN-09, CLIM-01           INV-719         Danna Mcvey         20181219-0031         GEN-03, GEN-11, GEN-09, CLIM-01           INV-720         Stacey Schodek         20181219-0031         GEN-03, GEN-11, GEN-09, CLIM-01           INV-721         J Wells         20181219-0031         GEN-03, GEN-11, GEN-09, CLIM-01           INV-722         Nancy Rosenberg         20181219-0031         GEN-03, GEN-11, GEN-09, CLIM-01           INV-723	INV-708	Robert Gilliland	20181219-0030	GEN-03, GEN-11, GEN-09, CLIM-01
INV-711William Larowe20181219-0030GEN-03, GEN-11, GEN-09, CLIM-01INV-712David Larsen20181219-0030GEN-03, GEN-11, GEN-09, CLIM-01INV-713Turney Maurer20181219-0031GEN-03, GEN-11, GEN-09, CLIM-01INV-714James Clark20181219-0031GEN-03, GEN-11, GEN-09, CLIM-01INV-715Joseph Krause20181219-0031GEN-03, GEN-11, GEN-09, CLIM-01INV-716Olivia Vale20181219-0031GEN-03, GEN-11, GEN-09, CLIM-01INV-717Jim Tucker20181219-0031GEN-03, GEN-11, GEN-09, CLIM-01INV-718Martin Penkwitz20181219-0031GEN-03, GEN-11, GEN-09, CLIM-01INV-719Danna Mcvey20181219-0031GEN-03, GEN-11, GEN-09, CLIM-01INV-720Stacey Schodek20181219-0031GEN-03, GEN-11, GEN-09, CLIM-01INV-721J Wells20181219-0031GEN-03, GEN-11, GEN-09, CLIM-01INV-722Nancy Rosenberg20181219-0031GEN-03, GEN-11, GEN-09, CLIM-01INV-723Lucia Carter20181219-0031GEN-03, GEN-11, GEN-09, CLIM-01	INV-709	Deborah Williams	20181219-0030	GEN-03, GEN-11, GEN-09, CLIM-01
INV-712David Larsen20181219-0030GEN-03, GEN-11, GEN-09, CLIM-01INV-713Turney Maurer20181219-0031GEN-03, GEN-11, GEN-09, CLIM-01INV-714James Clark20181219-0031GEN-03, GEN-11, GEN-09, CLIM-01INV-715Joseph Krause20181219-0031GEN-03, GEN-11, GEN-09, CLIM-01INV-716Olivia Vale20181219-0031GEN-03, GEN-11, GEN-09, CLIM-01INV-717Jim Tucker20181219-0031GEN-03, GEN-11, GEN-09, CLIM-01INV-718Martin Penkwitz20181219-0031GEN-03, GEN-11, GEN-09, CLIM-01INV-719Danna Mcvey20181219-0031GEN-03, GEN-11, GEN-09, CLIM-01INV-720Stacey Schodek20181219-0031GEN-03, GEN-11, GEN-09, CLIM-01INV-721J Wells20181219-0031GEN-03, GEN-11, GEN-09, CLIM-01INV-722Nancy Rosenberg20181219-0031GEN-03, GEN-11, GEN-09, CLIM-01INV-723Lucia Carter20181219-0031GEN-03, GEN-11, GEN-09, CLIM-01	INV-710	Annette Mcanally	20181219-0030	GEN-03, GEN-11, GEN-09, CLIM-01
INV-713Turney Maurer20181219-0031GEN-03, GEN-11, GEN-09, CLIM-01INV-714James Clark20181219-0031GEN-03, GEN-11, GEN-09, CLIM-01INV-715Joseph Krause20181219-0031GEN-03, GEN-11, GEN-09, CLIM-01INV-716Olivia Vale20181219-0031GEN-03, GEN-11, GEN-09, CLIM-01INV-717Jim Tucker20181219-0031GEN-03, GEN-11, GEN-09, CLIM-01INV-718Martin Penkwitz20181219-0031GEN-03, GEN-11, GEN-09, CLIM-01INV-719Danna Mcvey20181219-0031GEN-03, GEN-11, GEN-09, CLIM-01INV-720Stacey Schodek20181219-0031GEN-03, GEN-11, GEN-09, CLIM-01INV-721J Wells20181219-0031GEN-03, GEN-11, GEN-09, CLIM-01INV-722Nancy Rosenberg20181219-0031GEN-03, GEN-11, GEN-09, CLIM-01INV-723Lucia Carter20181219-0031GEN-03, GEN-11, GEN-09, CLIM-01	INV-711	William Larowe	20181219-0030	GEN-03, GEN-11, GEN-09, CLIM-01
INV-714James Clark20181219-0031GEN-03, GEN-11, GEN-09, CLIM-01INV-715Joseph Krause20181219-0031GEN-03, GEN-11, GEN-09, CLIM-01INV-716Olivia Vale20181219-0031GEN-03, GEN-11, GEN-09, CLIM-01INV-717Jim Tucker20181219-0031GEN-03, GEN-11, GEN-09, CLIM-01INV-718Martin Penkwitz20181219-0031GEN-03, GEN-11, GEN-09, CLIM-01INV-719Danna Mcvey20181219-0031GEN-03, GEN-11, GEN-09, CLIM-01INV-720Stacey Schodek20181219-0031GEN-03, GEN-11, GEN-09, CLIM-01INV-721J Wells20181219-0031GEN-03, GEN-11, GEN-09, CLIM-01INV-722Nancy Rosenberg20181219-0031GEN-03, GEN-11, GEN-09, CLIM-01INV-723Lucia Carter20181219-0031GEN-03, GEN-11, GEN-09, CLIM-01	INV-712	David Larsen	20181219-0030	GEN-03, GEN-11, GEN-09, CLIM-01
INV-715         Joseph Krause         20181219-0031         GEN-03, GEN-11, GEN-09, CLIM-01           INV-716         Olivia Vale         20181219-0031         GEN-03, GEN-11, GEN-09, CLIM-01           INV-717         Jim Tucker         20181219-0031         GEN-03, GEN-11, GEN-09, CLIM-01           INV-717         Jim Tucker         20181219-0031         GEN-03, GEN-11, GEN-09, CLIM-01           INV-718         Martin Penkwitz         20181219-0031         GEN-03, GEN-11, GEN-09, CLIM-01           INV-719         Danna Mcvey         20181219-0031         GEN-03, GEN-11, GEN-09, CLIM-01           INV-720         Stacey Schodek         20181219-0031         GEN-03, GEN-11, GEN-09, CLIM-01           INV-721         J Wells         20181219-0031         GEN-03, GEN-11, GEN-09, CLIM-01           INV-722         Nancy Rosenberg         20181219-0031         GEN-03, GEN-11, GEN-09, CLIM-01           INV-723         Lucia Carter         20181219-0031         GEN-03, GEN-11, GEN-09, CLIM-01	INV-713	Turney Maurer	20181219-0031	GEN-03, GEN-11, GEN-09, CLIM-01
INV-716Olivia Vale20181219-0031GEN-03, GEN-11, GEN-09, CLIM-01INV-717Jim Tucker20181219-0031GEN-24, GEN-03, GEN-11, GEN-09, CLIM-01INV-718Martin Penkwitz20181219-0031GEN-03, GEN-11, GEN-09, CLIM-01INV-719Danna Mcvey20181219-0031GEN-03, GEN-11, GEN-09, CLIM-01INV-720Stacey Schodek20181219-0031GEN-03, GEN-11, GEN-09, CLIM-01INV-721J Wells20181219-0031GEN-03, GEN-11, GEN-09, CLIM-01INV-722Nancy Rosenberg20181219-0031GEN-03, GEN-11, GEN-09, CLIM-01INV-723Lucia Carter20181219-0031GEN-03, GEN-11, GEN-09, CLIM-01	INV-714	James Clark	20181219-0031	GEN-03, GEN-11, GEN-09, CLIM-01
INV-717Jim Tucker20181219-0031GEN-24, GEN-03, GEN-11, GEN-09, CLIM-01INV-718Martin Penkwitz20181219-0031GEN-03, GEN-11, GEN-09, CLIM-01INV-719Danna Mcvey20181219-0031GEN-03, GEN-11, GEN-09, CLIM-01INV-720Stacey Schodek20181219-0031GEN-03, GEN-11, GEN-09, CLIM-01INV-721J Wells20181219-0031GEN-03, GEN-11, GEN-09, CLIM-01INV-722Nancy Rosenberg20181219-0031GEN-03, GEN-11, GEN-09, CLIM-01INV-723Lucia Carter20181219-0031GEN-03, GEN-11, GEN-09, CLIM-01	INV-715	Joseph Krause	20181219-0031	GEN-03, GEN-11, GEN-09, CLIM-01
INV-718         Martin Penkwitz         20181219-0031         GEN-03, GEN-11, GEN-09, CLIM-01           INV-719         Danna Mcvey         20181219-0031         GEN-03, GEN-11, GEN-09, CLIM-01           INV-720         Stacey Schodek         20181219-0031         GEN-03, GEN-11, GEN-09, CLIM-01           INV-721         J Wells         20181219-0031         GEN-03, GEN-11, GEN-09, CLIM-01           INV-722         Nancy Rosenberg         20181219-0031         GEN-03, GEN-11, GEN-09, CLIM-01           INV-723         Lucia Carter         20181219-0031         GEN-03, GEN-11, GEN-09, CLIM-01	INV-716	Olivia Vale	20181219-0031	GEN-03, GEN-11, GEN-09, CLIM-01
INV-719         Danna Mcvey         20181219-0031         GEN-03, GEN-11, GEN-09, CLIM-01           INV-720         Stacey Schodek         20181219-0031         GEN-03, GEN-11, GEN-09, CLIM-01           INV-721         J Wells         20181219-0031         GEN-03, GEN-11, GEN-09, CLIM-01           INV-722         Nancy Rosenberg         20181219-0031         GEN-03, GEN-11, GEN-09, CLIM-01           INV-723         Lucia Carter         20181219-0031         GEN-03, GEN-11, GEN-09, CLIM-01	INV-717	Jim Tucker	20181219-0031	GEN-24, GEN-03, GEN-11, GEN-09, CLIM-01
INV-720         Stacey Schodek         20181219-0031         GEN-03, GEN-11, GEN-09, CLIM-01           INV-721         J Wells         20181219-0031         GEN-03, GEN-11, GEN-09, CLIM-01           INV-722         Nancy Rosenberg         20181219-0031         GEN-03, GEN-11, GEN-09, CLIM-01           INV-723         Lucia Carter         20181219-0031         GEN-03, GEN-11, GEN-09, CLIM-01	INV-718	Martin Penkwitz	20181219-0031	GEN-03, GEN-11, GEN-09, CLIM-01
INV-721         J Wells         20181219-0031         GEN-03, GEN-11, GEN-09, CLIM-01           INV-722         Nancy Rosenberg         20181219-0031         GEN-03, GEN-11, GEN-09, CLIM-01           INV-723         Lucia Carter         20181219-0031         GEN-03, GEN-11, GEN-09, CLIM-01	INV-719	Danna Mcvey	20181219-0031	GEN-03, GEN-11, GEN-09, CLIM-01
INV-722         Nancy Rosenberg         20181219-0031         GEN-03, GEN-11, GEN-09, CLIM-01           INV-723         Lucia Carter         20181219-0031         GEN-03, GEN-11, GEN-09, CLIM-01	INV-720	Stacey Schodek	20181219-0031	GEN-03, GEN-11, GEN-09, CLIM-01
INV-723         Lucia Carter         20181219-0031         GEN-03, GEN-11, GEN-09, CLIM-01	INV-721	J Wells	20181219-0031	GEN-03, GEN-11, GEN-09, CLIM-01
	INV-722	Nancy Rosenberg	20181219-0031	GEN-03, GEN-11, GEN-09, CLIM-01
INV-724         Michelle Smith         20181219-0031         GEN-03, GEN-11, GEN-09, CLIM-01	INV-723	Lucia Carter	20181219-0031	GEN-03, GEN-11, GEN-09, CLIM-01
	INV-724	Michelle Smith	20181219-0031	GEN-03, GEN-11, GEN-09, CLIM-01

INV-725         Christine Lockhart         20181219-0031         GEN-03, GEN-11, GEN-09, CLIM-01           INV-726         Pam Sonnen         20181219-0031         GEN-03, GEN-11, GEN-09, CLIM-01           INV-727         Jacob Fakheri         20181219-0031         GEN-03, GEN-11, GEN-09, CLIM-01           INV-728         Chris Nicolosi         20181219-0031         GEN-03, GEN-11, GEN-09, CLIM-01           INV-730         David Allison         20181219-0031         GEN-03, GEN-11, GEN-09, CLIM-01           INV-730         David Allison         20181219-0031         GEN-03, GEN-11, GEN-09, CLIM-01           INV-731         Linda Bedre         20181219-0031         GEN-03, GEN-11, GEN-09, CLIM-01           INV-733         David Will         20181219-0031         GEN-03, GEN-11, GEN-09, CLIM-01           INV-735         Nancy Walsh         20181219-0031         GEN-03, GEN-11, GEN-09, CLIM-01           INV-736         Rick Gordon         20181219-0031         GEN-03, GEN-11, GEN-09, CLIM-01           INV-738         Nancy Walsh         20181219-0032         GEN-03, GEN-11, GEN-09, CLIM-01           INV-738         Statefar Vogt         20181219-0032         GEN-03, GEN-11, GEN-09, CLIM-01           INV-738         Statefar Vogt         20181219-0032         GEN-03, GEN-11, GEN-09, CLIM-01           INV-7478	Letter Code	<b>Commenter Name/Affiliation</b>	Accession Number	Comment Code(s)
INV-727         Jacob Fakheri         20181219-0031         GEN-03, GEN-11, GEN-09, CLIM-01           INV-728         Chris Nicolosi         20181219-0031         GEN-03, GEN-11, GEN-09, CLIM-01           INV-729         Laura Tabor         20181219-0031         GEN-03, GEN-11, GEN-09, CLIM-01           INV-730         David Allison         20181219-0031         GEN-03, GEN-11, GEN-09, CLIM-01           INV-731         Linda Bedre         20181219-0031         GEN-03, GEN-11, GEN-09, CLIM-01           INV-732         Linda Bedre         20181219-0031         GEN-03, GEN-11, GEN-09, CLIM-01           INV-733         David Will         20181219-0031         GEN-03, GEN-11, GEN-09, CLIM-01           INV-735         Nancy Walsh         20181219-0031         GEN-03, GEN-11, GEN-09, CLIM-01           INV-736         Rick Gordon         20181219-0031         GEN-03, GEN-11, GEN-09, CLIM-01           INV-737         Mariana & Stefan Vogt         20181219-0032         GEN-03, GEN-11, GEN-09, CLIM-01           INV-738         Stanley Wright         20181219-0032         GEN-03, GEN-11, GEN-09, CLIM-01           INV-740         Kathleen Remaly         20181219-0032         GEN-03, GEN-11, GEN-09, CLIM-01           INV-742         Emilio Ramirez         20181219-0032         GEN-03, GEN-11, GEN-09, CLIM-01           INV-744<	INV-725	Christine Lockhart	20181219-0031	GEN-03, GEN-11, GEN-09, CLIM-01
INV-728         Chris Nicolosi         20181219-0031         GEN-03, GEN-11, GEN-09, CLIM-01           INV-729         Laura Tabor         20181219-0031         GEN-03, GEN-11, GEN-09, CLIM-01           INV-730         David Allison         20181219-0031         GEN-03, GEN-11, CLIM-01           INV-731         Linda Maher         20181219-0031         GEN-03, GEN-11, CLIM-01           INV-732         Linda Bedre         20181219-0031         GEN-03, GEN-11, GEN-09, CLIM-01           INV-733         David Will         20181219-0031         GEN-03, GEN-11, GEN-09, CLIM-01           INV-734         Diana Gamez         20181219-0031         GEN-03, GEN-11, GEN-09, CLIM-01           INV-735         Nancy Walsh         20181219-0031         GEN-03, GEN-11, GEN-09, CLIM-01           INV-736         Rick Gordon         20181219-0031         GEN-03, GEN-11, GEN-09, CLIM-01           INV-737         Marianne & Stefan Vogt         20181219-0032         GEN-03, GEN-11, GEN-09, CLIM-01           INV-739         Laura Hageman         20181219-0032         GEN-03, GEN-11, GEN-09, CLIM-01           INV-740         Kahleen Remaly         20181219-0032         GEN-03, GEN-11, GEN-09, CLIM-01           INV-741         Marcina Exet Stefan Vogt         20181219-0032         GEN-03, GEN-11, GEN-09, CLIM-01           INV-744	INV-726	Pam Sonnen	20181219-0031	GEN-03, GEN-11, GEN-09, CLIM-01
INV-729         Laura Tabor         20181219-0031         GEN-03, GEN-11, GEN-09, CLIM-01           INV-730         David Allison         20181219-0031         GEN-03, GEN-11, CLIM-01           INV-731         Linda Maher         20181219-0031         GEN-03, GEN-11, GEN-09, CLIM-01           INV-732         Linda Bedre         20181219-0031         GEN-03, GEN-11, GEN-09, CLIM-01           INV-733         David Will         20181219-0031         GEN-03, GEN-11, GEN-09, CLIM-01           INV-734         Diana Gamez         20181219-0031         GEN-03, GEN-11, GEN-09, CLIM-01           INV-735         Nancy Walsh         20181219-0031         GEN-09, GEN-10, GEN-09, CLIM-01           INV-737         Marianne & Stefan Vogt         20181219-0032         GEN-03, GEN-11, GEN-09, CLIM-01           INV-738         Künley Wright         20181219-0032         GEN-03, GEN-11, GEN-09, CLIM-01           INV-739         Laura Hageman         20181219-0032         GEN-03, GEN-11, GEN-09, CLIM-01           INV-741         Marcha Fox         20181219-0032         GEN-03, GEN-11, GEN-09, CLIM-01           INV-742         Emilio Ramirez         20181219-0032         GEN-03, GEN-11, GEN-09, CLIM-01           INV-744         Barinez         20181219-0032         GEN-03, GEN-11, GEN-09, CLIM-01           INV-745         Pay	INV-727	Jacob Fakheri	20181219-0031	GEN-03, GEN-11, GEN-09, CLIM-01
INV-730         David Allison         20181219-0031         GEN-03, GEN-11, CLIM-01           INV-731         Linda Baher         20181219-0031         GEN-03, GEN-11, GEN-09, CLIM-01           INV-732         Linda Bedre         20181219-0031         GEN-03, GEN-11, GEN-09, CLIM-01           INV-733         David Will         20181219-0031         GEN-03, GEN-11, GEN-09, CLIM-01           INV-735         Nancy Walsh         20181219-0031         GEN-03, GEN-11, GEN-09, CLIM-01           INV-736         Rick Gordon         20181219-0031         GEN-03, GEN-11, GEN-09, CLIM-01           INV-737         Marianne & Stefan Vogt         20181219-0031         GEN-03, GEN-11, GEN-09, CLIM-01           INV-737         Marianne & Stefan Vogt         20181219-0032         GEN-03, GEN-11, GEN-09, CLIM-01           INV-739         Laura Hageman         20181219-0032         GEN-03, GEN-11, GEN-09, CLIM-01           INV-740         Kathleen Remaly         20181219-0032         GEN-03, GEN-11, GEN-09, CLIM-01           INV-741         Marcha Fox         20181219-0032         GEN-03, GEN-11, GEN-09, CLIM-01           INV-744         Emilto Ramirez         20181219-0032         GEN-03, GEN-11, GEN-09, CLIM-01           INV-744         Debra Watson         20181219-0032         GEN-03, GEN-11, GEN-09, CLIM-01           INV-744 <td>INV-728</td> <td>Chris Nicolosi</td> <td>20181219-0031</td> <td>GEN-03, GEN-11, GEN-09, CLIM-01</td>	INV-728	Chris Nicolosi	20181219-0031	GEN-03, GEN-11, GEN-09, CLIM-01
INV-731         Linda Maher         20181219-0031         GEN-03, GEN-11, GEN-09, CLIM-01           INV-732         Linda Bedre         20181219-0031         GEN-03, GEN-11, GEN-09, CLIM-01           INV-733         David Will         20181219-0031         GEN-03, GEN-11, GEN-09, CLIM-01           INV-734         Diana Gamez         20181219-0031         GEN-03, GEN-11, GEN-09, CLIM-01           INV-735         Nancy Walsh         20181219-0031         GEN-03, GEN-11, GEN-09, CLIM-01           INV-736         Rick Gordon         20181219-0031         GEN-03, GEN-11, GEN-09, CLIM-01           INV-737         Marianne & Stefan Vogt         20181219-0032         GEN-03, GEN-11, GEN-09, CLIM-01           INV-738         Stanley Wright         20181219-0032         GEN-03, GEN-11, GEN-09, CLIM-01           INV-739         Laura Hageman         20181219-0032         GEN-03, GEN-11, GEN-09, CLIM-01           INV-740         Kathleen Remaly         20181219-0032         GEN-03, GEN-11, GEN-09, CLIM-01           INV-741         Marcha Fox         20181219-0032         GEN-03, GEN-11, GEN-09, CLIM-01           INV-744         Debra Watson         20181219-0032         GEN-03, GEN-11, GEN-09, CLIM-01           INV-744         Debra Watson         20181219-0032         GEN-03, GEN-11, GEN-09, CLIM-01           INV-745	INV-729	Laura Tabor	20181219-0031	GEN-03, GEN-11, GEN-09, CLIM-01
INV-732         Linda Bedre         20181219-0031         GEN-03, GEN-11, GEN-09, CLIM-01           INV-733         David Will         20181219-0031         GEN-03, GEN-11, GEN-09, CLIM-01           INV-734         Diana Gamez         20181219-0031         GEN-03, GEN-11, GEN-09, CLIM-01           INV-735         Nancy Walsh         20181219-0031         GEN-03, GEN-11, GEN-09, CLIM-01           INV-736         Rick Gordon         20181219-0031         GEN-09, GEN-09, CLIM-01           INV-737         Marianne & Stefan Vogt         20181219-0032         GEN-03, GEN-11, GEN-09, CLIM-01           INV-738         Stanley Wright         20181219-0032         GEN-03, GEN-11, GEN-09, CLIM-01           INV-739         Laura Hageman         20181219-0032         GEN-03, GEN-11, GEN-09, CLIM-01           INV-740         Kathleen Remaly         20181219-0032         GEN-03, GEN-11, GEN-09, CLIM-01           INV-744         Kathleen Remaly         20181219-0032         GEN-03, GEN-11, GEN-09, CLIM-01           INV-744         Marcha Fox         20181219-0032         GEN-03, GEN-11, GEN-09, CLIM-01           INV-744         Juanita Lambie         20181219-0032         GEN-03, GEN-11, GEN-09, CLIM-01           INV-745         Payten Maness         20181219-0032         GEN-03, GEN-11, GEN-09, CLIM-01           INV-746	INV-730	David Allison	20181219-0031	GEN-03, GEN-11, CLIM-01
INV-733         David Will         20181219-0031         GEN-03, GEN-11, GEN-09, CLIM-01           INV-734         Diana Gamez         20181219-0031         GEN-03, GEN-11, GEN-09, CLIM-01           INV-735         Nancy Walsh         20181219-0031         GEN-03, GEN-11, GEN-09, CLIM-01           INV-736         Rick Gordon         20181219-0031         GEN-09           INV-737         Marianne & Stefan Vogt         20181219-0032         GEN-03, GEN-11, GEN-09, CLIM-01           INV-738         Stanley Wright         20181219-0032         GEN-03, GEN-11, GEN-09, CLIM-01           INV-739         Laura Hageman         20181219-0032         GEN-03, GEN-11, GEN-09, CLIM-01           INV-740         Kathleen Remaly         20181219-0032         GEN-03, GEN-11, GEN-09, CLIM-01           INV-744         Marcha Fox         20181219-0032         GEN-03, GEN-11, GEN-09, CLIM-01           INV-743         Juanita Lambic         20181219-0032         GEN-03, GEN-11, GEN-09, CLIM-01           INV-744         Debra Watson         20181219-0032         GEN-03, GEN-11, GEN-09, CLIM-01           INV-745         Payten Maness         20181219-0032         GEN-03, GEN-11, GEN-09, CLIM-01           INV-746         Chris Nicolosi         20181219-0032         GEN-03, GEN-11, GEN-09, CLIM-01           INV-747         Austin	INV-731	Linda Maher	20181219-0031	GEN-03, GEN-11, GEN-09, CLIM-01
INV-734         Diana Gamez         20181219-0031         GEN-03, GEN-11, GEN-09, CLIM-01           INV-735         Nancy Walsh         20181219-0031         GEN-03, GEN-11, GEN-09, CLIM-01           INV-735         Rick Gordon         20181219-0031         GEN-09           INV-737         Marianne & Stefan Vogt         20181219-0031         GEN-03, GEN-11, GEN-09, CLIM-01           INV-737         Marianne & Stefan Vogt         20181219-0032         GEN-03, GEN-11, GEN-09, CLIM-01           INV-738         Stanley Wright         20181219-0032         GEN-03, GEN-11, GEN-09, CLIM-01           INV-740         Kathleen Remaly         20181219-0032         GEN-03, GEN-11, GEN-09, CLIM-01           INV-741         Marcha Fox         20181219-0032         GEN-03, GEN-11, GEN-09, CLIM-01           INV-742         Emilio Ramirez         20181219-0032         GEN-03, GEN-11, GEN-09, CLIM-01           INV-743         Juanita Lambie         20181219-0032         GEN-03, GEN-11, GEN-09, CLIM-01           INV-744         Debra Watson         20181219-0032         GEN-03, GEN-11, GEN-09, CLIM-01           INV-745         Payten Maness         20181219-0032         GEN-03, GEN-11, GEN-09, CLIM-01           INV-746         Chris Nicolosi         20181219-0032         GEN-03, GEN-11, GEN-09, CLIM-01           INV-747	INV-732	Linda Bedre	20181219-0031	GEN-03, GEN-11, GEN-09, CLIM-01
INV-735         Nancy Walsh         20181219-0031         GEN-03, GEN-11, GEN-09, CLIM-01           INV-736         Rick Gordon         20181219-0031         GEN-09           INV-737         Marianne & Stefan Vogt         20181219-0031         GEN-09, GEN-09, CLIM-01           INV-738         Stanley Wright         20181219-0032         GEN-03, GEN-11, GEN-09, CLIM-01           INV-739         Laura Hageman         20181219-0032         GEN-03, GEN-11, GEN-09, CLIM-01           INV-740         Kathleen Remaly         20181219-0032         GEN-03, GEN-11, GEN-09, CLIM-01           INV-741         Marcha Fox         20181219-0032         GEN-03, GEN-11, GEN-09, CLIM-01           INV-742         Emilio Ramirez         20181219-0032         GEN-03, GEN-11, GEN-09, CLIM-01           INV-743         Juanita Lambie         20181219-0032         GEN-03, GEN-11, GEN-09, CLIM-01           INV-744         Debra Watson         20181219-0032         GEN-03, GEN-11, GEN-09, CLIM-01           INV-745         Payten Maness         20181219-0032         GEN-03, GEN-11, GEN-09, CLIM-01           INV-744         Debra Watson         20181219-0032         GEN-03, GEN-11, GEN-09, CLIM-01           INV-744         Debra Watson         20181219-0032         GEN-03, GEN-11, GEN-09, CLIM-01           INV-745         Payten Manes	INV-733	David Will	20181219-0031	GEN-03, GEN-11, GEN-09, CLIM-01
INV-736         Rick Gordon         20181219-0031         GEN-09           INV-737         Marianne & Stefan Vogt         20181219-0031         GEN-03, GEN-11, GEN-09, CLIM-01           INV-738         Stanley Wright         20181219-0032         GEN-03, GEN-11, GEN-09, CLIM-01           INV-739         Laura Hageman         20181219-0032         GEN-03, GEN-11, GEN-09, CLIM-01           INV-740         Kathleen Remaly         20181219-0032         GEN-03, GEN-11, GEN-09, CLIM-01           INV-741         Marcha Fox         20181219-0032         GEN-03, GEN-11, GEN-09, CLIM-01           INV-742         Emilio Ramirez         20181219-0032         GEN-03, GEN-11, GEN-09, CLIM-01           INV-743         Juanita Lambie         20181219-0032         GEN-03, GEN-11, GEN-09, CLIM-01           INV-744         Debra Watson         20181219-0032         GEN-03, GEN-11, GEN-09, CLIM-01           INV-745         Payten Maness         20181219-0032         GEN-03, GEN-11, GEN-09, CLIM-01           INV-746         Chris Nicolosi         20181219-0032         GEN-03, GEN-11, GEN-09, CLIM-01           INV-747         Austin Gray         20181219-0032         GEN-03, GEN-11, GEN-09, CLIM-01           INV-748         Marianne & Stefan Vogt         20181219-0032         GEN-03, GEN-11, GEN-09, CLIM-01           INV-749	INV-734	Diana Gamez	20181219-0031	GEN-03, GEN-11, GEN-09, CLIM-01
INV-737         Marianne & Stefan Vogt         20181219-0031         GEN-03, GEN-11, GEN-09, CLIM-01           INV-738         Stanley Wright         20181219-0032         GEN-03, GEN-11, GEN-09, CLIM-01           INV-739         Laura Hageman         20181219-0032         GEN-03, GEN-11, GEN-09, CLIM-01           INV-740         Kathleen Remaly         20181219-0032         GEN-03, GEN-11, GEN-09, CLIM-01           INV-741         Marcha Fox         20181219-0032         GEN-03, GEN-11, GEN-09, CLIM-01           INV-742         Emilio Ramirez         20181219-0032         GEN-03, GEN-11, GEN-09, CLIM-01           INV-743         Juanita Lambie         20181219-0032         GEN-03, GEN-11, GEN-09, CLIM-01           INV-744         Debra Watson         20181219-0032         GEN-03, GEN-11, GEN-09, CLIM-01           INV-745         Payten Maness         20181219-0032         GEN-03, GEN-11, GEN-09, CLIM-01           INV-746         Chris Nicolosi         20181219-0032         GEN-03, GEN-11, GEN-09, CLIM-01           INV-748         Marianne & Stefan Vogt         20181219-0032         GEN-03, GEN-11, GEN-09, CLIM-01           INV-749         Eunice Garza         20181219-0032         GEN-03, GEN-11, GEN-09, CLIM-01           INV-750         J Wells         20181219-0032         GEN-03, GEN-11, GEN-09, CLIM-01	INV-735	Nancy Walsh	20181219-0031	GEN-03, GEN-11, GEN-09, CLIM-01
INV-738         Stanley Wright         20181219-0032         GEN-03, GEN-11, GEN-09, CLIM-01           INV-739         Laura Hageman         20181219-0032         GEN-03, GEN-11, GEN-09, CLIM-01           INV-740         Kathleen Remaly         20181219-0032         GEN-03, GEN-11, GEN-09, CLIM-01           INV-740         Kathleen Remaly         20181219-0032         GEN-03, GEN-11, GEN-09, CLIM-01           INV-741         Marcha Fox         20181219-0032         GEN-03, GEN-11, GEN-09, CLIM-01           INV-742         Emilio Ramirez         20181219-0032         GEN-03, GEN-11, GEN-09, CLIM-01           INV-743         Juanita Lambie         20181219-0032         GEN-03, GEN-11, GEN-09, CLIM-01           INV-744         Debra Watson         20181219-0032         GEN-03, GEN-11, GEN-09, CLIM-01           INV-745         Payten Maness         20181219-0032         GEN-03, GEN-11, GEN-09, CLIM-01           INV-746         Chris Nicolosi         20181219-0032         GEN-03, GEN-11, GEN-09, CLIM-01           INV-748         Marianne & Stefan Vogt         20181219-0032         GEN-03, GEN-11, GEN-09, CLIM-01           INV-749         Eunice Garza         20181219-0032         GEN-03, GEN-11, GEN-09, CLIM-01           INV-750         J Wells         20181219-0032         GEN-03, GEN-11, GEN-09, CLIM-01           IN	INV-736	Rick Gordon	20181219-0031	GEN-09
INV-739         Laura Hageman         20181219-0032         GEN-03, GEN-11, GEN-09, CLIM-01           INV-740         Kathleen Remaly         20181219-0032         GEN-03, GEN-11, GEN-09, CLIM-01           INV-741         Marcha Fox         20181219-0032         GEN-03, GEN-11, GEN-09, CLIM-01           INV-742         Emilio Ramirez         20181219-0032         GEN-03, GEN-11, GEN-09, CLIM-01           INV-743         Juanita Lambie         20181219-0032         GEN-03, GEN-11, GEN-09, CLIM-01           INV-744         Debra Watson         20181219-0032         GEN-03, GEN-11, GEN-09, CLIM-01           INV-745         Payten Maness         20181219-0032         GEN-03, GEN-11, GEN-09, CLIM-01           INV-746         Chris Nicolosi         20181219-0032         GEN-03, GEN-11, GEN-09, CLIM-01           INV-747         Austin Gray         20181219-0032         GEN-03, GEN-11, GEN-09, CLIM-01           INV-748         Marianne & Stefan Vogt         20181219-0032         GEN-03, GEN-11, GEN-09, CLIM-01           INV-749         Eunice Garza         20181219-0032         GEN-03, GEN-11, GEN-09, CLIM-01           INV-750         J Wells         20181219-0032         GEN-03, GEN-11, GEN-09, CLIM-01           INV-751         Jerry Mylius         20181219-0032         GEN-03, GEN-11, GEN-09, CLIM-01           INV-752<	INV-737	Marianne & Stefan Vogt	20181219-0031	GEN-03, GEN-11, GEN-09, CLIM-01
INV-740         Kathleen Remaly         20181219-0032         GEN-03, GEN-11, GEN-09, CLIM-01           INV-741         Marcha Fox         20181219-0032         GEN-03, GEN-11, GEN-09, CLIM-01           INV-742         Emilio Ramirez         20181219-0032         GEN-03, GEN-11, GEN-09, CLIM-01           INV-742         Emilio Ramirez         20181219-0032         GEN-03, GEN-11, GEN-09, CLIM-01           INV-743         Juanita Lambie         20181219-0032         GEN-03, GEN-11, GEN-09, CLIM-01           INV-744         Debra Watson         20181219-0032         GEN-03, GEN-11, GEN-09, CLIM-01           INV-745         Payten Maness         20181219-0032         GEN-03, GEN-11, GEN-09, CLIM-01           INV-746         Chris Nicolosi         20181219-0032         GEN-03, GEN-11, GEN-09, CLIM-01           INV-747         Austin Gray         20181219-0032         GEN-03, GEN-11, GEN-09, CLIM-01           INV-748         Marianne & Stefan Vogt         20181219-0032         GEN-03, GEN-11, GEN-09, CLIM-01           INV-749         Eunice Garza         20181219-0032         GEN-03, GEN-11, GEN-09, CLIM-01           INV-750         J Wells         20181219-0032         GEN-03, GEN-11, GEN-09, CLIM-01           INV-752         Carol Creech         20181219-0032         GEN-03, GEN-11, GEN-09, CLIM-01           INV-753	INV-738	Stanley Wright	20181219-0032	GEN-03, GEN-11, GEN-09, CLIM-01
INV-741         Marcha Fox         20181219-0032         GEN-03, GEN-11, GEN-09, CLIM-01           INV-742         Emilio Ramirez         20181219-0032         GEN-03, GEN-11, GEN-09, CLIM-01           INV-743         Juanita Lambie         20181219-0032         GEN-03, GEN-11, GEN-09, CLIM-01           INV-744         Debra Watson         20181219-0032         GEN-03, GEN-11, GEN-09, CLIM-01           INV-745         Payten Maness         20181219-0032         GEN-03, GEN-11, GEN-09, CLIM-01           INV-746         Chris Nicolosi         20181219-0032         GEN-03, GEN-11, GEN-09, CLIM-01           INV-747         Austin Gray         20181219-0032         GEN-03, GEN-11, GEN-09, CLIM-01           INV-748         Marianne & Stefan Vogt         20181219-0032         GEN-03, GEN-11, GEN-09, CLIM-01           INV-749         Eunice Garza         20181219-0032         GEN-03, GEN-11, GEN-09, CLIM-01           INV-750         J Wells         20181219-0032         GEN-03, GEN-11, GEN-09, CLIM-01           INV-751         Jerry Mylius         20181219-0032         GEN-03, GEN-11, GEN-09, CLIM-01           INV-752         Carol Creech         20181219-0032         GEN-03, GEN-11, GEN-09, CLIM-01           INV-753         Sandy Ransom         20181219-0032         GEN-03, GEN-11, GEN-09, CLIM-01           INV-754	INV-739	Laura Hageman	20181219-0032	GEN-03, GEN-11, GEN-09, CLIM-01
INV-742         Emilio Ramirez         20181219-0032         GEN-03, GEN-11, GEN-09, CLIM-01           INV-743         Juanita Lambie         20181219-0032         GEN-03, GEN-11, GEN-09, CLIM-01           INV-744         Debra Watson         20181219-0032         GEN-03, GEN-11, GEN-09, CLIM-01           INV-745         Payten Maness         20181219-0032         GEN-03, GEN-11, GEN-09, CLIM-01           INV-746         Chris Nicolosi         20181219-0032         GEN-03, GEN-11, GEN-09, CLIM-01           INV-747         Austin Gray         20181219-0032         GEN-03, GEN-11, GEN-09, CLIM-01           INV-748         Marianne & Stefan Vogt         20181219-0032         GEN-03, GEN-11, GEN-09, CLIM-01           INV-749         Eunice Garza         20181219-0032         GEN-03, GEN-11, GEN-09, CLIM-01           INV-750         J Wells         20181219-0032         GEN-03, GEN-11, GEN-09, CLIM-01           INV-751         Jerry Mylius         20181219-0032         GEN-03, GEN-11, GEN-09, CLIM-01           INV-752         Carol Creech         20181219-0032         GEN-03, GEN-11, GEN-09, CLIM-01           INV-753         Sandy Ransom         20181219-0032         GEN-03, GEN-11, GEN-09, CLIM-01           INV-754         Kelly Hobbs         20181219-0032         GEN-03, GEN-11, GEN-09, CLIM-01           INV-755 <td>INV-740</td> <td>Kathleen Remaly</td> <td>20181219-0032</td> <td>GEN-03, GEN-11, GEN-09, CLIM-01</td>	INV-740	Kathleen Remaly	20181219-0032	GEN-03, GEN-11, GEN-09, CLIM-01
INV-743         Juanita Lambie         20181219-0032         GEN-03, GEN-11, GEN-09, CLIM-01           INV-744         Debra Watson         20181219-0032         GEN-03, GEN-11, GEN-09, CLIM-01           INV-745         Payten Maness         20181219-0032         GEN-03, GEN-11, GEN-09, CLIM-01           INV-746         Chris Nicolosi         20181219-0032         GEN-03, GEN-11, GEN-09, CLIM-01           INV-746         Chris Nicolosi         20181219-0032         GEN-03, GEN-11, GEN-09, CLIM-01           INV-747         Austin Gray         20181219-0032         GEN-03, GEN-11, GEN-09, CLIM-01           INV-748         Marianne & Stefan Vogt         20181219-0032         GEN-03, GEN-11, GEN-09, CLIM-01           INV-749         Eunice Garza         20181219-0032         GEN-03, GEN-11, GEN-09, CLIM-01           INV-750         J Wells         20181219-0032         GEN-03, GEN-11, GEN-09, CLIM-01           INV-751         Jerry Mylius         20181219-0032         GEN-03, GEN-11, GEN-09, CLIM-01           INV-752         Carol Creech         20181219-0032         GEN-03, GEN-11, GEN-09, CLIM-01           INV-753         Sandy Ransom         20181219-0032         GEN-03, GEN-11, GEN-09, CLIM-01           INV-754         Kelly Hobbs         20181219-0032         GEN-03, GEN-11, GEN-09, CLIM-01           INV-755 <td>INV-741</td> <td>Marcha Fox</td> <td>20181219-0032</td> <td>GEN-03, GEN-11, GEN-09, CLIM-01</td>	INV-741	Marcha Fox	20181219-0032	GEN-03, GEN-11, GEN-09, CLIM-01
INV-744Debra Watson20181219-0032GEN-03, GEN-11, GEN-09, CLIM-01INV-745Payten Maness20181219-0032GEN-03, GEN-11, GEN-09, CLIM-01INV-746Chris Nicolosi20181219-0032GEN-03, GEN-11, GEN-09, CLIM-01INV-747Austin Gray20181219-0032GEN-03, GEN-11, GEN-09, CLIM-01INV-748Marianne & Stefan Vogt20181219-0032GEN-03, GEN-11, GEN-09, CLIM-01INV-749Eunice Garza20181219-0032GEN-03, GEN-11, GEN-09, CLIM-01INV-750J Wells20181219-0032GEN-03, GEN-11, GEN-09, CLIM-01INV-751Jerry Mylius20181219-0032GEN-03, GEN-11, GEN-09, CLIM-01INV-752Carol Creech20181219-0032GEN-03, GEN-11, GEN-09, CLIM-01INV-753Sandy Ransom20181219-0032GEN-03, GEN-11, GEN-09, CLIM-01INV-754Kelly Hobbs20181219-0032GEN-03, GEN-11, GEN-09, CLIM-01INV-755Hector Medellin20181219-0032GEN-03, GEN-11, GEN-09, CLIM-01INV-756David Ruda20181219-0032GEN-03, GEN-11, GEN-09, CLIM-01	INV-742	Emilio Ramirez	20181219-0032	GEN-03, GEN-11, GEN-09, CLIM-01
INV-745Payten Maness20181219-0032GEN-08, GEN-03, GEN-11, GEN-09, CLIM-01INV-746Chris Nicolosi20181219-0032GEN-03, GEN-11, GEN-09, CLIM-01INV-747Austin Gray20181219-0032GEN-03, GEN-11, GEN-09, CLIM-01INV-748Marianne & Stefan Vogt20181219-0032GEN-03, GEN-11, GEN-09, CLIM-01INV-749Eunice Garza20181219-0032GEN-03, GEN-11, GEN-09, CLIM-01INV-750J Wells20181219-0032GEN-03, GEN-11, GEN-09, CLIM-01INV-751Jerry Mylius20181219-0032GEN-03, GEN-11, GEN-09, CLIM-01INV-752Carol Creech20181219-0032GEN-03, GEN-11, GEN-09, CLIM-01INV-753Sandy Ransom20181219-0032GEN-03, GEN-11, GEN-09, CLIM-01INV-754Kelly Hobbs20181219-0032GEN-03, GEN-11, GEN-09, CLIM-01INV-755Hector Medellin20181219-0032GEN-03, GEN-11, GEN-09, CLIM-01INV-756David Ruda20181219-0032GEN-03, GEN-11, GEN-09, CLIM-01	INV-743	Juanita Lambie	20181219-0032	GEN-03, GEN-11, GEN-09, CLIM-01
INV-746         Chris Nicolosi         20181219-0032         GEN-03, GEN-11, GEN-09, CLIM-01           INV-747         Austin Gray         20181219-0032         GEN-03, GEN-11, GEN-09, CLIM-01           INV-748         Marianne & Stefan Vogt         20181219-0032         GEN-03, GEN-11, GEN-09, CLIM-01           INV-748         Marianne & Stefan Vogt         20181219-0032         GEN-03, GEN-11, GEN-09, CLIM-01           INV-749         Eunice Garza         20181219-0032         GEN-03, GEN-11, GEN-09, CLIM-01           INV-750         J Wells         20181219-0032         GEN-03, GEN-11, GEN-09, CLIM-01           INV-751         Jerry Mylius         20181219-0032         GEN-03, GEN-11, GEN-09, CLIM-01           INV-752         Carol Creech         20181219-0032         GEN-03, GEN-11, GEN-09, CLIM-01           INV-753         Sandy Ransom         20181219-0032         GEN-03, GEN-11, GEN-09, CLIM-01           INV-754         Kelly Hobbs         20181219-0032         GEN-03, GEN-11, GEN-09, CLIM-01           INV-755         Hector Medellin         20181219-0032         GEN-03, GEN-11, GEN-09, CLIM-01           INV-756         David Ruda         20181219-0032         GEN-03, GEN-11, GEN-09, CLIM-01	INV-744	Debra Watson	20181219-0032	GEN-03, GEN-11, GEN-09, CLIM-01
INV-747Austin Gray20181219-0032GEN-03, GEN-11, GEN-09, CLIM-01INV-748Marianne & Stefan Vogt20181219-0032GEN-03, GEN-11, GEN-09, CLIM-01INV-749Eunice Garza20181219-0032GEN-03, GEN-11, GEN-09, CLIM-01INV-750J Wells20181219-0032GEN-03, GEN-11, GEN-09, CLIM-01INV-751Jerry Mylius20181219-0032GEN-03, GEN-11, GEN-09, CLIM-01INV-752Carol Creech20181219-0032GEN-03, GEN-11, GEN-09, CLIM-01INV-753Sandy Ransom20181219-0032GEN-03, GEN-11, GEN-09, CLIM-01INV-754Kelly Hobbs20181219-0032GEN-03, GEN-11, GEN-09, CLIM-01INV-755Hector Medellin20181219-0032GEN-03, GEN-11, GEN-09, CLIM-01INV-756David Ruda20181219-0032GEN-03, GEN-11, GEN-09, CLIM-01	INV-745	Payten Maness	20181219-0032	GEN-08, GEN-03, GEN-11, GEN-09, CLIM-01
INV-748Marianne & Stefan Vogt20181219-0032GEN-03, GEN-11, GEN-09, CLIM-01INV-749Eunice Garza20181219-0032GEN-03, GEN-11, GEN-09, CLIM-01INV-750J Wells20181219-0032GEN-03, GEN-11, GEN-09, CLIM-01INV-751Jerry Mylius20181219-0032GEN-03, GEN-11, GEN-09, CLIM-01INV-752Carol Creech20181219-0032GEN-03, GEN-11, GEN-09, CLIM-01INV-753Sandy Ransom20181219-0032GEN-03, GEN-11, GEN-09, CLIM-01INV-754Kelly Hobbs20181219-0032GEN-03, GEN-11, GEN-09, CLIM-01INV-755Hector Medellin20181219-0032GEN-03, GEN-11, GEN-09, CLIM-01INV-756David Ruda20181219-0032GEN-03, GEN-11, GEN-09, CLIM-01	INV-746	Chris Nicolosi	20181219-0032	GEN-03, GEN-11, GEN-09, CLIM-01
INV-749         Eunice Garza         20181219-0032         GEN-03, GEN-11, GEN-09, CLIM-01           INV-750         J Wells         20181219-0032         GEN-03, GEN-11, GEN-09, CLIM-01           INV-751         Jerry Mylius         20181219-0032         GEN-03, GEN-11, GEN-09, CLIM-01           INV-752         Carol Creech         20181219-0032         GEN-03, GEN-11, GEN-09, CLIM-01           INV-753         Sandy Ransom         20181219-0032         GEN-03, GEN-11, GEN-09, CLIM-01           INV-754         Kelly Hobbs         20181219-0032         GEN-03, GEN-11, GEN-09, CLIM-01           INV-755         Hector Medellin         20181219-0032         GEN-03, GEN-11, GEN-09, CLIM-01           INV-756         David Ruda         20181219-0032         GEN-03, GEN-11, GEN-09, CLIM-01	INV-747	Austin Gray	20181219-0032	GEN-03, GEN-11, GEN-09, CLIM-01
INV-750J Wells20181219-0032GEN-03, GEN-11, GEN-09, CLIM-01INV-751Jerry Mylius20181219-0032GEN-03, GEN-11, GEN-09, CLIM-01INV-752Carol Creech20181219-0032GEN-03, GEN-11, GEN-09, CLIM-01INV-753Sandy Ransom20181219-0032GEN-03, GEN-11, GEN-09, CLIM-01INV-754Kelly Hobbs20181219-0032GEN-03, GEN-11, GEN-09, CLIM-01INV-755Hector Medellin20181219-0032GEN-03, GEN-11, GEN-09, CLIM-01INV-756David Ruda20181219-0032GEN-03, GEN-11, GEN-09, CLIM-01	INV-748	Marianne & Stefan Vogt	20181219-0032	GEN-03, GEN-11, GEN-09, CLIM-01
INV-751         Jerry Mylius         20181219-0032         GEN-03, GEN-11, GEN-09, CLIM-01           INV-752         Carol Creech         20181219-0032         GEN-03, GEN-11, GEN-09, CLIM-01           INV-753         Sandy Ransom         20181219-0032         GEN-03, GEN-11, GEN-09, CLIM-01           INV-754         Kelly Hobbs         20181219-0032         GEN-03, GEN-11, GEN-09, CLIM-01           INV-755         Hector Medellin         20181219-0032         GEN-03, GEN-11, GEN-09, CLIM-01           INV-756         David Ruda         20181219-0032         GEN-03, GEN-11, GEN-09, CLIM-01	INV-749	Eunice Garza	20181219-0032	GEN-03, GEN-11, GEN-09, CLIM-01
INV-752         Carol Creech         20181219-0032         GEN-03, GEN-11, GEN-09, CLIM-01           INV-753         Sandy Ransom         20181219-0032         GEN-03, GEN-11, GEN-09, CLIM-01           INV-754         Kelly Hobbs         20181219-0032         GEN-03, GEN-11, GEN-09, CLIM-01           INV-755         Hector Medellin         20181219-0032         GEN-03, GEN-11, GEN-09, CLIM-01           INV-756         David Ruda         20181219-0032         GEN-03, GEN-11, GEN-09, CLIM-01	INV-750	J Wells	20181219-0032	GEN-03, GEN-11, GEN-09, CLIM-01
INV-753         Sandy Ransom         20181219-0032         GEN-03, GEN-11, GEN-09, CLIM-01           INV-754         Kelly Hobbs         20181219-0032         GEN-03, GEN-11, GEN-09, CLIM-01           INV-755         Hector Medellin         20181219-0032         GEN-03, GEN-11, GEN-09, CLIM-01           INV-756         David Ruda         20181219-0032         GEN-03, GEN-11, GEN-09, CLIM-01	INV-751	Jerry Mylius	20181219-0032	GEN-03, GEN-11, GEN-09, CLIM-01
INV-754         Kelly Hobbs         20181219-0032         GEN-03, GEN-11, GEN-09, CLIM-01           INV-755         Hector Medellin         20181219-0032         GEN-03, GEN-11, GEN-09, CLIM-01           INV-756         David Ruda         20181219-0032         GEN-03, GEN-11, GEN-09, CLIM-01	INV-752	Carol Creech	20181219-0032	GEN-03, GEN-11, GEN-09, CLIM-01
INV-755         Hector Medellin         20181219-0032         GEN-03, GEN-11, GEN-09, CLIM-01           INV-756         David Ruda         20181219-0032         GEN-03, GEN-11, GEN-09, CLIM-01	INV-753	Sandy Ransom	20181219-0032	GEN-03, GEN-11, GEN-09, CLIM-01
INV-756         David Ruda         20181219-0032         GEN-03, GEN-11, GEN-09, CLIM-01	INV-754	Kelly Hobbs	20181219-0032	GEN-03, GEN-11, GEN-09, CLIM-01
	INV-755	Hector Medellin	20181219-0032	GEN-03, GEN-11, GEN-09, CLIM-01
INV-757         Cathy Chesser         20181219-0032         GEN-03, GEN-11, GEN-09, CLIM-01	INV-756	David Ruda	20181219-0032	GEN-03, GEN-11, GEN-09, CLIM-01
	INV-757	Cathy Chesser	20181219-0032	GEN-03, GEN-11, GEN-09, CLIM-01

Letter Code	<b>Commenter Name/Affiliation</b>	Accession Number	Comment Code(s)
INV-758	Jan E. Vaughan	20181219-0032	GEN-03, GEN-11, GEN-09, CLIM-01
INV-759	Ed Perry	20181219-0032	GEN-03, GEN-11, GEN-09, CLIM-01
INV-760	Martin Pesaresi	20181219-0032	GEN-03, GEN-11, GEN-09, CLIM-01
INV-761	Jacquelyn Dingley	20181219-0032	GEN-03, GEN-11, GEN-09, CLIM-01
INV-762	Lynn Rich	20181219-0032	GEN-03, GEN-11, GEN-09, CLIM-01
INV-763	Nanette Gordon	20181219-0033	GEN-03, GEN-11, GEN-09, CLIM-01
INV-764	Catherine Milbourn	20181219-0033	GEN-03, GEN-11, GEN-09, CLIM-01
INV-765	Marta Hubbard	20181219-0033	GEN-03, GEN-11, GEN-09, CLIM-01
INV-766	Ingrid Hansen	20181219-0033	GEN-03, GEN-11, GEN-09, CLIM-01
INV-767	Chia Guillory	20181219-0033	GEN-03, GEN-11, GEN-09, CLIM-01
INV-768	Joyce Dixon	20181219-0033	GEN-03, GEN-11, GEN-09, CLIM-01
INV-769	Catherine Pleasants	20181219-0033	GEN-03, GEN-11, GEN-09, CLIM-01
INV-770	Cristela Sifuentez	20181219-0033	GEN-03, GEN-11, GEN-09, CLIM-01
INV-771	Karli Scalise	20181219-0033	GEN-03, GEN-11, GEN-09, CLIM-01
INV-772	Thomas Nieland	20181219-0033	GEN-03, GEN-11, GEN-09, CLIM-01
INV-773	Not Provided	20181219-0033	GEN-03, GEN-11, GEN-09, CLIM-01
INV-774	Carolyn Nieland	20181219-0033	GEN-03, GEN-11, GEN-09, CLIM-01
INV-775	Harvey Collen	20181219-0033	GEN-03, GEN-11, GEN-09, CLIM-01
INV-776	Judy Clark	20181219-0033	GEN-03, GEN-11, GEN-09, CLIM-01
INV-777	Tanya Kasper	20181219-0033	GEN-03, GEN-11, GEN-09, CLIM-01
INV-778	Eunice Garza	20181219-0033	GEN-03, GEN-11, GEN-09, CLIM-01
INV-779	Rick Boykin	20181219-0033	GEN-03, GEN-11, GEN-09, CLIM-01
INV-780	Sandy Phillips	20181219-0033	GEN-03, GEN-11, GEN-09, CLIM-01
INV-781	Robert Perry	20181219-0033	GEN-08, GEN-03, GEN-11, GEN-09, CLIM-01
INV-782	Crystal Frias	20181219-0033	GEN-03, GEN-11, GEN-09, CLIM-01
INV-783	Susan Finley	20181219-0033	GEN-03, GEN-11, GEN-09, CLIM-01
INV-784	Cheyenne Weaver	20181219-0033	GEN-08, GEN-03, GEN-11, GEN-09, CLIM-01
INV-785	Anita Cannata-Nowell	20181219-0033	GEN-03, GEN-11, GEN-09, CLIM-01
INV-786	Michael Phipps	20181219-0033	GEN-03, GEN-11, GEN-09, CLIM-01
INV-787	Jane Langley	20181219-0033	GEN-03, GEN-11, GEN-09, CLIM-01
INV-788	Carol Creech	20181219-0033	GEN-03, GEN-11, GEN-09, CLIM-01
INV-789	Rick Provencio	20181219-0034	GEN-03, GEN-11, GEN-09, CLIM-01
INV-790	Dominic Stricherz	20181219-0034	GEN-08, GEN-03, GEN-11, GEN-09, CLIM-01

INV.791         Danielle Ivie         20181219.0034         GEN.03, GEN.11, GEN.09, CLI.0.11           INV-792         Cheryl Smith         20181219.0034         GEN.03, GEN.11, GEN.09, CLI.0.01           INV-793         Becky Wharton         20181219.0034         GEN.03, GEN.11, GEN.09, CLI.0.01           INV-794         Molly Neeley         20181219.0034         GEN.03, GEN.11, GEN.09, CLI.0.01           INV-795         Laurie Ward         20181219.0034         GEN.03, GEN.11, GEN.09, CLI.0.01           INV-796         Robin Shcrwin         20181219.0034         GEN.03, GEN.11, GEN.09, CLI.0.01           INV-798         Amanda Kay         20181219.0034         GEN.03, GEN.11, GEN.09, CLI.0.01           INV-798         Amanda Kay         20181219.0034         GEN.03, GEN.11, GEN.09, CLI.0.01           INV-800         Michael Chavez         20181219.0034         GEN.03, GEN.11, GEN.09, CLI.0.01           INV-801         John Rath         20181219.0034         GEN.03, GEN.11, GEN.09, CLI.0.01           INV-802         Rick Cruz         20181219.0034         GEN.03, GEN.11, GEN.09, CLI.0.01           INV-803         Mekisas Noriega         20181219.0034         GEN.03, GEN.11, GEN.09, CLI.0.01           INV-804         Ken Dixon         20181219.0034         GEN.03, GEN.11, GEN.09, CLI.0.01           INV-805	Letter Code	<b>Commenter Name/Affiliation</b>	Accession Number	Comment Code(s)
INV-793         Becky Wharton         20181219-0034         GEN-03, GEN-11, GEN-09, CLIM-01           INV-794         Molly Neeley         20181219-0034         GEN-03, GEN-11, GEN-09, CLIM-01           INV-795         Lauric Ward         20181219-0034         GEN-03, GEN-11, GEN-09, CLIM-01           INV-796         Robin Shervin         20181219-0034         GEN-03, GEN-11, GEN-09, CLIM-01           INV-797         George Duncan         20181219-0034         GEN-03, GEN-11, GEN-09, CLIM-01           INV-798         Amanda Kay         20181219-0034         GEN-03, GEN-11, GEN-09, CLIM-01           INV-798         Amanda Kay         20181219-0034         GEN-03, GEN-11, GEN-09, CLIM-01           INV-790         John Willis         20181219-0034         GEN-03, GEN-11, GEN-09, CLIM-01           INV-800         Michael Chavez         20181219-0034         GEN-03, GEN-11, GEN-09, CLIM-01           INV-802         Rick Cruz         20181219-0034         GEN-03, GEN-11, GEN-09, CLIM-01           INV-804         Ken Dixon         20181219-0034         GEN-03, GEN-11, GEN-09, CLIM-01           INV-805         Joan Cunningham         20181219-0034         GEN-03, GEN-11, GEN-09, CLIM-01           INV-804         Ken Dixon         20181219-0034         GEN-03, GEN-11, GEN-09, CLIM-01           INV-805         Joa	INV-791	Danielle Ivie	20181219-0034	GEN-03, GEN-11, GEN-09, CLIM-01
INV-794         Molly Neeley         20181219-0034         GEN-03, GEN-11, GEN-09, CLIM-01           INV-795         Laurie Ward         20181219-0034         GEN-03, GEN-11, GEN-09, CLIM-01           INV-796         Robin Sherwin         20181219-0034         GEN-03, GEN-11, GEN-09, CLIM-01           INV-796         George Duncan         20181219-0034         GEN-03, GEN-11, GEN-09, CLIM-01           INV-798         Arnanda Kay         20181219-0034         GEN-03, GEN-11, GEN-09, CLIM-01           INV-799         John Willis         20181219-0034         GEN-03, GEN-11, GEN-09, CLIM-01           INV-800         Michael Chavez         20181219-0034         GEN-03, GEN-11, GEN-09, CLIM-01           INV-801         John Rath         20181219-0034         GEN-03, GEN-11, GEN-09, CLIM-01           INV-802         Rick Cruz         20181219-0034         GEN-03, GEN-11, GEN-09, CLIM-01           INV-803         Melissa Noriega         20181219-0034         GEN-03, GEN-11, GEN-09, CLIM-01           INV-804         Ken Dixon         20181219-0034         GEN-03, GEN-11, GEN-09, CLIM-01           INV-805         Joan Cunningham         20181219-0034         GEN-03, GEN-11, GEN-09, CLIM-01           INV-806         Debra Johnson         20181219-0034         GEN-03, GEN-11, GEN-09, CLIM-01           INV-806         <	INV-792	Cheryl Smith	20181219-0034	GEN-24, GEN-03, GEN-11, GEN-09, CLIM-01
INV-795         Laurie Ward         20181219-0034         GEN-03, GEN-11, GEN-09, CLIM-01           INV-796         Robin Sherwin         20181219-0034         GEN-03, GEN-11, GEN-09, CLIM-01           INV-797         George Duncan         20181219-0034         GEN-03, GEN-11, GEN-09, CLIM-01           INV-797         George Duncan         20181219-0034         GEN-03, GEN-11, GEN-09, CLIM-01           INV-799         John Willis         20181219-0034         GEN-03, GEN-11, GEN-09, CLIM-01           INV-800         Michael Chavez         20181219-0034         GEN-03, GEN-11, GEN-09, CLIM-01           INV-801         John Rath         20181219-0034         GEN-03, GEN-11, GEN-09, CLIM-01           INV-803         Melissa Noriega         20181219-0034         GEN-03, GEN-11, GEN-09, CLIM-01           INV-804         Ken Dixon         20181219-0034         GEN-03, GEN-11, GEN-09, CLIM-01           INV-805         Joan Cunningham         20181219-0034         GEN-03, GEN-11, GEN-09, CLIM-01           INV-806         Debra Johnson         20181219-0034         GEN-03, GEN-11, GEN-09, CLIM-01           INV-806         Mark Goodman         20181219-0034         GEN-03, GEN-11, GEN-09, CLIM-01           INV-807         William Hoenes         20181219-0034         GEN-03, GEN-11, GEN-09, CLIM-01           INV-808	INV-793	Becky Wharton	20181219-0034	GEN-03, GEN-11, GEN-09, CLIM-01
INV-796         Robin Sherwin         20181219-0034         GEN-03, GEN-11, GEN-09, CLIM-01           INV-797         George Duncan         20181219-0034         GEN-03, GEN-11, GEN-09, CLIM-01           INV-798         Amanda Kay         20181219-0034         GEN-03, GEN-11, GEN-09, CLIM-01           INV-799         John Willis         20181219-0034         GEN-03, GEN-11, GEN-09, CLIM-01           INV-800         Michael Chavez         20181219-0034         GEN-03, GEN-11, GEN-09, CLIM-01           INV-801         John Rath         20181219-0034         GEN-03, GEN-11, GEN-09, CLIM-01           INV-802         Rick Cruz         20181219-0034         GEN-03, GEN-11, GEN-09, CLIM-01           INV-803         Melissa Noriega         20181219-0034         GEN-03, GEN-11, GEN-09, CLIM-01           INV-804         Ken Dixon         20181219-0034         GEN-03, GEN-11, GEN-09, CLIM-01           INV-805         Joan Cunningham         20181219-0034         GEN-03, GEN-11, GEN-09, CLIM-01           INV-806         Debra Johnson         20181219-0034         GEN-03, GEN-11, GEN-09, CLIM-01           INV-807         William Hoenes         20181219-0034         GEN-03, GEN-11, GEN-09, CLIM-01           INV-809         Mary D. Cartwright         20181219-0034         GEN-03, GEN-11, GEN-09, CLIM-01           INV-810	INV-794	Molly Neeley	20181219-0034	GEN-03, GEN-11, GEN-09, CLIM-01
INV-797         George Duncan         20181219-0034         GEN-03, GEN-11, GEN-09, CLIM-01           INV-798         Amanda Kay         20181219-0034         GEN-03, GEN-11, GEN-09, CLIM-01           INV-799         John Willis         20181219-0034         GEN-03, GEN-11, GEN-09, CLIM-01           INV-800         Michael Chavez         20181219-0034         GEN-03, GEN-11, GEN-09, CLIM-01           INV-801         John Rath         20181219-0034         GEN-03, GEN-11, GEN-09, CLIM-01           INV-802         Rick Cruz         20181219-0034         GEN-03, GEN-11, GEN-09, CLIM-01           INV-803         Melissa Noriega         20181219-0034         GEN-03, GEN-11, GEN-09, CLIM-01           INV-804         Ken Dixon         20181219-0034         GEN-03, GEN-11, GEN-09, CLIM-01           INV-805         Joan Cunningham         20181219-0034         GEN-03, GEN-11, GEN-09, CLIM-01           INV-806         Debra Johnson         20181219-0034         GEN-03, GEN-11, GEN-09, CLIM-01           INV-807         William Hoenes         20181219-0034         GEN-03, GEN-11, GEN-09, CLIM-01           INV-808         Mark Goodman         20181219-0034         GEN-03, GEN-11, GEN-09, CLIM-01           INV-810         Amanda Mahfood         20181219-0034         GEN-03, GEN-11, GEN-09, CLIM-01           INV-811	INV-795	Laurie Ward	20181219-0034	GEN-03, GEN-11, GEN-09, CLIM-01
INV-798         Amanda Kay         20181219-0034         GEN-03, GEN-11, GEN-09, CLIM-01           INV-799         John Willis         20181219-0034         GEN-03, GEN-11, GEN-09, CLIM-01           INV-800         Michael Chavez         20181219-0034         GEN-03, GEN-11, GEN-09, CLIM-01           INV-801         John Rath         20181219-0034         GEN-03, GEN-11, GEN-09, CLIM-01           INV-803         Melissa Noriega         20181219-0034         GEN-03, GEN-11, GEN-09, CLIM-01           INV-804         Ken Dixon         20181219-0034         GEN-03, GEN-11, GEN-09, CLIM-01           INV-805         Joan Cunningham         20181219-0034         GEN-03, GEN-11, GEN-09, CLIM-01           INV-806         Debra Johnson         20181219-0034         GEN-03, GEN-11, GEN-09, CLIM-01           INV-807         William Hoenes         20181219-0034         GEN-03, GEN-11, GEN-09, CLIM-01           INV-808         Mark Goodman         20181219-0034         GEN-03, GEN-11, GEN-09, CLIM-01           INV-809         Mary D. Cartwright         20181219-0034         GEN-03, GEN-11, GEN-09, CLIM-01           INV-810         Amanda Mahfood         20181219-0034         GEN-03, GEN-11, GEN-09, CLIM-01           INV-810         Amanda Mahfood         20181219-0034         GEN-03, GEN-11, GEN-09, CLIM-01           INV-811 </td <td>INV-796</td> <td>Robin Sherwin</td> <td>20181219-0034</td> <td>GEN-03, GEN-11, GEN-09, CLIM-01</td>	INV-796	Robin Sherwin	20181219-0034	GEN-03, GEN-11, GEN-09, CLIM-01
INV-799         John Willis         20181219-0034         GEN-03, GEN-11, GEN-09, CLIM-01           INV-800         Michael Chavez         20181219-0034         GEN-03, GEN-11, GEN-09, CLIM-01           INV-801         John Rath         20181219-0034         GEN-03, GEN-11, GEN-09, CLIM-01           INV-802         Rick Cruz         20181219-0034         GEN-03, GEN-11, GEN-09, CLIM-01           INV-803         Melissa Noriega         20181219-0034         GEN-03, GEN-11, GEN-09, CLIM-01           INV-804         Ken Dixon         20181219-0034         GEN-03, GEN-11, GEN-09, CLIM-01           INV-805         Joan Cunningham         20181219-0034         GEN-03, GEN-11, GEN-09, CLIM-01           INV-806         Debra Johnson         20181219-0034         GEN-03, GEN-11, GEN-09, CLIM-01           INV-807         William Hoenes         20181219-0034         GEN-03, GEN-11, GEN-09, CLIM-01           INV-808         Mark Goodman         20181219-0034         GEN-03, GEN-11, GEN-09, CLIM-01           INV-808         Mark Goodman         20181219-0034         GEN-03, GEN-11, GEN-09, CLIM-01           INV-808         Markand Mahfood         20181219-0034         GEN-03, GEN-11, GEN-09, CLIM-01           INV-810         Amanda Mahfood         20181219-0034         GEN-03, GEN-11, GEN-09, CLIM-01           INV-811	INV-797	George Duncan	20181219-0034	GEN-03, GEN-11, GEN-09, CLIM-01
INV-800         Michael Chavez         20181219-0034         GEN-03, GEN-11, GEN-09, CLIM-01           INV-801         John Rath         20181219-0034         GEN-03, GEN-11, GEN-09, CLIM-01           INV-802         Rick Cruz         20181219-0034         GEN-03, GEN-11, GEN-09, CLIM-01           INV-803         Melissa Noriega         20181219-0034         GEN-03, GEN-11, GEN-09, CLIM-01           INV-804         Ken Dixon         20181219-0034         GEN-03, GEN-11, GEN-09, CLIM-01           INV-805         Joan Cunningham         20181219-0034         GEN-03, GEN-11, GEN-09, CLIM-01           INV-806         Debra Johnson         20181219-0034         GEN-03, GEN-11, GEN-09, CLIM-01           INV-807         William Hoenes         20181219-0034         GEN-03, GEN-11, GEN-09, CLIM-01           INV-808         Mark Goodman         20181219-0034         GEN-03, GEN-11, GEN-09, CLIM-01           INV-809         Mary D. Cartwright         20181219-0034         GEN-03, GEN-11, GEN-09, CLIM-01           INV-810         Amanda Mahfood         20181219-0034         GEN-03, GEN-11, GEN-09, CLIM-01           INV-810         Amanda Mahfood         20181219-0034         GEN-03, GEN-11, GEN-09, CLIM-01           INV-811         Patricia Beltran         20181219-0034         GEN-03, GEN-11, GEN-09, CLIM-01           INV-8	INV-798	Amanda Kay	20181219-0034	GEN-03, GEN-11, GEN-09, CLIM-01
INV-801         John Rath         20181219-0034         GEN-08, GEN-03, GEN-11, GEN-09, CLIM-01           INV-802         Rick Cruz         20181219-0034         GEN-03, GEN-11, GEN-09, CLIM-01           INV-803         Melissa Noriega         20181219-0034         GEN-03, GEN-11, GEN-09, CLIM-01           INV-804         Ken Dixon         20181219-0034         GEN-03, GEN-11, GEN-09, CLIM-01           INV-805         Joan Cunningham         20181219-0034         GEN-03, GEN-11, GEN-09, CLIM-01           INV-806         Debra Johnson         20181219-0034         GEN-03, GEN-11, GEN-09, CLIM-01           INV-806         Debra Johnson         20181219-0034         GEN-03, GEN-11, GEN-09, CLIM-01           INV-807         William Hoenes         20181219-0034         GEN-03, GEN-11, GEN-09, CLIM-01           INV-808         Mark Goodman         20181219-0034         GEN-03, GEN-11, GEN-09, CLIM-01           INV-809         Mary D. Cartwright         20181219-0034         GEN-03, GEN-11, GEN-09, CLIM-01           INV-810         Amanda Mahfood         20181219-0034         GEN-03, GEN-11, GEN-09, CLIM-01           INV-818         Sandra Lira         20181219-0034         GEN-03, GEN-11, GEN-09, CLIM-01           INV-811         Patricia Beltran         20181219-0035         GEN-03, GEN-11, GEN-09, CLIM-01           I	INV-799	John Willis	20181219-0034	GEN-03, GEN-11, GEN-09, CLIM-01
INV-802         Rick Cruz         20181219-0034         GEN-03, GEN-11, GEN-09, CLIM-01           INV-803         Melissa Noriega         20181219-0034         GEN-03, GEN-11, GEN-09, CLIM-01           INV-804         Ken Dixon         20181219-0034         GEN-03, GEN-11, GEN-09, CLIM-01           INV-805         Joan Cunningham         20181219-0034         GEN-03, GEN-11, GEN-09, CLIM-01           INV-806         Debra Johnson         20181219-0034         GEN-03, GEN-11, GEN-09, CLIM-01           INV-807         William Hoenes         20181219-0034         GEN-03, GEN-11, GEN-09, CLIM-01           INV-808         Mark Goodman         20181219-0034         GEN-03, GEN-11, GEN-09, CLIM-01           INV-809         Mary D. Cartwright         20181219-0034         GEN-03, GEN-11, GEN-09, CLIM-01           INV-810         Amanda Mahfood         20181219-0034         GEN-03, GEN-11, GEN-09, CLIM-01           INV-810         Amanda Mahfood         20181219-0034         GEN-03, GEN-11, GEN-09, CLIM-01           INV-811         Patricia Beltran         20181219-0034         GEN-03, GEN-11, GEN-09, CLIM-01           INV-812         Sandra Lira         20181219-0034         GEN-03, GEN-11, GEN-09, CLIM-01           INV-813         Virginia Downing         20181219-0035         GEN-03, GEN-11, GEN-09, CLIM-01           I	INV-800	Michael Chavez	20181219-0034	GEN-03, GEN-11, GEN-09, CLIM-01
INV-803         Melissa Noriega         20181219-0034         GEN-03, GEN-11, GEN-09, CLIM-01           INV-804         Ken Dixon         20181219-0034         GEN-03, GEN-11, GEN-09, CLIM-01           INV-805         Joan Cunningham         20181219-0034         GEN-03, GEN-11, GEN-09, CLIM-01           INV-806         Debra Johnson         20181219-0034         GEN-03, GEN-11, GEN-09, CLIM-01           INV-807         William Hoenes         20181219-0034         GEN-03, GEN-11, GEN-09, CLIM-01           INV-808         Mark Goodman         20181219-0034         GEN-03, GEN-11, GEN-09, CLIM-01           INV-809         Mary D. Cartwright         20181219-0034         GEN-03, GEN-11, GEN-09, CLIM-01           INV-810         Amanda Mahfood         20181219-0034         GEN-03, GEN-11, GEN-09, CLIM-01           INV-810         Amanda Mahfood         20181219-0034         GEN-03, GEN-11, GEN-09, CLIM-01           INV-811         Patricia Beltran         20181219-0034         GEN-03, GEN-11, GEN-09, CLIM-01           INV-813         Virginia Downing         20181219-0034         GEN-03, GEN-11, GEN-09, CLIM-01           INV-814         Juli Kring         20181219-0035         GEN-03, GEN-11, GEN-09, CLIM-01           INV-815         Lynsey Holland         20181219-0035         GEN-03, GEN-11, GEN-09, CLIM-01           <	INV-801	John Rath	20181219-0034	GEN-08, GEN-03, GEN-11, GEN-09, CLIM-01
INV-804         Ken Dixon         20181219-0034         GEN-03, GEN-11, GEN-09, CLIM-01           INV-805         Joan Cunningham         20181219-0034         GEN-08, GEN-03, GEN-11, GEN-09, CLIM-01           INV-806         Debra Johnson         20181219-0034         GEN-03, GEN-11, GEN-09, CLIM-01           INV-807         William Hoenes         20181219-0034         GEN-03, GEN-11, GEN-09, CLIM-01           INV-808         Mark Goodman         20181219-0034         GEN-03, GEN-11, GEN-09, CLIM-01           INV-809         Mary D. Cartwright         20181219-0034         GEN-03, GEN-11, GEN-09, CLIM-01           INV-810         Amanda Mahfood         20181219-0034         GEN-03, GEN-11, GEN-09, CLIM-01           INV-811         Patricia Beltran         20181219-0034         GEN-03, GEN-11, GEN-09, CLIM-01           INV-811         Patricia Beltran         20181219-0034         GEN-03, GEN-11, GEN-09, CLIM-01           INV-812         Sandra Lira         20181219-0034         GEN-03, GEN-11, GEN-09, CLIM-01           INV-813         Virginia Downing         20181219-0035         GEN-03, GEN-11, GEN-09, CLIM-01           INV-814         Juli Kring         20181219-0035         GEN-03, GEN-11, GEN-09, CLIM-01           INV-815         Lynsey Holland         20181219-0035         GEN-03, GEN-11, GEN-09, CLIM-01	INV-802	Rick Cruz	20181219-0034	GEN-03, GEN-11, GEN-09, CLIM-01
INV-805         Joan Cunningham         20181219-0034         GEN-08, GEN-03, GEN-11, GEN-09, CLIM-01           INV-806         Debra Johnson         20181219-0034         GEN-03, GEN-11, GEN-09, CLIM-01           INV-807         William Hoenes         20181219-0034         GEN-03, GEN-11, GEN-09, CLIM-01           INV-808         Mark Goodman         20181219-0034         GEN-03, GEN-11, GEN-09, CLIM-01           INV-809         Mary D. Cartwright         20181219-0034         GEN-03, GEN-11, GEN-09, CLIM-01           INV-810         Amanda Mahfood         20181219-0034         GEN-03, GEN-11, GEN-09, CLIM-01           INV-811         Patricia Beltran         20181219-0034         GEN-03, GEN-11, GEN-09, CLIM-01           INV-812         Sandra Lira         20181219-0034         GEN-03, GEN-11, GEN-09, CLIM-01           INV-813         Virginia Downing         20181219-0034         GEN-03, GEN-11, GEN-09, CLIM-01           INV-814         Juli Kring         20181219-0035         GEN-03, GEN-11, GEN-09, CLIM-01           INV-815         Lynsey Holland         20181219-0035         GEN-03, GEN-11, GEN-09, CLIM-01           INV-815         Lynsey Holland         20181219-0035         GEN-03, GEN-11, GEN-09, CLIM-01           INV-816         Kathleen Bryson         20181219-0035         GEN-03, GEN-11, GEN-09, CLIM-01	INV-803	Melissa Noriega	20181219-0034	GEN-03, GEN-11, GEN-09, CLIM-01
INV-806         Debra Johnson         20181219-0034         GEN-03, GEN-11, GEN-09, CLIM-01           INV-807         William Hoenes         20181219-0034         GEN-03, GEN-11, GEN-09, CLIM-01           INV-808         Mark Goodman         20181219-0034         GEN-03, GEN-11, GEN-09, CLIM-01           INV-809         Mary D. Cartwright         20181219-0034         GEN-03, GEN-11, GEN-09, CLIM-01           INV-809         Mary D. Cartwright         20181219-0034         GEN-03, GEN-11, GEN-09, CLIM-01           INV-810         Amanda Mahfood         20181219-0034         GEN-03, GEN-11, GEN-09, CLIM-01           INV-811         Patricia Beltran         20181219-0034         GEN-03, GEN-11, GEN-09, CLIM-01           INV-812         Sandra Lira         20181219-0034         GEN-03, GEN-11, GEN-09, CLIM-01           INV-813         Virginia Downing         20181219-0034         GEN-03, GEN-11, GEN-09, CLIM-01           INV-814         Juli Kring         20181219-0035         GEN-03, GEN-11, GEN-09, CLIM-01           INV-815         Lynsey Holland         20181219-0035         GEN-03, GEN-11, GEN-09, CLIM-01           INV-816         Kathleen Bryson         20181219-0035         GEN-03, GEN-11, GEN-09, CLIM-01           INV-817         Doyle Sebesta         20181219-0035         GEN-03, GEN-11, GEN-09, CLIM-01	INV-804	Ken Dixon	20181219-0034	GEN-03, GEN-11, GEN-09, CLIM-01
INV-807         William Hoenes         20181219-0034         GEN-03, GEN-11, GEN-09, CLIM-01           INV-808         Mark Goodman         20181219-0034         GEN-03, GEN-11, GEN-09, CLIM-01           INV-809         Mary D. Cartwright         20181219-0034         GEN-03, GEN-11, GEN-09, CLIM-01           INV-809         Mary D. Cartwright         20181219-0034         GEN-03, GEN-11, GEN-09, CLIM-01           INV-810         Amanda Mahfood         20181219-0034         GEN-03, GEN-11, GEN-09, CLIM-01           INV-811         Patricia Beltran         20181219-0034         GEN-03, GEN-11, GEN-09, CLIM-01           INV-812         Sandra Lira         20181219-0034         GEN-03, GEN-11, GEN-09, CLIM-01           INV-813         Virginia Downing         20181219-0035         GEN-03, GEN-11, GEN-09, CLIM-01           INV-814         Juli Kring         20181219-0035         GEN-03, GEN-11, GEN-09, CLIM-01           INV-815         Lynsey Holland         20181219-0035         GEN-03, GEN-11, GEN-09, CLIM-01           INV-816         Kathleen Bryson         20181219-0035         GEN-03, GEN-11, GEN-09, CLIM-01           INV-817         Doyle Sebesta         20181219-0035         GEN-03, GEN-11, GEN-09, CLIM-01           INV-818         Betsy Lambert         20181219-0035         GEN-03, GEN-11, GEN-09, CLIM-01	INV-805	Joan Cunningham	20181219-0034	GEN-08, GEN-03, GEN-11, GEN-09, CLIM-01
INV-808         Mark Goodman         20181219-0034         GEN-03, GEN-11, GEN-09, CLIM-01           INV-809         Mary D. Cartwright         20181219-0034         GEN-03, GEN-11, GEN-09, CLIM-01           INV-810         Amanda Mahfood         20181219-0034         GEN-03, GEN-11, GEN-09, CLIM-01           INV-810         Patricia Beltran         20181219-0034         GEN-03, GEN-11, GEN-09, CLIM-01           INV-812         Sandra Lira         20181219-0034         GEN-03, GEN-11, GEN-09, CLIM-01           INV-813         Virginia Downing         20181219-0034         GEN-03, GEN-11, GEN-09, CLIM-01           INV-814         Juli Kring         20181219-0035         GEN-03, GEN-11, GEN-09, CLIM-01           INV-815         Lynsey Holland         20181219-0035         GEN-03, GEN-11, GEN-09, CLIM-01           INV-816         Kathleen Bryson         20181219-0035         GEN-03, GEN-11, GEN-09, CLIM-01           INV-817         Doyle Sebesta         20181219-0035         GEN-03, GEN-11, GEN-09, CLIM-01           INV-818         Betsy Lambert         20181219-0035         GEN-03, GEN-11, GEN-09, CLIM-01           INV-819         William Romfh         20181219-0035         GEN-03, GEN-11, GEN-09, CLIM-01           INV-820         Joanna Delgado         20181219-0035         GEN-03, GEN-11, GEN-09, CLIM-01 <t< td=""><td>INV-806</td><td>Debra Johnson</td><td>20181219-0034</td><td>GEN-03, GEN-11, GEN-09, CLIM-01</td></t<>	INV-806	Debra Johnson	20181219-0034	GEN-03, GEN-11, GEN-09, CLIM-01
INV-809         Mary D. Cartwright         20181219-0034         GEN-03, GEN-11, GEN-09, CLIM-01           INV-810         Amanda Mahfood         20181219-0034         GEN-03, GEN-11, GEN-09, CLIM-01           INV-811         Patricia Beltran         20181219-0034         GEN-03, GEN-11, GEN-09, CLIM-01           INV-812         Sandra Lira         20181219-0034         GEN-03, GEN-11, GEN-09, CLIM-01           INV-813         Virginia Downing         20181219-0034         GEN-03, GEN-11, GEN-09, CLIM-01           INV-814         Juli Kring         20181219-0035         GEN-03, GEN-11, GEN-09, CLIM-01           INV-815         Lynsey Holland         20181219-0035         GEN-03, GEN-11, GEN-09, CLIM-01           INV-816         Kathleen Bryson         20181219-0035         GEN-03, GEN-11, GEN-09, CLIM-01           INV-817         Doyle Sebesta         20181219-0035         GEN-03, GEN-11, GEN-09, CLIM-01           INV-818         Betsy Lambert         20181219-0035         GEN-03, GEN-11, GEN-09, CLIM-01           INV-819         William Romfh         20181219-0035         GEN-03, GEN-11, GEN-09, CLIM-01           INV-820         Joanna Delgado         20181219-0035         GEN-03, GEN-11, GEN-09, CLIM-01           INV-821         Sherry Andresen         20181219-0035         GEN-03, GEN-11, GEN-09, CLIM-01	INV-807	William Hoenes	20181219-0034	GEN-03, GEN-11, GEN-09, CLIM-01
INV-810Amanda Mahfood20181219-0034GEN-03, GEN-11, GEN-09, CLIM-01INV-811Patricia Beltran20181219-0034GEN-03, GEN-11, GEN-09, CLIM-01INV-812Sandra Lira20181219-0034GEN-03, GEN-11, GEN-09, CLIM-01INV-813Virginia Downing20181219-0034GEN-03, GEN-11, GEN-09, CLIM-01INV-814Juli Kring20181219-0035GEN-03, GEN-11, GEN-09, CLIM-01INV-815Lynsey Holland20181219-0035GEN-03, GEN-11, GEN-09, CLIM-01INV-816Kathleen Bryson20181219-0035GEN-03, GEN-11, GEN-09, CLIM-01INV-817Doyle Sebesta20181219-0035GEN-03, GEN-11, GEN-09, CLIM-01INV-818Betsy Lambert20181219-0035GEN-03, GEN-11, GEN-09, CLIM-01INV-819William Romfh20181219-0035GEN-03, GEN-11, GEN-09, CLIM-01INV-820Joanna Delgado20181219-0035GEN-03, GEN-11, GEN-09, CLIM-01INV-821Sherry Andresen20181219-0035GEN-03, GEN-11, GEN-09, CLIM-01INV-822Jeanne Jordan20181219-0035GEN-03, GEN-11, GEN-09, CLIM-01	INV-808	Mark Goodman	20181219-0034	GEN-03, GEN-11, GEN-09, CLIM-01
INV-811Patricia Beltran20181219-0034GEN-03, GEN-11, GEN-09, CLIM-01INV-812Sandra Lira20181219-0034GEN-03, GEN-11, GEN-09, CLIM-01INV-813Virginia Downing20181219-0034GEN-03, GEN-11, GEN-09, CLIM-01INV-814Juli Kring20181219-0035GEN-03, GEN-11, GEN-09, CLIM-01INV-815Lynsey Holland20181219-0035GEN-03, GEN-11, GEN-09, CLIM-01INV-816Kathleen Bryson20181219-0035GEN-03, GEN-11, GEN-09, CLIM-01INV-817Doyle Sebesta20181219-0035GEN-03, GEN-11, GEN-09, CLIM-01INV-818Betsy Lambert20181219-0035GEN-03, GEN-11, GEN-09, CLIM-01INV-820Joanna Delgado20181219-0035GEN-03, GEN-11, GEN-09, CLIM-01INV-821Sherry Andresen20181219-0035GEN-03, GEN-11, GEN-09, CLIM-01INV-822Jeanne Jordan20181219-0035GEN-03, GEN-11, GEN-09, CLIM-01	INV-809	Mary D. Cartwright	20181219-0034	GEN-03, GEN-11, GEN-09, CLIM-01
INV-812         Sandra Lira         20181219-0034         GEN-03, GEN-11, GEN-09, CLIM-01           INV-813         Virginia Downing         20181219-0034         GEN-03, GEN-11, GEN-09, CLIM-01           INV-814         Juli Kring         20181219-0035         GEN-03, GEN-11, GEN-09, CLIM-01           INV-815         Lynsey Holland         20181219-0035         GEN-03, GEN-11, GEN-09, CLIM-01           INV-816         Kathleen Bryson         20181219-0035         GEN-03, GEN-11, GEN-09, CLIM-01           INV-817         Doyle Sebesta         20181219-0035         GEN-03, GEN-11, GEN-09, CLIM-01           INV-818         Betsy Lambert         20181219-0035         GEN-03, GEN-11, GEN-09, CLIM-01           INV-819         William Romfh         20181219-0035         GEN-03, GEN-11, GEN-09, CLIM-01           INV-820         Joanna Delgado         20181219-0035         GEN-03, GEN-11, GEN-09, CLIM-01           INV-821         Sherry Andresen         20181219-0035         GEN-03, GEN-11, GEN-09, CLIM-01           INV-822         Jeanne Jordan         20181219-0035         GEN-03, GEN-11, GEN-09, CLIM-01	INV-810	Amanda Mahfood	20181219-0034	GEN-03, GEN-11, GEN-09, CLIM-01
INV-813         Virginia Downing         20181219-0034         GEN-03, GEN-11, GEN-09, CLIM-01           INV-814         Juli Kring         20181219-0035         GEN-03, GEN-11, GEN-09, CLIM-01           INV-815         Lynsey Holland         20181219-0035         GEN-03, GEN-11, GEN-09, CLIM-01           INV-816         Kathleen Bryson         20181219-0035         GEN-03, GEN-11, GEN-09, CLIM-01           INV-816         Kathleen Bryson         20181219-0035         GEN-03, GEN-11, GEN-09, CLIM-01           INV-817         Doyle Sebesta         20181219-0035         GEN-03, GEN-11, GEN-09, CLIM-01           INV-818         Betsy Lambert         20181219-0035         GEN-03, GEN-11, GEN-09, CLIM-01           INV-819         William Romfh         20181219-0035         GEN-03, GEN-11, GEN-09, CLIM-01           INV-820         Joanna Delgado         20181219-0035         GEN-03, GEN-11, GEN-09, CLIM-01           INV-821         Sherry Andresen         20181219-0035         GEN-03, GEN-11, GEN-09, CLIM-01           INV-822         Jeanne Jordan         20181219-0035         GEN-03, GEN-11, GEN-09, CLIM-01	INV-811	Patricia Beltran	20181219-0034	GEN-03, GEN-11, GEN-09, CLIM-01
INV-814         Juli Kring         20181219-0035         GEN-03, GEN-11, GEN-09, CLIM-01           INV-815         Lynsey Holland         20181219-0035         GEN-08, GEN-03, GEN-11, GEN-09, CLIM-01           INV-816         Kathleen Bryson         20181219-0035         GEN-03, GEN-11, GEN-09, CLIM-01           INV-816         Kathleen Bryson         20181219-0035         GEN-03, GEN-11, GEN-09, CLIM-01           INV-817         Doyle Sebesta         20181219-0035         GEN-03, GEN-11, GEN-09, CLIM-01           INV-818         Betsy Lambert         20181219-0035         GEN-03, GEN-11, GEN-09, CLIM-01           INV-819         William Romfh         20181219-0035         GEN-03, GEN-11, GEN-09, CLIM-01           INV-820         Joanna Delgado         20181219-0035         GEN-03, GEN-11, GEN-09, CLIM-01           INV-821         Sherry Andresen         20181219-0035         GEN-03, GEN-11, GEN-09, CLIM-01           INV-822         Jeanne Jordan         20181219-0035         GEN-03, GEN-11, GEN-09, CLIM-01	INV-812	Sandra Lira	20181219-0034	GEN-03, GEN-11, GEN-09, CLIM-01
INV-815         Lynsey Holland         20181219-0035         GEN-08, GEN-03, GEN-11, GEN-09, CLIM-01           INV-816         Kathleen Bryson         20181219-0035         GEN-03, GEN-11, GEN-09, CLIM-01           INV-817         Doyle Sebesta         20181219-0035         GEN-03, GEN-11, GEN-09, CLIM-01           INV-818         Betsy Lambert         20181219-0035         GEN-03, GEN-11, GEN-09, CLIM-01           INV-819         William Romfh         20181219-0035         GEN-03, GEN-11, GEN-09, CLIM-01           INV-820         Joanna Delgado         20181219-0035         GEN-03, GEN-11, GEN-09, CLIM-01           INV-821         Sherry Andresen         20181219-0035         GEN-03, GEN-11, GEN-09, CLIM-01           INV-822         Jeanne Jordan         20181219-0035         GEN-03, GEN-11, GEN-09, CLIM-01	INV-813	Virginia Downing	20181219-0034	GEN-03, GEN-11, GEN-09, CLIM-01
INV-816         Kathleen Bryson         20181219-0035         GEN-03, GEN-11, GEN-09, CLIM-01           INV-817         Doyle Sebesta         20181219-0035         GEN-03, GEN-11, GEN-09, CLIM-01           INV-818         Betsy Lambert         20181219-0035         GEN-03, GEN-11, GEN-09, CLIM-01           INV-819         William Romfh         20181219-0035         GEN-03, GEN-11, GEN-09, CLIM-01           INV-820         Joanna Delgado         20181219-0035         GEN-03, GEN-11, GEN-09, CLIM-01           INV-821         Sherry Andresen         20181219-0035         GEN-03, GEN-11, GEN-09, CLIM-01           INV-822         Jeanne Jordan         20181219-0035         GEN-03, GEN-11, GEN-09, CLIM-01	INV-814	Juli Kring	20181219-0035	GEN-03, GEN-11, GEN-09, CLIM-01
INV-817         Doyle Sebesta         20181219-0035         GEN-03, GEN-11, GEN-09, CLIM-01           INV-818         Betsy Lambert         20181219-0035         GEN-03, GEN-11, GEN-09, CLIM-01           INV-819         William Romfh         20181219-0035         GEN-03, GEN-11, GEN-09, CLIM-01           INV-820         Joanna Delgado         20181219-0035         GEN-03, GEN-11, GEN-09, CLIM-01           INV-821         Sherry Andresen         20181219-0035         GEN-03, GEN-11, GEN-09, CLIM-01           INV-822         Jeanne Jordan         20181219-0035         GEN-03, GEN-11, GEN-09, CLIM-01	INV-815	Lynsey Holland	20181219-0035	GEN-08, GEN-03, GEN-11, GEN-09, CLIM-01
INV-818         Betsy Lambert         20181219-0035         GEN-03, GEN-11, GEN-09, CLIM-01           INV-819         William Romfh         20181219-0035         GEN-03, GEN-11, GEN-09, CLIM-01           INV-820         Joanna Delgado         20181219-0035         GEN-03, GEN-11, GEN-09, CLIM-01           INV-821         Sherry Andresen         20181219-0035         GEN-03, GEN-11, GEN-09, CLIM-01           INV-822         Jeanne Jordan         20181219-0035         GEN-03, GEN-11, GEN-09, CLIM-01	INV-816	Kathleen Bryson	20181219-0035	GEN-03, GEN-11, GEN-09, CLIM-01
INV-819         William Romfh         20181219-0035         GEN-03, GEN-11, GEN-09, CLIM-01           INV-820         Joanna Delgado         20181219-0035         GEN-03, GEN-11, GEN-09, CLIM-01           INV-821         Sherry Andresen         20181219-0035         GEN-03, GEN-11, GEN-09, CLIM-01           INV-822         Jeanne Jordan         20181219-0035         GEN-03, GEN-11, GEN-09, CLIM-01	INV-817	Doyle Sebesta	20181219-0035	GEN-03, GEN-11, GEN-09, CLIM-01
INV-820         Joanna Delgado         20181219-0035         GEN-03, GEN-11, GEN-09, CLIM-01           INV-821         Sherry Andresen         20181219-0035         GEN-03, GEN-11, GEN-09, CLIM-01           INV-822         Jeanne Jordan         20181219-0035         GEN-03, GEN-11, GEN-09, CLIM-01	INV-818	Betsy Lambert	20181219-0035	GEN-03, GEN-11, GEN-09, CLIM-01
INV-821         Sherry Andresen         20181219-0035         GEN-03, GEN-11, GEN-09, CLIM-01           INV-822         Jeanne Jordan         20181219-0035         GEN-03, GEN-11, GEN-09, CLIM-01	INV-819	William Romfh	20181219-0035	GEN-03, GEN-11, GEN-09, CLIM-01
INV-822         Jeanne Jordan         20181219-0035         GEN-03, GEN-11, GEN-09, CLIM-01	INV-820	Joanna Delgado	20181219-0035	GEN-03, GEN-11, GEN-09, CLIM-01
	INV-821	Sherry Andresen	20181219-0035	GEN-03, GEN-11, GEN-09, CLIM-01
INV-823 Joan Allison 20181219-0035 GEN-03, GEN-11, GEN-09, CLIM-01	INV-822	Jeanne Jordan	20181219-0035	GEN-03, GEN-11, GEN-09, CLIM-01
	INV-823	Joan Allison	20181219-0035	GEN-03, GEN-11, GEN-09, CLIM-01

Letter Code	<b>Commenter Name/Affiliation</b>	Accession Number	Comment Code(s)
INV-824	Tracy Simmons	20181219-0035	GEN-03, GEN-11, GEN-09, CLIM-01
INV-825	Catherine Willmann	20181219-0035	GEN-03, GEN-11, GEN-09, CLIM-01
INV-826	Brittney Collins	20181219-0035	GEN-03, GEN-11, GEN-09, CLIM-01
INV-827	Tria Shaffer	20181219-0035	GEN-03, GEN-11, GEN-09, CLIM-01
INV-828	Bianca Gallegos	20181219-0035	GEN-03, GEN-11, GEN-09, CLIM-01
INV-829	Sara Burden-Mcclure	20181219-0035	GEN-03, GEN-11, GEN-09, CLIM-01
INV-830	Alice Perez	20181219-0035	GEN-03, GEN-11, GEN-09, CLIM-01
INV-831	Christina Esmahan	20181219-0035	GEN-03, GEN-11, GEN-09, CLIM-01
INV-832	Molly Rooke	20181219-0035	GEN-03, GEN-11, GEN-09, CLIM-01
INV-833	Karen Arceri	20181219-0035	GEN-03, GEN-11, GEN-09, CLIM-01
INV-834	Susan Cooper	20181219-0035	GEN-03, GEN-11, GEN-09, CLIM-01
INV-835	Robert Bauer	20181219-0035	GEN-03, GEN-11, GEN-09, CLIM-01
INV-836	Deena Berg	20181219-0035	GEN-03, GEN-11, GEN-09, CLIM-01
INV-837	Kimmo Virtanen	20181219-0035	GEN-03, GEN-11, GEN-09, CLIM-01
INV-838	Bonni Scudder	20181219-0035	GEN-03, GEN-11, GEN-09, CLIM-01
INV-839	Karen Naumann	20181219-0036	GEN-03, GEN-11, GEN-09, CLIM-01
INV-840	William Michael	20181219-0036	GEN-03, GEN-11, GEN-09, CLIM-01
INV-841	Clarisa Rostro	20181219-0036	GEN-03, GEN-11, GEN-09, CLIM-01
INV-842	Penny Hartwell	20181219-0036	GEN-03, GEN-11, GEN-09, CLIM-01
INV-843	Leslie Hopkins	20181219-0036	GEN-03, GEN-11, GEN-09, CLIM-01
INV-844	Cameron Babberney	20181219-0036	GEN-03, GEN-11, GEN-09, CLIM-01
INV-845	Gil Pritchett	20181219-0036	GEN-03, GEN-11, GEN-09, CLIM-01
INV-846	Gloria Silva	20181219-0036	GEN-03, GEN-11, GEN-09, CLIM-01
INV-847	Terri McNeal	20181219-0036	GEN-03, GEN-11, GEN-09, CLIM-01
INV-848	Sheila Simpson	20181219-0036	GEN-03, GEN-11, GEN-09, CLIM-01
INV-849	Not Provided	20181219-0036	GEN-03, GEN-11, GEN-09, CLIM-01
INV-850	Jeanne Kyser	20181219-0036	GEN-03, GEN-11, GEN-09, CLIM-01
INV-851	Elizabeth Burton	20181219-0036	GEN-03, GEN-11, GEN-09, CLIM-01
INV-852	Deana Phillips	20181219-0036	GEN-03, GEN-11, GEN-09, CLIM-01
INV-853	Terry Burton	20181219-0036	GEN-03, GEN-11, GEN-09, CLIM-01
INV-854	Derek Luft	20181219-0036	GEN-03, GEN-11, GEN-09, CLIM-01
INV-855	Alice Kuchenthal	20181219-0036	GEN-03, GEN-11, GEN-09, CLIM-01
INV-856	Sheyla Mendoza	20181219-0036	GEN-03, GEN-11, GEN-09, CLIM-01

Letter Code	<b>Commenter Name/Affiliation</b>	Accession Number	Comment Code(s)
INV-857	Mike Johnson	20181219-0036	GEN-03, GEN-11, GEN-09, CLIM-01
INV-858	Marla Hanks	20181219-0036	GEN-03, GEN-11, GEN-09, CLIM-01
INV-859	Carolina Casas	20181219-0036	GEN-03, GEN-11, GEN-09, CLIM-01
INV-860	Todd Teulon	20181219-0036	GEN-03, GEN-11, GEN-09, CLIM-01
INV-861	Melodie Palmer	20181219-0036	GEN-03, GEN-11, GEN-09, CLIM-01
INV-862	Kristina Williams	20181219-0036	GEN-03, GEN-11, GEN-09, CLIM-01
INV-863	Angela Barrera	20181219-0036	GEN-08, GEN-03, GEN-11, GEN-09, CLIM-01
INV-864	Christina Scattergood	20181219-0037	GEN-03, GEN-11, GEN-09, CLIM-01
INV-865	Connie Leblanc	20181219-0037	GEN-03, GEN-11, GEN-09, CLIM-01
INV-866	William Cook	20181219-0037	GEN-08, GEN-03, GEN-11, GEN-09, CLIM-01
INV-867	Sarah Page	20181219-0037	GEN-03, GEN-11, GEN-09, CLIM-01
INV-868	Mark Monger	20181219-0037	GEN-03, GEN-11, GEN-09, CLIM-01
INV-869	Craig Liebendorfer	20181219-0037	GEN-08, GEN-03, GEN-11, GEN-09, CLIM-01
INV-870	Erika Shea	20181219-0037	GEN-03, GEN-11, GEN-09, CLIM-01
INV-871	Mary Celaya	20181219-0037	GEN-08, GEN-03, GEN-11, GEN-09, CLIM-01
INV-872	John Fisher	20181219-0037	GEN-08, GEN-03, GEN-11, GEN-09, CLIM-01
INV-873	John Rooney	20181219-0037	GEN-03, GEN-11, GEN-09, CLIM-01
INV-874	Marie Norrell	20181219-0037	GEN-03, GEN-11, GEN-09, CLIM-01
INV-875	Jessimikuh Shhboom	20181219-0037	GEN-03, GEN-11, GEN-09, CLIM-01
INV-876	Felipe-Andres Piedra	20181219-0037	GEN-03, GEN-11, GEN-09, CLIM-01
INV-877	James Lipsey	20181219-0037	GEN-03, GEN-11, GEN-09, CLIM-01
INV-878	Mittie Hinz	20181219-0037	GEN-03, GEN-11, GEN-09, CLIM-01
INV-879	Ann Mcgory	20181219-0037	GEN-03, GEN-11, GEN-09, CLIM-01
INV-880	Tayyab Malik	20181219-0037	GEN-14, GEN-03, GEN-11, GEN-09, CLIM-01
INV-881	Mary Mueller	20181219-0037	GEN-03, GEN-11, GEN-09, CLIM-01
INV-882	Corliss Crabtree	20181219-0037	GEN-03, GEN-11, GEN-09, CLIM-01
INV-883	P Leal	20181219-0037	GEN-03, GEN-11, GEN-09, CLIM-01
INV-884	Bill France	20181219-0037	GEN-03, GEN-11, GEN-09, CLIM-01
INV-885	Cliff Perkins	20181219-0037	GEN-03, GEN-11, GEN-09, CLIM-01
INV-886	Betty Alex	20181219-0037	GEN-03, GEN-11, GEN-09, CLIM-01
INV-887	Rose Morris	20181219-0037	GEN-03, GEN-11, GEN-09, CLIM-01
INV-888	Alexander Helou	20181219-0037	GEN-03, GEN-11, GEN-09, CLIM-01
INV-889	John Young	20181218-5034	CLIM-01, GEN-26

Letter Code	<b>Commenter Name/Affiliation</b>	Accession Number	Comment Code(s)
INV-890	William Berg	20181218-5035	CLIM-03, GEN-27, WET-02, SAFE-07, CLIM-04, GEN-03
INV-891	Bob Hendricks	20181217-5046	GEN-03
INV-892	Ying Hong	20181217-5057	GEN-03
INV-893	Bruce Naylor	20181217-5057	GEN-03
INV-894	Lisa Ni	20181217-5057	GEN-03, GEN-09
INV-895	Joe Stone	20181217-5057	SAFE-04, SAFE-12, GEN-08, CLIM-01
INV-896	Kate Mathis	20181217-5058	GEN-03, GEN-09
INV-897	Airon Wills	20181217-5058	GEN-03
INV-898	Peter Beck	20181217-5058	GEN-09
INV-899	Eileen Pacer	20181217-5058	GEN-03
INV-900	Deborah Way-Salinas	20181217-5058	GEN-03
INV-901	Timothy Bray	20181217-5064	GEN-03, CLIM-01, GEN-08
INV-902	Kathleen Espinosa	20181217-5064	GEN-03, GEN-09, CLIM-01
INV-903	Caron Philipson	20181217-5064	GEN-09
INV-904	Harmony Lambraw	20181217-5064	GEN-03
INV-905	Patricia Davis	20181217-5064	GEN-03
INV-906	Chris Carson	20181217-5065	GEN-03
INV-907	Joan McQueen	20181217-5065	GEN-03, GEN-08
INV-908	Janet Hill	20181217-5065	GEN-03
INV-909	Flora de la Fuente	20181217-5065	GEN-03, AIR-01
INV-910	Mary Lupo	20181217-5065	GEN-09
INV-911	Brett Youngblood	20181217-5068	AIR-02, SAFE-01
INV-912	Arvind Haran	20181217-5068	SOCIO-16
INV-913	Tami Wilkinson	20181217-5068	GEN-09
INV-914	Kim Dean	20181217-5068	GEN-03
INV-916	John Youn	20190204-5088	GEN-23
Public Comment	t Session		
PCS-001	Thomas Jaudzemis	20190102-4005	SOCIO-01, GEN-03, SOCIO-03, CLIM-01
PCS-002	Lela Burnell Korab	20190102-4005	SOCIO-06, AQU-16
PCS-003	Theresa Rudolph	20190102-4005	GEN-09, SOCIO-0, SURF-01, SAFE-03, AIR-01, GEN-03, SOCIO-06, SOCIO-01, SOCIO-20, ALTS-01, AIR-01
PCS-004	Andrea Hance	20190102-4005	GEN-03, SOCIO-06, SAFE-26, SOCIO-01, SOCIO-06

AQU-01, WET-01, AQU-10, CI-03, GEN-06           PCS-006         Jennie McBride         20190102-4005         AIR-01, SAFE-12, SAFE-03, SOCIO-06           PCS-007         Ed McBride         20190102-4005         SAFE-12, AIR-02, SAFE-03, SOCIO-06           PCS-008         Gail Tschirhart         20190102-4005         SAFE-12, AIR-02, SAFE-03           PCS-009         Rene Valdez         20190102-4005         GEN-01           PCS-010         Mary Branch         20190102-4005         SOCIO-28, GEN-03, GEN-04, GEN-05           PCS-011         James Bathurst         20190102-4005         SOCIO-28, GEN-03, SOCIO-01, SAFE-02, SOCIO-02           PCS-011         James Bathurst         20190102-4005         SOCIO-28, GEN-03, AIR-03, GEN-04, GEN-04, CILM-01, CI-01, GEN-03, AIR-03, GEN-23           PCS-012         Marianne Poythress         20190102-4005         GCIO-01, GEN-03, AIR-02, SAFE-06           PCS-013         Glenn Boward         20190102-4005         SOCIO-01, GEN-03, AIR-02, SAFE-06           PCS-014         Dr. Shelly Sembler         20190102-4005         SOCIO-01, SAFE-02, SOCIO-06, GEN-03, GEN-04, WET-03           PCS-015         Jaama Ward         20190102-4005         GEN-18, SAFE-28         SOCIO-02, SAFE-03           PCS-016         Marta Elena Pena         20190102-4005         GEN-10, SAFE-12, TES-04, TES-02, SOCIO-02	Letter Code	<b>Commenter Name/Affiliation</b>	Accession Number	Comment Code(s)
PCS-006         Jennie McBride         20190102-4005         AIR-01, SAFE-12, SAFE-03, SOCIO-06           PCS-007         Ed McBride         20190102-4005         SAFE-12, AIR-02, SAFE-06           PCS-008         Gail Tschirhart         20190102-4005         SAFE-12, AIR-02, WILD-01, AIR-01, SAFE-03           PCS-009         Renc Valdez         20190102-4005         GEN-01           PCS-010         Mary Branch         20190102-4005         SOCIO-28, GEN-03, SOCIO-01, SAFE-02, SOCIO-02           PCS-011         James Bathurst         20190102-4005         SOCIO-28, GEN-03, SOCIO-01, SAFE-02, SOCIO-02           PCS-012         Marianne Poythress         20190102-4005         GEN-04, GEN-03, AIR-03, GEN-23, SOCIO-02           PCS-013         Glenn Boward         20190102-4005         GCIO-02, SOCIO-01, SAFE-02, SOCIO-06, GEN-03, AIR-03, GEN-04, WET-03           PCS-015         Joanna Ward         20190102-4005         SOCIO-02, SOCIO-01, SAFE-02, SOCIO-06, GEN-03, GEN-04, WET-03           PCS-015         Joanna Ward         20190102-4005         GEN-10, WILD-01, SAFE-12, TES-04, TES-02, SOCIO-02           PCS-016         Marta Flena Pena         20190102-4005         GEN-10, WILD-01, SAFE-12, TES-04, TES-02, SOCIO-02           PCS-016         Marta Flena Pena         20190102-4005         GEN-18, SAFE-08, SAFE-28           PCS-019         Patricia Rubio	PCS-005	Nytah Burnell	20190102-4005	SAFE-06, GEN-04, VEG-01, WET-02, SOCIO-06, GEN-06, SOIL-02,
PCS-007         Ed McBride         20190102-4005         SAFE-12, AIR-02, SAFE-06           PCS-008         Gail Tschirhart         20190102-4005         SAFE-12, AIR-02, WILD-01, AIR-01, SAFE-03           PCS-009         Rene Valdez         20190102-4005         GEN-01           PCS-010         Mary Branch         20190102-4005         SOCIO-28, GEN-03, GEN-04, GEN-05           PCS-011         James Bathurst         20190102-4005         SOCIO-28, GEN-03, SOCIO-01, SAFE-02, SOCIO-02           PCS-012         Marianne Poythress         20190102-4005         GEN-06, VEG-01, WET-02, AIR-01, GEN-06, CLIM-01, CI-01, GEN-03, AIR-03, GEN-23           PCS-013         Glenn Boward         20190102-4005         GEN-06         SOCIO-02, SOCIO-01, GEN-03, AIR-02, SAFE-06           PCS-014         Dr. Shelly Sembler         20190102-4005         GEN-06, SAFE-12, COCI-06, GEN-03, GEN-04, WET-03           PCS-015         Joanna Ward         20190102-4005         GEN-10, WILD-01, SAFE-12, SOCIO-06, GEN-03, GEN-04, WET-03           PCS-016         Marta Elena Pena         20190102-4005         GEN-10, SAFE-12, CIS, SOCIO-06, GEN-03, GEN-04, GEN-04           PCS-017         Rafael Salazar         20190102-4005         SOCIO-01, SAFE-28           PCS-019         Patricia Rubio         20190102-4005         SOCIO-01, GEN-03           PCS-020         William E. Kenon				AQU-01, WET-01, AQU-10, CI-03, GEN-06
PCS-008         Gail Tschirhart         20190102-4005         SAFE-12, AIR-02, WILD-01, AIR-01, SAFE-03           PCS-009         Rene Valdez         20190102-4005         GEN-01           PCS-010         Mary Branch         20190102-4005         SOCIO-28, GEN-03, GEN-04, GEN-05           PCS-011         Janes Batherst         20190102-4005         SOCIO-28, GEN-03, SOCIO-01, SAFE-02, SOCIO-02           PCS-012         Marianne Poythress         20190102-4005         GEN-04, VEG-01, WET-02, AIR-01, GEN-06, CLIM-01, CI-01, GEN-06, SAFE-07, GEN-03, AIR-02, SAFE-06           PCS-013         Glenn Boward         20190102-4005         SOCIO-02, SOCIO-01, GEN-03, AIR-02, SAFE-06           PCS-014         Dr. Shelly Sembler         20190102-4005         SOCIO-02, SOCIO-01, GEN-03, AIR-02, SAFE-06           PCS-015         Joanna Ward         20190102-4005         SOCIO-01, SAFE-12, TES-04, TES-02, SOCIO-02           PCS-016         Marta Elena Pena         20190102-4005         GEN-10, WILD-01, SAFE-12, TES-04, TES-02, SOCIO-02           PCS-016         Marta Ramirez         20190102-4005         GEN-10, GEN-03           PCS-019         Patricia Rubio         20190102-4005         SOCIO-01, GEN-03           PCS-020         William E. Kenon         20190102-4005         SOCIO-02, GEN-04, SAFE-12           PCS-021         Joseph Cantu         20190102-4005	PCS-006	Jennie McBride	20190102-4005	AIR-01, SAFE-12, SAFE-03, SOCIO-06
PCS-009         Rene Valdez         20190102-4005         GEN-01           PCS-010         Mary Branch         20190102-4005         WILD-01, WILD-04, GEN-03, GEN-04, GEN-05           PCS-011         James Bathurst         20190102-4005         SOCIO-28, GEN-03, SOCIO-01, SAFE-02, SOCIO-02           PCS-012         Marianne Poythress         20190102-4005         GEN-04, VEG-01, WET-02, AIR-01, GEN-06, CLIM-01, CI-01, GEN-06, SAFE-07, GEN-03, AIR-03, GEN-23           PCS-013         Glenn Boward         20190102-4005         GEN-06           PCS-014         Dr. Shelly Sembler         20190102-4005         SOCIO-01, SAFE-07, GEN-03, AIR-02, SAFE-06           PCS-015         Joanna Ward         20190102-4005         GEN-10, WILD-01, SAFE-02, SOCIO-06, GEN-03, GEN-04, WET-03           PCS-016         Marta Elena Pena         20190102-4005         GEN-10, WILD-01, SAFE-02, SOCIO-02, SOCIO-02           PCS-017         Rafuel Salazar         20190102-4005         GEN-18, SAFE-08, SAFE-28           PCS-018         Anita Ramirez         20190102-4005         SOCIO-01, GEN-03           PCS-020         William E. Kenon         20190102-4005         SOCIO-01, GEN-03           PCS-021         Joseph Cantu         20190102-4005         SOCIO-01, SOCIO-04, SOCIO-04           PCS-022         Ivy Hinson         20190102-4005         CLIM-01, SOCIO-04 <td>PCS-007</td> <td>Ed McBride</td> <td>20190102-4005</td> <td>SAFE-12, AIR-02, SAFE-06</td>	PCS-007	Ed McBride	20190102-4005	SAFE-12, AIR-02, SAFE-06
PCS-010         Mary Branch         20190102-4005         WILD-01, WILD-04, GEN-03, GEN-04, GEN-05           PCS-011         James Bathurst         20190102-4005         SOCIO-28, GEN-03, SOCIO-01, SAFE-02, SOCIO-02           PCS-012         Marianne Poythress         20190102-4005         GEN-04, VEG-01, WET-02, AIR-01, GEN-06, CLIM-01, CI-01, GEN-06           PCS-013         Glenn Boward         20190102-4005         GEN-06, SAFE-07, GEN-03, AIR-03, GEN-23           PCS-014         Dr. Shelly Sembler         20190102-4005         SOCIO-02, SOCIO-01, GEN-03, AIR-02, SAFE-06           PCS-015         Jaanan Ward         20190102-4005         SOCIO-01, SAFE-02, SOCIO-06, GEN-03, GEN-04, WET-03           PCS-016         Marta Elena Pena         20190102-4005         GEN-10, WILD-01, SAFE-12, TES-04, TES-02, SOCIO-02           PCS-017         Rafael Salazar         20190102-4005         GEN-10, WILD-01, SAFE-03, SAFE-28           PCS-018         Anita Ramirez         20190102-4005         SOCIO-01, GEN-03           PCS-019         Patricia Rubio         20190102-4005         SOCIO-01, GEN-04, SOCIO-04           PCS-020         William E. Kenon         20190102-4005         SOCIO-01, SOCIO-04           PCS-021         Joseph Cantu         20190102-4005         SOCIO-04, GEN-04, SOCIO-04           PCS-022         Ivy Hinson         20190102-4005	PCS-008	Gail Tschirhart	20190102-4005	SAFE-12, AIR-02, WILD-01, AIR-01, SAFE-03
PCS-011         James Bathurst         20190102-4005         SOCIO-28, GEN-03, SOCIO-01, SAFE-02, SOCIO-02           PCS-012         Marianne Poythress         20190102-4005         GEN-04, VEG-01, WET-02, AIR-01, GEN-06, CLIM-01, CI-01, GEN-06, SAFE-07, GEN-03, AIR-03, GEN-23           PCS-013         Glenn Boward         20190102-4005         SOCIO-02, SOCIO-01, GEN-03, AIR-02, SAFE-06           PCS-014         Dr. Shelly Sembler         20190102-4005         SOCIO-02, SOCIO-01, GEN-03, AIR-02, SAFE-06           PCS-015         Joanna Ward         20190102-4005         WILD-01, SOCIO-01, SAFE-02, SOCIO-06, GEN-03, GEN-04, WET-03           PCS-016         Marta Elena Pena         20190102-4005         GEN-10, WILD-01, SAFE-12, TES-04, TES-02, SOCIO-02           PCS-017         Rafael Salazar         20190102-4005         GEN-10, WILD-01, SAFE-12, TES-04, TES-02, SOCIO-02           PCS-018         Anita Ramirez         20190102-4005         GEN-10, WILD-01, SAFE-12, TES-04, TES-04, TES-02, SOCIO-02           PCS-019         Patricia Rubio         20190102-4005         SOCIO-06, GEN-06, SAFE-12           PCS-020         William E. Kenon         20190102-4005         SOCIO-01, GEN-09, AIR-01           PCS-021         Joseph Cantu         20190102-4005         CLIM-01, SOCIO-01, SOCIO-04           PCS-022         Ivy Hinson         20190102-4005         CLIM-01	PCS-009	Rene Valdez	20190102-4005	GEN-01
PCS-012         Marianne Poythress         20190102-4005         GEN-04, VEG-01, WET-02, AIR-01, GEN-06, CLIM-01, CI-01, GEN-06, SAFE-07, GEN-03, AIR-03, GEN-23           PCS-013         Glenn Boward         20190102-4005         GEN-06         SOCIO-02, SOCIO-01, GEN-03, AIR-02, SAFE-06           PCS-014         Dr. Shelly Sembler         20190102-4005         SOCIO-02, SOCIO-01, GEN-03, AIR-02, SAFE-06           PCS-015         Joanna Ward         20190102-4005         WILD-01, SAFE-02, SOCIO-06, GEN-03, GEN-04, WET-03           PCS-016         Marta Elena Pena         20190102-4005         GEN-10, WILD-01, SAFE-12, TES-04, TES-02, SOCIO-02           PCS-017         Rafael Salazar         20190102-4005         GEN-18, SAFE-08, SAFE-28           PCS-019         Patricia Rubio         20190102-4005         SOCIO-01, GEN-03, SAFE-12           PCS-020         William E. Kenon         20190102-4005         SOCIO-06, GEN-06, SAFE-12           PCS-021         Joseph Cantu         20190102-4005         SOCIO-01, SOCIO-04           PCS-022         Ivy Hinson         20190102-4005         CLIM-01           PCS-023         Doug Faircloth         20190102-4005         GEN-04, WET-02, VEG-01, GEN-10, TES-01           PCS-024         Madeline Sandefur         20190102-4005         GEN-04           PCS-025         Ralph Cowen         20190102-4005 <td>PCS-010</td> <td>Mary Branch</td> <td>20190102-4005</td> <td>WILD-01, WILD-04, GEN-03, GEN-04, GEN-05</td>	PCS-010	Mary Branch	20190102-4005	WILD-01, WILD-04, GEN-03, GEN-04, GEN-05
GEN-06, SAFE-07, GEN-03, AIR-03, GEN-23           PCS-013         Glenn Boward         20190102-4005         GEN-06           PCS-014         Dr. Shelly Sembler         20190102-4005         SOCIO-02, SOCIO-01, GEN-03, AIR-02, SAFE-06           PCS-015         Joanna Ward         20190102-4005         SOCIO-01, SAFE-02, SOCIO-06, GEN-03, GEN-04, WET-03           PCS-016         Marta Elena Pena         20190102-4005         GEN-10, WILD-01, SAFE-12, TES-04, TES-02, SOCIO-02           PCS-017         Rafael Salazar         20190102-4005         GEN-18, SAFE-08, SAFE-28           PCS-018         Anita Ramirez         20190102-4005         AIR-01           PCS-019         Patricia Rubio         20190102-4005         SOCIO-06, GEN-03           PCS-020         William E. Kenon         20190102-4005         SOCIO-06, GEN-04           PCS-021         Joseph Cantu         20190102-4005         SOCIO-07, GEN-03, PARE-12           PCS-022         Ivy Hinson         20190102-4005         SOCIO-06, GEN-04, ME-01           PCS-023         Doug Faircloth         20190102-4005         CLIM-01           PCS-024         Madeline Sandefur         20190102-4005         GEN-04, WET-02, VEG-01, GEN-10, TES-01           PCS-025         Ralph Cowen         20190102-4005         GEN-04, WILD-01         GEN-03, WILD-01	PCS-011	James Bathurst	20190102-4005	SOCIO-28, GEN-03, SOCIO-01, SAFE-02, SOCIO-02
PCS-013         Glenn Boward         20190102-4005         GEN-06           PCS-014         Dr. Shelly Sembler         20190102-4005         SOCIO-02, SOCIO-01, GEN-03, AIR-02, SAFE-06           PCS-015         Joanna Ward         20190102-4005         WILD-01, SOCIO-01, GEN-03, AIR-02, SAFE-06           PCS-016         Marta Elena Pena         20190102-4005         WILD-01, SAFE-02, SOCIO-06, GEN-03, GEN-04, WET-03           PCS-016         Marta Elena Pena         20190102-4005         GEN-18, SAFE-08, SAFE-28           PCS-017         Rafael Salazar         20190102-4005         AIR-01           PCS-019         Patricia Rubio         20190102-4005         SOCIO-01, GEN-03           PCS-020         William E. Kenon         20190102-4005         SOCIO-06, GEN-06, SAFE-12           PCS-021         Joseph Cantu         20190102-4005         SAFE-02, SOCIO-25, GEN-09, AIR-01           PCS-022         Ivy Hinson         20190102-4005         CLIM-01, SOCIO-01, SOCIO-04           PCS-023         Doug Faircloth         20190102-4005         CLIM-01           PCS-024         Madeline Sandefur         20190102-4005         GEN-04, WET-02, VEG-01, GEN-10, TES-01           PCS-025         Ralph Cowen         20190102-4005         GEN-01         PCS-024           PCS-026         Rick Cruz <td< td=""><td>PCS-012</td><td>Marianne Poythress</td><td>20190102-4005</td><td>GEN-04, VEG-01, WET-02, AIR-01, GEN-06, CLIM-01, CI-01,</td></td<>	PCS-012	Marianne Poythress	20190102-4005	GEN-04, VEG-01, WET-02, AIR-01, GEN-06, CLIM-01, CI-01,
PCS-014         Dr. Shelly Sembler         20190102-4005         SOCIO-02, SOCIO-01, GEN-03, AIR-02, SAFE-06           PCS-015         Joanna Ward         20190102-4005         WILD-01, SOCIO-01, SAFE-02, SOCIO-06, GEN-03, GEN-04, WET-03           PCS-016         Marta Elena Pena         20190102-4005         GEN-10, WILD-01, SAFE-12, TES-04, TES-02, SOCIO-02           PCS-017         Rafael Salazar         20190102-4005         GEN-10, WILD-01, SAFE-28           PCS-018         Anita Ramirez         20190102-4005         SOCIO-01, GEN-03           PCS-019         Patricia Rubio         20190102-4005         SOCIO-06, GEN-06, SAFE-12           PCS-020         William E, Kenon         20190102-4005         SOCIO-06, GEN-06, SAFE-12           PCS-021         Joseph Cantu         20190102-4005         SOCIO-01, SOCIO-04           PCS-022         Ivy Hinson         20190102-4005         CLIM-01, SOCIO-04           PCS-023         Doug Faircloth         20190102-4005         GEN-04, WET-02, VEG-01, GEN-10, TES-01           PCS-024         Madeline Sandefur         20190102-4005         GEN-01           PCS-025         Ralph Cowen         20190102-4005         GEN-01           PCS-026         Rick Cruz         20190102-4005         GEN-01           PCS-027         Wanda Reyes         20190102-4005 <td></td> <td></td> <td></td> <td></td>				
PCS-015         Joanna Ward         20190102-4005         WILD-01, SOCIO-01, SAFE-02, SOCIO-06, GEN-03, GEN-04, WET-03           PCS-016         Marta Elena Pena         20190102-4005         GEN-10, WILD-01, SAFE-12, TES-04, TES-02, SOCIO-02           PCS-017         Rafael Salazar         20190102-4005         GEN-18, SAFE-08, SAFE-28           PCS-018         Anita Ramirez         20190102-4005         SOCIO-01, GEN-03           PCS-019         Patricia Rubio         20190102-4005         SOCIO-01, GEN-03           PCS-020         William E, Kenon         20190102-4005         SOCIO-06, GEN-06, AFE-12           PCS-021         Joseph Cantu         20190102-4005         SOCIO-06, GEN-09, AIR-01           PCS-022         Ivy Hinson         20190102-4005         CLIM-01, SOCIO-01, SOCIO-04           PCS-023         Doug Faircloth         20190102-4005         CLIM-01           PCS-024         Madeline Sandefur         20190102-4005         GEN-04, WET-02, VEG-01, GEN-10, TES-01           PCS-025         Ralph Cowen         20190102-4005         GEN-01           PCS-026         Rick Cruz         20190102-4005         GEN-01           PCS-027         Wanda Reyes         20190102-4005         GEN-01, GEN-03           PCS-028         Maile Worrell         20190102-4005         GEN-04, AIR-0	PCS-013	Glenn Boward	20190102-4005	GEN-06
WET-03           PCS-016         Marta Elena Pena         20190102-4005         GEN-10, WILD-01, SAFE-12, TES-04, TES-02, SOCIO-02           PCS-017         Rafael Salazar         20190102-4005         GEN-18, SAFE-08, SAFE-28           PCS-018         Anita Ramirez         20190102-4005         AIR-01           PCS-019         Patricia Rubio         20190102-4005         SOCIO-01, GEN-03           PCS-020         William E. Kenon         20190102-4005         SOCIO-06, GEN-06, SAFE-12           PCS-021         Joseph Cantu         20190102-4005         SAFE-02, SOCIO-07, GEN-09, AIR-01           PCS-022         Ivy Hinson         20190102-4005         CLIM-01, SOCIO-04           PCS-023         Doug Faircloth         20190102-4005         CLIM-01           PCS-024         Madeline Sandefur         20190102-4005         GEN-04, WET-02, VEG-01, GEN-10, TES-01           PCS-025         Ralph Cowen         20190102-4005         GEN-01           PCS-026         Rick Cruz         20190102-4005         GEN-01           PCS-027         Wanda Reyes         20190102-4005         GEN-03, WILD-01           PCS-028         Maile Worrell         20190102-4005         GEN-03, GEN-10, GEN-03           PCS-029         Josette Cruz         20190102-4005         GEN-01, GEN-06 </td <td>PCS-014</td> <td>Dr. Shelly Sembler</td> <td>20190102-4005</td> <td>SOCIO-02, SOCIO-01, GEN-03, AIR-02, SAFE-06</td>	PCS-014	Dr. Shelly Sembler	20190102-4005	SOCIO-02, SOCIO-01, GEN-03, AIR-02, SAFE-06
PCS-016         Marta Elena Pena         20190102-4005         GEN-10, WILD-01, SAFE-12, TES-04, TES-02, SOCIO-02           PCS-017         Rafael Salazar         20190102-4005         GEN-18, SAFE-08, SAFE-28           PCS-018         Anita Ramirez         20190102-4005         AIR-01           PCS-019         Patricia Rubio         20190102-4005         SOCIO-01, GEN-03           PCS-020         William E. Kenon         20190102-4005         SOCIO-06, GEN-06, SAFE-12           PCS-021         Joseph Cantu         20190102-4005         SAFE-02, SOCIO-25, GEN-09, AIR-01           PCS-022         Ivy Hinson         20190102-4005         CLIM-01, SOCIO-04           PCS-023         Doug Faircloth         20190102-4005         GEN-04, WET-02, VEG-01, GEN-10, TES-01           PCS-024         Madeline Sandefur         20190102-4005         GEN-01           PCS-025         Ralph Cowen         20190102-4005         GEN-01           PCS-026         Rick Cruz         20190102-4005         GEN-01           PCS-027         Wanda Reyes         20190102-4005         GEN-01, GEN-03           PCS-028         Maile Worrell         20190102-4005         GEN-01, GEN-03           PCS-029         Josette Cruz         20190102-4005         GEN-01, SOCIO-20, SOCIO-29, SOCIO-15, GEN-07	PCS-015	Joanna Ward	20190102-4005	
PCS-017         Rafael Salazar         20190102-4005         GEN-18, SAFE-08, SAFE-28           PCS-018         Anita Ramirez         20190102-4005         AIR-01           PCS-019         Patricia Rubio         20190102-4005         SOCIO-01, GEN-03           PCS-020         William E. Kenon         20190102-4005         SOCIO-06, GEN-06, SAFE-12           PCS-021         Joseph Cantu         20190102-4005         SAFE-02, SOCIO-25, GEN-09, AIR-01           PCS-022         Ivy Hinson         20190102-4005         CLIM-01, SOCIO-04           PCS-023         Doug Faircloth         20190102-4005         CLIM-01           PCS-024         Madeline Sandefur         20190102-4005         GEN-04, WET-02, VEG-01, GEN-10, TES-01           PCS-025         Ralph Cowen         20190102-4005         GEN-01           PCS-026         Rick Cruz         20190102-4005         GEN-01           PCS-027         Wanda Reyes         20190102-4005         GEN-01, GEN-03           PCS-028         Maile Worrell         20190102-4005         GEN-01, GEN-03           PCS-029         Josette Cruz         20190102-4005         GEN-01, GEN-03           PCS-029         Josette Cruz         20190102-4005         GEN-01, SOCIO-20, SOCIO-29, SOCIO-15, GEN-07           PCS-030         Wi				
PCS-018         Anita Ramirez         20190102-4005         AIR-01           PCS-019         Patricia Rubio         20190102-4005         SOCIO-01, GEN-03           PCS-020         William E. Kenon         20190102-4005         SOCIO-06, GEN-06, SAFE-12           PCS-021         Joseph Cantu         20190102-4005         SAFE-02, SOCIO-25, GEN-09, AIR-01           PCS-021         Joseph Cantu         20190102-4005         CLIM-01, SOCIO-04           PCS-023         Doug Faircloth         20190102-4005         CLIM-01           PCS-024         Madeline Sandefur         20190102-4005         GEN-04, WET-02, VEG-01, GEN-10, TES-01           PCS-025         Ralph Cowen         20190102-4005         GEN-01           PCS-026         Rick Cruz         20190102-4005         GEN-01           PCS-027         Wanda Reyes         20190102-4005         GEN-01           PCS-028         Maile Worrell         20190102-4005         GEN-01, GEN-03           PCS-029         Josette Cruz         20190102-4005         GEN-01, GEN-03           PCS-029         Josette Cruz         20190102-4005         GEN-01, GEN-03           PCS-030         William Berg         20190102-4005         GEN-01, SOCIO-20, SOCIO-29, SOCIO-15, GEN-07           PCS-031         Dr. Robert Christoph				
PCS-019         Patricia Rubio         20190102-4005         SOCIO-01, GEN-03           PCS-020         William E. Kenon         20190102-4005         SOCIO-06, GEN-06, SAFE-12           PCS-021         Joseph Cantu         20190102-4005         SAFE-02, SOCIO-25, GEN-09, AIR-01           PCS-022         Ivy Hinson         20190102-4005         CLIM-01, SOCIO-04           PCS-023         Doug Faircloth         20190102-4005         CLIM-01           PCS-024         Madeline Sandefur         20190102-4005         GEN-04, WET-02, VEG-01, GEN-10, TES-01           PCS-025         Ralph Cowen         20190102-4005         GEN-01           PCS-026         Rick Cruz         20190102-4005         GEN-01           PCS-027         Wanda Reyes         20190102-4005         GEN-03, WILD-01           PCS-028         Maile Worrell         20190102-4005         GEN-11, SAFE-10, GEN-03           PCS-029         Josette Cruz         20190102-4005         GEN-01, GEN-03           PCS-029         Josette Cruz         20190102-4005         GEN-04, AIR-01, SOCIO-29, SOCIO-15, GEN-07           PCS-030         William Berg         20190102-4005         GEN-04, AIR-01, SOCIO-20, SOCIO-29, SOCIO-15, GEN-07           PCS-031         Dr. Robert Christopher Basaldu         20190102-4005         GEN-03, WILD-01, SU	PCS-017	Rafael Salazar	20190102-4005	GEN-18, SAFE-08, SAFE-28
PCS-020         William E. Kenon         20190102-4005         SOCIO-06, GEN-06, SAFE-12           PCS-021         Joseph Cantu         20190102-4005         SAFE-02, SOCIO-25, GEN-09, AIR-01           PCS-022         Ivy Hinson         20190102-4005         CLIM-01, SOCIO-04, SOCIO-04           PCS-023         Doug Faircloth         20190102-4005         CLIM-01           PCS-024         Madeline Sandefur         20190102-4005         AIR-02, GEN-04, WET-02, VEG-01, GEN-10, TES-01           PCS-025         Ralph Cowen         20190102-4005         GEN-01           PCS-026         Rick Cruz         20190102-4005         GEN-01           PCS-027         Wanda Reyes         20190102-4005         GEN-01, GEN-06           PCS-028         Maile Worrell         20190102-4005         GEN-01, GEN-06           PCS-029         Josette Cruz         20190102-4005         GEN-01, GEN-03           PCS-029         Josette Cruz         20190102-4005         GEN-04, AIR-01, SOCIO-20, SOCIO-15, GEN-07           PCS-030         William Berg         20190102-4005         GEN-03, WILD-01, SURF-01, SOCIO-06, SOCIO-01, CLIM-01, CULT-03, WET-02, TES-02, GEN-09, GEN-08, AIR-01, SAFE-12, CULT-03, WET-02, TES-02, GEN-09, GEN-08, AIR-01, SAFE-12, CULT-02, CULT-14		Anita Ramirez	20190102-4005	AIR-01
PCS-021         Joseph Cantu         20190102-4005         SAFE-02, SOCIO-25, GEN-09, AIR-01           PCS-022         Ivy Hinson         20190102-4005         CLIM-01, SOCIO-01, SOCIO-04           PCS-023         Doug Faircloth         20190102-4005         CLIM-01           PCS-024         Madeline Sandefur         20190102-4005         AIR-02, GEN-04, WET-02, VEG-01, GEN-10, TES-01           PCS-025         Ralph Cowen         20190102-4005         GEN-01           PCS-026         Rick Cruz         20190102-4005         GEN-01           PCS-027         Wanda Reyes         20190102-4005         GEN-03, WILD-01           PCS-028         Maile Worrell         20190102-4005         GEN-01, GEN-06           PCS-029         Josette Cruz         20190102-4005         GEN-01, SOCIO-20, SOCIO-29, SOCIO-15, GEN-07           PCS-030         William Berg         20190102-4005         GEN-04, AIR-01, SOCIO-20, SOCIO-29, SOCIO-15, GEN-07           PCS-031         Dr. Robert Christopher Basaldu         20190102-4005         CLIM-01           PCS-031         Dr. Robert Christopher Basaldu         20190102-4005         GEN-03, WILD-01, SURF-01, SOCIO-06, SOCIO-01, CLIM-01, CULT-03, WET-02, TES-02, GEN-09, GEN-08, AIR-01, SAFE-12, CULT-02, CULT-14			20190102-4005	SOCIO-01, GEN-03
PCS-022         Ivy Hinson         20190102-4005         CLIM-01, SOCIO-01, SOCIO-04           PCS-023         Doug Faircloth         20190102-4005         CLIM-01           PCS-024         Madeline Sandefur         20190102-4005         AIR-02, GEN-04, WET-02, VEG-01, GEN-10, TES-01           PCS-025         Ralph Cowen         20190102-4005         GEN-01           PCS-026         Rick Cruz         20190102-4005         GEN-01           PCS-026         Rick Cruz         20190102-4005         GEN-03, WILD-01           PCS-027         Wanda Reyes         20190102-4005         GEN-01, GEN-06           PCS-028         Maile Worrell         20190102-4005         GEN-01, SOCIO-20, SOCIO-29, SOCIO-15, GEN-07           PCS-029         Josette Cruz         20190102-4005         GEN-04, AIR-01, SOCIO-20, SOCIO-29, SOCIO-15, GEN-07           PCS-030         William Berg         20190102-4005         CLIM-01           PCS-031         Dr. Robert Christopher Basaldu         20190102-4005         GEN-03, WILD-01, SURF-01, SOCIO-06, SOCIO-01, CLIM-01, CULT-03, WET-02, CULT-02, CULT-02, CULT-04, CULT-02, CULT-14	PCS-020	William E. Kenon	20190102-4005	SOCIO-06, GEN-06, SAFE-12
PCS-023         Doug Faircloth         20190102-4005         CLIM-01           PCS-024         Madeline Sandefur         20190102-4005         AIR-02, GEN-04, WET-02, VEG-01, GEN-10, TES-01           PCS-025         Ralph Cowen         20190102-4005         GEN-01           PCS-026         Rick Cruz         20190102-4005         GEN-03, WILD-01           PCS-026         Rick Cruz         20190102-4005         GEN-03, WILD-01           PCS-027         Wanda Reyes         20190102-4005         GEN-01, GEN-06           PCS-028         Maile Worrell         20190102-4005         AIR-03, GEN-11, SAFE-10, GEN-03           PCS-029         Josette Cruz         20190102-4005         GEN-04, AIR-01, SOCIO-20, SOCIO-29, SOCIO-15, GEN-07           PCS-030         William Berg         20190102-4005         CLIM-01           PCS-031         Dr. Robert Christopher Basaldu         20190102-4005         GEN-03, WILD-01, SURF-01, SOCIO-06, SOCIO-01, CLIM-01, CULT-03, WET-02, TES-02, GEN-09, GEN-08, AIR-01, SAFE-12, CULT-02, CULT-02, CULT-14	PCS-021	Joseph Cantu	20190102-4005	SAFE-02, SOCIO-25, GEN-09, AIR-01
PCS-024         Madeline Sandefur         20190102-4005         AIR-02, GEN-04, WET-02, VEG-01, GEN-10, TES-01           PCS-025         Ralph Cowen         20190102-4005         GEN-01           PCS-026         Rick Cruz         20190102-4005         GEN-03, WILD-01           PCS-027         Wanda Reyes         20190102-4005         GEN-01, GEN-06           PCS-028         Maile Worrell         20190102-4005         AIR-03, GEN-11, SAFE-10, GEN-03           PCS-029         Josette Cruz         20190102-4005         GEN-04, AIR-01, SOCIO-20, SOCIO-15, GEN-07           PCS-030         William Berg         20190102-4005         CLIM-01           PCS-031         Dr. Robert Christopher Basaldu         20190102-4005         GEN-03, WILD-01, SURF-01, SOCIO-06, SOCIO-01, CLIM-01, CULT-03, WET-02, TES-02, GEN-09, GEN-08, AIR-01, SAFE-12, CULT-02, CULT-14	PCS-022	Ivy Hinson	20190102-4005	CLIM-01, SOCIO-01, SOCIO-04
PCS-025         Ralph Cowen         20190102-4005         GEN-01           PCS-026         Rick Cruz         20190102-4005         GEN-03, WILD-01           PCS-027         Wanda Reyes         20190102-4005         GEN-01, GEN-06           PCS-028         Maile Worrell         20190102-4005         GEN-01, SAFE-10, GEN-03           PCS-029         Josette Cruz         20190102-4005         GEN-04, AIR-01, SOCIO-20, SOCIO-29, SOCIO-15, GEN-07           PCS-030         William Berg         20190102-4005         CLIM-01           PCS-031         Dr. Robert Christopher Basaldu         20190102-4005         GEN-03, WILD-01, SURF-01, SOCIO-06, SOCIO-01, CLIM-01, CULT-03, WET-02, TES-02, GEN-09, GEN-08, AIR-01, SAFE-12, CULT-02, CULT-14	PCS-023	Doug Faircloth	20190102-4005	CLIM-01
PCS-026         Rick Cruz         20190102-4005         GEN-03, WILD-01           PCS-027         Wanda Reyes         20190102-4005         GEN-01, GEN-06           PCS-028         Maile Worrell         20190102-4005         AIR-03, GEN-11, SAFE-10, GEN-03           PCS-029         Josette Cruz         20190102-4005         GEN-04, AIR-01, SOCIO-20, SOCIO-29, SOCIO-15, GEN-07           PCS-030         William Berg         20190102-4005         CLIM-01           PCS-031         Dr. Robert Christopher Basaldu         20190102-4005         GEN-03, WILD-01, SURF-01, SOCIO-06, SOCIO-01, CLIM-01, CULT-03, WET-02, TES-02, GEN-09, GEN-08, AIR-01, SAFE-12, CULT-02, CULT-14	PCS-024	Madeline Sandefur	20190102-4005	AIR-02, GEN-04, WET-02, VEG-01, GEN-10, TES-01
PCS-027         Wanda Reyes         20190102-4005         GEN-01, GEN-06           PCS-028         Maile Worrell         20190102-4005         AIR-03, GEN-11, SAFE-10, GEN-03           PCS-029         Josette Cruz         20190102-4005         GEN-04, AIR-01, SOCIO-20, SOCIO-29, SOCIO-15, GEN-07           PCS-030         William Berg         20190102-4005         CLIM-01           PCS-031         Dr. Robert Christopher Basaldu         20190102-4005         GEN-03, WILD-01, SURF-01, SOCIO-06, SOCIO-01, CLIM-01, CULT-03, WET-02, TES-02, GEN-09, GEN-08, AIR-01, SAFE-12, CULT-02, CULT-14	PCS-025	Ralph Cowen	20190102-4005	GEN-01
PCS-028         Maile Worrell         20190102-4005         AIR-03, GEN-11, SAFE-10, GEN-03           PCS-029         Josette Cruz         20190102-4005         GEN-04, AIR-01, SOCIO-20, SOCIO-29, SOCIO-15, GEN-07           PCS-030         William Berg         20190102-4005         CLIM-01           PCS-031         Dr. Robert Christopher Basaldu         20190102-4005         GEN-03, WILD-01, SURF-01, SOCIO-06, SOCIO-01, CLIM-01, CULT-03, WET-02, TES-02, GEN-09, GEN-08, AIR-01, SAFE-12, CULT-02, CULT-14	PCS-026	Rick Cruz	20190102-4005	GEN-03, WILD-01
PCS-029         Josette Cruz         20190102-4005         GEN-04, AIR-01, SOCIO-20, SOCIO-29, SOCIO-15, GEN-07           PCS-030         William Berg         20190102-4005         CLIM-01           PCS-031         Dr. Robert Christopher Basaldu         20190102-4005         GEN-03, WILD-01, SURF-01, SOCIO-06, SOCIO-01, CLIM-01, CULT-03, WET-02, TES-02, GEN-09, GEN-08, AIR-01, SAFE-12, CULT-02, CULT-14	PCS-027	Wanda Reyes	20190102-4005	GEN-01, GEN-06
PCS-030         William Berg         20190102-4005         CLIM-01           PCS-031         Dr. Robert Christopher Basaldu         20190102-4005         GEN-03, WILD-01, SURF-01, SOCIO-06, SOCIO-01, CLIM-01, CULT-03, WET-02, TES-02, GEN-09, GEN-08, AIR-01, SAFE-12, CULT-02, CULT-14	PCS-028	Maile Worrell	20190102-4005	AIR-03, GEN-11, SAFE-10, GEN-03
PCS-031 Dr. Robert Christopher Basaldu 20190102-4005 GEN-03, WILD-01, SURF-01, SOCIO-06, SOCIO-01, CLIM-01, CULT-03, WET-02, TES-02, GEN-09, GEN-08, AIR-01, SAFE-12, CULT-02, CULT-14	PCS-029	Josette Cruz	20190102-4005	GEN-04, AIR-01, SOCIO-20, SOCIO-29, SOCIO-15, GEN-07
CULT-03, WET-02, TES-02, GEN-09, GEN-08, AIR-01, SAFE-12, CULT-02, CULT-14	PCS-030	William Berg	20190102-4005	CLIM-01
CULT-02, CULT-14	PCS-031	Dr. Robert Christopher Basaldu	20190102-4005	GEN-03, WILD-01, SURF-01, SOCIO-06, SOCIO-01, CLIM-01,
PCS-032 Kathleen Jaudzemis 20190102-4005 GEN-03				CULT-02, CULT-14
	PCS-032	Kathleen Jaudzemis	20190102-4005	GEN-03

Letter Code	<b>Commenter Name/Affiliation</b>	Accession Number	<b>Comment Code(s)</b>
PCS-033	William C. Best, Jr.	20190102-4005	AIR-01, GEN-06, SAFE-08, SAFE-03, SOCIO-03, GEN-10,
			SOCIO-01, GEN-03
PCS-034	Desi Martinez	20190102-4005	GEN-01
PCS-035	Steven Knott	20190102-4005	GEN-01
PCS-036	Odilon Amador	20190102-4005	GEN-01
PCS-037	Darreld Nick Woosley	20190102-4005	GEN-01
PCS-038	Rolando Gonzalez	20190102-4005	AIR-02, SURF-01, SAFE-10
PCS-039	Maria Galasso	20190102-4005	GEN-15, GEN-06, WET-02, GEN-10, GEN-11, GEN-42, SOCIO-06,
			CI-03, SAFE-07
PCS-040	James Chapman	20190102-4005	GEN-15, GEN-10, WET-02, VEG-01, GEN-06
PCS-041	Victor Wonnell	20190102-4005	AIR-03, GEN-11, TES-04, SOCIO-01
PCS-042	Ternie Nunez	20190102-4005	GEN-09, AIR-02, SOCIO-01, GEN-03, GEN-11
PCS-043	Robert Radnik	20190102-4005	CLIM-01, GEN-08
PCS-044	Patrick Anderson	20190102-4005	GEN-03, GEN-22, TES-04, GEN-04, GEN-05, GEN-19, GEN-06,
			SAFE-09
PCS-045	Kathleen Sheldon	20190102-4005	GEN-03, VIS-01, AIR-01, SAFE-01
PCS-046	Doris Meinerding	20190102-4005	GEN-03, GEN-10, GEN-09
PCS-047	William Beaty	20190102-4005	AIR-01, SAFE-10, ALTS-01, SOCIO-01
PCS-048	Susan Lippman	20190102-4005	GEN-03, AIR-02, SOCIO-01, TES-01, WILD-01, SAFE-01, SAFE-13,
			CULT-01, CLIM-01, GEN-09
PCS-049	Lydia Caballero	20190102-4005	GEN-03, AIR-01, GEN-09, GEN-08
PCS-050	William Jason Fry	20190102-4005	SOCIO-01, VIS-01, AIR-01, AIR-02, SOCIO-06
PCS-051	Laurel Steinberg	20190102-4005	WET-02, VIS-01, GEN-06, WILD-01, GEN-05, CULT-04, SAFE-07,
			GEN-04
PCS-052	Marta Elena Pena	20190102-4005	GEN-07, GEN-04, TES-04, WET-02, VEG-01, TES-02, SOCIO-02
PCS-053	Diane Lucas Joe	20190102-4005	GEN-03
PCS-054	Davin Joe	20190102-4005	GEN-03

	Table	H-2		
	Responses to Comments on the Draft EIS			
<b>Comment Code</b>	<b>Comment Summary</b>	Response		
AIR QUALITY				
AIR-01	We received numerous comments related to the impacts from increased air emissions on human health. Commenters contend that the increased air emissions from the Project would increase cancer, asthma, and other respiratory illnesses. The Sierra Club contends that the draft Environmental Impact Statement (DEIS) fails to provide adequate analysis on whether the increase in pollutants is likely to increase health problems and hospital visits.	Air quality impact analyses, as summarized in section 4.11 of the final Environmental Impact Statement (FEIS), were conducted for the Project for criteria pollutant emissions, including emissions from both on-site sources and off-site sources in the surrounding region, confirmed that, with the exception of 1-hour nitrogen oxide (NO <sub>2</sub> ), the peak impacts, which included a background concentration, would be below the primary National Ambient Air Quality Standards (NAAQS). The primary NAAQS were established to protect human health, especially the health of sensitive populations such as asthmatics. The 1-hour NO <sub>2</sub> NAAQS exceedance, based on a conservative modeling analysis, was located just outside the Texas LNG fence line; impacts at the nearest communities would be less than half the standard. Also, a State Health Effects analysis, conducted by the applicant in accordance with the Texas Commission on Environmental Quality's (TCEQ's) guidance, showed that certain hazardous air pollutant emissions from the Project would not exceed TCEQ guidelines. Further information is included in section 4.11 of the FEIS.		
AIR-02	General comments regarding increases in air pollution.	Air quality impacts associated with the Project are discussed in section 4.11.1 of the FEIS.		
AIR-03	We received a comment that asserts that the Texas LNG Project would be the largest stationary source of nitrogen oxides, carbon monoxides, volatile organic compounds (VOCs), sulfur dioxides, particulate matter, and greenhouse gases in the Rio Grande Valley.	Texas LNG would be required to comply with all applicable federal and state air quality regulations and permit requirements. Further, the assertion that Texas LNG would be the largest stationary source of nitrogen oxides, carbon monoxides, VOCs, sulfur dioxide, particulate matter, and greenhouse gases in the Rio Grande Valley is incorrect. According to the TCEQ site level summary emissions data spreadsheet for inventory years 2013 through 2017 (available on the TCEQ's website at: https://www.tceq.texas.gov/airquality/point-source-ei/psei.html) there are several existing stationary sources in the Brownsville area that exceed Texas LNG's estimated emissions for criteria pollutants.		
AIR-04	The Sierra Club states that the DEIS ignores emissions associated with generating the electricity that would be consumed by the on- site liquefaction trains, and recommends several methods for estimating these emissions.	Comment noted. National Environmental Policy Act (NEPA) review of the Project is limited to the socioeconomic and environmental impacts of the proposal before the Federal Energy Regulatory Commission (Commission); therefore, the effects of off-site power generation are outside of the scope of this EIS.		
ALTERNATIVES				
ALTS-01	Several comments were received that suggested the Project should be sited in a more industrial area, such as Corpus Christi.	As discussed in section 3.3, alternative sites for the Project in Corpus Christi, Texas were evaluated; however, all of these sites failed to meet the established criteria for a suitable Project site.		
ALTS-02	One commenter suggested that Port Mansfield should be evaluated as a potential site alternative for the Project. The commenter also suggested that a site north of Choupique Island on the Calcasieu River should also be evaluated as a site alternative.	Port Mansfield is an extremely small primarily residential/recreational port with a shallow channel and does not contain potential sites large enough to accommodate the siting requirements for a liquefied natural gas (LNG) project. Similarly, the Choupique Island site is only 100 acres. Neither of these sites meet the criteria discussed in section 3.3.1 for analysis of alternatives.		

	Table	H-2	
Responses to Comments on the Draft EIS			
<b>Comment Code</b>	<b>Comment Summary</b>	Response	
ALTS-03	One commenter expressed concern regarding the uncertainty surrounding the feasibility of the preferred alternative for the location of dredge material placement. The commenter contends that if the preferred method of disposal (placement area [PA] 5A) is not feasible and use of the offshore dredge material disposal site (ODMDS) is proposed, a more rigorous regulatory review would be required outside of the control of the U.S. Army Corps of Engineers (COE), and disposal at the ODMDS could not be approved. The commenter asserts that NEPA is violated because the environmental impacts cannot be disclosed if the dredge material disposal location is not known and subsequently the public cannot comment on the impacts. Similarly, the U.S. Fish and Wildlife Service (FWS) stated that Texas LNG proposes to dispose of dredge material at PA 5A, an existing confined dredge disposal site. In section 4.2.4 of the DEIS, it is noted that there is likely insufficient capacity at PA 5A for the dredge material generated by the three proposed LNG projects, as well as the proposed Brazos Island Harbor Channel Improvement Project. FWS recommends that documentation for approval of Texas LNG to use PA 5A be provided, or that the environmental impacts of all other alternative placement areas be fully analyzed.	Previous filings from Texas LNG and the other LNG project applicants have indicated that the use of PA 5A would be negotiated with the Brownsville Navigation District (BND) and the COE. As such, we have evaluated the proposed action in the DEIS. Alternatives for dredge disposal are discussed in section 4.2.4. If the Project is approved and it is determined that Texas LNG cannot use PA 5A to dispose of dredge material, Texas LNG would be required to submit a variance request. At which time, the FERC would determine if additional environmental review would be necessary. In addition, Texas LNG would be required to provide documentation of receipt of all federal authorizations pertaining to the new disposa area prior to dredging.	
ALTS-04	One commenter states that if additional LNG capacity is needed then existing LNG terminals should be expanded.	The potential for expanding existing LNG terminals to meet the purpose and need of the Project is evaluated in section 3.2 of the FEIS.	
ALTS-05	With regard to the impacts of the proposed elevated flare design selected by Texas LNG, the FWS recommends that an analysis of an elevated flare and ground flare are included. FWS recommends that this analysis include both the acreage needed and the environmental impacts on resources, including migratory birds, that the two options pose. FWS also states that the EIS should consider the attraction of the flares to migrating birds.	The use of ground flares as an alternative to elevated flares for the Project is discussed in section 3.4.2 of the FEIS. The FEIS states that elevated flares would have greater impacts on visual resources and birds; however, use of a ground flare would require a continuous open flame and would require a larger area. Alternatively, an elevated flare would minimize the potential for ignition of released vapor and would require less land. Therefore, we determined there would not be a significant environmental advantage to either flare system.	

	Table	H-2			
	Responses to Comments on the Draft EIS				
<b>Comment Code</b>	<b>Comment Summary</b>	Response			
AQUATIC RESO	URCES				
AQU-01	One commenter noted that the DEIS is missing a discussion of how much temporary increases in noise, turbidity, and sedimentation would affect fish, crustaceans, and seagrasses in the Bahia Grande and South Bay. Other commenters had similar concerns about impacts on these areas and some questioned if concurrence has been issued by the Texas General Land Office.	Impacts on all aquatic resources associated with the Project are discussed in section 4.6.2.2 of the FEIS. This discussion includes the distance that sedimentation and noise is anticipated to travel from the Project site. Based on the results of the dredge plume propagation analysis and underwater noise modeling that was conducted for the Project, impacts from these activities are not anticipated to reach South Bay or the Bahia Grande.			
		The South Bay is separated from the Project site by confined dredge material placement areas along the southern portion of the Brownsville Ship Channel (see section 4.3.2.2 of the FEIS). Section 4.6.2.2 has been updated to clarify that the nearest point of hydrologic connectivity between the Project site and the South Bay is more than 2.2 miles to the east. Similarly, the Bahia Grande is separated from the Project site via SH 48. The nearest point of hydrologic connectivity between the Project site and the Bahia Grande is the Bahia Grande Channel, approximately 3.0 miles to the west (see section 4.13.1 of the FEIS).			
		As discussed in section 4.8.6 of the FEIS, Texas LNG must provide a determination from the Coastal Coordination Advisory Committee (associated with the Texas General Land Office) that the Project is consistent with the Coastal Zone Management Program.			
AQU-02	We received comments related to impacts on seagrass beds from dredging.	No seagrass beds are present within the Texas LNG dredge area nor would any be affected by the Project. As stated in section 4.6.2.1 of the FEIS, the nearest seagrass bed hydrologically connected to the Project site is 2.0 miles from the Project site. The FEIS has been updated to clarify that seagrass beds in the South Bay are closer to the Project site than 2.0 miles, but are separated from the Project site by confined dredge material placement areas along the southern portion of the Brownsville Ship Channel. The point of hydrologic connectivity between the Project site and the South Bay is more than 2.2 miles to the west.			
AQU-03	We received several comments asserting that the Project and other LNG projects would "dump millions of gallons of heated effluent each day into one of the healthiest shallow-water bays in the world."	Impacts on aquatic resources associated with cooling water discharge as a result of the Project are discussed in section 4.6.2.1 of the FEIS. Cumulative impacts resulting from cooling water discharge associated with all three LNG projects are discussed in section 4.13.2.7 of the FEIS.			
AQU-04	One commenter states that the increased noise levels up to 10.5 decibels during pile driving would severely impact marine life.	Impacts on marine life, including fish, sea turtles, and marine mammals, from underwater noise are evaluated in sections 4.6.2.2, 4.7.2.2, and the Biological Assessment (BA) provided in appendix C of the FEIS. Our conclusions regarding impacts on marine life as a result of underwater noise were made based on guidance from the National Marine Fisheries Service (NMFS) regarding underwater noise thresholds. In addition, we have included a recommendation regarding in-water pile driving to further minimize impacts.			

	Table H-2         Responses to Comments on the Draft EIS		
Comment Code	Comment Summary	Response	
AQU-05	General comments regarding impacts on aquatic resources, including fish, invertebrates, seagrass, etc.	Impacts on aquatic resources associated with the Project are discussed in section 4.6.2.2 of the FEIS.	
AQU-06	One comment was received that states that the EIS does not adequately address the potential for dredged material to be contaminated. The commenter states that the EIS and Texas LNG have referred to the results of testing that were presented in a previous Environmental Assessment (EA), but that EA does not contain the referenced information. The commenter contends that by not disclosing dredge material testing protocols and results, the requirements of NEPA and the Clean Water Act are not being met.	Texas LNG filed a Sampling and Analysis Report for Pre-Dredge Environmental Testing on May 1, 2017 (Accession No. 20170501-5018), as discussed in section 4.3.2.3, that determined no contaminated sediments are present in the Project dredge area.	
AQU-07	One commenter states that the EIS is not clear as to whether or not the assertion in the EIS that multiple projects dredging at the same time would increase total suspended solids (TSS) is assumed or was modeled. Further, the commenter contends that the 300 milligrams per liter TSS concentration used as a benchmark for TSS levels associated with the Project is not a TCEQ criteria. The commenter states that the TCEQ does have a narrative water quality criterion. The commenter suggests that the TCEQ, EPA, and other interested parties should consult to define what concentration of TSS at the dredging site and nearby seagrasses meets the state narrative water criteria for TSS.	As stated in section 4.3.2.3, the TCEQ uses a TSS concentration of 300 milligrams per liter as a threshold for discharges from dredge material placed in confined upland placement areas. This section of the FEIS has been updated to clarify that this threshold is routinely included in recommendations from TCEQ regarding water quality certifications and does not correlate to aquatic organisms. Section 4.6.2.2 has been updated to include additional discussion of TSS impacts on seagrasses.	
AQU-08	We received a comment that potential impacts on seagrasses from prolonged TSS levels associated with 11 months of dredging should be evaluated.	Section 4.6.2.2 has been updated to include additional discussion of TSS impacts on seagrasses.	
AQU-09	Several commenters contend that the Project would result in fish that is unsafe to eat, with one commenter comparing the Project to contamination in San Francisco Bay.	The proposed Project would be required to comply with the Clean Water Act and associated permits regarding stormwater and wastewater discharges. Texas LNG would implement the measures outlined in our Plan and Procedures, as well as the Project-specific Spill Prevention Control and Countermeasures and Spill Prevention and Response plans to ensure that hazardous materials are not discharged, or in the event of a spill, are appropriately cleaned up. Further, LNG carriers calling on the facility would implement their Shipboard Oil Pollution Emergency Plan to minimize the potential releases from the LNG carriers.	

	Table	H-2		
	Responses to Comments on the Draft EIS			
<b>Comment Code</b>	<b>Comment Summary</b>	Response		
AQU-10	Friends of the Wildlife Corridor and another commenter contend that while the EIS states that wetlands, the Brownsville Ship Channel, and mudflats at the Project site are essential fish habitat (EFH), no study has been conducted regarding fish, shellfish, crustaceans, and other benthic resources in the Brownsville Ship Channel at the Project site. Friends of the Wildlife Corridor contends that this baseline data is necessary to assess the Project impacts on these resources and because this data is not presented, the conclusions are speculative.	The existing (baseline) aquatic resources present at the Project site are presented in section 4.6.2.1 of the FEIS and are based on publicly available data specific to the region.		
AQU-11	Texas LNG requested that FERC clarify that it committed to implementing noise mitigation such as bubble curtains and cushion blocks during <i>in-water</i> pile driving.	The FEIS has been updated to clarify that bubble curtains and cushion blocks are only necessary and effective during in-water pile driving.		
AQU-12	FWS agrees with statements in the DEIS that dredging of the mooring basin for the Texas LNG Project is likely to restore regular tidal exchange with the flats north of the Project site. FWS recommends monitoring of these flats to track changes and show predicted aquatic habitat improvement. FWS recommends that potential effects on federally listed species, including the piping plover and red knot, be included in FERC's BA.	The BA, provided in appendix C of the FEIS, has been updated to include assessment of impacts on threatened and endangered species (TES), including red knot and piping plover, as a result of the restoration of tidal exchange north of the Project site. FERC would not require monitoring of the wetlands as while they would be indirectly positively impacted, they would not be directly impacted by construction or operation of the project and wetland resources are regulated by other agencies; however, the COE may require monitoring of this area as part of its Section 404 permit.		
AQU-13	The Sierra Club contends that the DEIS does not provide an opportunity for meaningful review of FERC's required EFH Assessment because it is only in its initial stage and lacks a thorough analysis of EFH impacts. The EIS only includes a cursory EFH discussion in the DEIS as the agency's "initiation of EFH consultation." Thus, the Sierra Club stated that the public does not have a meaningful opportunity to review possible future recommendations to conserve EFH. The Sierra Club stated that FERC has not adequately considered or provided mitigation for the demonstrated harmful impacts of other LNG facilities on fisheries. The Sierra Club also contends that the EIS should include additional mitigation to minimize impacts on fish from a wider variety of impacts, such as those associated with cooling water withdrawal and discharge, not just EFH.	As discussed in section 4.6.3, the EIS serves as the EFH Assessment for the Project. In addition, we received concurrence from NMFS with our EFH Assessment on February 5, 2019, with no further conservation recommendations. As discussed in response to comment GEN-04, the EIS includes sufficient detail to enable the reader to understand and consider the issues raised by the Project, and addresses a reasonable range of alternatives. The EIS identifies measures that would be implemented to minimize impacts on fish where possible and we find these measures adequate. Section 4.6.2.2 discusses the effects of cooling water and other Project activities on aquatic resources. Impact avoidance, minimization and mitigation have been included, as appropriate. However, we note that cooling water withdrawal and discharge are LNG vessel activities, and these vessels are outside of the jurisdiction of the Commission.		

	Table	H-2		
	Responses to Comments on the Draft EIS			
<b>Comment Code</b>	<b>Comment Summary</b>	Response		
AQU-14	The Sierra Club commented that the analysis of cooling water in the EIS is inadequate to make the conclusion because it is not based on any studies or analysis of the species potentially harmed by the water used at this terminal, and when combined with the other proposed LNG terminals.	Section 4.6.2.2 of the FEIS discusses the impacts of cooling water on aquatic resources. The conclusion of no significant impact is based on the relative infrequency of LNG carriers calling on the facility (six per month). However, section 4.13.2.7 of the FEIS has been updated to assess the cumulative impacts on aquatic resources from cooling water intake in addition to cooling water discharge.		
AQU-15	The Sierra Club commented that the EIS does not adequately address potential impacts from invasive species introduction through ballast water associated with the Project and cumulatively from all three LNG projects. The Sierra Club asserts that there is no evidence of the efficacy and timeline of the U.S. Coast Guard (Coast Guard) and U.S. Environmental Protection Agency (EPA) regulations discussed in the EIS.	The EIS assesses the potential for invasive species introductions via ballast water in sections 4.3.2.3 and 4.6.2.2; however, the EIS has been updated to include additional information regarding the efficacy and timeline for these measures.		
AQU-16	We received a comment that expressed concern regarding the potential for spills of LNG within the Brownsville Ship Channel during loading of the LNG carriers in the event that the hose becomes disconnected.	The LNG loading arms would be equipped with a powered emergency release coupling that allows the loading arms to break away immediately and safely, thereby disconnecting the LNG loading arms and preventing releases into the waterway. If any LNG were released, it would quickly flash to gas and not affect water quality or aquatic resources.		
CLIMATE CHAN	GE			
CLIM-01	We received several comments that addressed concerns regarding climate change and the potential for the Project exacerbate the impacts of climate change. Many commenters specifically address increases in greenhouse gases and studies from the Intergovernmental Panel on Climate Change (IPCC) and others discussing the consequences of continued emissions affecting climate change and assert that an inability to quantify the impact does not mean it cannot be addressed in the EIS.	We have updated section 4.13.2.12 to include a discussion regarding climate change.		
CLIM-02	One commenter recognizes that FERC takes a "free market approach," but contends that it is the responsibility of FERC to regulate and protect the public regarding the social cost and impact that would occur on a regional and international level as a result of climate change.	Section 4.13.2.12 the FEIS has been updated to include a discussion of climate change.		
CLIM-03	We received one comment that contends that it is the responsibility of FERC to "protect the planet and the immediate vicinity of the plant from the damage that will result from the construction and operation of the plant." The commenter also asserts that FERC needs to change its role from "fossil fuel facilitator" to a leader in preventing the effects of climate change.	The role of NEPA is not to "protect the planet," but to evaluate and disclose impacts from a proposed action.		

	Table	H-2
	Responses to Commen	ts on the Draft EIS
<b>Comment Code</b>	<b>Comment Summary</b>	Response
CLIM-04	One commenter asserts that adding "additional climate changing fossil energy sources where there is no demonstrated need" is enough to deny a permit. The commenter also contends that climate change necessitates the expansion of fossil fuel use to mitigate the impacts of climate change (e.g., use of fossil-fueled equipment to address issues that result from climate change such as increased flooding and drought). They conclude that this effect would occur if the Project were approved and assert that the permit should be denied as a result.	The role of NEPA is to evaluate and disclose impacts from the proposed action. We have updated section 4.13.2.12 to include a discussion regarding climate change.
CLIM-05	One commenter contends that assertions that LNG is a transitional fuel with less impact than oil on emissions is false because the entire process, from extraction and transport to end use must be considered.	As discussed in section 1.3 of the FEIS, production, extraction, and end-use of natural gas are not part of the scope of the EIS. NEPA review of the Project is limited to the socioeconomic and environmental impacts of the proposal before the Commission; therefore, the effects of production and end-use are outside of the scope of this EIS.
CLIM-06	The Sierra Club states that the DEIS's assertion that the location of increased production is speculative and contradicts Texas LNG's assertion that the feed gas would be in intrastate service, indicating that supply would come from within Texas. The Sierra Club asserts that many of the impacts of additional gas production and associated activity can be evaluated at the regional level. The Sierra Club contends the following: 1) the Project would increase gas production, 2) the environmental impacts of increased gas production, processing, and transport are reasonably foreseeable, and 3) Texas LNG would increase overseas gas use.	As discussed in section 1.3 of the FEIS, production, extraction, and end-use of natural gas are not part of the scope of the EIS. While it is reasonable to assume that export of natural gas could result in increased natural gas production, gas can come from several production areas. It is possible that over the life of the Project, gas may be sourced from new or different regions as wellhead prices and takeaway capacity change. Although environmental and economic models do exist to estimate market changes based upon gas flows into and out of markets, ultimately this type of analysis is out of scope for NEPA. Our analysis of cumulative impacts of the Project, including air quality and climate change impacts, is included in section 4.13.2 of the EIS.
		Similarly, the effects of LNG combustion in end-use/importing markets are outside of the scope of this EIS. Additionally, the DC Circuit court held in Sierra Club v. FERC (No. 14-1249) and Sierra Club and Galveston Baykeeper v. FERC (No. 14- 1275) that FERC's NEPA environmental review do not include indirect impacts resulting from increased natural gas exports, such as increased natural gas production. In addition, it held that the DOE, not FERC, has responsibility as the agency that approves export of the commodity.

	Table I	H-2		
	Responses to Comments on the Draft EIS			
<b>Comment Code</b>	Comment Summary	Response		
CLIM-07	Regarding climate change, the Sierra Club contends the following: 1. The DEIS fails to acknowledge the Project's cumulative operational greenhouse gas emissions. The DEIS estimates 613,901 metric tons per year of carbon dioxide equivalent from operation, 3,510.5 metric tons per year (mtpy) from marine vessels in the safety zone, and 6,303.7 from marine vessels outside the safety zone. Because the impacts of greenhouse gas emissions occur only cumulatively, there is no reason to segregate these emission estimates— indeed, in doing so, the DEIS is arbitrary and capricious, and its failure to present the total emission estimate keeps both decisionmakers and the public in the dark as to the Projects' true impacts.	1. The EIS presents the Project's total annual operational GHG emissions - 613,901 CO <sub>2</sub> e tons (metric)/yr - in table 4.11.1-6. A closer inspection of that table shows that the total of 613,901 CO <sub>2</sub> e tons (metric)/yr includes the annual GHG emissions for marine vessels (also shown in tables 4.11.1-8 and 4.11.1-9). The additional tables 4.11.1-8 and 4.11.1-9 were provided to show the breakdown of emissions by marine vessel type and model of operation (i.e., operation within and outside the Moored Safety Zone).		
CLIM-07 cont'd	2. The figures provided in the DEIS underestimate emissions by using outdated estimates of the potency of greenhouse gases (GHGs) other than carbon dioxide. The DEIS addresses these other GHGs by converting them to CO2e. However, the conversion factor (global warming potential or GWP) used for methane, the predominant non-carbon-dioxide greenhouse gas at issue here, is sorely outdated, and fails to account for short- and medium-term impacts. The DEIS uses a GWP value of 25 for methane. Although the DEIS provides no explanation for either the source of this number or FERC's reason for choosing it, the figure corresponds with the value presented by the IPCC Fourth Assessment Report in 2007 to reflect the impact of methane on a hundred-year timescale. In September 2013, IPCC released its Fifth Assessment Report, which includes superseding and significantly higher estimates for the GWP of methane.	2. The EPA has accepted the GWP value of 25 for methane over a 100-year period. FERC appropriately selected this value because this is the value EPA established on November 29, 2013 for reporting of GHG emissions. EPA supported the 100-year time period over the 20-year period in its summary of comments and responses in the final rulemaking, 2013 Revisions to the Greenhouse Gas Reporting Rule and Final Confidentiality Determinations for New or Substantially Revised Data Elements, establishing the methane GWP at 25 (78 FR 71904, November 29, 2013). Similarly, in this final rulemaking, EPA supported the adoption of the published IPCC's Fourth Assessment Report GWP values over the Fifth Assessment Report values. EPA acknowledged the Fifth Assessment Report could lead to more accurate assessments of climate impacts in the future; however, when balanced with the benefit of retaining consistency with other U.S. climate programs, including EPA's Greenhouse Gas Reporting Program and Inventory of U.S. Greenhouse Gas Emissions and Sinks, the potential gain in accuracy does not justify the loss of consistency in reporting and likely would cause stakeholder confusion among the various GWPs used in different programs. EPA identified that it may consider adoption of the Fifth Assessment Report GWPs in the future, at which time we will ensure that FERC staff request the use of any revised EPA GWP values in future NEPA evaluations.		

	Table	H-2		
	Responses to Comments on the Draft EIS			
<b>Comment Code</b>	<b>Comment Summary</b>	Response		
CLIM-07 cont'd	<ul> <li>3. The estimates provided in the DEIS do not include foreseeable indirect effects relating to gas production and use, or production of the electricity that will be consumed by the project.</li> <li>4. The DEIS provides no meaningful discussion of the significance or impacts, as well as the amount, of the greenhouse gas emissions associated with the project. The DEIS presents emission estimates in section 4.11.1.5. However, the only discussion of context or significance that the DEIS provides for this emission estimate is the assertion that an alternative facility design (i.e., one in which liquefaction equipment was powered by on site combustion rather than electricity from the grid) would have even higher emissions. It may be that another design would have even higher emissions, but this fact does not provide the public or decisionmakers with useful information regarding the impact of this proposal's emissions.</li> </ul>	<ul> <li>3. Gas production and gathering activities, and the pipelines and facilities used for these activities, are not regulated by FERC and are outside the scope of the NEPA analysis. While past, present, and reasonably foreseeable future oil and gas infrastructure within the geographic scope of the cumulative impacts assessment are addressed in section 4.13. Regarding end-use of gas, see response to CLIM-06.</li> <li>4.Comment noted. Section 4.13.2.12 of the FEIS has been revised to include a discussion ("Climate Change") of the effects of cumulative GHG emissions.</li> </ul>		
CUMULATIVE IN	<b>ИРАСТЅ</b>			
CI-01	We received a form letter, as well as a letter from Friends of the Wildlife Corridor that states that cumulative impacts on climate change need to be more robustly addressed and that FERC should require "carbon capture" or deny the permit.	Section 4.13.2.12 the FEIS has been updated to include a discussion of climate change.		
CI-02	Comment that cumulative impacts on ballast and cooling water associated with the three Brownsville LNG projects are not addressed in the EIS.	Cumulative impacts resulting from ballast water and cooling water associated with all three Brownsville LNG projects are discussed in section 4.13.2.7 of the FEIS.		
CI-03	Comment that the determination that cumulative impacts on ocelots and jaguarundis would be permanent and significant is reason to deny the permit and violates Section 7 of the Endangered Species Act (ESA).	The EIS is not a decision document, rather it is a tool to ensure that the potential environmental impacts that would occur as a result of a federal action are fully analyzed and presented, in compliance with NEPA. A determination of significant impacts as a result of cumulative impacts is not prohibited under Section 7 or any other part of the ESA.		
CI-04	Friends of the Wildlife Corridor contend that the determination in the DEIS that the three LNG projects "would contribute significantly to air quality impacts, potentially exceed NAAQs, and result in cumulatively greater air quality impacts " is reason to deny the permit.	The EIS is not a decision document, rather it is a tool to ensure that the potential environmental impacts that would occur as a result of a federal action are fully analyzed and presented, in compliance with NEPA. Under NEPA, the determination that an impact is significant necessitates the preparation of an EIS (as opposed to an EA). In accordance with NEPA, we have prepared this EIS to present the environmental impacts that would occur as a result of the project. The decision of whether to authorize the Project is determined by the FERC Commissioners.		

	Table H-2			
Responses to Comments on the Draft EIS				
<b>Comment Code</b>	Comment Summary	Response		
CI-05	The Texas Parks and Wildlife Department (TPWD) commented that they are aware of two additional projects in Cameron County that should be included in the cumulative impact analysis. These projects include the Acciona Energy wind development project between FM 510 and the Willacy-Cameron County line, and the South Texas Electric Cooperative's Palmas to East Rio Hondo transmission line northeast of Rio Hondo. TPWD emphasizes that cumulative impacts of additional transmission lines and aerial obstacles (wind turbines) on resident and migratory birds should be evaluated.	Section 4.13 of the FEIS has been updated to include these additional, reasonably foreseeable projects. Section 4.13.2.6 discusses the cumulative impact of obstacles such as transmission lines and flares on migratory birds, but has been updated to include wind turbines.		
CI-06	TPWD stated that to meet Federal Aviation Administration (FAA) requirements for visibility, many, if not all of the proposed wind turbines will have flashing lights on the tops of the towers during operation of the wind energy development. TPWD recommends that the FEIS reflect that several large-scale projects in the area require nighttime lighting during operations and will be a cumulative impact, along with nighttime lighting of the Texas LNG facility within the area.	Section 4.13.2.6 of the FEIS includes a discussion of lighting requirements for various projects considered in the cumulative impacts analysis; however, this section has been updated to clarify that wind turbines would also contribute to cumulative impacts on wildlife as a result of lighting.		
CI-07	The FWS contends that, although the DEIS states that the Project would not have a significant impact on migratory bird populations, cumulative migratory bird habitat loss will be extensive among all three currently proposed LNG projects and the effects of lighting and flares on birds continue to be a concern to work through.	Comment noted. Cumulative impacts on migratory birds are discussed in section 4.13.2.6 of the FEIS; however, this section has been updated to include the cumulative effects of flaring on migratory birds. The effects of lighting and flares on migratory birds as a result of the Project are discussed in section 4.6.1.3.		
CI-08	FWS noted a discrepancy between the conclusion statement in the DEIS regarding cumulative impacts (i.e., cumulative impacts on ocelots and jaguarundis would be permanent and significant) as compared to the conclusion statement in the BA (i.e., cumulative impacts on ocelots and jaguarundis would be moderate). FWS states that they agree with the significant impacts described in the DEIS rather than the moderate conclusion in the BA, and recommend considering the BA conclusion as "may affect, likely to adversely affect."	The BA was prepared in accordance with Section 7 of the Endangered Species Act. As such, the cumulative impacts analysis did not include evaluation of other federally-regulated projects, such as the Rio Grande LNG Project and Annova LNG Project. Nevertheless, the BA provided in appendix C of the FEIS has been updated in response to the FWS to conclude that cumulative impacts on ocelots and jaguarundis would be significant based on the inclusion of other federally-regulated projects. In addition, at the recommendation of the FWS, the effect determination for the ocelot has been updated in the BA as well as table 4.7-1 of the FEIS to "may affect, likely to adversely affect."		

	Table 1	H-2	
	Responses to Comments on the Draft EIS		
<b>Comment Code</b>	<b>Comment Summary</b>	Response	
CI-09	FWS commented that the DEIS should evaluate the electric transmission line as part of the cumulative impacts analysis. FWS states that the transmission line may require brush clearing that could impact ocelot habitat on the BND and the FWS conservation easement along State Highway 48. FWS also asserts that there are also currently issues with pelicans flying over the Bahia Grande Bridge and getting hit by cars, so the proposed transmission line could prevent the pelicans from flying higher when approaching the bridge and thus increase mortalities. FWS states that transmission line would need bird diverters within these areas and along much of Highway 48.	The impacts associated with the non-jurisdictional electric transmission line, including those on ocelot habitat and migratory birds are evaluated as part of the cumulative impacts analysis in section 4.13 of the FEIS. Section 4.13.6.2 has been updated to include further discussion regarding how transmission lines could contribute to cumulative impacts on birds.	
CI-10	Regarding the statement in the DEIS in section 4.13.2.5 that conservation and restoration projects, such as the Bahia Grande Coastal Corridor Project, Palo Alto Cultural Landscape Restoration, and ongoing management and acquisition of National Wildlife Refuge (NWR) and state preserve lands, would have a positive cumulative impact on wildlife habitat, the FWS stated that the presence of federal and state conservation lands within the project area does not preclude a net loss and fragmentation of habitats by the LNG projects, nor is there any assurance that FWS will acquire ocelot habitat before other projects impact the remaining acres. Further, the FWS asserts that the Northern aplomado falcon is limited similarly by remaining habitat in the Rio Grande Valley including the LNG project areas.	Comment noted. The intent of the referenced statement in the DEIS is to acknowledge that the listed conservation projects, which are included in our review of cumulative impacts, would not contribute to adverse cumulative impacts on habitat, but would be beneficial. The statement does not indicate that these projects preclude or otherwise alter the impacts of the other projects considered in the cumulative impacts analysis for which adverse impacts on habitat would occur.	
CI-11	Regarding the statement in the DEIS that "the Texas LNG Project would contribute to [ocelot and jaguarundi] habitat loss; however, this loss represents a small fraction of the overall available habitat present in the region," the FWS contends that this habitat loss contributes to the total cumulative loss of ocelot habitat within the project area previously cleared for development and agriculture.	We agree that the Project would contribute to the overall cumulative loss of ocelot habitat within the region. The statement referenced by FWS is a summary of the Project's direct impact on ocelot and jaguarundi habitat. The remainder of section 4.13.2.8 of the FEIS discusses how the cumulative impact of all projects considered, including the Texas LNG Project, would have a significant impact on ocelot and jaguarundi habitat.	
CI-12	The FWS commented that cumulative impacts on pollinator habitat loss should be assessed and contends that a loss of 249.3 acres associated with the Texas LNG Project in addition to cumulative impacts from the other two LNG projects and other projects in the area would cause a significant net loss of habitat.	Section 4.13.2.6 of the FEIS has been updated to include discussion of cumulative impacts on pollinator habitat.	

	Table 1	H-2	
	Responses to Comments on the Draft EIS		
<b>Comment Code</b>	<b>Comment Summary</b>	Response	
CI-13	FWS contends that the statement in the DEIS that some projects, such as the San Roman Wind Farm, are not anticipated to impact ocelot and jaguarundi habitat because they are located in primarily agricultural and open land, is incorrect as the San Roman project was not primarily on agriculture and open land, and impacted ocelot habitat and fragmented the Bahia Grande Ocelot Coastal Corridor between Bahia Grande and Laguna Atascosa NWR.	The FEIS has been updated to reflect that the construction of the San Roman windfarm impacted ocelot habitat and fragmented the Bahia Grande Ocelot Coastal Corridor.	
CI-14	Regarding the statement in the DEIS in section 4.13.2.8 that the area adjacent to the proposed Rio Grande LNG Project site is a conservation easement that would not be developed in the future, the FWS commented that the conservation easement expires in 2023. The FWS states that the Port of Brownsville may allow Annova LNG to use it as voluntary ocelot conservation by granting a conservation easement in perpetuity, but this is not certain. The FWS contends that ocelot habitat would be lost with the Rio Grande LNG and Annova LNG sites developed side by side, thus restricting the ocelot to the small conservation easement that might not stay in place. The Sierra Club had a similar comment, contending that additional discussion is necessary to evaluate the cumulative effects of the three LNG projects, with the potential loss of the wildlife corridor easement in 2023.	Comment noted. The FEIS has been updated to clarify that the conservation easement expires in 2023. Nevertheless, section 4.13.2.8 discusses that the habitat corridor remaining following the construction of the three LNG projects, if approved, would be restricted and that the presence of the facilities may deter ocelots from using the area.	
CI-15	We received a comment from the FWS in which they quoted the following statement from section 4.13.2.8 of the DEIS: "Annova has been working closely with the FWS to configure their proposed project to reduce potential impacts on ocelots and jaguarundis to the maximum extent practicable. This includes maintaining an approximately 1,500-foot-wide corridor to the west of the Annova LNG terminal, directly across from the existing wildlife corridor on the north side of the Brownsville Ship Channel." The FWS commented that "the remaining ocelot habitat that can be used for sheltering, resting and feeding would be impacted by the Annova project, and limit it to the 1,500-foot wide corridor."	Comment noted.	

	Table	H-2	
	Responses to Comments on the Draft EIS		
<b>Comment Code</b>	<b>Comment Summary</b>	Response	
CI-16	Regarding cumulative impacts on northern aplomado falcons, we received a comment from the FWS in which they refer to the following statement in the DEIS: "the Port of Brownsville projects are primarily located in an already industrialized area that likely does not provide suitable habitat for northern aplomado falcons." The FWS contends that all three proposed LNG projects have suitable northern aplomado falcon habitat, and the Port of Brownsville has several pairs of nesting birds within the project area. The FWS states that cumulative habitat impacts from past and present projects are diminishing the available habitat left for the recovery of the species. The FWS anticipate that permanent cumulative impacts for the northern aplomado falcon to be significant due to the limited habitat available, and the range needed for this species.	The statement from the DEIS referenced by FWS is specifically referring to the "Port of Brownsville Projects" presented in table 4.13.1-1, all of which are located at the western end of the Brownsville Ship Channel in industrialized area. We have updated section 4.13.2.8 to reflect FWS' assertion that cumulative impacts on northern aplomado falcons would be significant.	
CI-17	The National Park Service (NPS) contends that the distances cited throughout the DEIS from the Project site to the Palmito Ranch Palmito Ranch Battlefield National Historic Landmark (NHL), and the distances to certain points of public interest appear to be incorrect, being less than described in the DEIS. Regardless, the NPS states that the placement of 190-foot-tall LNG tanks, combined with similar structures at two other LNG facilities, would have an adverse impact on the viewshed for the Palmito Ranch Battlefield NHL. Additionally, these structures, combined with the San Roman and Cameron Windfarms, would similarly impact the viewshed at Palo Alto Battlefield National Historic Park (NHP). The NPS requests that colors are selected to be compatible with the landscape and reduce impacts to the viewshed from the Palmito Ranch Battlefield NHL and Palo Alto Battlefield NHP.	As stated in the response to comment VIS-03, Texas LNG has stated that the storage tanks must be white to reduce solar radiation absorption. The distance from the Palmito Ranch Battlefield NHL appears to be correct in the DEIS. Based on publicly available information, the limits of the battlefield do not extend north of SH 4 and is approximately 4.3 miles south of the Project site. As the NPS does not identify the other "certain points" to which they are referring in their comment, we cannot respond to other distances that they assert are incorrect. All distances cited in the FEIS were measured as accurately as possible based on publicly available information.	
CI-18	The NPS requests that Highways 550 and 511 to be considered as primary traffic routes. The construction and operation of three LNG facilities in conjunction with construction and operation of the SpaceX facility located at Boca Chica beach will generate a significant increase in truck and commercial traffic on these roadways which feed directly into the Port of Brownsville and SH 48. The NPS states that these roadways are immediately adjacent to Palo Alto Battlefield NHP and would adversely impact the quality and setting of the site in terms of increased noise and reduced air quality.	Section 4.13.2.10 has been updated to include a discussion of cumulative traffic impacts on highways 550 and 511.	

	Table 1	H-2
Responses to Comments on the Draft EIS		
<b>Comment Code</b>	<b>Comment Summary</b>	Response
CI-19	Regarding the electric transmission lines assessed for cumulative impacts, the NPS states that any additional high voltage lines coming to the three LNG facilities from the north or west have the potential to impact the viewshed of the Palo Alto Battlefield NHP. The NPS requests that new lines be co-located with existing lines.	Comment noted; however, FERC has no siting authority with regard to non- jurisdictional facilities.
CI-20	The NPS commented that they anticipate the cumulative impacts from the construction and operation of the three LNGs (combined with the existing San Roman Windfarm, Amfels, and other industrial port facilities) would have significant impacts on the visitor experience at Palmito Ranch Battlefield NHL and Palo Alto Battlefield NHP. The NPS states that the cumulative impact of these projects limit the ability of the visitor to connect to the significance of the cultural resources that are being preserved and interpreted at these sites.	We have updated section 4.13.2.9 to include the assertion that cumulative impacts on the Palo Alto Battlefield NHP and Palmito Ranch Battlefield NHL would be significant.
CI-21	Regarding cumulative impacts, the Sierra Club asserts that the EIS takes a broad, aggregated approach to past actions and does not consider resources that have already been affected by past actions. The Sierra Club asserts that FERC must include a detailed analysis of the impacts that already exist in the sub-region of Texas for each affected resourced to serve as an environmental baseline to which the impacts from the Project and other foreseeable projects is added.	Section 4.13.1 of the FEIS provides a brief discussion regarding past actions that have affected resources in the Project area. In addition, the remainder of section 4 outlines the baseline conditions in the Project area.
CI-22	The Sierra Club contends that the DEIS fails to adequately disclose cumulative impacts to specific aquatic resources and without a final mitigation plan being made available concurrent with the DEIS, the public cannot meaningfully comment on cumulative impacts on these resources.	As discussed in response to comment GEN-04, the EIS provides sufficient detail to enable the reader to understand and consider the issues raised by the Project, and addresses a reasonable range of mitigation and alternatives. Further, the mitigation plans for all three LNG projects would be finalized in coordination with the COE Section 404 permit process. None of the projects would be permitted to proceed with construction (if approved) until the mitigation plans have been finalized.
CI-23	The Sierra Club stated that the air cumulative impacts analysis should consider ozone based on TCEQ modeling guidance. The Sierra Club referenced inconsistencies between the DEIS, Rio Grande LNG's DEIS, and TCEQ's modeling analysis regarding projected maximum 8-hour ozone impacts, and states these inconsistencies must be reconciled.	Comment noted. Section 4.13.2.12 of the FEIS has been revised to include a discussion of cumulative impacts on ozone that accounts for Texas LNG emissions.

	Table H-2       Responses to Comments on the Draft EIS		
Comment Code	Comment Summary	Response	
CULTURAL RES	OURCES		
CULT-01	One commenter claimed that the Texas LNG Terminal is located on Native owned land, while two others claim that the Project would prohibit the Carrizo/Comecrudo Tribe of Texas from accessing and preserving their ancestral relics and burials associated with the Garcia Pasture Site. Another commenter is opposed to excavations at sacred sites and claims the Texas Railroad Commission has information on native occupations.	The Garcia Pasture Site did yield burials. The Garcia Pasture Site is listed on the National Register of Historic Places (NRHP), and the FERC agrees that the Project would have an adverse effect on the site. Texas LNG proposes to excavate portions of site 41CF8 to mitigate impacts; with the agreement of the Texas State Historic Preservation Office (SHPO). This is explained in section 4.10 of this EIS. No Native American group has ever owned the Project site; nor has any tribe had access to the tract in modern times, as it is privately owned. The Project site is located on land currently owned by the BND. We are unaware of any records at the Texas Railroad Commission related to native occupations in the Project area. However, as documented in section 4.10, Texas LNG did check the records of the SHPO.	
CULT-02	We received two comments regarding impacts on important Native American sites along the pipeline.	There is no jurisdictional pipeline associated with the Texas LNG Project. This comment may be related to the Rio Grande LNG Project or is outside of the FERC's jurisdiction.	
CULT-03	Several commenters assert that sufficient consultation with Native Americans, including the Carrizo/Comecrudo Tribe of Texas, was not conducted. Some commenters go on to assert that this invalidates the EIS.	As discussed in section 4.10.1.3, FERC initiated consultations with Native American tribes regarding the Project. Further, the Carrizo/Comecrudo Tribe of Texas requested that Texas LNG provide additional information related to the Project. Texas LNG provided the requested information on October 26, 2017. In addition, the Carrizo/Comecrudo Tribe of Texas was included on notices issued by FERC and participated in the public comment meetings.	
CULT-04	We received several comments regarding impacts on the Garcia Pasture Site present within the Project boundary, which is listed on the NRHP. A form letter we received stated that impacts on cultural values and historic conservation are understated in the EIS. Friends of the Wildlife Corridor contend that a finding of no significant impacts on cultural resources when a NRHP site is impacted is contradictory.	As discussed in section 4.10 of the FEIS the assessment of impacts on cultural resources present on the Project site were determined in coordination with the Texas SHPO and are in compliance with Section 106 of the National Historic Preservation Act (NHPA). Therefore, we disagree with the assertion that the impacts are understated in the DEIS.	
CULT-05	One commenter asserts that there are no details in the EIS regarding how and when cultural resource surveys occurred.	Section 4.10.1.6 of the FEIS identifies the dates that cultural resource surveys were conducted as well as the methods used.	

	Table	H-2	
	Responses to Comments on the Draft EIS		
<b>Comment Code</b>	<b>Comment Summary</b>	Response	
CULT-06	One commenter claims that the DEIS indicated that impacts on the Garcia Pasture Site would not be significant, requests that the EIS include the Treatment Plan, and that consultation should be documented with the Advisory Council on Historic Properties (ACHP).	The FEIS clarifies that the Project would have an adverse effect on the Garcia Pasture Site. The EIS is a summary document, and therefore does not include copies of all plans, although it references the Treatment Plan filed into the FERC docket. The Treatment Plan contains privileged information; therefore, this plan is not publicly available. The FEIS was also corrected to state that the FERC afforded the ACHP with an opportunity to comment on the undertaking in response in our adverse effect determination letter dated February 12, 2019.	
CULT-07	The Carrizo/Comecrudo Nation of Texas filed a letter with the FERC dated October 2, 2018 stating concerns with the desecration of tribal cultural identity, that the NRHP-listed Garcia Pasture Site is surrounded by burials and midden sites, that the company did not do due diligence on historical and archaeological research, that the Project area contains Native American hunting and fishing sites, and that Texas LNG did not consult with Native Americans.	The FEIS has been corrected to acknowledge the October 2, 2018 letter to FERC from the Carrizo/Comecrudo Nation of Texas. We note that while there are no federal laws or regulations that require consultations with non-federally recognized Native American organizations (the Carrizo/Comecrudo Nation of Texas is not federally recognized), Texas LNG did communicate with the Carrizo/Comecrudo Nation, providing them with information about the Project. Section 4.10 of the EIS provides details about historical and archaeological research conducted by Texas LNG, and the cultural resources surveys of the terminal location that have been completed. The Garcia Pasture Site did yield burials. If burials are found during excavations and construction, Texas LNG would implement its unanticipated discoveries plan, as discussed in section 4.10.3. Section 4.10 concludes that the Project would have an adverse effect on the Garcia Pasture Site.	
CULT-08	We received comments from the Sierra Club that stated that the NHPA Section 106 process must be completed before the issuance of a Commission Order. The 106 process allows the agency to consider impacts on historic properties and afford the ACHP an opportunity to comment.	The Courts have upheld the Commission practice of issuing a conditioned Order (see Del. Riverkeeper Network v FERC). It is standard practice for a Commission Order to include a condition that construction may not proceed until after the NHPA Section 106 compliance process has been completed. This practice is also upheld by the courts (see Grapevine v FAA). We summarize our compliance with Section 106 in section 4.10 of the EIS, which stated that the Section 106 process would be completed when the FERC affords the ACHP an opportunity to comment and executes an MOA for this Project. The FERC gave the ACHP an opportunity to comment in response to our February 12, 2019 letter determining an adverse effect on an historic property (Garcia Pasture Site). The MOA would not be developed until after the Project is authorized by the Commission, but before construction would be allowed to begin.	
CULT-09	The Sierra Club claims that the indirect area of potential effect (APE) should be reconsidered because the Palo Alto Battlefield National Historic Park and National Historic Landmark and the Palmito Ranch Battle Battlefield National Historic Landmark are near the Texas LNG terminal location.	The Palmito Ranch Battle Battlefield NHL is over 4 miles away, and the Palo Alto Battlefield NHP and NHL are more than 12 miles from the LNG terminal. While we disagree that these features are near the Texas LNG terminal, the EIS includes a visual impact analysis for the battlefields. As stated in section 4.10 of the EIS, in accordance with 36 Code of Federal Regulations (CFR) Part 800.4(a)(1), the FERC determined the APE in consultation with the SHPO. Therefore, we conclude that there is no need to reconsider the APE.	

	Table	H-2	
	Responses to Comments on the Draft EIS		
<b>Comment Code</b>	<b>Comment Summary</b>	Response	
CULT-10	Texas LNG identified a sentence fragment ("Identification of Historic Properties") in section 4.10.1.3 and requested that it be deleted or relocated as appropriate.	The sentence fragment has been removed from section 4.10.1.3 in the FEIS. In the FEIS section 4.10.2 has been re-labeled "Identification of Historic Properties."	
CULT-11	We received a comment from the NPS requesting to participate as a "consulting party" for the Project in a letter dated August 31, 2015. The NPS states that they assume that under the Notice of Intent language in section 4.10.1, that they are a consulting party to the undertaking along with the SHPO. The proposed Project site contains the Garcia Pasture Site (41CF8) which is listed on the NRHP. The NPS is concerned that the cultural resource consultants working for Texas LNG did not use prehistoric sites from other regions of the gulf coast as a baseline to make comparisons to determine or assign significance, integrity, or research potential to the sites of the Rio Grande Delta. The NPS requests that, if the Project is authorized, FERC ensure that the appropriate level of data recovery occur for site 41CF8.	In section 4.10 of the FEIS, we accept the NPS as a consulting party. Section 4.10 states that Site 41CF8 was partly excavated by the Texas State Historical Survey Committee in 1970, and tested again by NRG in 2015. Texas LNG produced at Treatment Plan for Site 41CF8, that was submitted to the NPS. However, the NPS has not yet filed its approval of that plan.	
CULT-12	As a consulting party to this project, the NPS requests being involved in the development of the MOA. In addition, the NPS requests to receive all Section 106 correspondences in regards to the consultations between FERC, SHPO, and any other Section 106 consulting party. The NPS contends that it is not clear how FERC and SHPO concurred on an adverse effect finding, as early reviews of the Section 106 evaluations seem to indicate a finding of no historic properties affected which is inconsistent with the adverse effect determination in the DEIS.	In section 4.10 of the FEIS, we accept the NPS as a consulting party, and state that they would have a role in the development of the MOA. That section indicates that the SHPO issued a letter to Texas LNG on May 27, 2016 stating concurrence with the recommendations in the Phase I report that areas 1 and 5 of Site 41CF8 contain intact stratified remains and the company should produce a treatment plan to mitigate adverse effects. All section 106 correspondence can be found electronically on the internet through the FERC website (www.ferc.gov), by clicking on "Documents & Filings" to use our eLibrary system.	
CULT-13	The NPS commented that the report on page 2C-150 in the Conceptual Mitigation Plan provided in appendix C of the DEIS describes a Memorandum of Understanding in regards to a lease agreement, but the body of the DEIS references a Memorandum of Agreement (MOA) to resolve adverse effects under Section 106. The NPS states that this is confusing and requests FERC clarify the use of the Memorandum of Understanding and MOA in terms that satisfy the Section 106 requirement to resolve the adverse effects under Section 106.	The Memorandum of Understanding presented in appendix C of the DEIS, is an attachment to the Conceptual Mitigation Plan that was prepared by Texas LNG as part of its COE Section 404 Application. The Memorandum of Agreement referenced in the DEIS is developed between the ACHP and FERC to satisfy the requirements of Section 106. As discussed in response to comment WET-02, the Conceptual Mitigation Plan is being revised and is not included in the FEIS.	
CULT-14	One commenter asserts that there is not enough detail in the EIS regarding the Native American Graves and Repatriation Act (NAGPRA).	NAGPRA only applies to actions on federal lands. As the Project would be constructed on private lands, NAGPRA does not apply.	

Table H-2			
Comment Colle	Responses to Comments on the Draft EIS		
Comment Code	Comment Summary	Response	
GENERAL COM	MENTS		
GEN-01	Many commenters provided statements of support for the project, siting various beneficial impacts such as increased jobs and reduction of coal and oil overseas.	Comment noted.	
GEN-02	Comment addresses the COE Public Notice and describes the general lack of information that was provided.	The COE issued and prepared the Public Notice associated with the Texas LNG Project Section 404 Permit; therefore, FERC cannot respond to comments on a document that we did not prepare.	
GEN-03	Many commenters provided general comments regarding their opposition to the Project, including comments about various environmental impacts that did not include specific details pertaining to information in the DEIS (e.g., statements of general concern for impacts on wetlands, wildlife, tourism, air quality, or safety). Some commenters also contend that because the DEIS identified certain Project-related impacts, the Project should not be approved. This includes several form letters and other comments that contend that because FERC determined that there would be significant cumulative impacts on various resources, a permit cannot be issued. Similarly, several commenters suggested that if FERC permits the Texas LNG Project, then it cannot approve the Rio Grande LNG Project or Annova LNG Project, because cumulative impacts would be too great (significant).	Comment noted. The EIS is not a decision document, rather it is a tool to ensure that the potential environmental impacts that would occur as a result of a federal action are fully analyzed and presented, in compliance with NEPA. Under NEPA, the determination that an impact is significant necessitates the preparation of an EIS (as opposed to an EA). In accordance with NEPA, we have prepared this EIS to present the environmental impacts that would occur as a result of the project. The decision of whether to authorize the Project is determined by the FERC Commissioners.	

Table H-2		
Comment Code	Responses to Commen Comment Summary	ts on the Draft EIS Response
GEN-04	Many commenters provided comments on the adequacy of the DEIS, including that the analysis of the in the DEIS was flawed or inadequate, our conclusions are not appropriate or correct, or due diligence was not done. Commenters contend that our analysis and conclusions in the DEIS are not adequate because certain environmental data or documents have not been provided by Texas LNG and are not available for public review and comment. As such, some commenters state that a revised DEIS should be issued with a new or extended comment period. Many commenters state that the public comment period should be extended for two weeks after Texas LNG provides all data and documents mentioned in the	We disagree. The EIS discloses the potential impacts on environmental resources resulting from construction and operation of the Project. The EIS was prepared in accordance with NEPA, Council on Environmental Quality (CEQ) guidelines, and other applicable requirements. The EIS includes sufficient detail to enable the reader to understand and consider the issues raised by the Project and addresses a range of alternatives. This EIS is consistent with FERC style, formatting, and policy regarding NEPA evaluation of alternatives and different impact types, including cumulative impacts. The EIS is comprehensive and thorough in its identification and evaluation of feasible mitigation measures to reduce those effects whenever possible.
	DEIS.	The DEIS comment period was consistent with the FERC's typical comment period of 45 days. While some information was pending at the issuance of the DEIS, the public was not deprived of a meaningful opportunity to comment on substantial adverse environmental effects of the Project or a feasible way to mitigate or avoid such effects. The EIS includes sufficient detail to enable the reader to understand and consider the issues raised by the Project, and addresses a reasonable range of alternatives.
		The FEIS includes additional information provided by Texas LNG, cooperating agencies, and new or revised information based on substantive comments on the DEIS.
GEN-05	Several commenters contend that because consultations with the FWS, NMFS, and SHPO are not complete, the DEIS cannot be accurate. They also state that FERC cannot authorize a project until these consultations are complete.	The EIS was prepared in accordance with NEPA, CEQ guidelines and other applicable requirements. In addition to conducting its own independent analysis of the Project, FERC also relies on the expertise of federal, state, and local agencies who have regulatory authority and oversight of the laws, rules, and regulations described in the EIS. The outreach and agency engagement conducted for the Project is described in section 1 of the EIS. Both the ESA and the Magnuson- Stevens Fishery Conservation Management Act encourage inclusion of the Biological Assessment and Essential Fish Habitat Assessment in the NEPA document (EIS). An applicant must also demonstrate that it has conducted surveys in accordance with a regulatory agency's protocols and/or the law, and consulted with the appropriate agency personnel and applied for applicable permits.
GEN-06	We received several comments that addressed specific impacts related to the Rio Grande LNG Project.	Those comments, if filed on both Project dockets, will be addressed in the Rio Grande LNG FEIS. Comments pertaining specifically to the Texas LNG Project, or generally to both LNG projects, are addressed herein.

Table H-2			
	Responses to Comments on the Draft EIS		
<b>Comment Code</b>	<b>Comment Summary</b>	Response	
GEN-07	Many commenters contend that the DEIS should have been made available in Spanish. In addition, one commenter stated that Spanish language materials and interpreters should have been available at the public comment meeting.	We received one comment during the scoping period requesting that Project materials be translated into Spanish. Executive Order No. 12898, which informs the federal government's approach to issues of environmental justice, provides that "Each Federal agency may, whenever practicable and appropriate, translate crucial public documents, notices, and hearings relating to human health or the environment for limited English-speaking populations." However, Executive Order No. 12898 applies to the agencies specified in section 1-102 of that Order, and the Commission is not one of the specified agencies. Consequently, even if translation were required under Executive Order No. 12898, the provisions of the Order are not binding on the Commission. However, it is current Commission practice to address environmental justice in its NEPA document when raised. Therefore, we have included this discussion in the FEIS in section 4.9.9. Further, in an effort to include Spanish language speakers in the NEPA process, Spanish language Project materials were made available to the public during the scoping meeting and public comment meeting held in Port Isabel and described in section 1.3.1 of the FEIS. In addition, a translator was available to assist Spanish language materials that were made available were utilized by attendees. As such, we determined that translation of the draft EIS into Spanish was not necessary.	
GEN-08	Many commenters stated general opposition to the Project due to a desire to omit development of fossil fuels and invest in more renewable energy resources.	Comment noted. As discussed in response to comment CLIM-02, the purpose of the FEIS is to evaluate and disclose the potential impacts of the proposed Project. Therefore, this topic is outside the scope of the EIS.	
GEN-09	Numerous comments were received regarding the impacts of "fracking" on the environment and general opposition to export or use of natural gas extracted by means of "fracking." In addition, we received numerous form letters that incorrectly assert that the scope of the Project includes fracking at the Project site.	The Project would not involve gas extraction activities. Section 1.3 of the FEIS addresses comments that we received recommending that environmental impacts associated with natural gas production, including the practice of hydraulic fracturing ("fracking"), be evaluated in our review.	

Table H-2			
Responses to Comments on the Draft EIS			
<b>Comment Code</b>	<b>Comment Summary</b>	Response	
GEN-10	Many commenters state that there is no need for the Project because Texas LNG does not have binding contracts, or indicate that the impacts from the Project would occur when there are no customers. Further, the Sierra Club contends that, in accordance with the DOE authorization to export to Free Trade Agreement (FTA) countries, Texas LNG must file all long-term contracts associated with the long-term export of LNG from the Project within 30 days of their execution. To date, Texas LNG has not filed any contracts. The Sierra Club also states that the DEIS does not provide other evidence of market need or support for the Project. The Sierra Club also contends that based on the U.S. Energy Information Administration's Annual Energy Outlook, other LNG export facilities that are already operational or under construction have capacity to saturate the demand. The Sierra Club also states that the recent NERA Economic Consulting report for the DOE provides a higher estimate of global demand due to flawed assumptions.	Under section 3 of the Natural Gas Act, oversight for LNG export is divided between the Commission and the U.S. Department of Energy (DOE). FERC is responsible for the siting of LNG facilities, but does not determine the need for a project. It is the DOE, not the Commission, which retains the exclusive authority over the export of the natural gas as a commodity, including the responsibility to consider whether the exportation of that gas is in the public interest. As discussed in section 1.2.1.2, the DOE issued an order granting authorization to Texas LNG to export LNG by vessel from the LNG terminal to free trade agreement countries. In accordance with the Natural Gas Act and Energy Policy Act of 1992, export to a country with which there is an FTA requiring national treatment for trade in natural gas, is deemed consistent with the public interest.	
GEN-11	Many commenters note that local municipalities such as Port Isabel have passed resolutions against the Project.	The resolutions regarding opposition to the Project are noted.	
GEN-12	One commenter stated that the Project should not be compared to other natural gas facilities.	Comment noted.	
GEN-13	One commenter stated that corruption of local officials has influenced decisions and that groups of individuals opposed to the project were prevented from protesting the Project.	This comment is outside of the scope of the EIS. We note that we have requested public and agency comments on this project through the Notice of Intent and Notice of Availability and have received many comments.	
GEN-14	Many commenters incorrectly characterized the project as transporting oil.	Section 2.0 of the FEIS provides a description of the Project. No oil-related facilities are proposed as part of the Project.	

Table H-2		
Comment Code	Responses to Commen Comment Summary	ts on the Draft EIS Response
GEN-15	Many commenters did not approve of the public comment format and believed that separate public comment meetings should have been held for the Rio Grande LNG Project and Texas LNG Project, or the public comment period should have been extended to allow additional time to review two DEISs. In addition, the Sierra Club contends that the public comment format that was used for the Project (comments given one-on-one with a court reporter rather than a town hall format) was an intimidating environment.	The format of the DEIS comment session was consistent with FERC's most recent public outreach efforts. FERC considers and weighs all comments equally regardless of the format they are presented. Additionally, FERC's revised meeting format was developed primarily to ensure more people would have the opportunity to provide comments without some of the time constraints associated with the former meeting format. We disagree with the assertion that the format of the public comment meeting was intimidating, as individuals who wanted to submit oral comments were not required to make public speeches in front of others who may or may not share their opinions and beliefs.
GEN-16	We received a form letter from several individuals as well as a letter from the Friends of the Laguna Atascosa NWR that describes the ongoing restoration efforts in the region and states that conservation efforts demonstrates strong social and cultural values. The letter contends that authorizing the Project would conflict with regional and cultural values by continuing the trend of impacting or destroying the remaining ecosystems in the area. Other similar comments were also received.	Comment noted.
GEN-17	Many commenters state that the EIS does not evaluate potential impacts associated with induced production of natural gas, associated gathering and distribution facilities, and end-use combustion of the natural gas.	See responses to comments CLIM-06 and GEN-09.
GEN-18	Comment that the Commission is biased.	This comment is outside of the scope of the EIS.
GEN-19	We received several comments state there is no guarantee that Texas LNG would adopt the recommendations of the FERC Staff outlined in the EIS.	The recommendations included in the FEIS are the recommendations of the FERC staff to the Commission. FERC staff recommend these measures be included as conditions to any authorization issued by the Commission. If the Commission adopts our recommendations, they become mandatory and Texas LNG would be required to adhere to the conditions of the authorization (if approved).

Table H-2         Responses to Comments on the Draft EIS		
GEN-20	We received several comments suggesting that the FERC non- jurisdictional natural gas pipeline that would deliver gas to the Project should be included and fully analyzed in the EIS, including comments from FWS. One commenter asserted that the pipeline that would deliver gas to Texas LNG is subject to NEPA because the pipeline was planned and engineered by Texas LNG. Further, the commenter states that the pipeline should be evaluated by a NEPA attorney to determine if the "piece-mealing" of the project under NEPA has occurred.	As described in the DEIS, FERC does not have jurisdiction over the siting or construction of the intrastate natural gas pipeline which would be owned, operated, and maintained by other entities. Nevertheless, the impacts associated with these non-jurisdictional facilities have been estimated to the best of our ability based on available information provided by Texas LNG. The location and land requirements of the non-jurisdictional facilities are presented in the FEIS in section 1.4 and impacts associated with these facilities are addressed in the cumulative impacts analysis in section 4.13.
GEN-21	One commenter states that Texas LNG should have to restore the Project site to its previous condition or clean-up chemical waste if the LNG terminal closes.	Texas LNG would have to file a separate application to abandon the terminal and FERC would evaluate environmental impacts of the site abandonment if and when necessary.
GEN-22	Several commenters contend that because sound and light impacts are physical changes, it should not extend beyond the limits of the Project site, including into the Laguna Atascosa NWR.	Comment noted. Light and sound impacts inherently extend beyond the direct footprint of a facility. As such, the EIS fully analyses and considers these impacts on all areas potentially affected by light and sound. These impacts are presented throughout the EIS including in sections 4.6, 4.7, 4.8, and 4.11.2.
GEN-23	Several commenters contend Valley Crossing has publicly stated that they will not provide gas to LNG terminals, although Texas LNG proposes to interconnect with Valley Crossing to transport natural gas to the Project site. The commenters state that FERC should verify if any agreements are in place with Valley Crossing prior to issuing a permit, and that such agreements should be issued in a revised DEIS with an extended comment period. Other commenters suggest that a comprehensive NEPA review of the Valley Crossing Pipeline is necessary.	Supply agreements are subject to change and a previous statement from Valley Crossing Pipeline may not accurately reflect the current state of gas supply agreements. The siting of the natural gas pipeline is outside of the jurisdiction of FERC.
GEN-24	Some commenters expressed opposition to the government's use of eminent domain.	This comment does not apply to the Project, as Texas LNG has a lease agreement with the BND for the entirety of the Project footprint. All of this facility would be constructed under Section 3 of the Natural Gas Act, which does not convey eminent domain.
GEN-25	The EPA provided a letter stating that they have no comments on the DEIS for the Project.	Comment noted.

Table H-2				
	Responses to Comments on the Draft EIS			
<b>Comment Code</b>	<b>Comment Summary</b>	Response		
GEN-26	One commenter contends that the information that Texas LNG filed in response to the DEIS was not filed with sufficient time to allow public review and comment. The commenter also summarized the contents of Texas LNG's comments on the DEIS.	The DEIS includes sufficient detail to enable the reader to understand and consider the issues raised by the Project, and addresses a reasonable range of alternatives. The FEIS includes additional information provided by Texas LNG, cooperating agencies, and new or revised information based on substantive comments on the DEIS and does not prevent meaningful review of the Project impacts. FERCs responses to Texas LNG's comments are provided herein.		
GEN-27	One commenter questions if the Project is necessary for the energy security of Texas LNG's "purported customer base" and if Texas LNG has customer commitments to cover the cost of construction.	This is topic is outside the scope of the EIS. See response to comment GEN-10.		
GEN-28	One commenter contends that the EIS "pre-judges the project as a given, to be followed by another LNG project now in the approval process."	The EIS is not a decision document and is developed based on information provided by Texas LNG as well as the FERC staff's independent analysis and input from federal, state, and local agencies with regulatory authority over the Project. All discussions of impacts associated with the Project and discussed in the EIS are <i>if</i> the Project is approved. The decision of whether or not to approve a Project is that of the Commission.		
GEN-29	Texas LNG requested that FERC replace the term "turbo expander" with "heavy hydrocarbon removal unit" in several locations in the DEIS. Texas LNG states that while there would be a turbo expander as part of the Project, it is just one piece of equipment in the system.	The FEIS has been updated.		
GEN-30	Texas LNG requested that "NGLC" in section 4.11.1.2 of the DEIS be defined.	The FEIS has been updated to define NGLC (net ground level concentration).		
GEN-31	Texas LNG requested that FERC clarify throughout the DEIS that the Valley Crossing Pipeline was placed into service on October 31, 2018.	The FEIS has been updated to reflect that the Valley Crossing Pipeline was placed into service in October of 2018.		
GEN-32	Texas LNG noted that section 4.13.2.8 references a section 4.7.1.5, although the DEIS does not have a section 4.7.1.5.	The FEIS has been updated to remove this discrepancy.		

Table H-2			
Responses to Comments on the Draft EIS			
<b>Comment Code</b>	<b>Comment Summary</b>	Response	
GEN-33	We received a comment from TPWD that contends that the non- jurisdictional pipeline, water line, and transmission lines are connected actions. TPWD recommends that potential impacts related to the construction of the water line, natural gas pipeline, and electric transmission line be evaluated and included in the FEIS.	As described in section 1.4 of the EIS, FERC does not have jurisdiction over the siting or construction of the intrastate natural gas pipeline, water line, or overhead transmission line, all of which would be owned, operated, and maintained by other entities. Nevertheless, the impacts associated with these non-jurisdictional facilities have been estimated to the best of our ability based on available information provided by Texas LNG and reviewed by the FERC staff. The location and land requirements of the non-jurisdictional facilities are presented in the FEIS in section 1.4 and impacts associated with these facilities are addressed in the cumulative impacts analysis in section 4.13.	
GEN-34	We received a comment from the FWS that states that Texas LNG submitted an application to the COE for both the LNG facility and the natural gas supply pipeline. The FWS asserts that because the non-jurisdictional natural gas pipeline is connected to the Project it should be included in FERC's EIS. The FWS contends that the environmental impacts of the natural gas pipeline, especially those triggering consultation under Section 7 of the ESA, would require separate analysis by the COE. FWS recommends that the EIS reflects that Texas LNG would not be allowed to begin Project construction until endangered species consultations are complete with FERC and with the COE.	As described in section 1.4 of the EIS, FERC does not have jurisdiction over the siting or construction of the intrastate natural gas pipeline, which would be owned, operated, and maintained by other entities. Nevertheless, the impacts associated with this non-jurisdictional facility have been estimated to the best of our ability based on available information provided by Texas LNG and reviewed by FERC staff. The location and land requirements of the non-jurisdictional natural gas pipeline are presented in the FEIS in section 1.4 and impacts associated with these facilities are addressed in the cumulative impacts analysis in section 4.13. The BA has been updated to identify the species that are anticipated to occur along the pipeline route. Recommendation 9 in section 5.2 of the FEIS states that Texas LNG must file documentation that it has received all applicable authorizations required under federal law (or waiver thereof) prior to commencing construction of any Project facilities. Further, recommendation 18 requires that all Section 7 consultations are complete prior to Texas LNG commencing construction activities.	
GEN-35	The FWS recommends that natural gas pipeline as well as the potable waterline be directionally drilled under the land held in conservation easement between Port of Brownsville and FWS along State Highway 48, similar to the adjacent Valley Crossing Pipeline, to avoid damaging ocelot habitat. If this does not occur, additional ocelot habitat will be destroyed.	Comment noted. FERC does not have jurisdiction regarding construction methods that are used for non-jurisdictional facilities. Potential impacts on ocelot habitat as a result of the non-jurisdictional facilities are discussed in section 4.13.2.8 of the FEIS. Further, FERC has determined that these impacts would be significant.	

	Table H-2			
	Responses to Comments on the Draft EIS			
<b>Comment Code</b>	Comment Summary	Response		
GEN-36	FWS commented that figure 2.5.4-2 illustrates an access road to PA 5A; however, the DEIS does not address the proposed use of this road, including any improvements that would need to be implemented. FWS states that it appears that a portion of the road transects property managed by the FWS's National Wildlife Refuge system. In addition, FWS states that a portion of the illustrated roadway closest to the Brownsville Ship Channel appears to cross through the project area for the Annova LNG export facility. FWS recommends that the DEIS include an analysis of this roadway including proposed improvements, permissions needed for accessing the area, and solutions for conflict with the Annova LNG site.	Texas LNG has stated that the road that leads to PA 5A is an existing road that is used by the Port of Brownsville and its contractors. Texas LNG does not anticipate that any improvements would be necessary to this road and has not proposed any improvements to date (Accession No. 2016928-5176). FERC is not aware of any coordination between the Annova LNG Project team and Texas LNG regarding the use of this road. Texas LNG indicated that the use of this road was included in the Biological Assessment that they provided to the FWS in 2016 as well as in consultations to the Texas SHPO. As with all properties proposed to be used by Texas LNG for the Project, Texas LNG would need to coordinate access with the property owners prior to use. The FEIS (sections 2.5.4.2 and 4.8.4.10) and BA have been updated to clarify that no improvements to this road are proposed, but that the road does cross the Lower Rio Grande Valley NWR.		
GEN-37	The FWS states that the DEIS notes that, as a cooperating agency, the COE would adopt the EIS in compliance with 40 CFR 1506.3 if, after an independent review of the document, it concludes that the EIS satisfies the COE's comments and suggestions. FWS recommends that the EIS reflect that Texas LNG will not be allowed to begin any project construction until a permit from the COE, including an approved mitigation plan for the impacts of the Texas LNG export facility and supply pipeline on jurisdictional waters and wetlands, has been issued.	Recommendation 9 in section 5.2 of the FEIS states that Texas LNG must file documentation that it has received all applicable authorizations required under federal law (or waiver thereof) prior to commencing construction of any Project facilities.		

	Table H-2		
Responses to Comments on the Draft EIS			
<b>Comment Code</b>	<b>Comment Summary</b>	Response	
GEN-38	The FWS provided a comment in which they listed several plans that the DEIS states are still in draft form as well as a number of post-construction measures and monitoring requirements that do not have defined plans in the DEIS and have thus not been reviewed by FWS. These missing documents and other plans include: the Stormwater Pollution Prevention Plan, Texas LNG's Dredged Material Management Plan, restoration plan for temporary impacts to wetlands (which FWS states were not addressed in the Project-Specific Environmental Construction Plan), Texas LNG consultations with NMFS regarding EFH, report of completed consultation with the Advisory Council on Historic Preservation, particularly with regard to adverse impacts on the Garcia Pasture Site; plan with TPWD for identification of impacts to and implementation of Texas tortoise best management practices, including any capture and relocation plans, Texas Coastal Management Plan concurrence documentation, Documentation regarding the source of the imported fill for Texas LNG including documentation that it is free of contaminants and invasive species, Mitigation measures to be imposed by FERC for the cumulative impacts of concurrent construction and operation of the three proposed LNG facilities with regard to noise, lighting, traffic impacts, particularly with regard to endangered species and migratory birds. The FWS requests the opportunity to review information regarding the items outlined above. The FWS requests that FERC share their review process with FWS, other cooperating agencies, as well as state and local entities who have a stake in the decisions and processes that are to be implemented by the final documents.	All of the documents listed by FWS would be required to be filed with FERC and would be available on FERC's publicly accessible eLibrary (assuming that the information within is not privileged). Further, Section 7 consultations, including FWS review of applicable documents, would have to be completed prior to the start of construction.	
GEN-39	The Sierra Club contends that under the Natural Gas Act, the Commission cannot approve the Project if it determines that the Project would not be consistent with the public interest or are not required by the "public convenience and necessity." They assert that the determination of whether a Project is consistent with the public interest, depends upon the environmental impact of the Project. The Commission must consider whether impacts that are unavoidable and irreducible render the proposal inconsistent with the public interest.	FERC considers the public interest of a Project prior to making its decision on whether or not to approve it. As discussed in section 1.5, assessment of the proposed Project has included coordination with multiple federal and state agencies and requires permits or authorizations from additional entities.	

	Table	H-2
Responses to Comments on the Draft EIS		
Comment Code	Comment Summary	Response
GEN-40	The Sierra Club asserts that the EIS must address the impacts of Cooperating agencies' decisions, including the DOE. In addition, they state that FERC is not exempt from including indirect environmental impacts simply because local or state agencies have control over much of the relevant regulatory process. They assert that the Project would cause increases in gas production and use, and that these impacts must be evaluated. They contend that the decisions of cooperating agencies identified in section 1.2.1 of the EIS are connected actions, the consequences of which must be evaluated in the EIS.	Section 1.2 of the EIS identifies the cooperating agencies participating in development of the EIS and each agency's permit reviews applicable to the Project. As appropriate throughout the EIS, agency permitting actions and associated mitigation are addressed. The Sierra Club implies that the DOE's approval of the export of LNG necessitates the analysis of impacts associated with end uses of natural gas exported by the Project. Section 4.13.2.12 has been updated to include a discussion of the Project's contribution towards climate change. Review of the Project is limited to the economic and environmental impacts of the proposal before the Commission; therefore, the effects of LNG combustion in end-use/importing markets are outside of the scope of this EIS.
GEN-41	The Sierra Club contends that the natural gas pipeline that would connect to the Texas LNG terminal is FERC jurisdictional because by Texas LNG's own statements, Texas LNG plans to source some feed gas from outside Texas. A pipeline built to transport such gas is therefore a pipeline in interstate service, and subject to FERC jurisdiction under Section 7 of the Natural Gas Act. If FERC concludes that feed gas for the project will in fact all be produced in Texas, and therefore not be transported interstate, then this conclusion simplifies the analysis of the indirect effects of such gas production, and FERC cannot claim that it cannot foresee where such production will occur.	This is outside the scope of the EIS; nevertheless, impact associated with the non- jurisdictional pipeline are presented in sections 1.4 and 4.13.
GEN-42	One commenter asserts that the communities of South padre Island, Port Isabel, Long Island Village, and Laguna Vista did not have representation in the decision made by the Port of Brownsville to lease BND property to LNG companies.	This is outside the scope of the EIS.
GEN-43	We received one comment that Mexico, particularly the state of Tamaulipas and city of Matamoros, was not consulted.	FERC is not required to consult with foreign governments regarding projects proposed to be constructed entirely within the United States. Section 4.14 has been added to the FEIS to discuss transboundary effects of the Project.
GROUNDWATER	L	
GW-01	General comments regarding impacts on groundwater quality.	Impacts on groundwater associated with the Project are discussed in section 4.3.1 of the FEIS.

	Table 1	H-2	
	Responses to Comments on the Draft EIS		
Comment Code	<b>Comment Summary</b>	Response	
NOISE			
NOISE-01	One commenter contends that the statement that "construction and operation of the pipeline facilities would not contribute to significant cumulative noise impacts" is false and based on inaccurate data.	The commenter does not provide justification for the assertion that noise data presented in the EIS is false. The FERC staff and its contractors independently reviewed and verified information provided by Texas LNG. In addition, the EIS does not state that the "construction and operation of the pipeline facilities would not contribute to significant cumulative noise impacts."	
NOISE-02	Texas LNG clarified that no combustion turbines would be used on the Project site and requested that the word "combustion turbine" be replaced with "engines, motors."	The FEIS has been updated to remove the reference to combustion turbines.	
NOISE-03	The NPS is concerned about potential impacts to outdoor recreation and the visitor experience at the two battlefields caused by increased commercial traffic on FM 511 and SH 4 during the construction and operation of the three proposed LNG terminals. The sound associated with the projects, as well as increased volume of large commercial vehicles, could impede visitors' ability to recreate, connect with, and enjoy the resources the park is charged with preserving and interpreting. The NPS notes that the cumulative noise increase at Palmito Ranch observation deck location CP-1 could exceed 10 decibels (an approximate perceived doubling in loudness), a potential threshold for an audible increase that could diminish the integrity of the property's significant historic features. While the NPS states that they appreciate FERC using the lowest ambient level measured between the three LNG project, they state that due to the relatively short measurement duration, they remain concerned that noise impacts and audible effects to the historic landscape could nevertheless be higher than predicted, particularly during quiet periods when wind speeds are low. Based on the cumulative noise analysis at CP-1 and the potential impacts if all three LNG terminals are constructed, the NPS recommends a noise mitigation plan that minimizes audible increases on the historic landscape due to the cumulative noise of all three projects. The NPS suggests that the noise mitigation contain common noise control elements, such as improved enclosure designs for noisy equipment such as generators, engines, compressors and pumps; quieter cooling fan, pump, and compressor designs; improved (critical or hospital grade) exhaust mufflers for engines; and cooling area intake and exhaust noise silencers or other suppression.	Texas LNG has already minimized impacts through the implementation of measures outlined in section 4.11.2 and we find these measures to be acceptable. Further, we have included a recommendation that Texas LNG should file a full power noise survey following placement of the Project facilities in service, if approved.	

	Table H-2			
	Responses to Comments on the Draft EIS			
Comment Code	<b>Comment Summary</b>	Response		
RECREATION				
REC-01	One comment was received that states that the Project would impact future recreation uses outlined in the Cameron County Active Plan, including those within the Laguna Atascosa NWR, Jamie Zapata Boat Ramp, and Gayman Bridge.	Comment noted. Impacts on recreation areas in the Project vicinity, including the Jamie Zapata Boat Ramp and Laguna Atascosa NWR are discussed in section 4.8.4 of the FEIS.		
SAFETY AND RE	CLIABILITY			
SAFE-01	Several commenters expressed concern regarding the impacts of hurricanes or other natural disasters on the Project and how those events would impact public safety.	Section 4.12.5.5 of the EIS contains further information regarding the impacts of hurricanes and other natural disasters. Hurricanes, tornados, and other meteorological events have the potential to cause damage or failure of facilities due to high winds and floods, including failures from flying or floating debris. Extensive analysis and engineering evaluation and design has been performed for the proposed Texas LNG project, including LNG facility designs in accordance with 49 CFR 193 and ASCE 7-05. FERC staff believes the facility would be able to withstand storm surge without damage during a 500-year storm event, and has made recommendations in Section 4.12.6 to employ settlement monitoring program to ensure site grade and earthen berms are maintained. In addition, Section 4.12.5.7 of the EIS contains further information of the onsite and offsite emergency response plans, and the plans should include a hurricane preparedness plan to ensure adequate preparations are made prior to landfall.		

	Table H-2		
Responses to Comments on the Draft EIS           Comment Code         Comment Summary         Response			
SAFE-02	We received several comments stating that leaks of the tanks, pipeline, and LNG carriers are inevitable.	Section 4.12.5 of the FEIS contains more details on the engineering and technical review of Texas LNG's preliminary engineering design. Process design and mechanical design reviews have been performed on the facility, and FERC staff considers an acceptable design to include various layers of protection or safeguards to reduce the risk of a potentially hazardous scenario from developing into an event that could impact the offsite public. If operational control of the facilities were lost and operational controls and emergency shutdown systems failed to maintain the Liquefaction Project within the design limits of the piping, containers, and safety relief valves, a release could potentially occur. FERC regulations under 18 CFR 380.12(o) (1) through (4) require applicants to provide further information to mitigate these events. Texas LNG performed a preliminary fire protection evaluation to ensure that adequate mitigation would be in place, including spill containment and spacing, hazard detection, emergency shutdown and depressurization systems, hazard control, firewater coverage, structural protection, and onsite and offsite emergency response. FERC staff has recommended further final design of the proposed facility. In addition, U.S. Department of Transportation (DOT) safety regulatory requirements are described in section 4.12.2, and have described the siting requirements of liquefaction facilities with regard to ensuring that the proposed selection and location would not pose an unacceptable level or risk to public safety as required by DOT's regulations under 49 CFR 193, Subpart B. DOT reviewed the information submitted by Texas LNG to demonstrate compliance with the safety standards prescribed in 49 CFR 193 Subpart B and issued a Letter of Determination (LOD) to FERC on February 13, 2019.	
SAFE-03	Many commenters, including the Sierra Club, stated that there would be no way to evacuate in the event of an incident at the Project site. In addition, commenters stated that the nearest hospitals are in Brownsville and any incident involving the evacuation of communities in Port Isabel or South Padre Island would not be able to reach medical facilities.	Section 4.12.5.7 of the EIS contains more information on the onsite and offsite emergency response plans. Texas LNG would continue these collaborative efforts during the development, design, and construction of the Liquefaction Project. FERC staff recommended in section 4.12.6 that Texas LNG provide periodic updates on the development of these plans and ensure they are in place prior to introduction of hazardous fluids. In addition, FERC staff recommends in section 4.12.6 that project facilities be subject to regular inspections throughout the life of the facility and would continue to require Texas LNG to provide updates to the ERP.	

	Table	H-2	
	Responses to Comments on the Draft EIS		
<b>Comment Code</b>	<b>Comment Summary</b>	Response	
SAFE-04	Several commenters expressed concerns regarding the potential for the Project to threaten national security due to either its proximity to the Mexico border or potential terrorist target.	Section 4.12.4 of the FEIS provides further details on the LNG facility security. The security requirements for the proposed project are governed by 33 CFR 105, 33 CFR 127, and 49 CFR 193, Subpart J – Security. 33 CFR 105, as authorized by the Maritime Transportation Security Act, requires all terminal owners and operators to submit a Facility Security Assessment and a Facility Security Plan to the Coast Guard for review and approval before commencement of operations of the proposed project facilities. Texas LNG would also be required to control and restrict access, patrol and monitor the plant, detect unauthorized access, and respond to security threats or breaches under 33 CFR 105.	
SAFE-05	One commenter requested to be educated on what safety parameters are in place for the Project.	Refer to the response to comment SAFE-02.	
SAFE-06	Many commenters were concerned with the proximity of the LNG carriers to coastal communities along the Brownsville Ship Channel.	Section 4.12.3 of the FEIS contains further information of the U.S. Coast Guard (Coast Guard) regulatory requirements. This includes LNG carrier security plans, risk management strategies, and characterization of the LNG carrier route. In a letter dated February 14, 2018, the Coast Guard issued an LOR and LOR Analysis to FERC stating that the Brownsville Ship Channel would be considered suitable for accommodating the type and frequency of LNG marine traffic associated with this Project. The LOR was based on full implementation of the strategies and risk management measures identified by the Coast Guard to Texas LNG in its Waterway Suitability Assessment. LNG shipping began almost 60 years ago, and while some groundings, allisions, and collisions have occurred, no known incidents have resulted in a breach of the LNG cargo tanks, which are surrounded by the ship hull and insulation layering. Figure 4.12.3-1 and -2 in the draft EIS showed the potential extent of hazards due to accidental and intentional disruptive incidents to a loaded (outbound) LNG vessel along the LNG vessel route. The outer perimeter of Zone 3 (NVIC 01-2011, "Zones of Concern") equates to the vapor cloud dispersion distance to the lower flammability limit from a worst case un-ignited release. However, for the largest intentional zone, page 53 of the Sandia National Laboratories Report SAND2004-6258 states, "the potential for a large vapor dispersion from an intentional breach is highly unlikely." This is true, not only because risk reduction techniques would be applied by the Coast Guard to protect the LNG marine carrier, but because any intentional act that would have enough energy to breach the cargo tank would also be expected to quickly ignite the LNG vapor, Coast Guard would then burn near the pool source and not disperse. FERC, DOT, and Coast Guard require emergency response plans that are coordinated with appropriate federal, state, and local officials. These plans would include an emergency evacuation plan of the surrounding public in	

	Table 1	H-2	
	Responses to Comments on the Draft EIS		
<b>Comment Code</b>	<b>Comment Summary</b>	Response	
SAFE-07	We received a form letter as well as other comments from individuals and the Sierra Club that contends that the largest rocket that could be launched from the SpaceX facility southeast of the Project site is the Big Falcon Rocket (BFR). Commenters state that a launch failure analysis should be completed for the BFR, as SpaceX has announced its intentions to launch the BFR from the Boca Chica site. Additionally, commenters state that the launch failure analysis should be publicly available. One commenter asserts that because the impacts from the BFR rocket have not been assessed, there is reason to deny the permit.	Section 4.12.3 of the FEIS contains further information on the SpaceX launch site's impact on the proposed Texas LNG facility. The FEIS was modified to clarify that the Falcon 9 and Falcon Heavy launch vehicles were used to determine impacts during the proposed construction and operations of the Texas LNG Facility, and acknowledged the analysis did not account for the conceptual launch vehicles such as the BFR. FERC staff has made recommendations in section 4.12.6 to mitigate any potential impacts by providing details for Texas LNG to monitor rocket launch activity, establish appropriate construction worker locations and activities during rocket launches, and operational procedures to mitigate against a failed rocket launch after lift-off.	
SAFE-08	General comment regarding preparedness of the community, including emergency services and healthcare workers, as well as schools, construction personnel, and Port of Brownsville personnel in the event of an emergency event at the LNG terminal.	Refer to response to comment SAFE-03.	
SAFE-09	Comment that the Coast Guard did not consider recommendations by the Society of International Gas Tanker and Terminal Operators (SIGTTO) as published in the Site Selection and Design for LNG Ports and Jetties. The commenters contend that the following SIGTTO guidelines are not met by the Project: 1) There is no acceptable probability for a catastrophic LNG release; 2) Liquefied natural gas ports must be located where LNG vapors from a spill or release cannot affect civilians; 3) LNG ship berths must be far from the ship transit fairway to prevent collision or allision from all other vessels, to prevent surging and ranging along the LNG pier and jetty that may cause the berthed ship to break its moorings and/or LNG connections, since all other vessels must be considered an ignition source; 4) LNG ports must be located where they do not conflict with other waterway uses now and into the future; 5) Long, narrow inland waterways are to be avoided, due to greater navigation risk; 6) Waterways containing navigation hazards are to be avoided as LNG ports; 7) LNG ports must not be located on the outside curve in the waterway, since other transiting vessels would at some time during their transits be headed directly at the berthed LNG ship; and 8) Human error always exists, so it must be taken into consideration when selecting and designing an LNG port. The commenter continues to provide examples of how the Project does not meet the SIGTTO guidelines listed above and requests that FERC request a response to these items from the Coast Guard. Other commenters had similar assertions that the Coast Guard did not take into account the SIGTTO or Sandia National Laboratories safety recommendations.	Refer to response to comment SAFE-06.	

Table H-2		
	Responses to Commen	ts on the Draft EIS
<b>Comment Code</b>	<b>Comment Summary</b>	Response
SAFE-10	General comments regarding safety of transporting and storing LNG and proximity to populated areas.	Refer to responses to comments SAFE-02 and SAFE-03. In addition, DOT's review of Texas LNG's application has determined that the proposed facility has demonstrated compliance with the siting requirements set forth in Part 193, Subpart B. DOT's LOD issued to FERC on February 13, 2019 contains the information on the review, including LNG exclusion zone analysis and other potential incidents such as potential hazardous releases from the feed gas stream, gas treatment units, mixed refrigerant loop, stabilized condensate storage, refrigerant make-up systems, and nitrogen system. Based on the review of Texas LNG's evaluation of potential hazards and safety measures, DOT has determined that Texas LNG has demonstrated compliance with the siting requirements of Part 193, Subpart B, and NFPA 59A.
SAFE-11	One commenter contends that the Texas LNG non-jurisdictional pipeline would pass beneath the Rio Grande LNG Terminal, which is a unique and potentially dangerous situation.	FERC does not have authority over the siting of the non-jurisdictional pipeline associated with the Project. However, based on information provided by Texas LNG, the non-jurisdictional pipeline would be routed adjacent to SH 48, but is currently not proposed to be routed beneath the Rio Grande LNG Terminal. Further, the non-jurisdictional pipeline would be constructed in accordance with PHMSA safety regulations.

	Table	H-2	
	Responses to Comments on the Draft EIS		
<b>Comment Code</b>	<b>Comment Summary</b>	Response	
SAFE-12	Many commenters assert that an explosion at the LNG terminal would damage nearby towns such as Port Isabel and South Padre Island. Some commenters state that these towns are in the "blast zone." One commenter contends that the blast range is "several miles in diameter."	Texas LNG has completed significant and extensive studies and analyses of the safety and reliability of the proposed LNG Facility as required by DOT Pipeline and Hazardous Material Safety Administration (PHMSA) regulations (49 CFR 193). FERC staff has performed a critical review of the preliminary and supplemental "front-end engineering design" (FEED) and required hazards analyses in coordination with PHMSA and the Coast Guard. In addition, section 4.12.2 of Texas LNG's DEIS describes the siting of LNG facilities with regard to ensuring that the proposed site selection and location would not pose an unacceptable level of risk to public safety as required by DOT's regulations in 49 CFR 193, Subpart B. The siting requirements includes criteria for limiting impacts from various radiant heats from fires. Our description of these radiant heats notes the potential impact to people and structures. DOT reviews the information and criteria submitted by Texas LNG to demonstrate compliance with the safety standards prescribed in 49 CFR 193 49, Subpart B and issued a LOD to the Commission on whether the proposed facilities would meet the DOT siting standards. The LOD will evaluated the hazard modeling results and endpoints used to establish exclusion zones, as well as Texas LNG's evaluation on potential incidents and safety measures incorporated in the design or operation of the LNG Facility specific to the site that have a bearing on the safety of plant personnel and the surrounding public. The LOD will serve as one of the considerations, or deny an application. In addition, based on our technical review of the preliminary engineering design, and with the incorporation of our recommendations, the FEED presented by Texas LNG would include acceptable layers of protection or safeguards to reduce the risk of a potentially hazardous scenario from developing into an event that could impact the public.	
SAFE-13	One commenter states that the proximity of the Project to the SpaceX launch site is within the "illegal ten mile radius." The commenter also states that the DEIS did not look at the risk of a vapor cloud explosion of the pooled methane above the LNG terminal "being blown around the whole region by prevailing winds, if and when a fire elsewhere erupts." The commenter refers to an explosion at a Chinese port in 2015 as an example of LNG vapor pooling. Several commenters also express concern that a vapor cloud could reach populated areas.	Refer to responses to comments SAFE-02 and SAFE-07.	
SAFE-14	Once commenter states that "contrary to FERC's own requirements, the storm surges and rising Gulf water levels will disastrously damage" cryogenic transfer piping, marine/cargo unloading platforms, and primary and emergency electrical power.	Refer to response to comment SAFE-01.	

Table H-2				
	Responses to Comments on the Draft EIS			
Comment Code	<b>Comment Summary</b>	Response		
SAFE-15	One commenter contends that local emergency response personnel, including firefighters, have reported that they have had no training and do not have the equipment necessary to respond to an LNG explosion. The commenter states that no amount of funding or equipment could prepare for an LNG explosion.	Refer to response to comment SAFE-03.		
SAFE-16	One commenter contends that impacts on the Project facilities from the extreme natural hazards that are occurring as a result of climate change have not and cannot been addressed. The commenter further states that future storm surges would "sweep away" the site and contends that the site will be submerged in 10 years. The commenter also states that the DEIS does not demonstrate that the Project could meet FERC requirements given "new storm surge facts from Hurricanes Harvey in Texas, Florence, and rising coastal water levels with climate change extremes, esp[ecially] more water in each storm event due to evaporation from warming oceans" The commenter contends that the heat generated by the facility will warm the air; therefore, because warm air hold more moisture, it will fall down as rain and warm the Gulf waters. The commenter also states that the analysis in the DEIS should include a revisiting of the specific site elevations given the new post-2017 National Oceanic and Atmospheric Administration (NOAA) storm surge data. The commenter contends that because this data was not included the project is ineligible for a permit.	Section 4.12.5 of the EIS contains information regarding the impacts of natural hazards, including hurricanes and resultant storm surges and projected sea level rise and subsidence. The storm surge barriers around the site were evaluated based upon a storm surge and wave heights of a hurricane that has a probability of occurring 0.2 percent each year (or a 500-year mean return interval) as well as the projected seal level rise and subsidence. There is less than a 2 percent probability that such an event would occur in 10 years. As stated, this is above the 100-year event commonly used in regulations, and the 500-year event is consistent with best practices for critical infrastructure. Also, as written in section 4.12.5, FERC staff determined the use of intermediate values from NOAA for sea level rise and subsidence in accordance with NOAA, which recommends defining a central estimate or mid-range scenario as baseline for shorter-term planning, such as setting initial adaptation plans for the next two decades and defining upper bound scenarios as a guide for long-term adaptation strategies and a general planning envelope. As explained in the referenced NOAA report, Global and Regional Sea Level Rise Scenarios for the United State, the intermediate curve is computed from the modified NRC Curve I considering both the most recent IPCC projections and modified NRC projections with the local rate of vertical land movement added. The Texas LNG site would be designed to withstand the 500-year storm surge and 500-year wave height with an allowance for projected sea level rise and subsidence for the next 30 years. In addition, FERC staff recommended that Texas LNG employ a settlement monitoring program to ensure the site grade is always maintained throughout the life of the facility at a minimum of 16.0 feet North American Vertical Datum (NAVD) 88 and LNG earthen impoundment berms are maintained at a minimum crest of 20 feet NAVD 88. Section 4.12.5 of the EIS also compares information on historical hurricanes within 65 n		

	Table 1	H-2
Responses to Comments on the Draft EIS		
<b>Comment Code</b>	<b>Comment Summary</b>	Response
SAFE-16 Cont'd		It should be noted that rainfall events are different than storm surge events and projects design against these events differently. Storm surge barriers protect facilities from storm surges entering the site, but would not protect against rainfall events (other than preventing rainfall from outside the facility from entering the site). Instead, rainfall would be absorbed into the ground or drained or pumped into outfalls. The amount of flooding due to rainfall will depend on a number of factors, including the rate of rainfall and duration of the rainfall event as well as the ground conditions, grading, capacities of drainage and pump systems. For example, Hurricane Harvey is often quoted as a 1000-year rainfall event where peak 24-hour rainfall totals were approximately 20-25 inches in areas of Houston and weekly rainfall totals were quoted as high as 60 inches in some localized areas. Similar 24-hour rainfall totals for a 1000 year mean return period for Brownsville, Texas is estimated to be 20.4 inches. Additionally, these 1000-year rainfall amounts occurred in extremely localized areas with precipitation reducing by significant amounts 10 to 20 miles outside where the storm's eye made landfall. FERC would expect a similar localization for future extreme rainfall events. Hazardous fluids would be designed to drain 19.2 inches in 24-hour period. Other parts of the site that would not contain hazardous fluids would be drained away from hazardous fluid areas and designed to drain 12 inches in a 24-hour period. FERC staff does not believe the less than inch of difference in drainage capacity over a 24-hour period in areas of hazardous fluids would be significant enough to pose a safety impact.
SAFE-17	One commenter states that Critical Energy Infrastructure Information (CEII) should not be abused to hide actual risks under the premise of "security" and "trade secrets." Similarly, the commenter asserts that FERC is "allowing those selling the Project to claim it is flawless" and that FERC is "selling [the public] the whole LNG processwithout reason or logic, eliminating the significant impacts and risks by saying it [is safe]."	Regulations require that certain documents containing sensitive information be filed as CEII or privileged. This information is reviewed by FERC staff and other regulatory agencies; however, it is not releasable to the public per federal statutes and FERC regulations.

	Table 1	H-2
Responses to Comments on the Draft EIS		
<b>Comment Code</b>	Comment Summary	Response
SAFE-18	Texas LNG requested that the recommendation in section 4.12.6 of the DEIS that states "construction crews be positioned outside of higher risk areas during rocket launch activity and for plant personnel to monitor the rocket launches and shut down operating equipment in the event of a rocket launch failure" be revised to state that "construction crews be positioned outside of higher risk areas during rocket launch activity and for plant personnel to monitor the rocket launches and reduce operating equipment flowrates to minimal rates and stand-by to shut down pending confirmation of an impact to the facility in the event of a rocket launch failure.	Comment noted. See sections 4.12.5.6, 4.12.6, and 5.2 for clarified language.
SAFE-19	Regarding recommendation 30 in section 5.2, Texas LNG contends that the ACTA, Inc. analysis of potential impacts from SpaceX launches determined that the risk of a potential launch failure leading to an impact to the LNG terminal boundary is very low. As such, Texas LNG requested that condition 30 be modified to state the following: "Prior to initial site preparation, Texas LNG shall develop, file, and implement procedures to position onsite construction crews and plant personnel in areas that are unlikely to be impacted by rocket launch debris of a failed launch during initial moments of rocket launch activity from the Brownsville SpaceX facility. Texas LNG's procedures shall include reference to guidance from the FAA to the public prior to SpaceX launches in Texas LNG's assessment of the positioning of onsite construction crews and plant personnel." Texas LNG contends that the revised condition provides more clarity and more accurately reflects the risk-based assessment that ACTA, Inc. performed. Texas LNG also states that the FAA will issue public notices in advance of a SpaceX launch that will provide information about areas likely to be impacted by falling debris from a launch. Texas LNG contends that since it is the jurisdiction and role of the FAA to ensure public safety, the FAA's public guidance prior to a SpaceX launch would be informative in Texas LNG's launch-specific assessment of the positioning of onsite construction crews and plant personnel.	Comment noted. See sections 4.12.5.6, 4.12.6, and 5.2 for clarified language.

Table H-2         Responses to Comments on the Draft EIS		
SAFE-20	Regarding recommendation 33 in section 5.2 of the DEIS, Texas LNG suggests that the condition should be modified to reflect a "more nuanced approach that allows for intermediate steps to be taken during a rocket launch failure while plant personnel confirm the likelihood of an impact to the facility." Texas LNG requests that the condition be modified to state "prior to the introduction of hazardous fluids, Texas LNG shall develop and implement procedures for plant personnel to monitor the rocket launches and reduce operating equipment flowrates to minimal rates and stand- by to shut down pending confirmation of an impact to the facility in the event of a rocket launch failure after lift-off from the Brownsville SpaceX facility." Texas LNG contends that "substantial time" is required to restart operations after a shut down of operating equipment and the condition does not recognize the assessment that the likelihood of impact to the Project facility in the event of a rocket launch failure is very low.	Comment noted. See sections 4.12.5.6, 4.12.6, and 5.2 for clarified language.
	Texas LNG states that in the event of a rocket launch failure at the SpaceX facility that could affect the Project site, they would: 1) stop all natural gas flows into the plant from the feed gas pipeline, stop any LNG loading from the LNG storage tank to an LNG carrier, and suspend all boil off gas operations to the extent that it is safe to do so; 2) reduce to a turndown level the C3-MR refrigeration system; while 3) confirming the potential of an impact prior to stopping the amine circulation system.	
SAFE 21	The Sierra Club contends that the DEIS fails to provide adequate analysis and details regarding how the Project would handle a large-scale disaster. They state that if a fire or similar disaster occurs on the Project site, Port Isabel would be the primary responder and that Port Isabel only has two firefighters. Further, the Sierra Club states that a significant lack of potential tax dollars resulting from "the abatement" would prevent Port Isabel from expanding its services.	Refer to response to comment SAFE-03. As discussed in section 4.9.3 of the EIS, Texas LNG has not proposed any tax abatements.

	Table 1	H-2	
	Responses to Comments on the Draft EIS		
<b>Comment Code</b>	<b>Comment Summary</b>	Response	
SAFE-22	The Sierra Club states that the discussion of the unique risks posed by the SpaceX launch site on Texas LNG's Terminal, and the cumulative risks posed to the public as a result of this launch site on the three currently proposed LNG terminals along the Brownsville Ship Channel, is grossly inadequate. They contend that the DEIS does not reference, discuss, or incorporate the April 2017 ACTA Technical Report or any other SpaceX-related impacts analyses; and includes only the SpaceX Final Environmental Impact Statement and one other article on SpaceX's Boca Chica Launch Site as referenced articles in Appendix I. The Sierra Club states that, as part of the impact analysis, Texas LNG must quantify risk from future space launch missions in accordance with 14 CFR Parts 415 and 417. But no data is provided to demonstrate whether the public risk criteria in 14 C.F.R. § 417(b) is met for the total risk to the public (1e-4 cumulative), for any individual member of the public (1e-6 per launch), for water borne vessel (1e-5), or for aircrafts (1e-6). Given the fact that FERC staff concluded debris would occur above a regulatory threshold, the lack of further analysis or disclosure in the DEIS fails to satisfy the need to inform the public about serious impact risks.	Refer to response to comment SAFE-07.	
SAFE-23	The Sierra Club stated that FERC concluded that there would be debris above the threshold failure rate level used to evaluate the potential for cascading damage (i.e., 3e-5 per year) but concluded that the cascading damage at the terminal would not impact the public. Texas LNG hired a consultant, ACTA, to provide information to FERC. ACTA's Technical Report does not appear to be publicly available. However, information submitted in response to a FERC Engineering Information Request suggests that ACTA concluded the probability of debris impacting the terminal was less than the FAA risk criteria in 14 C.F.R. Part 417. It does not appear that subsequent Environmental Information Request and responses changed ACTA or Texas LNG's conclusion on this issue. We request that FERC clarify the basis for its conclusion and explain any discrepancies between its independent review of possible impacts and that of ACTA/Texas LNG. We further request that FERC publicly disclose any correspondence or written review of ACTA's report that explain the bases for FERC's conclusions and are not already publicly available on the docket.	Refer to response to comment SAFE-07. As stated in Section 4.12.5.6 of the Draft Environmental Impact Statement, FERC's analysis included utilization of a third party contractor, ACTA, and the results of the analysis are provided in Section 4.12.5.6 and resulted in FERC staff recommendations in Section 4.12.6 for mitigation of potential rocket launch failures from the SpaceX launch facility.	

	Table 1	1-2	
	Responses to Comments on the Draft EIS		
<b>Comment Code</b>	Comment Summary	Response	
SAFE-24	The Sierra Club contends that a LOD has not been issued by the DOT for the Texas LNG Project because the DOT has not completed its analysis of whether the proposed facilities would meet the DOT's siting standards. They state that the public should have the opportunity to review the most recent Design Spill Package documentation, final Hazard Analysis Report(s), all up-to- date supplemental documentation related to compliance with the Subpart B regulations, any correspondence between the DOT and the applicant, and the LOD itself prior to the issuance of a decision. These are materials and necessary authorizations that should be included in the DEIS. FERC staff should undertake their responsibilities in accordance with the 2018 MOU and issue a complete DEIS (or supplemental document) upon receipt of the LOD.	Refer to response to comment SAFE-10.	
SAFE-25	The Sierra Club stated that the DEIS states that the Coast Guard would determine any mitigation measures needed on a case-by- case basis to safeguard the public health and welfare from LNG carrier operations during rocket launch activity, but that no further information is provided regarding potential impacts to the Brownsville Ship Channel or the public as a result of these activities. The SpaceX facility is closer to the Brownsville Ship Channel than to the Terminal site. If debris is expected at the Terminal site (and to the onsite workers and plant personnel), debris may impact LNG carrier operations and pose a risk to the public safety. No quantification of this risk is provided in the DEIS in accordance with 14 CFR 417.107(b)(3) or otherwise. No proposed mitigation is provided to reduce this risk and no assurance is given that the Coast Guard will require Texas LNG to otherwise mitigate these risks. The Sierra Club contends that FERC should confirm that its staff provided the most recent information available to the Coast Guard during its review of the Waterway Suitability Assessment. FERC should also clarify the failure probability and public risk to LNG carrier operations during rocket launches, as well as any proposed mitigation and assurances provided by Texas LNG to reduce these risks.	Refer to response to comment SAFE-06.	

	Table	H-2	
	Responses to Comments on the Draft EIS		
<b>Comment Code</b>	<b>Comment Summary</b>	Response	
SAFE-26	One commenter expressed concern that the Coast Guard is going to board the fishing boats every time a boat comes or goes in the Brownsville Ship Channel.	Section 4.12.3.5 of the EIS contains more information on the Coast Guard's Letter of Recommendation and Analysis. It is not expected the Coast Guard would board fishing boats every time an LNG Carrier comes or goes fin the Brownsville Ship Channel. In a letter dated February 14, 2018, the Coast Guard issued an LOR and LOR Analysis to FERC stating that the Brownsville Ship Channel would be considered suitable for accommodating the type and frequency of LNG marine traffic associated with this Project. The Coast Guard's LOR is a recommendation, regarding the current status of the waterway, to the FERC, the lead agency responsible for siting the on-shore LNG facility. As stated in the LOR, the Coast Guard would assess each transition a case by case basis to identify what, if any, safety and security measures would be necessary to safeguard the public health and welfare, critical infrastructure and key resources, the port, the marine environment, and the LNG carrier. Under the Ports and Waterways Safety Act, the Magnuson Act, the Maritime Transportation Security Act, and the Security and Accountability For Every Port Act, the Captain of the Port (COTP) has the authority to prohibit LNG transfer or LNG carrier movements within his or her area of responsibility if he or she determines that such action is necessary to protect the waterway, port, or marine environment. If this Project is approved and if appropriate resources are not in place prior to LNG carrier movement along the waterway, then the COTP would consider at that time what, if any, vessel traffic and/or facility control measures would be appropriate to adequately address navigational safety and maritime security considerations.	
SAFE-28	One commenter requested to know the timeline for shutting down operations if the facilities are found to be obsolete or not meeting FERC standards.	Section 5.2 of the Environmental Impact Statement contains information regarding FERC staff's recommended mitigation for the proposed Texas LNG Project. This includes providing FERC with the authority to address any requests for approvals or authorizations necessary to carry out the conditions of the Order, and take whatever steps are necessary to ensure the protection of life, health, property, and the environment during construction and operation of the Project. This authority would allow: (1) the modification of conditions of the Order; (2) stop-work authority and authority to cease operation; and (3) the imposition of any additional measures deemed necessary to ensure continued compliance with the intent of the conditions of the Order as well as the avoidance or mitigation of unforeseen adverse environmental impact resulting from project construction and operation. In the event of an incident, FERC has delegated authority to take whatever steps are necessary to ensure operational reliability and to protect human life, health, property, or the environment, including authority to direct the LNG facility to cease operations.	

	Table 1	H-2
Responses to Comments on the Draft EIS		
<b>Comment Code</b>	<b>Comment Summary</b>	Response
SOCIOECONOM	ICS	
SOCIO-01	Commenters expressed concerns regarding how the Project, as well as the cumulative impact of the three Brownsville LNG Projects, would impact eco-tourism in the Project area and contend that the Project would result in a net loss of jobs and adversely impact the economy of the region that relies on tourism. Some commenters contend that the determination in the DEIS that "neither construction nor operation would be expected to significantly impact tourism" is unsupported. Friends of the Wildlife Corridor go on to contend that interview-type studies of tourists are necessary to fully assess the impact of the Project on tourism.	Section 4.9 has been updated to include a discussion of potential economic impacts on the tourism industry as a result of the Project.
SOCIO-02	Many commenters contend that the construction of the Project will adversely affect property values in the area. The Sierra Club cites a study that concludes that home values within 2 miles of power plants decreased by three to seven percent. The study states that power plant openings correlated with significant decreases in mean household incomes near the plants, and the proportion of homes that are owner-occupied decreased.	Section 4.9.7 has been updated to include additional discussion regarding impacts on property values.
SOCIO-03	Many commenters oppose the export of natural gas and state that there would be no benefit to the U.S. to export natural gas overseas. One commenter discusses the "trade war" with China and increase in tariffs on exported LNG to China.	This is outside the scope of the EIS.
SOCIO-04	Many commenters contend that the jobs that would be created by the Project would be filled by non-local individuals.	Comment noted. The effects of the non-local workforce anticipated for the Project are discussed in section 4.9.

	Table	H-2	
	<b>Responses to Comments on the Draft EIS</b>		
<b>Comment Code</b>	<b>Comment Summary</b>	Response	
SOCIO-05	We received a form letter as well as a letter from Friends of the Laguna Atascosa NWR that contend that the socioeconomic analysis in the EIS is narrow and incomplete. The letter states that the analysis does not include costs to the taxpayer at every level of government (e.g., police, fire, infrastructure, Coast Guard, etc.) to support LNG costs in response to micro and macro consequences (e.g., accidents, climate change, social cost of carbon, etc.) of LNG development to negate claimed benefits.	<ul> <li>Impacts on public services are discussed in section 4.9.5. As discussed in section 4.12.5, Texas LNG would develop a Cost Sharing Plan with local emergency responders.</li> <li>Regarding the Social Cost of Carbon (SCC) tool, as well as the Social Cost of Methane and Nitrous Oxide tools, estimates the monetized climate change damage associated with an incremental increase in carbon dioxide (CO2) emissions in the given year. It estimates the cost today of future climate change damage, represented by a series of annual costs per metric ton of emissions discounted to present-day value. We recognize the availability of the SCC tool, but conclude that it is not appropriate for use in project analyses for the following reasons:</li> <li>(1) The SCC is not meaningful in our NEPA analysis for project decisions under the Natural Gas Act (NGA). We believe that the SCC tool is more appropriately used in NEPA analyses by regulators whose responsibilities are tied more directly to fossil fuel production or consumption. The Commission's authority under Section 7 of the NGA has no direct connection to the production or end use of natural gas. Producers, consumers, and their intermediaries respond freely to market signals about location-specific supply and location-specific demand. The Commission oversees proposals to transport natural gas between those locations. Our NEPA analysis considers all construction emissions and annual operational GHG emission</li> </ul>	

		Table H-2
	Responses to	o Comments on the Draft EIS
Comment Code	<b>Comment Summary</b>	Response
SOCIO-05 Cont'd		(2) FERC staff does not use monetized cost-benefit analyses as part of the NEPA review. Siting infrastructure involves making qualitative judgments between different resources as to which there is no agreed-upon quantitative value. As such we do not conduct a monetary cost-benefit analysis in our NEPA review. The DEL did quantify some of the Project's direct socioeconomic benefits (e.g., employment and tax payments) because those benefits occur in units of dollars and are directly comprehensible in units of dollars. However, because FERC staff lack quantified information about all of the costs and benefits of the Project, the FEIS does not use the limited available quantified benefits in a cost-benefit analysis to inform FERC staff's comparison of alternatives, choices of mitigation measures, or determination about the significance of the Project DEIS used various tools and measurements to disclose and quantify potential impacts associated with the Project. FERC staff chose quantification tools appropriate to each individual resource. For example, the EIS used acres of wetland disturbance, decibels of noise associated with operation of the Project, and, as presented in section 4.9 of the DEIS, dollar amounts were estimated to present potential economic effects of the Project. For GHG emissions, FERC staff used tons of GHG emissions to quantify and disclose the potential impacts of GHG emissions was an appropriate tool to use to quantify the potential GHG impacts associated with the project.

	Table H-2         Responses to Comments on the Draft EIS		
Comment Code	Comment Summary	Response	
SOCIO-05 Cont'd		(3) The SCC tool has technical limitations that limit its usefulness in NEPA analyse for Commission certificate proceedings. FERC staff acknowledges that the SCC methodology does constitute a tool that can be used to estimate incremental physical climate change impacts. The integrated assessment models underlying the SCC tool were developed to estimate certain global and regional physical climate change impacts due to incremental GHG emissions under specific socioeconomic scenarios. However, the EPA states that "no consensus exists on the appropriate [discount] rat to use for analyses spanning multiple generations" and consequently, significant variation in output can result.	
		Additionally, there are no established criteria identifying the monetized values that are to be considered significant for NEPA reviews. Therefore, although the integrated assessment models could be run through a first phase to estimate global and regional physical climate change impacts from Project-related GHG emissions, we would still have to arbitrarily determine what potential increase in atmospheric GHG concentration, rise in sea level, rise in sea water temperatures, and other calculated physical impacts would be significant for a particular Project. Because we have no basis to designate a particular dollar figure calculated from the SCC too as "significant," such action would be arbitrary and would meaningfully inform neither the NEPA conclusions nor the public.	
		For these reasons, FERC staff chose not to use the SCC tool in the Project NEPA analysis.	
SOCIO-06	Several commenters expressed concerns regarding impacts on recreational and commercial fishing and shrimping industries in the area, including a form letter that contends that the EIS does not analyze impacts on bait shrimping and access through the Brownsville Ship Channel to the Gulf of Mexico shrimping areas when LNG carriers are transiting the Brownsville Ship Channel. One commenter wants to know what compensation would be provided if the fishing and shrimping industries are financially impacted. The Sierra Club contends that time is an important resource that is a huge variable in the fishing industry, and thus being forced to wait extended periods of time for LNG traffic could endanger lives and financially harm the fishing industry.	Section 4.9 has been updated to include a discussion of potential economic impacts on commercial fisheries, including shrimping. Potential impacts on marine transportation are presented in sections 4.9.6.2 and 4.13.2.10. Impacts on recreational fishing are discussed in sections 4.6.2.1 and 4.8.4.11.	

	Table H-2         Responses to Comments on the Draft EIS		
<b>Comment Code</b>	<b>Comment Summary</b>	Response	
SOCIO-07	One commenter states that the EIS must present the costs associated with the training, emergency management, security/emergency equipment, patrol boats, firefighting equipment, overtime for police or fire personnel, and LNG marine carrier security to be covered through a cost-sharing plan. The commenter asserts that the costs must be included in the Emergency Response Plan that has not been drafted and is not provided in the EIS for public review and comment.	The cost-sharing plan would be prepared as part of the Emergency Response Plan that would be filed on the docket by Texas LNG and reviewed and approved by the Director of the Office of Energy Projects (OEP). The cost-sharing plan would be developed in coordination with local emergency responders and other community groups.	
SOCIO-08	One commenter states that the EIS should evaluate socioeconomic impacts on public infrastructure during construction and operation, including sewage, landfills, and roads.	Texas LNG would be required to comply with all applicable local permits and approvals including road use permits and other building permits, which typically account for potential impacts on roads and other public infrastructure.	
SOCIO-09	One commenter questions if the \$567 million in ad valorem tax revenue estimated by Texas LNG considers that the taxable value of the project depreciates every year of operation.	Texas LNG confirmed that the estimated ad valorem tax revenue does consider that the taxable value of the personal property would be depreciating in accordance with applicable taxing jurisdiction requirements.	
SOCIO-10	One commenter contends that the EIS does not assess economic impacts associated with the nine recreational use areas in the Project area, increased ship traffic affecting recreational boaters and tourism, and significant impacts on visual resources.	See response to comment SOCIO-01.	
SOCIO-11	Several commenters stated that most of the Texas LNG employees may not live in Cameron County and thus sales, property and other taxes for services rendered in Cameron County would not be paid by the employees. The commenter states that this should be considered in the socioeconomic analysis for the Project.	As Brownsville is the largest municipality in the region and the closest city to the Project area, it can be reasonably assumed that the majority of the permanent workforce would be expected to reside in the area. FERC acknowledges, that some individuals could opt to live elsewhere, but the majority of permanent employees are anticipated to reside in Cameron County.	
SOCIO-12	Some commenters assert that the EIS does not evaluate impacts on tourism, especially impacts associated with increased noise and visual impacts. The Sierra Club also stated that the DEIS does not address how the Project may affect visitation patterns and unemployment. The Sierra Club also contends that the EIS fails to consider that the Project would attract similar investments in other "high polluting projects."	See response to comment SOCIO-01.	

	Table H-2         Responses to Comments on the Draft EIS		
<b>Comment Code</b>	<b>Comment Summary</b>	Response	
SOCIO-13	One commenter contends that the EIS does not address the social cost and financial impact of efforts that have been put towards ecological initiatives that the Texas LNG Project would "directly impact." The commenter asserts that the DEIS does not take into account the social impact of the Project and that social impacts must be weighed equally with financial considerations in the cost-benefits analysis.	As discussed in response to comment SOCIO-05, FERC staff does not use monetized cost-benefit analyses as part of the NEPA review. Siting infrastructure involves making qualitative judgments between different resources as to which there is no agreed-upon quantitative value. As such, we do not conduct a monetary cost- benefit analysis in our NEPA review. The DEIS did quantify some of the Project's direct socioeconomic benefits (e.g., employment and tax payments) because those benefits occur in units of dollars and are directly comprehensible in units of dollars. However, because FERC staff lack quantified information about all of the costs and benefits of the Project, the FEIS does not use the limited available quantified benefits in a cost-benefit analysis to inform FERC staff's comparison of alternatives, choices of mitigation measures, or determination about the significance of the Project's environmental impacts.	
SOCIO-14	One commenter states that the EIS does not analyze the economic impact of climate change as a result of continued fossil fuel use, including impacts from climate change on tourism, NWRs, and local businesses.	See response to CLIM-01.	
SOCIO-15	Several commenters state that they oppose Texas LNG receiving tax breaks or abatements.	Texas LNG stated that they have not requested any tax abatements. Nevertheless, the approval of tax abatements is determined by local governments and is outside the scope of this EIS.	
SOCIO-16	One commenter states that more information is necessary regarding the socioeconomic factors that led to the selection of the Rio Grande Valley for the site of the Project in comparison to other regions.	The factors that were considered in identification of potential Project sites are discussed in section 3.2 of the FEIS.	
SOCIO-17	One commenter implies that the estimated workforce presented in the DEIS is an overestimate and contends that based on currently operating LNG facilities, the permanent workforce would be less than 100 individuals.	No details are provided by the commenter as to which currently operating LNG facilities they are referring to. Texas LNG has estimated the number of permanent employees that they intend to hire. This number is consistent with estimates provided by other LNG companies.	
SOCIO-18	Friends of the Wildlife Corridor contend that Texas LNG's economic analysis does not include impacts on recreational use areas and how increased LNG carrier traffic would affect recreational boaters and ecotours such as dolphin watch tours.	See response to comments SOCIO-01 and SOCIO-06.	

	Table	H-2	
	Responses to Comments on the Draft EIS		
Comment Code	<b>Comment Summary</b>	Response	
SOCIO-19	Regarding Condition 21 in Section 5.2, Texas LNG states that a variety of additional measures may assist in minimizing impacts on roadway traffic and that they agree with the recommendation to provide a Traffic Management Plan. However, Texas LNG requests that the condition be amended to reflect that "reasonable traffic management approaches, such as encouraging carpooling, also may be beneficial," and requests that we remove "transporting workers from offsite locations via buses" from the recommendation. Texas LNG also requested that the condition be amended to clarify that the conclusions in the Traffic Management Plan should reflect those measures that are most likely to have a net benefit on reducing roadway traffic impacts.	We disagree. While other measures could contribute to a reduction of traffic impacts, we have determined that busing employees to and from the site would have the greatest effect on minimizing traffic impacts, especially when considered with the potential concurrent construction of the Rio Grande LNG Project.	
SOCIO-20	The Sierra Club contends that the Project would primarily impact low-income and minority communities. They state that Cameron County is a "majority-minority" county, with non-White people making up 91.1 percent of the population. They also state that 87.5 percent of students in Port Isabel are economically disadvantaged and 37.8 percent are English Language Learners. We also received other comments generally concerned with impacts on minority and low-income populations.	As discussed in 4.9.8 of the EIS, although the demographics indicate that potential environmental justice communities are present within the census blocks near the Project site, there is no evidence that these communities would be disproportionately affected by the Project or that impacts on these communities would appreciably exceed impacts on the general population.	
SOCIO-21	The Sierra Club contends that the assertion in the DEIS that the potential increase in school age children would only result in a less than 1 percent temporary increase of the student population does not take into account the "strain" that an increase of the student population may have with other LNG projects in the area. The Sierra Club also states that this increase would result in an "immediate strain" on school occupancy limitations, which could lead to fewer dollars per student invested in local public schools. The Sierra Club asserts that any increase in students could have a disproportionately large negative impact due to the higher marginal utility of tax dollars in school districts such as Brownsville and Port Isabel Independent School District. The Sierra Club concludes that given the high poverty rates in communities such as Laguna Heights, any impact on educational opportunities could further "cement income inequality throughout Cameron County."	We agree with the assertion that the addition of school-age children could lead to fewer dollars per student invested in local public schools; however, we maintain that a one percent increase would not result in a significant impact. In addition, individuals relocating to the Project area would have to pay taxes, supporting local schools. Section 4.9.5 has been updated to clarify that this impact would not be significant. We have updated section 4.13.2.10 to further address the potential cumulative impacts from the three LNG projects on local schools and have revised our conclusion to assert that cumulative impacts on public services, such as schools, would be moderate.	

	Table H-2         Responses to Comments on the Draft EIS		
<b>Comment Code</b>	<b>Comment Summary</b>	Response	
SOCIO-22	The Sierra Club contends that the assertion in the DEIS that the Project would not have adverse impacts on local public services is an over simplification because it does not take into account the increased demand for medical services that would occur as a result of decreased air quality. The Sierra Club states that cumulative impacts from the Project and supporting industries could "exponentially increase environmentally-influenced health issuessignificantly increasing demand for medical services." Communities closest to the Project would have to travel to medical facilities in Brownsville in case of health emergencies. The Sierra Club states that the increase in population from the Project in tandem with other projects in the area would create strain for Brownsville medical facilities. It may also prevent the construction of new facilities in Port Isabel and Laguna Madre if health needs become acute, since tax increases may still not be enough to handle the increase in population, and thus choices regarding how to prioritize those dollars may not be moved towards increased heath accessibility.	As discussed in response to comment AIR-01, impacts on human health as a result of the Project area not anticipated. Regarding the assertion that the increase in population would create strain for Brownsville medical facilities, the Project would only increase the population of Cameron County by 0.2 percent if all non-local workers relocated to the area with family, as presented in section 4.9.1. In addition, our cumulative impacts analysis in section 4.13.2.10 has been updated to estimate that the population of Cameron County could increase up to 5.7 percent if all non- local workers for the three LNG projects relocated to the project area with their families. We assert in section 4.13.2.10 that the addition to the local population would increase the need for some public services, such as police, medical services, and schools; however, this impact would be temporary and minor.	
SOCIO-23	The Sierra Club contends that the DEIS fails to consider the effect that this increased traffic and resulting change in traffic patterns would have on the low-income, minority communities closest to the Project. This large increase in traffic would impact the ability of residents to reach their workplaces or medical services in Brownsville in a timely manner. Further, the Sierra Club states that the visitation pattern of tourist could change based on the increase in traffic, but the DEIS fails to anticipate how the pattern might change and how such changes might impact businesses and residents in Port Isabel and Laguna Heights.	We disagree. As discussed in section 4.6.9.1 of the EIS, impacts on traffic would be effectively minimized by Texas LNG's proposed modifications to SH 48, including turn signals and flaggers, as needed. Further, we have recommended that Texas LNG implement additional traffic management measures including busing workers to and from the Project site.	
SOCIO-24	The Sierra Club asserts that an influx of 30 percent of non-local workers would bring with them different cultures and lifestyles, which would likely be reflected in the markets that emerge to accommodate their presence, and may significantly change the character of the area.	We disagree. Even if the entire peak workforce of 1,312 individuals were to be non- local, this would result in a 0.3 percent increase in the population of Cameron County. An increase of this size is not sufficient to alter the "character of the area."	

	Table	H-2	
	Responses to Comments on the Draft EIS		
<b>Comment</b> Code	<b>Comment Summary</b>	Response	
SOCIO-25	The Sierra Club contends that the economic boon is overstated because any per capita growth would be diluted by the influx of temporary workers. Further, The Sierra Club stated that when construction of the Project is complete, there would be a disproportionate increase in displacement and unemployment, as demand for local markets such as entertainment and retail shrink as construction personnel leave the area. We also received a comment from an individual that the employees that would be hired for construction would be asked to leave after construction is complete, leaving only a few permanent jobs for operation.	The positive economic effects of the Project are an estimate based on reasonable assumptions. We recognize that construction of the Project would provide a boost in the area economy that would not be sustained during operation. Nevertheless, as discussed in section 4.9.1, the peak construction workforce would result in a 0.1 percent change in the area population. It is unlikely that these individuals would have a meaningful impact on the types of goods and services provided in the Project area.	
SOCIO-26	We received a comment from the Sierra Club which stated that the addition of 110 permanent employees making \$70,000 per year residing in Cameron County where the average salary is \$15,000, would 1) pressure small businesses to cater to "more monied patrons" or go out of business; 2) increase residential property prices in response to demand from a wealthier populations; 3) change the character of communities if the workers are out-of-town or out-of-state contributing to the "disintegration of community cohesiveness and identity and reduce civic engagement and increasing mental health issues among residents facing displacement."	The addition of 110 permanent employees would result in a 0.02 percent increase in the population of Cameron County. An increase of this size with an annual salary of \$70,000 would not be reasonably expected to alter the community dynamic, culture, or result in increased mental health issues and displacement. Further, Texas LNG has indicated that some of these employees would be hired locally.	
SOCIO-27	The Sierra Club expressed concerns regarding the volatility of the LNG market, citing the seasonality of the market, potential for increases in gas prices, and that some studies have forecasted a supply gap with demand exceeding supply.	This comment is outside the scope of the EIS.	
SOCIO-28	One commenter asserts that no one has given an accurate representation of the number of LNG carriers that would be associated with the LNG projects. The commenter also expressed concern with the width of the security zone around the LNG carriers and if the Brownsville Ship Traffic would be cut off from other ships accessing the Port or the Gulf.	The cumulative impacts on vessel traffic as a result of the three LNG projects are discussed in section 4.13.2.10 (estimated to be about 511 LNG carriers per year, combined). Section 4.9.6.2 of the EIS discusses the impacts on marine traffic from the Project.	
SOCIO-29	We received one comment that says the DEIS states that property taxes would increase.	This statement is incorrect. Section 4.9.3 of the EIS states that Texas LNG would pay property taxes (ad valorem taxes), but does not state that individual property taxes would increase.	

	Table	H-2
Responses to Comments on the Draft EIS		
Comment Code	<b>Comment Summary</b>	Response
SOILS		
SOIL-01	Regarding section 5.1.2 of the DEIS that states "Texas LNG would also import soils and use dredge material to raise the elevation of the Project site." Texas LNG commented that they have not committed to use dredge material to raise the elevation of the project site, but may if the dredge material is suitable and can be used consistent with the Project schedule, budget, and environmental restrictions.	The FEIS has been updated to clarify that Texas LNG <i>may</i> use dredge material to raise the elevation of the Project site.
SOIL-02	Regarding the statement in the DEIS that the soils within the Project site have low revegetation potential, the FWS requested that FERC include justification for success of Texas LNG plans for native species restoration on the saline soils.	The FERC Plan and Procedures require that applicants conduct post-construction monitoring of all areas disturbed by construction of a project. The FERC Plan and Procedures outline success criteria for revegetation and restoration of temporary workspaces and require that additional action be taken until disturbed areas are properly restored.
SURFACE WATE	R	
SURF-01	General comments regarding surface water impacts.	Surface water impacts associated with the Project are discussed in section 4.3.2 of the FEIS.
SURF-02	Several commenters were concerned with the increased water use associated with the Project.	As discussed in section 4.3.2.3, during consultations with Texas LNG, the BND indicated that sufficient water would be available for operation of the Project.
SURF-03	The DEIS notes that hazardous materials would be stored at least 100 feet from wetlands and waterbodies, unless special provisions are implemented with prior approval from the Environmental Inspector. The FWS requested that these special provisions be identified and justification provided along with the safety measures to be implemented.	Texas LNG has committed to adhere to our Procedures regarding storage and refueling of hazardous materials. This includes only storing hazardous materials within 100 feet of a wetland or waterbody if the location is designated for such use by an appropriate governmental authority. Refueling is only permitted to occur within 100 feet of wetlands or waterbodies if the Environmental Inspector determines that there is no reasonable alternative and the project sponsor and its contractors have taken appropriate steps (including secondary containment structures) to prevent spills and provide prompt cleanup in the event of a spill.
THREATENED A	ND ENDANGERED SPECIES	
TES-01	General comments regarding impacts on federally and state-listed TES.	Impacts on federally and state-listed TES are discussed in section 4.7 and the BA provided in appendix C of the FEIS.
TES-02	Several commenters are concerned with Texas LNG's proposed minimization measures for the state-threatened Texas tortoise, which include relocation of individuals to nearby suitable habitat prior to construction.	Impacts on the state-listed Texas tortoise are discussed in section 4.7.2 of the FEIS. Further, we recommend that Texas LNG prepare a plan for relocating Texas tortoises in consultation with TPWD to minimize impacts to the extent possible.

	Table H-2       Responses to Comments on the Draft EIS		
Comment Code	Comment Summary	ts on the Draft EIS Response	
TES-03	Many commenters were concerned with impacts from habitat loss and light pollution on TES.	Impacts on TES, including habitat loss and the effects of lighting, are discussed in section 4.7 and in appendix C of the FEIS.	
TES-04	We received a form letter as well as comments from an individual and Friends of the Wildlife Corridor that states that TES will be affected by the project and states that the Project would be likely to adversely affect the aplomado falcon, piping plover and critical habitat, and ocelot. The letter contends that, per Section 7 of the ESA, a "likely to adversely affect" determination is reason to deny authorization of the Project. One commenter asserts that the project would violate Section 9 of the ESA, while another asserts that impacting TES habitat violates Section 7 of the ESA.	The BA provided in appendix C of the FEIS concludes that the Project may affect, but is not likely to adversely affect the northern aplomado falcon and piping plover and would not result in the adverse modification of critical habitat. The DEIS also stated that the Project may affect but is not likely to adversely affect the ocelot; however, at the request of the FWS, we have changed our determination of effect for the ocelot in the FEIS to "may affect, likely to adversely affect." Nevertheless, a "likely to adversely affect" determination is not reason to deny a permit under Section 7 of the ESA. Rather, the ESA requires that, if a Project would be likely to adversely affect a TES, the federal action agency (FERC) must conduct formal consultations with the FWS. This process requires the FWS to prepare a Biological Opinion for the Project.	
TES-05	We received several comments from the Sierra Club and others contending that the EIS does not present mitigation for impacts on TES habitat. The comments address several species, including the piping plover, sea turtles, red knot, aplomado falcon, and ocelot. One commenter stated that it would cost more to mitigate the impact on TES than the Project is worth in profits.	The determination of the appropriate level of mitigation for the federally listed TES is under the jurisdiction of the FWS and the regulatory authority under Section 7 of the ESA. As discussed in section 4.7.1, Texas LNG must complete consultations with the FWS, including any required mitigation, prior to construction of the Project. The commenter does not provide justification for the statement that mitigation would cost more than the Project is worth. As such, we cannot respond to this comment.	
TES-06	One commenter, the Sierra Club, and the Friends of the Laguna Atascosa NWR noted that the EIS for the Texas LNG Project is inconsistent with the Rio Grande LNG Project regarding impacts on ocelots. The commenters note that the Rio Grande LNG Project DEIS states that the project is likely to adversely affect ocelots; whereas, the Texas LNG Project DEIS states that the Project is not likely to adversely affect ocelots. The commenters also assert that adverse impacts on ocelots are prohibited under Section 7 of the ESA.	The Texas LNG DEIS stated that the Project is not likely to adversely affect ocelots. This determination differed from Rio Grande LNG as the Texas LNG site is not proposed to be located directly adjacent to a designated ocelot conservation easement. However, at the request of the FWS, we have changed our determination of effect for ocelots to "likely to adversely affect." This change is reflected in the FEIS. As previously stated in response to comment TES-04, a determination of adverse effects, is not a violation of the ESA.	

	Table H-2         Responses to Comments on the Draft EIS		
<b>Comment Code</b>	<b>Comment Summary</b>	Response	
TES-07	Section 5.1.14 states that the "current remaining [ocelot and jaguarundi] habitat corridor in the region to connect U.S. and Mexico populations of these federally listed species is adjacent to and within the proposed Rio Grande LNG and Texas LNG Project sites north of the BSC" Texas LNG contends that the Project site is not part of the habitat corridor because it is not contiguous with other tracts of suitable habitat by brush corridors due to its location adjacent to SH 48, tidal mudflats, and dredge material placement areas.	We disagree. While the ocelot and jaguarundi habitat present in the Project site is not contiguous with other, larger tracts of habitat in the region, the FWS has repeatedly asserted that the habitat is suitable for transient individuals. Due to the proximity of the Project site to larger contiguous tracts of habitat, including the FWS-controlled Wildlife Corridor and orientation between the Laguna Atascosa NWR and Lower Rio Grande NWR, it is characterized in the FEIS as part of the larger ocelot and jaguarundi habitat corridor in the region.	
TES-08	TPWD recommends that the environmental training referenced in section 2.4 of the DEIS should be provided in both English and Spanish and should include bi-lingual take-away fact sheets with photographs of state and federally listed species most likely to be encountered on the site to ensure all employees are adequately informed regarding the proper identification, protected status, appropriate avoidance measures, and environmental inspector contact information.	Texas LNG has committed to providing both the environmental training and take- away fact sheets in Spanish as well as English to ensure that all employees are adequately informed regarding the proper identification, protected status, appropriate avoidance measures, and environmental inspector contact information. Section 2.4 has been updated to identify this commitment.	
TES-09	TPWD commented that they appreciate Texas LNG's measure to install exclusion fencing around suitable habitats to allow state- listed reptiles and amphibians to be captured and relocated prior to construction activities. However, TPWD asserts that it is unclear if these species, such as the Texas tortoise, would be captured as a result of actively seeking reptile species in pre-construction surveys or if individuals would only be removed if they were incidentally observed around the exclusion fence. TPWD recommends that prior to clearing vegetation, particularly on the lomas, preconstruction surveys of the site should be conducted for tortoises following survey protocols that are comprehensive enough in design to locate and remove tortoises that would be permanently impacted by clearing the site.	Comment noted. We have included a recommendation that Texas LNG should finalize the Amphibian and Reptile Plan, including survey protocols and relocation methods, with TPWD prior to construction.	
TES-10	Regarding the statement in section 4.13.2.8 of the DEIS that "the entirety of the Texas LNG Project site would not be fenced, potentially deterring transiting ocelots, but not excluding them," the FWS contends that ocelots would not be expected to use the site after the habitat has been cleared and developed.	The FEIS has been updated to clarify that ocelots, while not physically prevented from the site, would not be expected to use the site following construction of the Project.	

Table H-2         Responses to Comments on the Draft EIS		
TES-11	Regarding the Northern aplomado falcon, the FWS commented that the Project site contains valuable foraging habitat and could provide future nesting habitat as the birds expand into "salt prairie" areas, mostly around Boca Chica, Port of Brownsville and up to Laguna Atascosa NWR vicinity. Available habitat is a limiting factor for the recovery of the species, especially with all the existing and proposed wind energy projects and Port of Brownsville future development.	Comment noted. Discussion of northern aplomado falcon habitat present within the Project site is discussed in greater detail in the BA provided as appendix C of the FEIS.
TES-12	The Sierra Club contends that without analysis that demonstrates that sufficient food is available on other habitat for piping plover and red knot, there is reason to suspect that alternative habitat with adequate food is not available, resulting in significant adverse effects on the piping plover and red knot. The Sierra Club stated that cumulative loss of habitat by the LNG projects and other development in the area may also decrease feeding effectiveness by altering the distribution of wetland habitat.	As discussed in section 4.6.2.2, dredging of the marine berth for the Project is anticipated to restore tidal exchange with areas north of the Project site. This is anticipated to create habitat for shorebirds such as piping plover and red knot. As discussed in response to comment AQU-12, the BA provided in appendix C has been updated to include a discussion of the potential impacts of increased tidal exchange north of the Project site on piping plovers and red knots.
TES-13	The Sierra Club contends that the EIS does not adequately analyze the potential increase in LNG carrier collisions with sea turtles, as the Project documentation fails to quantify the increased vulnerability to vessel strikes. The Sierra Club asserts that there is little reason to believe that LNG carriers would comply with the voluntary mitigation measures for minimizing vessel strikes on sea turtles. The Sierra Club suggests that a mandatory ship speed control area in the vicinity of the mouth of the channel sufficiently large to reduce turtle mortality.	Neither FERC nor Texas LNG has the ability to control what voluntary measures that LNG carriers implement when transiting the open-ocean. The Port of Brownsville, in coordination with the Coast Guard is responsible for determining appropriate speed limits and vessel safety procedures within the Brownsville Ship Channel and as they pass through Brazos Santiago Pass. As discussed in sections 4.9.6.2 and 4.12.3.4, LNG carriers entering into the Brownsville Ship Channel would be piloted by local pilots familiar with the waterway and the wildlife of the area. As discussed in section 4.12.3.4, the LNG carriers would be transiting at reduced speeds of 5 to 10 knots while within the Brownsville Ship Channel; thereby, minimizing impacts on marine life within the channel.
TES-14	One commenter concludes that a statement in the DEIS that critical habitat has not been designated for Kemp's ridley sea turtles is false because there are nesting sites along Padre Island National Seashore.	Critical habitat is a legal description under the ESA and is designated by the FWS through a federal review process. While suitable habitat for Kemp's ridley sea turtles may be present along the Padre Island National Seashore, no "critical habitat" has been designated for this species.
TES-15	One commenter references the following statement in the DEIS: "suitable habitat is present within the proposed Project site and there is potential for federally listed species to occur in the Project area or along the vessel transit routes, but not be directly impacted by the Project." The commenter contends that this statement is contradictory, as the destruction of suitable habitat at the Project site is a direct impact that would adversely affect federally listed species.	Our determinations of effect for TES are made based on the definitions and requirements outlined in the ESA and in consultation with the FWS. As requested by the FWS, we have changed the determination of effect for the ocelot to "likely to adversely affect." This change is reflected in the FEIS.

Table H-2         Responses to Comments on the Draft EIS		
Comment Code	Comment Summary	Response
VEGETATION		
VEG-01	Comments expressed concern regarding impacts on loma habitats in the project area and contend that no mitigation for upland habitats that would be impacted by the Project is proposed.	Upland habitats, including lomas, in the Project area are not protected; therefore, mitigation of these habitat is not required.
VEG-02	One commenter states that discussion and proposed restoration of upland habitats presented in the EIS cannot be reversed by reseeding. The commenter states that the climatic conditions discussed in the EIS is in contradiction to the assertion that restoration by revegetation is sufficient. The commenter suggests that Texas LNG should propose additional mitigation to compensate for the failure of efforts to revegetate.	As discussed in response to SOIL-02, the FERC Plan and Procedures require that applicants conduct post-construction monitoring of all areas disturbed by construction of a project. The FERC Plan and Procedures outline success criteria for revegetation and restoration of temporary workspaces and require that additional action be taken until disturbed areas are properly restored.
VEG-03	We received a comment regarding President Trump's proposed border wall, in which the commenter proposes that the wall be made of natural materials such as the dense thornshrub species that are necessary components of ocelot habitat. The commenter contends that "thorns and cactus spines provide human-proof cover for ocelots."	This is topic is outside the scope of the EIS.
VEG-04	TPWD recommends that for soil stabilization and/or revegetation of disturbed areas within the Project areas, erosion and seed/mulch stabilization materials that avoid entanglement hazards to snakes and other wildlife species should be used. TPWD also recommends the use of no-till drilling, hydromulching and/or hydroseeding. If erosion control blankets or mats would be used, TPWD states that the product should contain loosely woven, natural fiber in which the mesh design allows the threads to move, thereby allowing expansion of the mesh openings. TPWD states that plastic mesh matting should be avoided.	Texas LNG has committed to adhere to our Plan. Our Plan states that applicants are not to use synthetic monofilament mesh/netted erosion control materials in areas designated as sensitive wildlife habitat, unless the product is specifically designed to minimize harm to wildlife. Section 4.6.1.2 has been updated to clarify that the Project site is considered sensitive wildlife habitat.
VEG-05	TPWD noted that there is an error in the heading numbering in section 4.5.1.	The headings in section 4.5.1 of the FEIS have been updated.

	Table	H-2	
	Responses to Comments on the Draft EIS		
<b>Comment Code</b>	<b>Comment Summary</b>	Response	
VEG-06	FWS clarifies that although the DEIS states that "vegetation clearing would reduce suitable cover, nesting, and foraging habitat for some wildlife species; however, dredging of the maneuvering basin would restore tidal connectivity to the tidal flats north of the Project site, improving habitat for aquatic species as well as shorebirds," Texas LNG would still be clearing different types of terrestrial habitat and creating aquatic and shorebird habitat, still resulting in the loss of terrestrial habitat.	Comment noted. Loss of terrestrial habitat is discussed throughout the FEIS in sections 4.5, 4.6.1, and 4.13.	
VEG-07	Regarding the septic system and leaching field referenced in section 4.3.2.3, the FWS stated that they are concerned about the effects of the operation of the septic system on vegetation and habitats adjacent to the leaching field. The FWS recommends that this system's location and operation be addressed in detail in the DEIS.	The figure 2.2-1 has been updated to more clearly identify the location of the septic system and leaching field. As depicted on this figure, the leaching fields would be contained within the permanent facility boundary.	
VEG-08	The FWS noted a discrepancy between the acreage presented in section 4.5.2 and the acreage presented in table 4.0-1 of the BA.	We did not find a discrepancy between acreages presented in section 4.5.2 and in table 4.0-1 of the BA. It should be noted, that section 4.5.2 of the FEIS is presenting Project impacts on vegetation; whereas, table 4.0-1 of the BA is quantifying habitat impacts. As such, section 4.5.2 of the FEIS does not include impacts on open water, which is included as a habitat type in table 4.0-1 of the BA.	
VISUAL RESOUR	RCES		
VIS-01	General comments regarding impacts on the viewshed.	Impacts on the viewshed, including visual simulations of the Project facilities from various observation points are discussed in section 4.8.5 of the FEIS.	
VIS-02	We received a comment from the NPS in which they state that the area to the east of the Palo Alto Battlefield NHP and to the north of Palmito Ranch Battlefield NHL is largely undeveloped and relatively unchanged since the mid-nineteenth century, when these two battles occurred. The NPS contends that the area is a flat, broad coastal plain that fluctuates in elevation between just above mean sea level to about 20-25 feet above mean sea level and that structures associated with Project would be highly visible on the flat landscape of the Rio Grande Delta.	Comment noted. Impacts on visual resources associated with the Project are discussed in section 4.8.5.	

	Table H-2		
	Responses to Commen	ts on the Draft EIS	
<b>Comment Code</b>	<b>Comment Summary</b>	Response	
VIS-03	We received a comment from the NPS in which they propose that Texas LNG paints the elevated structures at the Project site colors compatible with the landscape to reduce impacts to the viewshed from the Palmito Ranch Battlefield NHL. The NPS suggests that Texas LNG use a selection from the Bureau of Land Management color palette developed for viewshed mitigation of oil and gas facilities. The NPS also recommends adopting FAA minimum night aircraft warning lighting for tall structures and the use of white strobe lights in place of red and white or orange paint schemes for daytime visibility.	FERC considers the paint on the LNG storage tanks to be an engineering consideration related to tank design. Texas LNG has stated that it is necessary to paint the storage tanks (the most prominent structures within the viewshed) white because it is the most effective color at reflecting solar radiation. Texas LNG stated that white would limit the surface temperature of the tanks thereby limiting the LNG from absorbing solar energy. Texas LNG also stated that the FAA has prescriptive coloring for the flare stacks.	
VIS-04	We received a comment from the NPS suggesting that Texas LNG include a site elevation drawing for all structures listed in section 2.2 and depicted in figure 2.2-1, based on the current level of completion (FEED or higher). The NPS contends that it is difficult to fully assess the potential impacts to viewsheds without this information. The NPS further states that these visual impacts would be substantially increased if all three proposed LNG terminal projects are permitted to be constructed and operated.	Site elevations for all Project areas are presented in figure 2.5.1-1. In addition, visual simulations are provided in section 4.8.5 of the FEIS.	

	Table	H-2	
Responses to Comments on the Draft EIS			
<b>Comment Code</b>	Comment Summary	Response	
VIS-05	We received a comment from the NPS that they anticipate increased light intrusion to the night skies at both battlefields during the construction and operation phase of the three proposed LNG projects. The NPS states that not only do these sound and light impacts adversely impact the visitor experience at these battlefields, they can also have adverse impacts on the natural resources the park is charged with managing. The NPS said that they appreciate the commitments by Texas LNG to minimize visual impacts from lighting by utilizing shielded lights, designs to minimize glare, and timers and motion detection sensors where feasible. Where feasible, the NPS also suggests the use of lighting plans, incorporating best practice lighting recommendations including lighting only where needed; consideration of alternatives such as retro-reflective or luminescent markers to improve contrast and reduce need for lighting; light only when it is needed (i.e., personnel are present); use sensors and timers to make sure lighting is not left on unnecessarily; use lights of proper design, shielded and placed to eliminate uplight and reduce glare for workers (see IES TM-15-11 Addendum A - BUG ratings); select lamp spectrum in consideration of wildlife (use of warmer colors with less blue light typically reduces wildlife impacts and disability glare for workers); when possible, avoid unnecessary flaring of gas at night (ground flares with visual barriers produce lower visual impacts than elevated stacks); and for flare stacks that require aviation lights at night, lower impact flashing red lights rather than strobe lights are preferred.	Texas LNG has committed to implement these recommendations where feasible an where compatible with the necessary safety and security measures. Texas LNG also committed to discussing lighting and marking for aircraft warning lights with the NPS and FAA prior to final design. Section 4.6.1.2 has been updated to include thi commitment. In section 4.12.6, we recommend that Texas LNG file lighting drawings that show the location, elevation, type of light fixture, and lux levels of th lighting system and demonstrate compliance to API 540 and illustrate provide illumination adequate coverage for along the perimeter of the facility and along paths/roads of access and egress to facilitate security monitoring and emergency response operations.	
VIS-06	We received a comment from NPS requesting the anticipated height of the equipment associated with LNG carrier loading, including the loading arms, and LNG vessels. Given the estimated 74 vessel trips anticipated per year, the NPS contends that the visibility of the LNG carriers from the designated Palmito Ranch Battlefield NHL and Palo Alto Battlefield NHP sites should be analyzed.	Texas LNG stated that the maximum height of ships that would be calling on the LNG terminal would be 175 feet above the water, with the cargo containers at approximately 75 feet above the water. Section 4.8.5 has been updated to include this information. As discussed in section 4.9.6.2, LNG carriers would call at the LNG terminal six times per month. As such, the elevated flare and storage tanks would be the most prominent structures within the viewshed associated with the Project, as they would be permanent, rather than intermittent. Visual simulations provided in section 4.8.5 depict the anticipated viewshed impacts resulting from these structures on the Palo Alto Battlefield NHP and Palmito Ranch Battlefield NHL.	

Table H-2		
Comment Code	Responses to Commer Comment Summary	its on the Draft EIS Response
WETLANDS		
WET-01	Many commenters provided statements that the placement of workspace and access roads are unacceptable. Some commenters assert that Texas LNG is requesting deviations from the FERC Procedures to place temporary workspace in wetlands.	Our Procedures state that the project sponsor (i.e., Texas LNG) shall file for review and written approval justification for each extra work area with less than 50-foot setback from wetland boundaries. All of these areas are identified in section 4.4.3 o the FEIS; however, justification was inadvertently omitted in table 4.4.3-1 for one workspace in the DEIS. Table 4.4.3-1 has been updated in the FEIS to provide justification for all proposed deviations to the FERC Procedures. As stated in the FEIS, we have reviewed Texas LNG's justification and proposed compliance measures for these areas and find them adequately justified. As demonstrated in table 4.8.1-1 of the FEIS, no access roads are proposed within wetlands.
WET-02	Comments from individuals as well as the Sierra Club, Friends of the Laguna Atascosa NWR, and Friends of the Wildlife Corridor, state that the mitigation plan for wetland impacts proposed by Texas LNG is inappropriate because it proposes preservation of wetlands currently under an easement with the FWS, rather than the creation or enhancement of wetlands. Several individuals state that the mitigation plan proposed by Texas LNG violates the "no net loss" provision of Section 404 of the Clean Water Act. Friends of the Laguna Atascosa NWR assert that alternative mitigation measures should be requested by FERC. We also received comments indicating that Texas LNG has not demonstrated that the land proposed for preservation is available for purchase. TPWD also commented that Texas LNG should demonstrate that impacts have been avoided and minimized to the greatest extent practicable and develop a compensatory mitigation plan that fully offsets impacts on regionally important aquatic resources.	The approval of mitigation under Section 404 of the Clean Water Act is under the jurisdiction of the COE. The COE sent a letter to Texas LNG on December 9, 2018 stating that the mitigation plan should include restoration, creation, and/or enhancement of aquatic resources and should not rely only on preservation of existing aquatic resources. If the Project is approved, Texas LNG would not be permitted to begin construction until all federal approvals and authorizations, including the mitigation plan as part of the Section 404 permit, are complete.
WET-03	General comments regarding wetland impacts.	Impacts on wetlands as a result of the Project are discussed in section 4.4 of the FEIS.
WET-04	One commenter asserts that the pipeline that would deliver natural gas to the Project would have greater wetland and other aquatic impacts than the LNG terminal.	As presented in table 4.13.2-1, the non-jurisdictional natural gas pipeline is anticipated to impact 56.3 acres of wetlands; whereas, the Project would impact 45.2 acres; however, the impacts associated with the pipeline would likely be temporary.

	Table	H-2	
	Responses to Comments on the Draft EIS		
<b>Comment Code</b>	<b>Comment Summary</b>	Response	
WET-05	One commenter states that discussion and proposed restoration of wetland habitats presented in the EIS cannot be reversed by reseeding. The commenter states that seeding is not the preferred method of restoration in wetlands.	Texas LNG's Environmental Construction Plan states that seeding would not be conducted in wetlands. Rather, wetlands would be allowed to naturally revegetate. Texas LNG would be required to monitor temporarily disturbed areas following the completion of construction. If revegetation is unsuccessful, Texas LNG would be required to prepare and implement a remedial revegetation plan. In addition, Texas LNG would be required to adhere the measures outlined in its Section 404 permit, if approved, regarding wetland impacts.	
WET-06	One commenter contends that per the Mitigation Rule, if mitigation by preservation is proposed the EIS should present 1) a detailed argument as to why it is an acceptable alternative to the creation or enhancement of wetlands, and 2) a detailed argument to support the idea that the proposed preservation tracts are under clear unregulated threat. The commenter also asserts that the area proposed for preservation must preserve the same type of wetlands that would be impacted and that the proposed preservation area appears to only contain shallow open water.	The approval of mitigation under Section 404 of the Clean Water Act is under the jurisdiction of the COE. The COE sent a letter to Texas LNG on December 9, 2018 stating that the mitigation plan should include restoration, creation, and/or enhancement of aquatic resources and should not rely only on preservation of existing aquatic resources. If the Project is approved, Texas LNG would not be permitted to begin construction until all federal approvals and authorizations, including the mitigation plan as part of the Section 404 permit, are complete.	
WET-07	One commenter states that Texas LNG proposes to trench through wetlands that Valley Crossing crossed via HDD for the non- jurisdictional pipeline and that this does not demonstrate avoiding and minimizing impacts.	FERC has no siting authority for intrastate natural gas pipelines, including the non- jurisdictional natural gas pipeline proposed to deliver gas to the Project. As such, FERC cannot direct construction procedures that are used for non-jurisdictional facilities. Texas LNG submitted the non-jurisdictional natural gas pipeline impacts to the COE for permitting under Section 404 of the Clean Water Act. As the regulatory authority for Section 404 of the Clean Water Act, the COE would review the pipeline impacts as part of its permit process to determine if impacts on wetlands have been adequately minimized.	
WET-08	One commenter suggests that only a completed and widened wildlife corridor would mitigate the impacts of the Project. The commenter asserts that Texas LNG should purchase 200 more acres of land with wetlands between the Bahia Grande and Laguna Atascosa NWR and restore the areas with plantings in coordination with local conservation groups. The commenter also indicates that removal of portions of the border wall are necessary to offset impacts from the Project.	Upland habitats, including lomas, where most of the impacts from the Project would occur, are not protected; therefore, mitigation of these habitat is not required. The COE is responsible for determining appropriate mitigation requirements to offset impacts on waters of the U.S. in accordance with Section 404 of the Clean Water Act. The COE sent a letter to Texas LNG on December 9, 2018 stating that the mitigation plan should include restoration, creation, and/or enhancement of aquatic resources and should not rely only on preservation of existing aquatic resources. To date, Texas LNG has not filed its revised mitigation plan to offset impacts on waters of the U.S. As stated in response to comment TES-05, mitigation of TES habitat, if necessary, would be determined in coordination with the FWS as part of the Section 7 process.	

	Table	H-2		
	Responses to Comments on the Draft EIS			
<b>Comment Code</b>	Comment Summary	Response		
WET-09	One commenter states that wetlands are not wet 365 days a year and that in the Project region, there are often prolonged periods where wetlands are dry. The commenter suggests that because the coastal wetlands are so extensive, the portion of the FERC Procedures that requires Texas LNG to "install sediment barriers and relocate hydrostatic test manifolds outside wetlands to the maximum extent practicable is impossible."	Texas LNG delineated wetlands within the Project site in accordance with the COE's guidance and protocols. Large portions of the site do not meet the criteria of a wetland and are considered uplands by the COE as well as FERC. Therefore, it is feasible that Texas LNG could adhere to our Procedures without modifications, including installation of sediment barriers and hydrostatic test manifolds outside of wetlands.		
WET-10	FWS states that Rio Grande LNG also proposes to use the Loma Preserve for wetland preservation mitigation and recommends that FERC clarifies which entity has an agreement with the BND to use the area as mitigation.	The approval of mitigation under Section 404 of the Clean Water Act is under the authority of the COE. The COE sent a letter to Texas LNG on December 9, 2018 stating that the mitigation plan should include restoration, creation, and/or enhancement of aquatic resources and should not rely only on preservation of existing aquatic resources. If the Project is approved, Texas LNG would not be permitted to begin construction until all federal approvals and authorizations, including the mitigation plan as part of the Section 404 permit, are complete.		
WET-11	The DEIS concludes, in essence, that impact to wetlands will be fully mitigated because the Army Corps of Engineers will require such mitigation as a condition of approval. NEPA prohibits passing the buck in this manner. Further the Sierra Club suggests that the 56.3 acres of wetlands impacted by the non-jurisdictional pipeline should be mitigated.	The approval of mitigation under Section 404 of the Clean Water Act is under the authority of the COE. FERC has no authority to approve or require mitigation for wetland under Section 404 of the Clean Water Act. Further, as the pipeline is FERC non-jurisdictional, FERC cannot require mitigation.		
WILDLIFE				
WILD-01	General comments regarding impacts on wildlife, including habitat loss and impacts on NWRs.	Impacts on wildlife, including habitat loss associated with the Project are discussed in section 4.6.1 of the FEIS.		
WILD-02	One commenter expressed concerns regarding the impacts on the resident dolphin population.	Impacts on dolphins and other marine mammals in the Project area are discussed in section 4.7.2.2 of the FEIS.		
WILD-03	Many commenters contend that wildlife habitat permanently impacted by the Project should be mitigated. The Sierra Club suggests that Texas LNG in coordination with the other LNG projects in the area, make a coordinated effort to conserve lands north of the shipping channel to enlarge, enhance, or connect now- separated tracts of the Laguna Atascosa NWR.	Upland habitats, including lomas, where most of the impacts from the Project would occur, are not protected; therefore, mitigation of these habitat is not required. A mitigation plan for impacts on wetlands is currently under development.		

	Table H-2         Responses to Comments on the Draft EIS		
<b>Comment Code</b>	<b>Comment Summary</b>	Response	
WILD-04	Several commenters state that the location of the Project further segments habitat in the region and will impact wildlife migration between the Laguna Atascosa NWR and the Lower Rio Grande NWR. In addition, some commenters contend that the Project is in conflict with regional, state, and national efforts to restore habitat.	Regarding the assertion that the Project would further segment habitat and limit migration of wildlife between the Laguna Atascosa NWR and the Lower Rio Grande NWR, we agree. The FEIS discusses the impacts of the Project on habitat loss and fragmentation in the BA provided in appendix C and in section 4.6.1.2. In addition, as discussed in response to comment TES-10, the FEIS has been updated to clarify that ocelots, while not physically prevented from using the Project site, would not be expected to use the site following construction of the Project. Regarding the statement that the Project is in conflict with regional, state, and national efforts to restore habitat, the Project is sited on private land owned by the BND and zoned for industrial use.	
WILD-05	One commenter contends that Texas LNG has not provided documentation of review and comment of the Migratory Bird Plan by the FWS and that the plan should have been included in the DEIS. Friends of the Wildlife Corridor similarly contend that the Migratory Bird Plan should be finalized and included in the EIS for public review and comment, not before construction.	We acknowledge that Texas LNG has not provided documentation of review and comment of the Migratory Bird Plan by the FWS in section 4.6.1.3 of the FEIS and recommend that Texas LNG consult with FWS to develop a revised Migratory Bird Plan that addresses TPWD and FWS recommendations. Regarding the opportunity for the public to review and comment on the plan, see response to comment GEN-04.	
WILD-06	Comment that the overhead power line along SH 48 would cause significant visual and wildlife impacts and that these impacts should be addressed in the EIS. The TPWD also provided a comment in which they recommend that potential impacts from the electric transmission line be evaluated in the FEIS, including consideration of collision impacts, habitat impacts due to right-of- way clearing, migratory bird nest impacts, and implementation of Avian Power Line Interaction Committee Best Management Practices to minimize potential bird-transmission line collisions.	As stated in response to comment GEN-34, impacts associated with the non- jurisdictional electric transmission line are discussed in section 1.4 (location and land requirements) and section 4.13 (contribution to cumulative impacts). FERC does not have siting or design authority over the non-jurisdictional electric transmission line and does not have the authority to require the entity that constructs, owns, and operates it to implement certain voluntary best management practices.	

Table H-2			
Responses to Comments on the Draft EIS			
<b>Comment Code</b>	<b>Comment Summary</b>	Response	
WILD-07	TPWD provided additional measures to reduce impacts from facility lighting on wildlife. TPWD recommends that down- shielded lights be mounted as low as possible to further reduce the amount of glare and light visible to animals in the area. TPWD provides reference to a recent study (Longcore and Rich, 2016) that determined that the use of LED lighting in outdoor applications may increase potential negative impacts on wildlife. TPWD further states that light emitted at 589 nanometers has been determined to provide effective vision for humans while minimizing the amount of interference with some nocturnal species. TWPD recommends using bulbs with long wavelengths (e.g., amber) which are the lowest possible lighting level consistent with both human safety and reduction of potential negative impacts on wildlife. If LED lights must be used, TPWD recommends that for a portion of the night (e.g., midnight to 5 am) the lights are minimally dimmed or turned off, if possible. Also, if full-spectrum LED lighting is required, the lowest possible color temperature is recommended (i.e., use colors in consideration of wildlife).	See response to comment VIS-05.	
WILD-08	TPWD recommends that Texas LNG maintain a 150-foot buffer around active nests identified during pre-construction surveys, rather than the 30 feet that Texas LNG proposes.	Section 4.6.1.3 has been updated to clarify that Texas LNG confirmed that they would implement a 150-foot buffer around active nests identified in the Project area for Birds of Conservation Concern and would consult further with the TPWD and FWS to determine an appropriate buffer for other species.	
WILD-09	We received a comment from TPWD that states that the FWS issued an updated <i>Recommended Best Practices for</i> <i>Communication Tower Design, Siting, Construction, Operation,</i> <i>Maintenance, and Decommissioning</i> in April 2018. TPWD recommends that FERC review the more recent FWS recommendations and revise the FEIS, if needed. TPWD also recommends reviewing the Federal Communications Commission 2017 publication on Opportunities to Reduce Bird Collisions with <i>Communications Towers While Reducing Tower Lighting Costs.</i>	The FEIS has been updated to note that the FWS issued an updated Recommended Best Practices for Communication Tower Design, Siting, Construction, Operation, Maintenance, and Decommissioning in April 2018. As indicated in the 2018 Recommended Best Practices for Communication Tower Design, Siting, Construction, Operation, Maintenance, and Decommissioning, these recommendations were updated to include measures included in the Federal Communications Commission 2017 publication on Opportunities to Reduce Bird Collisions with Communications Towers While Reducing Tower Lighting Costs.	

Table H-2         Responses to Comments on the Draft EIS		
Comment Code	<b>Comment Summary</b>	Response
WILD-10	The FWS commented that while the DEIS states that "wildlife displaced from the Project site during construction and operation could relocate to the NWR increasing competition for resources," displaced animals would likely be lost. Terrestrial species like the Texas tortoise and others may not move fast enough during habitat clearing and most species will not be able to cross SH 48 safely due to Jersey barriers, increased traffic, and no wildlife crossings.	Sections 4.6.1.2, 4.6.1.3 and the Executive Summary have been updated to clarify that many species would not be able to successfully relocate due to hazards and/or physical barriers.

**APPENDIX I** 

REFERENCES

## **REFERENCES**

Abbott, R., and E. Bing-Sawyer, 2002. Assessment of Pile-Driving Impacts on the Sacramento Blackfish (Othodon microlepidotus). Draft report prepared for the California Department of Transportation, District 4.

Aaron Economic Consulting, LLC. 2014. Comprehensive Resort Market Analysis. South Padre Island, Texas. Available online at: http://southpadreislandedc.com/sites/default/files/files/Resources%20%26%20Studies/Up dating\_Tourism\_and\_Visitations\_Data\_report\_2014\_V\_111514.pdf. Accessed February 2017.

- Acciona Energy. 2018. Acciona Energy begins work on Palmas Altas. Available online at: https://www.acciona.us/pressroom/news/2018/december/acciona-energy-begins-work-onpalmas-altas/. Accessed February 2019.
- Aldana Engineering & Traffic Design. 2015. Texas LNG Project Traffic Study. April 2015.
- Apex Clean Energy, 2017. Apex Clean Energy. Available online at: https://www.apexcleanenergy.com/projects/. Accessed October 2018.
- Arkive.org. 2018. Berlandier's tortoise. Available online at: https://www.arkive.org/berlandiers-tortoise/gopherus-berlandieri/. Accessed October 2018.
- Audubon Society. 2016. Guide to North American Birds. Available online at http://www.audubon.org/bird-guide. Accessed November 2016.
- Baker (Jr.), E.T. 1979. Report 236: Stratigraphic and Hydrologic Framework of Part of the Coastal Plains of Texas, Texas Department of Water Resources, Austin, Texas. Available online at https://www.twdb.texas.gov/publications/reports/numbered\_reports/doc/R236/R236.pdf. Accessed September 2016.
- Baker, R.C. and O.C. Dale. 1961. Ground-Water Resources of the Lower Rio Grande Valley Area, Texas. Bulletin 6014, Volume 1. Available online at http://www.twdb.texas.gov/publications/reports/bulletins/doc/b6014v1/b6014vi.pdf. Accessed September 2016.
- Barnes et al. 1977. Power Plant Construction Noise Guide. Bolt, Beranek and Newman, Incorporated.
- Barnes, Virgil E. 1992. Geological Atlas of Texas, Southeast Quadrant Sheet. Available online at: http://pubs.usgs.gov/ds/2005/170/downloads/pdf/. Accessed April 2015.
- Baskin, Jon A. 2009. The Pleistocene Fauna of South Texas. Texas A&M University Kingsville. Available online at: http://users.tamuk.edu/kfjab02/SOTXFAUN.htm. Accessed September 2016.
- Becker, Alistair and Whitfield, A.K. and Cowley, P.D. and Jarnegren, Johanna, and Naesje, T.F. 2013. Potential effects of artificial light associated with anthropogenic infrastructure on the abundance and foraging behavior of estuary-associated fishes. Journal of Applied

Ecology 50(1): 43–50. Available online at: http://onlinelibrary.wiley.com/doi/10.1111/1365-2664.12024/full. Accessed April 2017.

- Benfield, M.C. and Minello, T.J. 1996. Relative effects of turbidity and light intensity on reactive distance and feeding of an estuarine fish. Environmental Biology of Fishes. Volume 46, Issue 2. Available online at: https://link.springer.com/article/10.1007/BF00005223. Accessed April 2017.
- BBP and Associates, LLC. 2010. Visitor's and Event Center and Hotel Feasibility Study. Port Isabel, Texas. Available online at: http://portisabel-texas.com/cityhall/wpcontent/uploads/2010/10/BBPHotel-EventVisitorCenterFeasibilityStudy-\_Port-Isabel-TX.pdf. Accessed February 2017.
- Bio-West. 2017. Calcasieu Ship Channel Ichthyoplankton Sampling Report for the Driftwood LNG Terminal Project. FERC Accession No. 20171211-5142.
- Black and Veatch. 2017. Preliminary Sedimentation Cumulative Effects Study. Memorandum to Annova Brownsville LNG. FERC Docket No. CP16-480-000, Accession No. 20170731-5180.
- Bolt, Beranek, and Newman. 1973. Fundamentals of Abatement and Highway Traffic Noise. Report No. PB-222-703, Federal Highway Administration.
- Breuer, Joe. 1972. Ecological Survey of the Brownsville Ship Channel 1971-1972. Available online at: https://journals.tdl.org/txcfpr/index.php/txcfpr/article/viewFile/33/30. Accessed February 2017.
- The Brownsville Herald. 2014. Liquid storage project adds much needed capacity to port. Available online at: http://www.brownsvilleherald.com/news/business/article\_00ee412e-7f29-11e3-86c8-0019bb30f31a.html. Accessed July 2017.
- The Brownsville Herald. 2019. Retro Rocket: SpaceX rocket now complete at Boca Chica. Available online: https://www.brownsvilleherald.com/news/local/retro-rocket-spacex-rocket-now-complete-at-boca-chica/article\_1c5adc74-1763-11e9-853e-bb4c715704c3.html. Accessed February 2019.
- Brownsville Navigation District. 2017. Comprehensive Annual Financial Report 2016. Available online at: http://www.portofbrownsville.com/wpcontent/uploads/2017/01/BND-CAFR-2016.pdf. Accessed July 2017.
- Brownsville Navigation District. 1983. Lease between Brownsville Navigation District and U.S. Fish and Wildlife Service describing La Loma Ecological Preserve.
- Bureau of Economic Geology. 1996. Physiographic Map of Texas. University of Texas at Austin. Available online at: http://www.beg.utexas.edu/UTopia/images/pagesizemaps/physiography.pdf. Accessed January 2015.
- Bureau of Economic Geology. 1976. Brownsville-McAllen Sheet. Available online at: https://ngmdb.usgs.gov/Prodesc/proddesc\_16427.htm. Accessed February 2017.
- Cameron County, 2015a. Jaime J. Zapata Memorial Boat Ramp and Kayak Launch Area. Available online at: http://www.cameroncountyparks.com/jaime-zapata-hwy-48. Accessed July 2017.

- Cameron County, 2015b. Isla Blanca Park. Available online at: http://www.cameroncountyparks.com/IslaBlancaPark. Accessed July 2017.
- Cameron County Regional Mobility Authority. 2019. Our Projects: East Loop. Available online at: https://ccrma.org/project/east-loop/. Accessed March, 2019.
- Cameron County Regional Mobility Authority. 2017. 2016 Project Status Report. Available online at: https://ccrma.org/wp-content/uploads/2018/08/CCRMA-Project-Status-Report-2017\_Final.pdf. Accessed July 2017.
- Campbell, L. 2003. Endangered and Threatened Animals of Texas, Their Life History and Management. Texas Parks and Wildlife Department, Wildlife Division. Austin, Texas. Revised and Approved by the U.S. Fish and Wildlife Service. Available online at: https://tpwd.texas.gov/publications/pwdpubs/media/pwd\_bk\_w7000\_0013.pdf. Accessed January 2016.
- Central Dredging Association. 2011. Underwater sound in relation to dredging. Central Dredging Association Position Paper, Prepared by the CEDA Working Group on Underwater Sound under the remit of CEDA Environmental Commission. Available online at: https://dredging.org/media/ceda/org/documents/resources/cedaonline/2011-11\_ceda\_positionpaper\_underwatersound\_v2.pdf. Accessed August 2018.
- Central Flyway Council. 2018. Migratory Bird Management. Available online at: https://centralflyway.org/. Accessed August 2018.
- Chowdhury, Ali H. and Robert E. Mace. 2007. Groundwater Resource Evaluation and Availability Model of the Gulf Coast Aquifer in the Lower Rio Grande Valley of Texas. Texas Water Development Board Report 368. Available online at: https://www.twdb.texas.gov/publications/reports/numbered\_reports/doc/R368/R368\_Gulf CoastGAM.pdf. Accessed September 2016.
- City of Port Isabel. 2010. Future Land Use Map. Available online at: http://www.portisabel-texas.com/cityhall/wp-content/uploads/2010/pages/190.pdf. Accessed February 2017.
- Clark, Steve. 2018a. Local airport project advances. The Brownsville Herald, April 7, 2018. Available online at: https://www.brownsvilleherald.com/premium/local-airport-projectadvances/article\_1ab128b2-3acb-11e8-b0df-3f604257b40e.html. Accessed February 2019.
- Clark, Steve. 2018b. Steel company selects local site. The Brownsville Herald, April 25, 2018. Available online at: https://www.brownsvilleherald.com/business/steel-company-selectslocal-site/article\_1b693cd6-4a34-11e8-8789-6b734a4d7fa7.html. Accessed February 2019.
- Commission for Environmental Cooperation. 2011. Aquatic Invasive Species in the Rio Bravo/Laguna Madre Ecological Region. Background Paper 2011-02. Montreal, Canada. Available online at: http://www3.cec.org/islandora/en/item/10259-aquaticinvasive-species-in-rio-bravolaguna-madre-ecological-region-en.pdf. Accessed April 2015.
- Cornell Lab of Ornithology. 2015. All About Birds. Available online at: https://www.allaboutbirds.org/. Accessed June 2018.

- Council on Environmental Quality. 2005. Guidance on the Consideration of Past Actions in Cumulative Effects Analysis. Available online at: https://energy.gov/sites/prod/files/nepapub/nepa\_documents/RedDont/G-CEQ-PastActsCumulEffects.pdf. Accessed February 2017.
- Council on Environmental Quality. 1997. Environmental Justice, Guidance under the National Environmental Policy Act. Executive Office of the President, Washington, D.C.
- Cowardin, L.M., V. Carter, F.C. Golet, and E.T. LaRoe. 1979. Classification of Wetlands and Deepwater Habitats of the United States. Prepared for the U.S. Fish and Wildlife Service. FWS/OBS-79/31. December 1979.
- D.K. Shifflet & Associates, Ltd. 2015. 2014 Texas Tourism Region and MSA Visitor Profile: Gulf Coast Region. Available online at: http://travel.texas.gov/tti/media/PDFs/2014-Gulf-Coast-Region.pdf. Accessed September 2016.
- Davies, T.W., M. Coleman, K.M. Griffith, and S.R. Jenkins. 2015. Night-time lighting alters the composition of marine epifaunal communities. Biology Letters 11:20150080. Available online at: http://rsbl.royalsocietypublishing.org/content/roybiolett/11/4/20150080.full.pdf. Accessed July 2017.
- Dean Runyan Associates. 2015. The Economic Impact of Travel on Texas 1990-2014p. June 2015. Prepared for Texas Tourism Office of the Governor Texas Economic Development & Tourism. Dean Runyan Associates Portland, Oregon. Available online at: http://www.deanrunyan.com/doc\_library/TXImp.pdf. Accessed September 2016.
- Department of Homeland Security. 2017. Homeland Infrastructure, Foundation-Level data (HIFLD), Natural Hazards. Available online at: hifld-geoplatform.opendata.arcgis.com. Accessed August 2018
- DredgingToday.com. 2019. Gulf Intracoastal Waterway Dredging Contract Awarded. Available online at: https://www.dredgingtoday.com/2018/10/02/234639/. Accessed March 2019.
- Enbridge. 2017. Valley Crossing Pipeline. Available online at: http://www.enbridge.com/projects-and-infrastructure/projects/valley-crossing-pipeline. Accessed July 2017.
- Environmental Laboratory. 1987. U.S. Army Corps of Engineers Wetland Delineation Manual. Technical Report Y-87-1. U.S. Army Engineer Waterways Experiment Station. Vicksburg, Mississippi.
- Evans Ogden, L.J. 1996. Collision Course: The Hazards of Lighted Structures and Windows to Migratory Birds, Special Report Published by WWF Canada and the Fatal Light Awareness Program, 46 pages.
- Evans, W.R. and K.V. Rosenberg. 1999. Acoustic Monitoring of Night-Migrating Birds: a Progress Report. In: R.E Bonney. Jr., D.N. Pashley and R. Cooper (eds.), Strategies for Bird Conservation: the Partners in Flight Planning Process. Cornell Lab of Ornithology, Ithaca, NY.

- Federal Aviation Administration. 2014. Final Environmental Impact Statement SpaceX Launch Site. Available online at: https://www.faa.gov/about/office\_org/headquarters\_offices/ast/environmental/nepa\_docs/ review/launch/spacex\_texas\_launch\_site\_environmental\_impact\_statement/. Accessed June 2017.
- Federal Highway Administration. 2006. Highway Construction Noise Handbook. Available online at: https://www.fhwa.dot.gov/environment/noise/construction\_noise/handbook/. Accessed October 2018.
- Federal Emergency Management Agency. 2018. Cameron County FIRM/FEMA Map. FEMA, 2014. Available online at: www.co.cameron.tx.us/dot/docs/Cameron County Flood Map.pdf.
- Federal Energy Regulatory Commission. 2005. Final Environmental Impact Statement for Vista del Sol LNG Terminal, LP and Vista del Sol Pipeline, LP's Vista del Sol LNG Terminal Project. FERC Docket No. CP04-395-000 et al. Accession No. 20050419-0034.
- Federal Energy Regulatory Commission. 2019. Final Environmental Impact Statement for Driftwood LNG, LLC and Driftwood Pipeline, LLC's Driftwood LNG Project. FERC Docket Nos. CP17-117-000 et al. Accession No. 20190118-3018.
- Fire Department.net. 2016. Cameron County, TX Fire Departments. Available online at: http://www.firedepartment.net/directory/texas/cameron-county. Accessed February 2017.
- Gagliano, S.M. 1999. Faulting, Subsidence and Land Loss in Coastal Louisiana. Prepared by Coastal Environments, Inc. and Lee Wilson & Associates for U.S. Environmental Protection Agency, Region 6. Contract No. 68-06-0067. Available online at: http://www.coastalenv.com/Final\_FAULTING\_\_SUBSIDENCE\_AND\_LAND\_LOS S.pdf. Accessed June 2016.
- GEOTRAC Industrial Hub. 2015. Overview. Available online at: http://geotracindustrialhub.com/. Accessed July 2017.
- Global Carbon Project. 2018. Carbon Budget and Trends 2018. Available Online at: https://www.globalcarbonproject.org/carbonbudget/18/publications.htm. Accessed February 2019.
- GovTribe. 2018. Gulf Intracoastal Waterway (GIWW), Texas, Corpus Christi to Port Isabel and the Channel to Harlingen in Nueces, Kleberg, Kenedy, Willacy and Cameron Counties, Texas, Pipeline Dredging. Available online at: https://govtribe.com/project/gulfintracoastal-waterway-giww-texas-corpus-christi-to-port-isabel-and-the-channel-toharlingen-in-nueces-kleberg- kenedy-willacy-and-cameron-counties-texas-pipelinedredging. Accessed May 2018.
- Gulf Coast Ecosystem Restoration Council. 2017. Laguna Madre Watershed Bahia Grande Coastal Corridor (TX\_RESTORE\_001\_000\_Cat 1). Available online at: https://restorethegulf.gov/sites/default/files/Bahia%20Grande%20Coastal%20Corridor\_0. pdf. Accessed July 2017.
- Gulf Coast Ecosystem Restoration Council. 2014. RESTORE Act Bucket 2 Round 1 November 2014. Council Member Proposal State of Texas. The Bahia Grande Coastal Corridor

Project. Available online at:

https://www.restorethegulf.gov/sites/default/files/Bahia%20Grande%20Coastal%20Corri dor.pdf. Accessed July 2017.

- Gulf of Mexico Fishery Management Council. 2010. Fishery Management Plans and Amendments. Available online at: http://www.gulfcouncil.org/fishery\_management\_plans/index.php. Accessed February 2017.
- Gulf of Mexico Fishery Management Council. 2005. Generic Amendment Number 3 for Addressing Essential Fish Habitat Requirements, Habitat Areas of Particular Concern, and Adverse Effects of Fishing in the Following Fishery Management Plans of the Gulf of Mexico: Shrimp Fishery of the Gulf of Mexico, United States Water, Red Drum Fishery of the Gulf of Mexico; Reef Fish Fishery of the Gulf of Mexico; Coastal Migratory Pelagic Resources (Mackerels) in the Gulf of Mexico and South Atlantic; Coral and Coral Reefs of the Gulf of Mexico. Available online at: http://sero.nmfs.noaa.gov/habitat\_conservation/efh/guidance\_docs/final3\_efh\_amendmen t.pdf. Accessed December 2016.
- Gulf of Mexico Fishery Management Council. 2004. Final Environmental Impact Statement for the Generic Amendment to the following fishery management plans of the Gulf of Mexico: Shrimp Fishery of the Gulf of Mexico, Red Drum Fishery of the Gulf of Mexico, Reef Fish Fishery of the Gulf of Mexico, Stone Crab Fishery of the Gulf of Mexico, Coral and Coral Reef Fishery of the Gulf of Mexico, Spiny Lobster Fishery of the Gulf of Mexico and South Atlantic; Coastal Migratory Pelagic Resources of the Gulf of Mexico and South Atlantic. Available online at: http://gulfcouncil.org/Beta/GMFMCWeb/downloads/Final%20EFH%20EIS.pdf. Accessed February 2017.
- Handley, L., Altsman, D., and DeMay, R., eds. 2007. Seagrass Status and Trends in the Northern Gulf of Mexico: 1940-2002: U.S. Geological Survey Scientific Investigations Report 2006-5287 and U.S. Environmental Protection Agency 855-R-04-003, 267 p.
- Hayhoe, K., D.J. Wuebbles, D.R. Easterling, D.W. Fahey, S. Doherty, J. Kossin, W. Sweet, R. Vose, and M. Wehner. 2018. *Our Changing Climate. In Impacts, Risks, and Adaptation in the United States: Fourth National Climate Assessment, Volume II* [Reidmiller, D.R., C.W. Avery, D.R. Easterling, K.E. Kunkel, K.L.M. Lewis, T.K. Maycock, and B.C. Stewart (eds.)]. U.S. Global Change Research Program, Washington, DC.
- Herps of Texas. 2017. Herps of Texas. Available online at: http://www.herpsoftexas.org/. Accessed July 2017.
- Hosman, R.L. 1996. Regional Stratigraphy and Subsurface Geology of Cenozoic Deposits, Gulf Coastal Plain, South-Central United States. U.S. Geological Survey Professional Paper 1416-G.
- Howard Energy Partners. 2017. Bulk Liquid Storage Brownsville Liquids Terminal Two. Available online at: http://www.howardenergypartners.com/capabilities-operations/bulkliquid-storage. Accessed July 2017.
- ICF Jones and Stokes. 2012. Technical Guidance for Assessment and Mitigation of the Hydroacoustic Effects of Pile Driving on Fish. Updated October 2012. Available online

at: http://www.dot.ca.gov/hq/env/bio/files/Guidance\_Manual\_2\_09.pdf. Accessed March 2015.

- Idriss, I.M. and Boulanger, R.W. 2010. SPT-based liquefactoin triggering procedures, UC Davis Center for Geotechnical Modeling, Report No. UCD/CGM-10/02, December.
- Instituto Nacional de Estadistica y Geographia. 2010. México en Cifras: Información Nacional, Por Entidad Federativa Y Municipos. Available online at: http://www.inegi.org.mx/. Accessed September 2016.
- International Maritime Organization. 2017. Global treaty to halt invasive aquatic species enters into force. Available online at: http://www.imo.org/en/MediaCentre/PressBriefings/Pages/21-BWM-EIF.aspx. Accessed February 2019.
- Kline, Richard J. and Lucia B. Carreon. 2013. Population genetics of the threatened South Texas Siren (large form SP1). Available online at: https://tpwd.texas.gov/huntwild/wild/wildlife\_diversity/nongame/grantsresearch/media/2013-siren.pdf. Accessed July 2017.
- Knezovich, J.P. 1994. Chemical and Biological Factors Affecting Bioavailability of Contaminants in Seawater. In J.L. Hamelink, P.F. Landrum, H.L. Bergman, and W.H. Benson (eds). Bioavailability: Physical, Chemical, and Biological Interactions. Lewis Publishers, Boca Raton, Florida.
- Lee, J., Calderón Mandujano, R., Lopez-Luna, M.A., Vasquez Díaz, J. & Quintero Díaz, G.E. 2007. Drymarchon melanurus. The IUCN Red List of Threatened Species 2007. Available online at: http://www.iucnredlist.org/details/63774/0. Accessed July 2017.
- Longcore, T., and C. Rich. 2004. Ecological Light Pollution. Frontiers in Ecology and the Environment 2(4): 191-198.
- Lyndon B. Johnson School of Public Affairs. 1978. Preserving Texas' Natural Heritage, Policy Research Project Report, Number 31. The University of Texas at Austin.
- Maekawa, Z and Lord, P. 1994. Environmental and Architectural Acoustics. Suffolk, Great Britain: St. Edmundsbury Press.
- Mathis, M. and D. Matisoff. 2004. Valuing Nature in Texas. A Characterization of Ecotourism in the Texas Lower Rio Grande Valley. Discussion Paper VNT-04-01. Houston Advanced Research Center. March 2004. Available online at: http://citeseerx.ist.psu.edu/viewdoc/download?doi=10.1.1.513.7651&rep=rep1&type=pdf Accessed February 2019.
- McKenna, K.K. P.G. 2014. Texas Coastwide Erosion Response Plan. Texas General Land office. Available online at: http://www.glo.texas.gov/coast/coastalmanagement/forms/files/coastwide-erosion-response-plan.pdf
- McLellan, T.N., R.N. Havis, D.F. Hayes, and G.L. Raymond. 1989. Field studies of Sediment Resuspension Characteristic of Selected Dredges. TR-HL-89-9, COE Waterways Experiment Station, Vicksburg, MS. Available online at: http://acwc.sdp.sirsi.net/client/search/asset/1003509. Accessed February 2017.
- Moffatt and Nichol. 2017. Texas LNG Brownsville, Texas Dredging Plume Propagation.

- National Ocean Economics Program. 2016a. Top Commercial Fishing Ports for the Gulf of Mexico in 2014. Website: http://www.oceaneconomics.org/default.aspx (accessed March 21, 2016).
- National Ocean Economics Program. 2016b. "Landing History for Brownsville-Port Isabel, Texas: Commercial Fish Landings." Available online at: http://www.oceaneconomics.org/default.aspx. (accessed March 21, 2016).
- National Oceanic Atmospheric Administration. 2018. Historical Hurricane Tracker. Available online at: https://coast.noaa.gov/hurricanes/. Accessed August 2018.
- National Oceanic and Atmospheric Administration. 2017a. Water Temperature Table of All Coastal Regions. Available online at: https://www.nodc.noaa.gov/dsdt/cwtg/all meanT.html. Accessed July 2017.
- National Oceanic and Atmospheric Administration. 2017b. Global And Regional Sea Level Rise Scenarios for the United States. U.S. Department Of Commerce, National Ocean and Atmospheric Administration, National Ocean Service Center for Operational Oceanographic Products and Services, January 2017.
- National Oceanic and Atmospheric Administration, National Weather Service Forecast Office. 2016a. NOWData NOAA Online Weather Data. Available online at: http://www.nws.noaa.gov/climate/xmacis.php?wfo=bro. Accessed September 9, 2016.
- National Oceanic and Atmospheric Administration. 2016b. 2015 Local Climatological Data, Annual Summary with Comparative Data, Brownsville, Texas.
- National Oceanic and Atmospheric Administration, National Marine Fisheries Service. 2018. Pile Driving Calculations. Available online at: http://www.dot.ca.gov/hq/env/bio/files/NMFS%20Pile%20Driving%20Calculations.xls. Accessed June 2018.
- National Oceanic and Atmospheric Administration, National Marine Fisheries Service. 2016a. GIS Data for Gulf of Mexico EFH and HAPC. Available online at: http://sero.nmfs.noaa.gov/maps\_gis\_data/habitat\_conservation/efh\_gom/index.html. Accessed December 2016.
- National Oceanic and Atmospheric Administration, National Marine Fisheries Service. 2016b. Technical Guidance for Assessing the Effects of Anthropogenic Sound on Marine Mammal Hearing. Underwater Acoustic Thresholds for Onset of Permanent and Temporary Threshold Shifts. NOAA Technical Memorandum NMFS-OPR-55. Available online at: http://www.nmfs.noaa.gov/pr/acoustics/Acoustic%20Guidance%20Files/opr-55\_acoustic\_guidance\_tech\_memo.pdf. Accessed February 2017.
- National Oceanic and Atmospheric Administration, National Marine Fisheries Service. 2016c.
   Greater Atlantic Region Fisheries Office Acoustics Tool: Analyzing the effects of piledriving on ESA-listed species in the Greater Atlantic Region (version November 7, 2016).
   Available online at:

https://www.greateratlantic.fisheries.noaa.gov/protected/section7/guidance/consultation/i ndex.html. Accessed June 2018.

- National Oceanic and Atmospheric Administration, National Marine Fisheries Service. 2012. An Overview of Protected Species in the Gulf of Mexico. Available online at: http://sero.nmfs.noaa.gov/protected\_resources/outreach\_and\_education/documents/protected\_species\_gom.pdf. Accessed July 2017.
- National Oceanic and Atmospheric Administration, National Marine Fisheries Service. 2009. Amendment 1 to the Consolidated Atlantic Highly Migratory Species Fishery Management Plan: Essential Fish Habitat. Available online at: http://www.nmfs.noaa.gov/sfa/hms/documents/fmp/am1/feis/feis\_amendment\_total.pdf. Accessed December 2016.
- National Oceanic and Atmospheric Administration, National Marine Fisheries Service. 2008. Vessel Strike Avoidance Measures and Reporting for Mariners. National Marine Fisheries Service, Southeast Regional Office, St. Petersburg Florida. Revised February 2008. Available online at:

http://sero.nmfs.noaa.gov/protected\_resources/section\_7/guidance\_docs/documents/copy \_of\_vessel\_strike\_avoidance\_february\_2008.pdf. Accessed January 2016.

- National Oceanic and Atmospheric Administration, National Marine Fisheries Service. 2006. Final Consolidated Atlantic Highly Migratory Species Fishery Management Plan. Available online at: http://www.nmfs.noaa.gov/sfa/hms/documents/fmp/consolidated/total.pdf. Accessed
- National Park Service. 2017. State of the Park Report for Palo Alto Battlefield National Historical Park. Available online at: https://www.nps.gov/stateoftheparks/paal/naturalresources/vegetation.cfm. Accessed May 2018.
- National Wild and Scenic Rivers System. 2017. Explore Designated Rivers. Available online at: https://www.rivers.gov/map.php. Accessed July 2017.
- Natural Resources Conservation Service. 2016. Official Soil Series Descriptions. Available online at: https://soilseries.sc.egov.usda.gov/osdname.aspx. Accessed September 2016.
- Natural Resources Conservation Service. 2013. Web Soil Survey. Available online at: http://websoilsurvey.sc.egov.usda.gov/App/HomePage.htm. Accessed September 2016.
- Natural Resources Conservation Service. 1993. Soil Survey Manual. Soil Conservation Service. U.S. Department of Agriculture Handbook 18. Washington, DC.
- The Nature Conservancy. 2018. Reconnecting the Bahia Grande. Available online at: https://www.nature.org/ourinitiatives/regions/northamerica/unitedstates/texas/bahiagrande.xml. Accessed May 2018.
- NatureServe. 2016. NatureServe Explorer. Available online at: http://explorer.natureserve.org/. Accessed November 2016.
- Nexstar Broadcasting, Inc. 2015. Centurion Terminals Breaks Ground on Processing and Storage Facility at Port of Brownsville. Available online at: http://www.rgvproud.com/news/local-news/centurion-terminals-breaks-ground-onprocessing-and-storage-facility-at-port-of-brownsville/232513205. Accessed July 2017.

- Oil and Gas Journal. 2017. U.S. Gulf Coast Crude Terminals Expanding to Meet Permian Growth. Available online at: http://www.ogj.com/articles/print/volume-115/issue-3/transportation/us-gulf-coast-crude-terminals-expanding-to-meet-permian-growth.html. Accessed July 2017.
- Owen, Donald E. 2008. Geology of the Chenier Plain of Cameron Parish, southwestern Louisiana. The Geological Society of America, Filed Guide 14. Available online at: http://fieldguides.gsapubs.org/content/14/27.full.pdf+html.
- Padre Elite Team Blog. 2016. City of SPI 2016 Beach Re-nourishment Project. Available online at: https://padreeliteteam.wordpress.com/2016/12/05/city-of-spi-2016-beach-renourishment-project/. Accessed July 2017.
- Page, William R., D. Paco VanSistine, and Kenzie J. Turner. 2005. Preliminary geologic map of southernmost Texas, United States, and parts of Tamaulipas and Nuevo Leon, Mexico: U.S. Geological Survey Open-File Report 2005-1409, Denver, Colorado. Available online at: http://pubs.usgs.gov/of/2005/1409/pdf/OFR1409Map.pdf. Accessed February 2017.
- Patterson, J.W. 2012. Evaluation of New Obstruction Lighting Techniques to Reduce Avian Fatalities Technical Note: DOT/GAA/TC-TN12/9.
- Peters, Gary. 2015. Into the light: How marine life is affected by artificial light in harbours. Available online at: <u>https://www.ship-technology.com/features/featureinto-the-light-marine-life-affected-by-artificial-light-in-harbours-4615259/</u>. Accessed July 2018.
- Pollinator Health Task Force. 2015. National Strategy to Promote the Health of Honey Bees and Other Pollinators. Available online at: https://obamawhitehouse.archives.gov/sites/default/files/microsites/ostp/Pollinator%20He alth%20Strategy%202015.pdf. Accessed July 2018.
- Poole, Jackie M., Jason R. Singhurst, and William R. Carr. 2010. A List of Rare Plants of Texas. December 2010 Edition. Available online at: https://tpwd.texas.gov/publications/pwdpubs/media/pwd\_rp\_w7000\_1142.pdf. Accessed July 2017.
- Popper, A.N., M.C. Hastings. 2009. The Effects of Anthropogenic Sources of Sound on Fishes. Journal of Fish Biology 75:455-489. Available online at: http://www.wsdot.wa.gov/NR/rdonlyres/ 0B027B4A-F9FF-4C88-8DE0-39B165E4CD94/61427/BA\_AnthroSoundonFish.pdf. Accessed February 2017.
- Port of Brownsville. 2013. Port of Brownsville Presentation for the South Texas Manufacturers Association. August 2013. Available online at: http://www.stmatx.org/meetings/20130827/STMA-Presentation-Port-of-Brownsville.pdf. Accessed June 2015.
- Port of Brownsville. 2017a. Gulf Shrimp Season Under Way. Available online at: http://www.portofbrownsville.com/gulf-shrimp-season-under-way/. Accessed July 2018.
- Port of Brownsville. 2017b. 2017 Directory. Available online at: http://www.portofbrownsville.com/wpcontent/uploads/2017/06/POB\_2017DIRECTORY\_web.pdf. Accessed April 2018.

- Port of Brownsville. 2015. End of Year Cargo Statistics Reports 2014. Provided by Deborah Duke, Director of Administrative Services, Port of Brownsville, to K. Welder. June 18, 2015.
- Prewitt, E. R. 1974. Preliminary Archeological Investigations in the Rio Grande Delta of Texas. Bulletin of the Texas Archeological Society 45:55-65.
- Professional Service Industries, Inc. 2015. Geotechnical Investigation Report: Texas LNG FEED Project. PSI Project No. 01286-1252.
- Railroad Commission of Texas. 2016. Public GIS Viewer. http://wwwgisp.rrc.texas.gov/GISViewer2/. Accessed September 2016.
- Railway Age. 2015. First U.S. Mexico rail bridge in more than a century is now operational. http://www.railwayage.com/index.php/trade-shows/first-us-mexico-rail-bridge-in-more-than-a-century-now-operational.html. Accessed July 2017.
- RPS Austin. 2017. Sampling and Analysis Report Pre-dredge Environmental Testing Conducted during 1Q 2017. REIN-16-0006.
- Ruple, D.L. 1993. Shoreline Erosion Losses. Proceedings of the 59th Meeting of the Coastal Engineering research Board, 16-18 November 1993 Point Clear, Alabama. Available online at: http://bigfoot.wes.army.mil/5914.html
- Stadlar, J.H. and D.P. Woodbury. 2009. Assessing the Effects to Fishes from Pile Driving: Application of new hydroacoustic criteria. Inter-noise 2009. August 23-26, 2009, Ottawa, Canada.
- Stevenson, D.A., and R. P. McCulloh. 2001. Earthquakes in Louisiana. Louisiana Geological Survey Public Information Series No. 7.
- Source and Strategies Inc. 2015. Office of the Governor. Economic Development and Tourism. Texas Hotel Performance Report: Second Quarter 2015. Available online at: http://www.sourcestrategies.org/texas/reports/TXDT0215.pdf. Accessed February 2017.
- Spaceflight Insider. 2016. Work on SpaceX's Boca Chica Launch Site Continues. Available online at: http://www.spaceflightinsider.com/organizations/space-exploration-technologies/work-spacexs-boca-chica-launch-site-continues/. Accessed July 2017.
- Stanyard, William F., Larissa A. Thomas, and Larry McKee. 2016. Cultural Resources Revised Report: Phase I Survey and Supplemental Investigations at 41CF8.
- Subsea World News. 2019. Aqueos Back South Texas-Tuxpan Gas Pipeline Ops. Available online at: https://subseaworldnews.com/2019/01/02/aqueos-backs-south-texas-tuxpan-gas-pipeline-ops/. Accessed March 2019.
- Tehler, Anders. 2011. Roccella, the Sonoran species reviewed. Stockholm, Sweden.
- Tenaska, Inc. 2018. Tenaska Brownsville Generating Station. Available online at: http://www.tenaskabrownsville.com/qa/. Accessed April 2018.
- Texas A&M Agrilife Extension. 2017a. The Breeding Bird Atlas, Peregrine Falcon. Available online at: <u>https://txtbba.tamu.edu/species-accounts/peregrine-falcon/</u>. Accessed July 2017.

- Texas A&M Agrilife Extension. 2017b. The Breeding Bird Atlas, White-faced Ibis. Available online at: https://txtbba.tamu.edu/species-accounts/white-faced-ibis/. Accessed July 2017.
- Texas A&M Agrilife Extension. 2017c. The Breeding Bird Atlas, White-tailed Hawk. Available online at: https://txtbba.tamu.edu/species-accounts/white-tailed-hawk/. Accessed July 2017.
- Texas Almanac. 2015. Nonpetroleum Minerals. Available online at: http://texasalmanac.com/topics/business/nonpetroleum-minerals. Accessed April 2015.
- Texas Coastal Management Program. 2014. Texas Coastal Management Program Biennial Report 2013-2014. Available online at: http://www.glo.texas.gov/coast/coastalmanagement/forms/files/CMP-Biennial-Report-2014.pdf. Accessed November 2016.
- Texas Commission on Environmental Quality. 2017. Letter dated March 6, 2017 to Colonel Zetterstrom of the U.S. Army Corps of Engineers regarding the 2017 USACE Nationwide Permits Reissuance from David W. Galindo of the Texas Commission on Environmental Quality.
- Texas Commission on Environmental Quality. 2014. 2014 Texas Integrated Report. Available online at: https://www.tceq.texas.gov/waterquality/assessment/14twqi/14txir. Accessed September 2016.
- Texas Commission on Environmental Quality (TCEQ). 2010. Chapter 307, Texas Surface Water Quality Standards. §307.1 – 307.10. Available online at: https://www.tceq.texas.gov/assets/public/waterquality/standards/TSWQS2010/TSWQS20 10\_rule.pdf. Accessed September 2016
- Texas Department of State Health Services. 2014. Texas Hospital List, 2013. Available online at: http://dshs.state.tx.us/chs/hosp/hosp2.aspx. Accessed March 2015.
- Texas Department of Transportation. 2019. Project Tracker. Available online at: https://www.txdot.gov/inside-txdot/projects/project-tracker.html. Accessed March 2019.
- Texas Department of Transportation. 2017. 2017 District Traffic Web Viewer. Available online at: http://txdot.maps.arcgis.com/apps/webappviewer/index.html?id=06fea0307dda42c19761 94bf5a98b3a1. Accessed February 2019.
- Texas Department of Transportation. 2011. Access Management Manual. Available online at: http://onlinemanuals.txdot.gov/txdotmanuals/acm/acm.pdf. Accessed July 2017.
- Texas Department of Transportation. 2009. Draft Environmental Assessment Re-Evaluation FM 511 from US 77/US83 to SH48 and the Port of Brownsville. Available online at: https://drive.google.com/file/d/0B1RnqRLFkRdVOXp1WnF0VFRuVVk/view. Accessed July 2017.
- Texas Department of Water Resources. 1983. Laguna Madre Estuary: A Study of the Influence of Freshwater Inflows LP-182. Available online at: http://www.twdb.texas.gov/publications/reports/limited\_printing/doc/LP182.pdf. Accessed February 2017.

- Texas Education Agency. 2017. General Information. Available online at: http://tea.texas.gov/Texas\_Schools/General\_Information/. Accessed February 2017.
- Texas General Land Office. 2015. Texas Coastal Sediments Geodatabase. Available online at: http://gisweb.glo.texas.gov/txsed/index.html. Accessed September 2016.
- Texas Historical Commission. 2017. Palmito Ranch Battlefield National Historic Landmark. Available online at: http://www.thc.texas.gov/preserve/projects-and-programs/militarysites/palmito-ranch-battlefield-national-historic-landmark. Accessed July 2017.
- Texas Invasive Plant and Pest Council. 2011. Invasive Database. *Pterois volitans*. Lionfish, Red Lionfish. Available online at: http://www.texasinvasives.org/animal\_database/detail.php?symbol=14. Accessed February 2017.
- Texas Natural Diversity Database. 2015. Wildlife Diversity Program of Texas Parks and Wildlife Department. Austin, Texas. Accessed January 2015.
- Texas Parks and Wildlife Department. 2018. Texas Natural Regions. Available online at: https://tpwd.texas.gov/education/resources/texas-junior-naturalists/regions. Accessed October 2018.
- Texas Parks and Wildlife Department. 2017a. TPWD Seagrass Viewer. Available online at: http://tpwd.maps.arcgis.com/apps/webappviewer/index.html?id=af7ff35381144b97b38fe 553f2e7b562. Accessed July 2017.
- Texas Parks and Wildlife Department. 2017b. Shrimp Regulations and Restrictions. Available online at: http://tpwd.texas.gov/regulations/outdoor-annual/fishing/shellfish-regulations/shrimp-regulations. Accessed July 2017.
- Texas Parks and Wildlife Department. 2017c. Reddish Egret. Available online at: https://tpwd.texas.gov/huntwild/wild/species/reddishegret/. Accessed July 2017.
- Texas Parks and Wildlife Department. 2017d. Texas Horned Lizard. Available online at: https://tpwd.texas.gov/huntwild/wild/species/thlizard/. Accessed July 2017.
- Texas Parks and Wildlife Department. 2017e. Texas Tortoise. Available online at: https://tpwd.texas.gov/huntwild/wild/species/txtort/. Accessed July 2017.
- Texas Parks and Wildlife Department. 2017f. South Bay Paddling Trail. Available online at: http://tpwd.texas.gov/fishboat/boat/paddlingtrails/coastal/south\_bay/. Accessed July 2017.
- Texas Parks and Wildlife Department. 2017g. Port Isabel Lighthouse State Historic Site. Available online at: http://tpwd.texas.gov/state-parks/port-isabel-lighthouse. Accessed July 2017.
- Texas Parks and Wildlife Department. 2017h. Ocelot. Available online at: https://tpwd.texas.gov/publications/pwdpubs/media/pwd\_bk\_w7000\_0013\_ocelot.pdf. Accessed July 2017.
- Texas Parks and Wildlife Department. 2017i. Jaguarundi. Available online at: https://tpwd.texas.gov/publications/pwdpubs/media/pwd\_bk\_w7000\_0013\_jaguarundi.pd f. Accessed July 2017.

- Texas Parks and Wildlife Department. 2016a. Texas Monarch and Native Pollinator Conservation Plan. Available online at: https://tpwd.texas.gov/publications/pwdpubs/media/pwd\_rp\_w7000\_2070.pdf. Accessed July 2018.
- Texas Parks and Wildlife Department. 2016b. Management Recommendations for Native Insect Pollinators in Texas. Available online at: http://tpwd.texas.gov/publications/pwdpubs/media/pwd\_bk\_w7000\_1813.pdf. Accessed July 2017.
- Texas Parks and Wildlife Department. 2015a. Texas GEMS South Bay Coastal Preserve. Available online at: http://tpwd.texas.gov/landwater/water/conservation/txgems/southbay/index.phtml. Accessed February 2017.
- Texas Parks and Wildlife Department. 2015b. Rare, Threatened and Endangered Species of Texas by County. Available online at: http://tpwd.texas.gov/gis/rtest/. Accessed November 2015.
- Texas Parks and Wildlife Department. 2015c. Letter dated May 5 from R. Hooten (Habitat Assessment Biologist, Texas Parks and Wildlife Department) to D. Glessner (Permitting General Manager, Texas LNG).
- Texas Parks and Wildlife Department. 2014. 2014-2015 Texas Commercial Fishing Guide. Available online at: http://tpwd.texas.gov/publications/pwdpubs/media/pwd\_bk\_v3400\_0074.pdf. Accessed April 2015.
- Texas Parks and Wildlife Department. 2013. Ecological Mapping Systems of Texas: GIS data by Ecoregion: West Gulf Coastal Plain. Updated February 2013. Available online at: https://tpwd.texas.gov/education/hunter-education/online-course/wildlife-conservation/texas-ecoregions. Accessed February 2018.
- Texas Parks and Wildlife Department. 2012. Texas Tortoise Best Management Practices. Available online at: https://tpwd.texas.gov/huntwild/wildlife\_diversity/habitat\_assessment/media/texas\_t ortoise\_bmps.pdf. Accessed July 2017.
- Texas Parks and Wildlife Department. 2010. Texas Vegetation Classification Project: Interpretive Booklet of Phase 3. Available online at: http://www.cerc.usgs.gov/morap/Assets/UploadedFiles/Projects/Texas\_Ecological\_Syste ms\_Classification/PHase\_3\_Interpretive\_Booklet.pdf. Accessed February 2018.
- Texas Parks and Wildlife Department. 2002. Executive Summary. The Texas Shrimp Fishery. A report to the Governor and the 77<sup>th</sup> Legislature of Texas. Available online at: http://tpwd.texas.gov/publications/pwdpubs/media/pwd\_rp\_v3400\_857.pdf. Accessed February 2017.
- Texas State Historical Association. 2017. Bahia Grande. Available online at: https://tshaonline.org/handbook/online/articles/rrb01. Accessed July 2017.

- Texas State Historical Association. 2010. Handbook of Texas Online. Brazos Island State Scenic Park. Available online at: https://tshaonline.org/handbook/online/articles/gkb10. Accessed November 2016.
- Texas Water Development Board. 2016a. Historical Water Use Estimates. Available online at: http://www.twdb.texas.gov/waterplanning/waterusesurvey/estimates/index.asp. Accessed November 2016.
- Texas Water Development Board. 2016b. Water Data Interactive. Available online at: http://www2.twdb.texas.gov/apps/waterdatainteractive/groundwaterdataviewer. Accessed September 2016.
- Texas Water Development Board. 2016c. 2017 State Water Plan. Available online at: http://www.twdb.texas.gov/waterplanning/swp/2017/index.asp. Accessed November 2016.
- Texas Water Development Board. 1990. Evaluation of Ground-water Resources in the Lower Rio Grande Valley, Texas. Available online at: https://www.twdb.texas.gov/publications/reports/numbered\_reports/doc/R316/R316.pdf. Accessed February 2017.
- Transmission Hub. 2018. South Texas Electric Cooperative seeks approval of 138-kV line in Texas to connect wind project. Available online at: https://www.transmissionhub.com/articles/2018/07/south-electric-cooperative-seeksapproval-of-138-kv-line-in-texas-to-connect-wind-project.html. Accessed February 2019.
- Tunnel, K.W., and Judd, F.W. 2002, The Laguna Madre of Texas and Tamaulipas: Corpus-Christi, Texas, Texas A&M University Press, 372 p.
- URS. 2016. Seismic and Tsunami Hazard Evaluations for the Texas LNG FEED Project in Brownsville, Texas.
- USA Cops. 2016. Cameron County. Available online at: http://www.usacops.com/tx/cameron.html. Accessed January 2016.
- U.S. Army Corps of Engineers. 2015a. Department of the Army Regional and Programmatic General Permit. Permit No. SWG 2002-02904. Available online at: http://www.swg.usace.army.mil/Portals/26/docs/regulatory/GPs/2015% 20Pier% 20GP.pdf . Accessed November 2016.
- U.S. Army Corps of Engineers. 2015b. USACE Galveston District awards \$6.9 million contract to dredge Brownsville Ship Channel, Port Isabel Channel. Available online at: http://www.swg.usace.army.mil/Media/News-Releases/Article/606508/usace-galveston-district-awards-69-million-contract-to-dredge-brownsville-ship/. Accessed May 2015.
- U.S. Army Corps of Engineers. 2015c. USACE Galveston District to Begin Beach Renourishment Project at South Padre Island. Available online at: http://www.swg.usace.army.mil/Media/News-Releases/Article/622215/usace-galvestondistrict-to-begin-beach-renourishment-project-at-south-padre-is/. Accessed July 2017.
- U.S. Army Corps of Engineers. 2014. Brazos Island Harbor, Texas Channel Improvement Project. Final Integrated Feasibility Report-Environmental Assessment. Available

online at: http://www.swg.usace.army.mil/Portals/26/docs/BIH/Feasibility.pdf. Accessed September 2016.

- U.S. Army Corps of Engineers. 2010. Regional Supplement to the Corps of Engineers Wetlands Delineation Manual: Atlantic and Gulf Coastal Plain Region. Version 2.0. U.S. Army Engineers Research and Development Center, Vicksburg, MS.
- U.S. Census Bureau. 2016. American Fact Finder. Available online at: https://factfinder.census.gov/faces/nav/jsf/pages/download\_center.xhtml. Accessed February, 2017.
- U.S. Census Bureau. 2015a. QuickFacts. Available online at: http://www.census.gov/quickfacts/table/PST045215/00. Accessed September 2016.
- U.S. Census Bureau. 2015b. 2010-2014 American Community Survey 5-Year Estimates. http://factfinder.census.gov/faces/nav/jsf/pages/community\_facts.xhtml. Accessed September 2016.
- U.S. Census Bureau. 2010. Labor Force Statistics. Available online at: http://www.census.gov/people/laborforce/about/acs\_employ.html. Accessed September 2016.
- U.S. Department of Agriculture. 2017. Noxious Weeds State. Available online at: https://plants.usda.gov/java/AdvancedSearchServlet?statefips=US48&fed\_nox\_status\_in d=with&dsp\_statefips=on&dsp\_fed\_nox\_status\_ind=on&Synonyms=all&viewby=scina me. Accessed February 2017.
- U.S. Department of Energy. 2018. Long Term Applications Received by DOE/FE to Export Domestically Produced LNG from the Lower-48 States (as of September 20, 2018). Available online at: https://www.energy.gov/sites/prod/files/2018/09/f56/Summary%20of%20LNG%20Expor t%20Applications.pdf. Accessed October 2018.
- U.S. Department of the Interior. 2015. Consultation No. 02ETCC00-2015-F-002 with Texas Department of Transportation Environmental Affairs Division. Available online at: https://www.fws.gov/southwest/es/Documents/R2ES/BO\_TxDOT\_SH100\_CameronCnty \_2015.pdf. Accessed July 2017.
- U.S. Department of Transportation. 2017. America's Byways. Available online at: https://www.fhwa.dot.gov/byways/byways. Accessed July 2017.
- U.S. Environmental Protection Agency and U.S. Army Corps of Engineers. 2017. Brazos Island Harbor, Texas Maintenance and New Work Ocean Dredged Material Disposal Sites Site Management Plan. Available online at: https://www.epa.gov/sites/production/files/2017-06/documents/2017\_brazos\_island\_harbor\_odmds\_smmp\_maintenance\_and\_new\_work. pdf. Accessed October 2018.
- U.S. Environmental Protection Agency. 2016a. NEPAssist. Available online at: https://www.epa.gov/nepa/nepassist. Accessed September 2016.
- U.S. Environmental Protection Agency. 2016b. Sole Source Aquifers. Available online at: https://epa.maps.arcgis.com/apps/webappviewer/index.html?id=9ebb047ba3ec41ada1877 155fe31356b. Accessed September 2016.

- U.S. Environmental Protection Agency. 2015. Overview of the Drinking Water Sole Source Aquifer Program. Available online at: https://www.epa.gov/dwssa/overview-drinking-water-sole-source-aquifer-program#What\_Is\_SSA. Accessed September 2016.
- U.S. Environmental Protection Agency. 2013. Cultural Resources Assessment (CRA) Tenaska Brownsville Generating Station – Transmission Interconnect Line. Tenaska Brownsville Partners, LLC. Cameron County, Texas. https://archive.epa.gov/region6/6pd/air/pd-r/ghg/web/pdf/tenaska-brownsville-cultural-121913-part3.pdf. Accessed February 2017.
- U.S. Environmental Protection Agency. 2011. Environmental Justice Frequently Asked Questions. Available online at: https://compliancegov.zendesk.com/hc/enus/ sections/202370188. Accessed September 2018.
- U.S. Environmental Protection Agency. 1974. Information on Levels of Environmental Noise Requisite to Protect Public Health and Welfare with an Adequate Margin of Safety. Office of Noise Abatement and Control. March 1974.
- U.S. Environmental Protection Agency. 1971. Noise from Construction Equipment and Operations, Building Equipment, and Home Appliances. Office of Noise Abatement and Control. December 1971.
- U.S. Fish and Wildlife Service. 2018a. Flyways. Available online at: https://www.fws.gov/birds/management/flyways.php. Accessed August 2018.
- U.S. Fish and Wildlife Service. 2018b. Information for Planning and Consultation. Available online at: https://ecos.fws.gov/ipac/. Accessed August 2018.
- U.S. Fish and Wildlife Service. 2016. Communication Tower Siting, Construction, Operation, and Decommissioning Recommendations. Available online at: https://www.fws.gov/midwest/endangered/section7/telecomguidance.html. Accessed July 2017.
- U.S. Fish and Wildlife Service. 2015a. Laguna Atascosa National Wildlife Refuge: Bahia Grande Unit. Available online at: https://www.fws.gov/refuge/laguna/about/bahia\_grande\_unit.html. Accessed November 2016.
- U.S. Fish and Wildlife Service. 2015b. Lower Rio Grande Valley National Wildlife Refuge. Available online at: https://www.fws.gov/refuge/Lower\_Rio\_Grande\_Valley/. Accessed July 2017.
- U.S. Fish and Wildlife Service. 2015c. Personal communication, Texas LNG Site Visit with FWS, NPS, TPWD, FERC, and Natural Resources Group, LLC. Brownsville, Texas. September 16, 2015.
- U.S Fish and Wildlife Service. 2010a. Laguna Atascosa National Wildlife Refuge Comprehensive Conservation Plan 2010. Available online at: https://catalog.data.gov/dataset/laguna-atascosa-national-wildlife-refuge-comprehensiveconservation-plan. Accessed July 2017.
- U.S. Fish and Wildlife Service. 2010b. Draft Ocelot (*Leopardus pardalis*) Recovery Plan, First Revision. U.S. Fish and Wildlife Service, Southwest Region, Albuquerque, New

Mexico. Available online at:

https://www.fws.gov/southwest/es/Documents/R2ES/Draft\_Ocelot\_Recovery\_Plan-First\_Revision.pdf. Accessed December 2015.

- U.S. Fish and Wildlife Service. 2008. Birds of Conservation Concern. Available online at: https://www.fws.gov/migratorybirds/pdf/grants/BirdsofConservationConcern2008.pdf. Accessed February 2017.
- U.S. Fish and Wildlife Service. 2002. Colonial-Nesting Waterbirds. A Glorious and Gregarious Group. Available online at: https://www.fws.gov/uploadedFiles/waterbird-fact-sheet.pdf. Accessed February 2017.
- U.S. Fish and Wildlife Service. 1997. Final Lower Rio Grande Valley and Santa Ana National Wildlife Refuges Comprehensive Conservation Plan.
- U.S. Geologic Survey. 2018a. Earthquake Hazards Program, Quaternary Fault and Fold Database of the United States. Available online at: https://earthquake.usgs.gov/hazards/qfaults/. Accessed August 2018.
- U.S. Geological Survey. 2018b. Magnetic Anomaly Maps and Data for North America. Available online at: https://mrdata.usgs.gov/magnetic/map-us.html#home. Accessed August 2018.
- U.S. Geological Survey. 2017. U.S. Volcanoes and Current Activity Alerts. Available online at: https://volcanoes.usgs.gov/index.html. Accessed Aug 2018.
- U.S. Geological Survey. 2015. 2010-2011 Minerals Yearbook: Texas (Advance Release). Available online at: http://minerals.usgs.gov/minerals/pubs/state/2010\_11/myb2-2010\_11-tx.pdf. Accessed September 2016.
- U.S. Geological Survey. 2014a. Active Mines and Mineral Plants in the US. Available online at: http://mrdata.usgs.gov/mineplant/. Accessed September 2016.
- U.S. Geological Survey. 2009. Regional Assessment of Tsunami Potential in the Gulf of Mexico. Available online at: http://nws.weather.gov/nthmp/documents/GoM-Final01regionalAssessment.pdf. Accessed June 2016.
- U.S. Geological Survey. 2000. A Tapestry of Time and Terrain Pamphlet to accompany Geologic Investigations Series I–2720. Available online at: https://pubs.usgs.gov/imap/i2720/.
- U.S. Geological Survey. 1996. Groundwater Atlas of the United States: Oklahoma and Texas. Hydrologic Investigations Atlas 730-E. Paul D. Ryder. Reston, Virginia.
- U.S. Geological Survey. 1993. Quaternary Geologic Map of Monterrey 4 Degrees x 6 Degrees Quadrangle, United States: IMAP 1420 (NG-14). Available online at: http://pubs.er.usgs.gov/publication/i1420(NG14). Accessed February 2017.
- U.S. Geological Survey. 2017. Texas Geologic Map data. Available online at: http://mrdata.usgs.gov/geology/state/state.php?state=TX. Accessed October 2017.
- U.S. Global Change Research Program. 2014. *Climate Change Impacts in the United States: Third National Climate Assessment*. U.S. Global Change Research Program, Washington, DC.

- U.S. Global Change Research Program. 2016. *The Impacts of Climate Change on Human Health in the United States: A Scientific Assessment, Executive Summary*. U.S. Global Change Research Program, Washington, DC.
- U.S. Global Change Research Program. 2017. *Climate Science Special Report: Fourth National Climate Assessment, Volume I.* U.S. Global Change Research Program, Washington, DC.
- U.S. Global Change Research Program. 2018. *Climate Science Special Report: Fourth National Climate Assessment, Volume II.* U.S. Global Change Research Program, Washington, DC.
- The University of Texas Rio Grande Valley. 2018. Boca Chica Beach: STARGATE Technology Center. Available online at: http://www.utrgv.edu/umc/news/building-ourfuture/stargate/index.htm. Accessed May 2018.
- The University of Texas Rio Grande Valley. 2017. STARGATE Who We Are Now. Available online at: http://www.utrgv.edu/stargate/. Accessed July 2017.
- Whale and Dolphin Conservation Society. 2004. Oceans of Noise 2004 A WDCS Science Report.
- Williams, Sandy. Big River Steel Chooses Brownsville for Next Mill. Steel Market Update, April 25, 2018. Available online at: https://bigriversteel.com/wpcontent/uploads/2018/04/Big-River-Steel-Chooses-Brownsville-for-Next-Mill-Steel-Market-Update.pdf. Accessed February 2019.
- Wind Power Engineering and Development. 2016. ACCONIA's San Roman Wind Farm begins commercial operation in South Texas. Available online at: https://www.windpowerengineering.com/business-news-projects/accionas-san-romanwind-farm-begins-commercial-operation-south-texas/. Accessed February 2018.
- World Maritime News. 2015. Port of Brownsville Opens New Marine Cargo Dock. Available online at: http://worldmaritimenews.com/archives/168714/port-of-brownsville-opens-new-marine-cargo-dock/. Accessed July 2017.
- World Meteorological Organization. 2010. Guidelines for Converting between Various Wind Averaging Periods in Tropical Cyclone Conditions. Available online at: https://www.wmo.int/pages/prog/www/tcp/documents/WMO\_TD\_1555\_en.pdf. Accessed August 2018.

**APPENDIX J** 

LIST OF PREPARERS

#### FEDERAL ENERGY REGULATORY COMMISSION

# Monib, Kareem – Project Manager, Project Description, Alternatives, Land Use, **Socioeconomics, Cumulative Impacts** M.S., Chemical Engineering, 2000, Pennsylvania State University B.S., Chemical Engineering, 1998, University of Delaware Allen, Christine – Resource Specialist, Water Resources, Wetlands, Fisheries, Vegetation, Wildlife, Special Status Species B.S., Marine Biology, 2005, University of North Carolina, Wilmington BS, Civil Engineering, 2010, University of Maryland M.A., History, 1980, University of California at Santa Barbara

#### Dague, Brady, PE – Reliability and Safety

#### Friedman, Paul – Resource Specialist, Cultural Resources

B.A., Anthropology and History, 1976, University of California at Santa Barbara

#### **Glaze, James – Resource Specialist, Geology**

B.S., Geology, 1975, California Lutheran University

#### Kusy, Steven – Liquefied Natural Gas (LNG) Reliability and Safety

B.E., Stevens Institute of Technology, 2009, Hoboken, NJ

#### Peng, Andrew – Reliability and Safety

B.C.E., Civil Engineering, 2014, University of Delaware

#### Tomasi, Eric – Cumulative Air Quality and Noise

B.S., Aerospace Engineering, 1994, Boston University

#### Warn, Kenneth – Resource Specialist, Air Quality and Noise

M.P.P., Environmental Policy, 2005, George Washington University

M.S., Chemical Engineering, 1995, Lehigh University

B.S., Chemical Engineering, 1992, Colorado School of Mines

# **U.S. DEPARTMENT OF ENERGY / OFFICE OF FOSSIL ENERGY**

Moorman, Kyle

## **U.S. ARMY CORPS OF ENGINEERS**

Sloan, Denise L.

U.S. COAST GUARD

## **U.S. ENVIRONMENTAL PROTECTION AGENCY, REGION 6**

### **U.S. FISH AND WILDLIFE SERVICE**

**Clements**, Pat

Perez, Christopher

## NATIONAL PARK SERVICE

Garza, Rolando

Meyer, Mark

Spier, Mark

Stanley, Randy

# U.S. DEPARTMENT OF TRANSPORTATION, PIPELINE AND HAZARDOUS MATERIALS SAFETY ADMINISTRATION

Battams, Ahuva

White, Sentho

# U.S. DEPARTMENT OF TRANSPORTATION, FEDERAL AVIATION ADMINISTRATION

# NATIONAL OCEANIC AND ATMOSPHERIC ADMINISTRATION – NATIONAL MARINE FISHERIES SERVICE

#### PERENNIAL ENVIRONMENTAL SERVICES, LLC

# Butler, Amy – Project Manager, Project Description, Water Resources, Wetlands, Fisheries, Vegetation, Wildlife, and Cumulative

M.S., Natural Resource Sciences, 2011, University of Nebraska - Lincoln

B.S., Natural Resource Sciences, 2008, Washington State University

# Yoo, Leslie – Deputy Project Manager, Threatened and Endangered Species, Alternatives, Land Use, Recreation, and Visual Resources

M.S., Zoology, 2001, Oklahoma State University

B.A., Biology, 1995, Randolph-Macon Woman's College

### Cochran, Megan - Resource Specialist, Geology, Soils, and Socioeconomics

B.S., Environmental Studies, 2013, Texas A&M University

#### Peyton, Abigail – Resource Specialist, Cultural Resources

M.A., Archaeology, 2005, Texas State University

B.A., Anthropology, 2001, Baylor University

#### **POWER ENGINEERS, INC.**

#### Corio, Louis A. - Resource Specialist, Air Quality

M.S., Meteorology, 1983, Rutgers University - Cook College

B.S., Meteorology, 1980, University of Maryland

#### Guerrero, Priscilla A. – Resource Specialist, Air Quality

Ph.D., Civil and Environmental Engineering, 2013, University of Texas

M.S., Environmental and Water Resources Engineering, 2009, University of Texas

#### B.S. Metallurgical and Materials Engineering, 2007, University of Texas

### **SLR INTERNATIONAL CORPORATION**

## Morrill, Laurie – Resource Specialist, Noise

M.S., Environmental Studies, 2011, University of Melbourne

B.A., Physics, 2001, Reed College

## Jones, David M. – Resource Specialist, Noise

B.S., Mechanical Engineering, 1996, Rice University

# Ronald R. Spillman, P.E.

B.A., Biology, 1977, University of Texas

B.S., Engineering Science, 1979, University of Texas

APPENDIX K

INDEX

#### **Appendix K Index**

Access road, 2-8, 4-34, 4-107

- Advisory Council on Historic Properties (ACHP), xii, ES-10, ES-18, 1-25, 4-176, 4-182, 4-183, 5-416
- Air emissions, 3-3, 3-15, 4-183, 4-189, 4-197, 4-202, 4-203, 4-207, 4-208, 4-209, 4-211, 4-375, 4-376, 4-378, 4-382, 4-383, 4-405
- Air Quality Control Region (AQCR), xii, 4-184, 4-187, 4-195
- Alternatives, i, ii, v, vi, viii, ES-17, 1-13, 3-2, 3-4, 3-8, 3-11, 3-15, 5-423
- American Petroleum Institute (API), *xii*, 2-8, 2-21, 4-23, 4-245, 4-252, 4-253, 4-256, 4-257, 4-258, 4-260, 4-262, 4-269, 4-294, 4-299, 5-439, 5-445
- American Society of Civil Engineers (ASCE), xii, 4-230, 4-262, 4-268, 4-270, 4-271, 4-272, 4-271, 4-273, 4-274, 4-275
- American Society of Mechanical Engineers (ASME), xii, 4-252, 4-253, 4-299, 5-444
- Annova LNG, x, ES-3, ES-8, ES-14, ES-15, ES-16, ES-18, 1-13, 3-7, 4-9, 4-87, 4-113, 4-209, 4-215, 4-226, 4-286, 4-306, 4-310, 4-311, 4-317, 4-321, 4-322, 4-331, 4-332, 4-338, 4-339, 4-341, 4-343, 4-347, 4-348, 4-349, 4-350, 4-351, 4-352, 4-353, 4-354, 4-355, 4-356, 4-358, 4-360, 4-361, 4-363, 4-364, 4-365, 4-366, 4-367, 4-368, 4-369, 4-371, 4-373, 4-374, 4-375, 4-376, 4-377, 4-378, 4-379, 4-381, 4-382, 4-386, 4-387, 4-391, 4-392, 4-394, 4-396, 4-397, 4-398, 4-401, 4-402, 4-403, 5-412, 5-420, 5-421, 5-422, 5-423

Bald and Golden Eagle Protection Act (BGEPA), xii, 1-10, 4-54

Ballast water, ES-5, 4-25, 4-26, 4-27, 4-67, 4-75, 4-76, 4-85, 4-340, 4-350, 5-408

Battlefield, *viii*, *ix*, *ES*-15, *ES*-17, 1-12, 1-14, 4-113, 4-114, 4-119, 4-120, 4-126, 4-127, 4-128, 4-129, 4-130, 4-131, 4-132, 4-133, 4-134, 4-135, 4-136, 4-137, 4-138, 4-167, 4-178, 4-181, 4v214, 4-315, 4-330, 4-333, 4-343, 4-353, 4-356, 4-364, 4-365, 4-366, 4-370, 4-374, 4-387, 4v388, 4-398, 5-422, 5-423

Best management practices, 4-41, 4-49, 4-101, 4-335, 4-340, 4-347, 4-360

Biological Assessment (BA), *xii*, 1-10, 1-24, 4-87, 4-88, 4-94, 4-105, 4-351, 4-352, 4-353, 4-355, 4-356, 4-357, 4-358, 4-360, 5-412

Black-spotted newt, 4-100

Black-striped snake, 4-98

Blue whale, 4-91

Boiling liquid vapor explosion (BLEVE), *xii*, 4-247

Bryde's whale, 4-91, 4-103, 4-352

Captain of the Port (COTP), xiii, 1-6, 4-237, 4-238, 4-239, 4-242, 4-243

Clean Air Act (CAA), xii, 1-11, 1-26, 4-187, 4-189, 4-191, 4-195, 4-206

Clean Water Act (CWA), *xiii*, 1-7, 1-11, 1-15, 1-19, 1-20, 1-22, 1-25, 2-18, 4-17, 4-21, 4-31, 4-37, 4-41, 4-78, 4-341, 4-342, 4-357

Climate change, 1-14, 4-383, 4-384

- Coastal Management Program (CMP), 1-26
- Coastal Zone Management Act (CZMA), xiii, 1-5, 1-21, 1-26
- Commercial fisheries, 1-13, 4-172, 4-173, 4-372
- Compensatory Mitigation Plan, ES-5, 5-408
- Construction emissions, 4-194, 4-200, 4-202, 4-375, 4-377, 4-378
- Construction noise, 4-217, 4-386, 4-387
- Contamination, 1-13, 2-17, 2-18, 4-6, 4-8, 4-14, 4-28, 4-80, 4-337, 5-406, 5-407
- Cooling water, ES-5, 4-27, 4-75, 4-77, 4-84, 4-85, 4-298, 4-340, 4-349, 4-350, 5-408, 5-411, 5-443
- Council on Environmental Quality (CEQ), xii, 1-5, 1-17, 4-173, 4-305, 4-307, 4-404
- Critical habitat, ES-8, 1-10, 1-24, 4-87, 4-88, 4-89, 4-93, 4-357, 5-412
- Department of Homeland Security (DHS), xiii, 4-245, 4-274, 4-276
- Dolphins, ES-9, 2-8, 2-22, 2-25, 4-19, 4-22, 4-23, 4-36, 4-40, 4-69, 4-104, 4-105, 4-218, 4-361, 5-413
- Earthquake, xvi, xviii, 4-268, 4-269, 4-270, 4-271, 4-272, 4-302, 5-448
- Eastern black rail, 4-90
- Emergency response, 2-31, 4-166, 4-248, 4-254, 4-278, 4-279, 4-280, 4-286, 4-287, 4-289, 4-290, 4-294, 4-295, 4-299, 5-433, 5-434, 5-439, 5-440, 5-444
- Emergency Response Plan (ERP), xiii, 4-243, 4-286, 4-287, 4-288, 4-290, 5-433, 5-434
- Emergency shutdown (ESD), xiii, 2-3, 4-250, 4-251, 4-254, 4-260, 4-294, 4-295, 5-439, 5-440
- Employment, 4-160, 4-161, 4-162, 4-163, 4-170, 4-367, 4-373
- Endangered Species Act (ESA), *xiii*, 1-5, 1-9, 1-10, 1-21, 1-22, 1-24, 4-54, 4-55, 4-57, 4-81, 4-86, 4-87, 4-88, 4-94, 4-103, 4-104, 4-351, 4-352, 4-353, 4-358, 4-360, 5-412, 5-429
- Entrainment, ES-7, 2-9, 4-74, 4-77, 4-80, 4-84, 4-347, 4-349, 5-411
- Environmental Construction Plan (ECP), *xiii*, 2-15, 2-16, 2-17, 4-18, 4-37, 4-40, 4-48, 4-49, 4-53, 4-54, 4-74, 4-102, 4-112, 4-306, 4-337, 4-338, 4-340, 5-405, 5-406, 5-407, 5-408, 5-409, 5-410
- Environmental inspector, xiii, 2-15, 2-16
- Environmental justice, *iv*, 4-173, 4-306, 4-372
- Essential Fish Habitat: EFH, *xiii*, ES-4, ES-7, 1-3, 1-10,1-24, 1-25, 4-64, 4-80, 4-81, 4-82, 4-83, 4-84, 4-85, 4-86, 4-347, 4-348, 4-349, 5-411
- Executive Order, 1-6, 2-17, 4-55, 4-173, 4-236
- Federal Aviation Administration (FAA), *xiii*, *ES-1*, *ES-13*, *1-4*, *1-9*, *1-23*, *4-60*, *4-98*, *4-121*, *4-122*, *4-280*, *4-281*, *4-282*, *4-284*, *4-288*, *4-289*, *4-304*, *4-329*, *4-346*, *5-405*, *5-420*, *5-432*, *5-433*

Federal Emergency Management Agency (FEMA), xiv, 4-275, 4-276

Federal Register, xiv, ES-3, 1-16

Fin whale, 4-91

- Fire department, 4-287
- Flaring, *ii*, *ix*, *x*, 3-15, 4-131, 4-132, 4-137, 4-138, 4-141, 4-142, 4-145, 4-146, 4-149, 4-150, 4-153, 4-154, 4-157, 4-158, 4-206, 4-226, 4-227, 4-347, 4-403

Flooding, 1-15, 4-3, 4-268, 4-342, 4-343, 4-384

Floodplain, 4-2, 4-3, 4-90, 4-275

Fossil fuel, 3-3, 4-170, 4-184, 4-384

Free Trade Agreement (FTA), *xiv*, 1-5, 1-6, 1-22, 3-1, 3-3, 3-4, 3-5, 3-6, 3-7, 3-8, 4-318

- Fugitive dust, ES-11, 4-7, 4-184, 4-197, 4-198, 4-199, 4-200, 4-201, 4-202, 4-205, 4-375, 4-376, 4-377, 5-416
- Fugitive emissions, 4-184, 4-206, 4-377

Garcia Pasture Site, ES-10, ES-19, 4-177, 4-178, 4-179, 4-180, 4-181, 4-373, 5-416

Geologic hazards, 4-3, 4-335

Geotechnical, 4-2, 4-3, 4-14, 4-20, 4-264, 4-265, 4-266, 4-267, 4-271

Global Warming Potential (GWP), xiv, 4-184, 4-194

Green sea turtle, 4-92

- Greenhouse gases (GHG), *xiv*, *ES-16*, *4-184*, *4-189*, *4-190*, *4-191*, *4-193*, *4-194*, *4-199*, *4-202*, *4-203*, *4-204*, *4-205*, *4-207*, *4-208*, *4-306*, *4-316*, *4-377*, *4-384*, *4-385*, *4-386*, *5-417*
- Gulf of Mexico, *xiv*, 2-25, 2-28, 2-29, 3-10, 3-14, 3-15, 4-1, 4-12, 4-16, 4-25, 4-54, 4-63, 4-67, 4-75, 4-82, 4-91, 4-96, 4-103, 4-104, 4-105, 4-119, 4-120, 4-168, 4-170, 4-172, 4-176, 4-185, 4-240, 4-269, 4-272, 4-276, 4-322, 4-352, 4-372, 4-385

Hawksbill sea turtle, 4-92

Hazard and Operability Review (HAZOP), xiv, 4-251

Hazardous air polluntants (HAPs), 4-184, 4-191, 4-193, 4-194, 4-203, 4-204, 4-205, 4-211, 4-377

Hazardous waste, 4-6

Historic properties, 1-25, 4-176, 4-177, 4-180, 4-181, 4-183, 4-374

Historic properties, 1-25

Hospitals, 4-165, 4-213, 4-271

Housing, iv, vi, 4-164, 4-174, 4-368

Hurricanes, 4-16, 4-185, 4-264, 4-269, 4-273, 4-275, 4-335, 4-384

Hydrogen sulfide (H<sub>2</sub>S), *xiv*, 2-5, 4-186, 4-248, 4-249

Hydrostatic testing, 2-8, 2-21, 2-22, 4-23

Impingement, 4-349

- Intergovernmental Panel on Climate Change, 4-385
- Internal combustion engines, 4-193, 4-194, 4-198, 4-206, 4-217
- International Maritime Organization (IMO), xiv, 4-235, 4-236
- Intrastate, ES-3, 1-15, 1-17, 1-19, 1-20, 2-3, 4-187, 4-284, 4-318, 4-320, 4-322
- Invasive species, 4-7, 4-48, 5-409
- Jaguarundi, ES-18, 3-10, 3-14, 3-15, 4-91, 4-353, 4-354, 4-355
- Kemp's ridley sea turtle, 4-92
- Leatherback sea turtle, 4-92
- Letter of Determination (LOD), xv, ES-13, 1-8, 4-228, 4-233, 4-268, 4-273, 4-274, 4-303, 5-419
- Letter of Recommendation (LOR), *xv*, *1-6*, *1-22*, *4-169*, *4-170*, *4-238*, *4-239*, *4-242*, *4-243*, *4-304*, *5-415*, *5-416*, *5-419*
- LNG carrier, ES-2, ES-5, ES-8, ES-13, 1-15, 2-1, 2-8, 2-9, 2-10, 2-12, 2-17, 2-18, 2-22, 2-25, 2-29, 2-31, 4-17, 4-18, 4-22, 4-23, 4-25, 4-26, 4-27, 4-28, 4-36, 4-67, 4-69, 4-70, 4-75, 4-77, 4-78, 4-79, 4-84, 4-85, 4-94, 4-103, 4-104, 4-105, 4-107, 4-111, 4-112, 4-118, 4-119, 4-121, 4-169, 4-199, 4-205, 4-207, 4-208, 4-209, 4-218, 4-222, 4-226, 4-230, 4-233, 4-234, 4-235, 4-236, 4-237, 4-239, 4-240, 4-243, 4-244, 4-249, 4-281, 4-282, 4-290, 4-304, 4-317, 4-338, 4-340, 4-350, 4-352, 4-363, 4-364, 4-378, 5-408, 5-412, 5-419, 5-434
- Loggerhead sea turtle, 4-93
- Lower flammable limit (LFL), 4-260, 4-296, 5-441
- Low-income, 4-173, 4-174, 4-175, 4-176, 4-372, 4-373, 5-416
- Marine Mammal Protection Act (MMPA), xv, 1-10, 4-86, 4-102, 4-105, 5-412, 5-430
- Marine mammals, ES-8, ES-9, 1-10, 4-52, 4-69, 4-71, 4-74, 4-94, 4-102, 4-105, 4-349, 4-361, 4-396, 5-412, 5-413, 5-430
- Maritime Transportation Security Act (MTSA), xv, 1-6, 4-236, 4-243
- Mean sea level, 3-9, 4-79, 4-272, 4-289, 5-432
- Migratory Bird Treaty Act (MBTA), xv, 1-10, 1-22, 4-54, 4-55
- Minority, 1-14, 4-173, 4-174, 4-175, 4-176, 4-372, 4-373, 5-416
- Mixed refrigerant, xv, 2-3, 2-7, 4-222, 4-249
- National Ambient Air Quality Standards (NAAQS), *xv*, *ES-16*, *4-185*, *4-186*, *4-187*, *4-188*, *4-195*, *4-196*, *4-209*, *4-210*, *4-211*, *4-375*, *4-378*, *4-379*, *4-382*, *4-383*, *5-417*, *5-422*, *5-423*
- National Emission Standards for Hazardous Air Pollutants (NESHAP), xvi, 1-11, 4-189, 4-193, 4-194, 4-197, 4-206
- National Environmental Policy Act of 1969 (NEPA), xvi, ES-1, ES-12, 1-1, 1-4, 1-5, 1-7, 1-8, 1v12, 1-17, 1-24, 1-25, 3-1, 4-81, 4-173, 4-228, 4-277, 4-303, 4-304, 5-419, 5-423
- National Fire Protection Association (NFPA), *xvi*, *1-8*, *2-8*, *2-17*, *2-21*, *2-31*, *4-230*, *4-231*, *4-232*, *4-247*, *4-249*, *4-250*, *4-252*, *4-253*, *4-254*, *4-255*, *4-256*, *4-257*, *4-258*, *4-259*, *4-260*, *4-261*,

- 4-262, 4-263, 4-264, 4-265, 4-268, 4-270, 4-271, 4-274, 4-277, 4-279, 4-293, 4-295, 4-297, 4-298, 4-301, 5-438, 5-440, 5-442, 5-443, 5-446
- National Historic Preservation Act (NHPA), *xvi*, 1-5, 1-21, 1-23, 1-24, 1-25, 4-176, 4-177, 4-182, 4-374
- National Marine Fisheries Service (NMFS), xvi, ES-1, 1-4, 1-10, 1-22
- National Oceanic and Atmospheric Administration (NOAA), xvi, ES-1, 1-4
- National Park Service (NPS), xvi, ES-1, ES-15, 1-4, 1-12, 4-113, 4-114, 4-122, 4-126, 4-176, 4-178, 4-179, 4-181, 4-183, 4-214, 4-330, 4-362, 4-365, 4-366, 4-370, 4-374, 5-405, 5-422, 5-430
- National Pollutant Discharge Elimination System (NPDES), xvi, 1-11, 1-23, 1-25, 2-12, 4-18, 4-28, 4-78, 4-338, 5-407
- National Register of Historic Places (NRHP), xvi, ES-10, ES-18, 1-25, 4-176, 4-178, 4-180, 4-181, 4-182, 5-416
- National Wildlife Refuge (NWR), *xvi, ES-6, ES-9, ES-10, ES-17, ES-18, 4-53, 4-60, 4-61, 4-62, 4-90, 4-116, 4-117, 4-120, 4-121, 4-124, 4-127, 4-159, 4-171, 4-172, 4-214, 4-215, 4-223, 4-330, 4-345, 4-353, 4-354, 4-357, 4-363, 4-365, 4-366, 4-372, 4-387, 4-388, 4-389, 4-391, 4-392, 4-394, 4-398, 4-399, 4-402, 4-404, 5-410, 5-413, 5-414, 5-423*
- Natural Gas Act (NGA), xvi, ES-1, 2, 12, 1-1, 1-3, 1-5, 1-15, 1-17, 1-21, 1-22, 1-26, 3-3, 4-166, 4-229, 4-287, 4-303, 5-419
- Natural Resources Conservation Service (NRCS), *xvi*, 2-18, 4-4, 4-5, 4-6, 4-7, 4-48, 4-49, 4-63, 5-409
- NAVD 88, 2-18, 2-28, 4-7, 4-334
- New Source Performance Standards (NSPS), xvi, 1-11, 4-189, 4-191, 4-192, 4-206
- New Source Review, xvi, ES-11, 1-26, 4-189
- Noise Sensitive Area (NSA), *viii, x, xvi, 4-171, 4-213, 4-214, 4-215, 4-216, 4-219, 4-220, 4-222, 4-223, 4-224, 4-226, 4-307, 4-387, 4-388, 4-391, 4-392, 4-393, 4-394, 4-395, 4-398, 4-402, 4-403, 5-418, 5-431*
- Non-jurisdictional, ES-3, 1-3, 1-17, 1-19, 2-3, 2-14, 3-15, 4-34, 4-36, 4-47, 4-110, 4-111, 4-112, 4-284, 4-316, 4-318, 4-319, 4-320, 4-321, 4-333, 4-334, 4-335, 4-336, 4-341, 4-346, 4-353, 4-356, 4-357, 4-363, 4-364, 4-365, 4-372, 4-375, 4-378, 4-386

Northern aplomado falcon, ES-8, 1-15, 4-51, 4-87, 4-89, 4-356, 4-358, 5-412

- Northern cat-eyed snake, 4-98
- Notice of Availability (NOA), xi, ES-3, 1-16, 1-17
- Notice of Intent (NOI), xvi, ES-3, 1-12
- Ocelot, ES-8, ES-14, ES-18, 3-10, 3-14, 3-15, 4-52, 4-61, 4-87, 4-91, 4-353, 4-354, 4-355, 5-412, 5-421

- Office of Energy Projects (OEP), xvi, 2-16, 4-9, 4-50, 4-74, 4-94, 4-102, 4-105, 4-168, 4-183, 4-221, 4-289, 4-300, 4-301, 4-303, 5-425, 5-426, 5-428, 5-429, 5-430, 5-431, 5-432, 5-446, 5-448
- Operating basis earthquake (OBE), xvi, 4-270, 4-271
- Operational noise, ES-17, 4-117, 4-217, 4-219, 4-222, 4-227, 4-386, 4-397, 4-402, 4-404, 5-423
- Peregrine Falcon, 4-56, 4-95
- pH, ES-5, 4-26, 4-27, 4-29, 4-75, 4-79, 4-266, 4-341, 5-408, 5-411
- Pipeline and Hazardous Materials Safety Administration (PHMSA), *xvii*, *ES*-1, 13, 1-4, 1-8, 2-17, 4-232, 4-233, 4-268, 4-278, 4-279, 4-280, 4-288, 4-303, 5-419, 5-432
- Placement Area 5A (PA 5A), *xvii*, 2-12, 2-14, 2-26, 4-2, 4-4, 4-5, 4-6, 4-8, 4-9, 4-11, 4-21, 4-22, 4-34, 4-42, 4-45, 4-67, 4-89, 4-107, 4-111, 4-112, 4-120, 4-177, 4-334, 5-406, 5-407
- Pollinator, ES-6, 4-63, 4-344, 4-345
- Potential to emit (PTE), 4-190
- Powered emergency release couplings, 4-235
- Prevention of Significant Deterioration (PSD), *vii*, *xvii*, 1-11, 1-26, 4-189, 4-190, 4-191, 4-204, 4-205, 4-206, 4-208, 4-209, 4-307, 4-379, 5-417
- Public comment session, ES-3, 4, 1-16
- Public scoping, *ES-3*, *1-13*, *4-373*
- Railroad Commission of Texas (RRC), *xvii*, 1-11, 1-19, 1-26, 2-31, 4-3, 4-21, 4-24, 4-31, 4-112, 4-284
- Red-crowned parrot, 4-90
- Reddish egret, 4-56, 4-96
- Residences, ES-10, ES-12, ES-17, 3-1, 3-9, 3-10, 3-15, 4-159, 4-175, 4-176, 4-213, 4-214, 4-362, 4-365, 4-386, 4-387, 5-414, 5-418, 5-424
- Rio Grande LNG, *x*, *ES*-3, *ES*-8, *ES*-14, *ES*-15, *ES*-16, *ES*-18, 1-13, 3-6, 3-15, 4-9, 4-87, 4-113, 4-209, 4-226, 4-284, 4-286, 4-306, 4-308, 4-310, 4-317, 4-319, 4-320, 4-321, 4-331, 4-334, 4-335, 4-336, 4-338, 4-339, 4-341, 4-343, 4-347, 4-348, 4-349, 4-350, 4-351, 4-352, 4-353, 4-354, 4-355, 4-356, 4-358, 4-360, 4-361, 4-363, 4-364, 4-365, 4-366, 4-367, 4-368, 4-369, 4-370, 4-371, 4-373, 4-374, 4-375, 4-376, 4-377, 4-378, 4-379, 4-381, 4-382, 4-386, 4-387, 4-391, 4-392, 4-394, 4-395, 4-396, 4-397, 4-398, 4-401, 4-402, 4-403, 5-412, 5-420, 5-421, 5-422, 5-423

Safe shutdown earthquake (SSE), xviii, 4-270, 4-271

Salinity, *ES-5*, 2-18, 4-6, 4-8, 4-14, 4-16, 4-26, 4-32, 4-45, 4-75, 4-90, 4-341, 5-406, 5-408, 5-411 Schools, 4-165, 4-213, 4-240, 4-271, 4-368, 4-373

Secretary of the Commission (Secretary), 4-9, 4-15, 4-50, 4-59, 4-74, 4-102, 4-105, 4-159, 4-168, 4-183, 4-221, 4-224, 4-288, 4-289, 4-301, 5-424, 5-425, 5-426, 5-427, 5-428, 5-429, 5-430, 5-431, 5-432, 5-447

Security zone, 2-31, 4-371

Sei whale, 4-91

Sheep frog, 4-100

- Ship traffic, ES-9, ES-10, 1-14, 4-32, 4-74, 4-84, 4-85, 4-117, 4-121, 4-169, 4-173, 4-267, 4-288, 4-340, 4-349, 4-352, 4-360, 4-362, 4-371, 5-414, 5-431
- Sound pressure, 4-69, 4-70, 4-71, 4-104, 4-212, 4-220, 4-222, 4-286, 4-347, 4-349, 4-359, 4-361, 4-396
- South Texas ambrosia, ES-8, 4-93, 5-411
- South Texas siren, 4-100
- SpaceX, ES-13, 1-9, 1-15, 4-242, 4-281, 4-282, 4-284, 4-289, 4-300, 4-304, 4-315, 4-329, 4-333, 4-341, 4-353, 4-355, 4-356, 4-357, 4-386, 5-420, 5-433, 5-445
- Species of concern, 4-55, 4-355
- Sperm whale, 4-91
- Spill Prevenation and Response (SPAR), xvii, 2-17, 4-8, 4-14, 4-30, 4-53, 4-80, 4-102, 4-337, 4-338, 4-340, 5-406, 5-407
- Spill Prevention, Control and Countermeasures (SPCC), *xvii*, 2-17, 4-8, 4-9, 4-15, 4-30, 4-31, 4-53, 4-80, 4-337, 5-406, 5-407, 5-429
- State Historic Preservation Office (SHPO), xvii, 1-24, 4-176, 4-182, 4-183, 5-430
- State Implementation Plan (SIP), xvii, 1-11, 4-187, 4-195
- State-listed species, ES-9, 4-58, 4-88, 4-95, 4-101, 5-413
- Stormwater, ES-2, 2-1, 2-12, 2-18, 4-7, 4-17, 4-18, 4-27, 4-28, 4-29, 4-67, 4-78, 4-255, 4-338, 4-339, 4-340, 4-343, 5-407
- Tax revenue, 1-14
- Temporary workspace, 1-1, 2-12, 2-17, 2-18, 2-28, 4-8, 4-40, 4-52, 4-63, 4-102, 4-107, 4-336, 4-341, 4-344
- Texas ayenia, ES-8, 4-93, 5-412
- Texas Commission on Environmental Quality (TCEQ), *xviii*, 1-11, 1-26, 4-15, 4-16, 4-17, 4-20, 4-22, 4-64, 4-185, 4-186, 4-188, 4-189, 4-192, 4-194, 4-196, 4-206, 4-209, 4-379
- Texas Department of Transportation (TXDOT), *xviii*, 1-21, 4-166, 4-167, 4-168, 4-202, 4-321, 4-324, 4-325
- Texas horned lizard, 4-51, 4-99
- Texas indigo snake, 4-51, 4-99
- Texas Parks and Wildlife Department (TPWD), *xviii*, 2-16, 4-42, 4-43, 4-45, 4-49, 4-50, 4-51, 4-54, 4-58, 4-59, 4-62, 4-63, 4-64, 4-66, 4-77, 4-95, 4-96, 4-97, 4-99, 4-101, 4-102, 4-117, 4-118, 4-171, 4-354, 4-355, 5-409, 5-413, 5-429, 5-430

Texas tortoise, 4-52, 4-99, 4-101

Total suspended solids (TSS), xviii, 4-20, 4-22, 4-23, 4-68, 4-82

Tribes, ES-3, 18, 1-12, 1-16, 4-176, 4-177, 4-179, 4-180, 4-183, 5-416, 5-430

- U.S. Army Corps of Engineers (COE), viii, xiii, ES-1, ES-5, 1-4, 1-7, 1-11, 1-12, 1-25, 2-25, 2-26, 2-28, 3-9, 3-12, 4-9, 4-11, 4-12, 4-16, 4-17, 4-18, 4-20, 4-21, 4-22, 4-27, 4-31, 4-32, 4-36, 4-37, 4-38, 4-40, 4-42, 4-52, 4-69, 4-76, 4-79, 4-85, 4-111, 4-112, 4-113, 4-159, 4-168, 4-176, 4-177, 4-178, 4-183, 4-276, 4-328, 4-329, 4-330, 4-335, 4-338, 4-342, 4-359, 5-405, 5-406, 5-407, 5-408, 5-430
- U.S. Coast Guard (Coast Guard), v, xiii, ES-1, ES-13, ES-18, 1-4, 1-6, 1-7, 1-8, 1-22, 2-17, 2-25, 2-29, 2-31, 3-9, 4-26, 4-76, 4-119, 4-169, 4-170, 4-207, 4-208, 4-227, 4-228, 4-229, 4-233, 4-234, 4-235, 4-236, 4-237, 4-238, 4-239, 4-240, 4-242, 4-243, 4-244, 4-245, 4-255, 4-267, 4-268, 4-280, 4-281, 4-287, 4-290, 4-301, 4-304, 4-338, 4-340, 4-350, 4-371, 5-405, 5-415, 5-416, 5-419, 5-433, 5-446
- U.S. Department of Defense (DOD), xiii, 1-16, 1-26, 4-229
- U.S. Department of Energy (DOE), *xiii*, *ES*-1, *ES*-2, *ES*-17, 1-3, 1-4, 1-5, 1-6, 1-15, 1-16, 3-1, 3-3, 3-8, 4-229, 4-274, 4-281, 4-318, 5-405, 5-423
- U.S. Department of Transportation (DOT), *iv*, *xiii*, *ES*-13, 1-4, 1-8, 1-9, 2-8, 2-17, 3-9, 4-40, 4-121, 4-227, 4-228, 4-229, 4-230, 4-231, 4-232, 4-233, 4-245, 4-253, 4-254, 4-255, 4-256, 4-258, 4-265, 4-268, 4-270, 4-273, 4-274, 4-277, 4-278, 4-279, 4-280, 4-281, 4-284, 4-285, 4-286, 4-288, 4-303, 4-304, 4-325, 5-405, 5-419, 5-431, 5-432
- U.S. Environmental Protection Act (EPA), xiii, ES-1, ES-3, ES-16, 1-4, 1-11, 1-12, 1-17, 1-25, 1-26, 4-6, 4-12, 4-13, 4-16, 4-18, 4-20, 4-24, 4-31, 4-74, 4-120, 4-173, 4-174, 4-175, 4-176, 4-177, 4-185, 4-186, 4-187, 4-188, 4-189, 4-190, 4-192, 4-193, 4-194, 4-195, 4-196, 4-199, 4-201, 4-204, 4-207, 4-209, 4-210, 4-213, 4-220, 4-277, 4-285, 4-307, 4-372, 4-375, 4-376, 4-377, 4-385, 4-386, 5-417
- U.S. Fish and Wildlife Service (FWS), xiv, ES-1, ES-6, ES-8, ES-15, ES-18, 1-4, 1-9, 1-10, 1-12, 1-24, 3-1, 3-10, 3-14, 3-15, 4-37, 4-48, 4-54, 4-55, 4-56, 4-57, 4-58, 4-59, 4-60, 4-61, 4-62, 4-67, 4-68, 4-86, 4-87, 4-88, 4-89, 4-90, 4-91, 4-94, 4-95, 4-98, 4-114, 4-116, 4-117, 4-120, 4-176, 4-342, 4-345, 4-346, 4-351, 4-353, 4-354, 4-355, 4-356, 4-357, 5-405, 5-410, 5-412, 5-413, 5-422, 5-429
- U.S. Geological Society (USGS), xviii, 3-1, 4-1, 4-2, 4-12, 4-32, 4-265, 4-269, 4-271, 4-272, 4-273, 4-276
- U.S. Global Change Research Program (USGCRP), 4-383
- Underwater noise, ES-7, 4-68, 4-71, 4-74, 4-78, 4-104, 4-221, 4-359, 4-360, 4-361, 4-396, 4-397, 5-411, 5-429
- Valley Crossing Pipeline (VCP), xviii, 1-17, 1-19, 4-284, 4-285, 4-319, 4-322, 4-334, 4-336, 4-343, 4-351, 4-353, 4-355, 4-356, 4-357, 4-358, 4-361, 4-363
- Vibration, 4-104, 4-221, 4-226, 4-227, 4-269, 4-387
- Visual resources, ES-4, ES-10, ES-15, ES-18, 1-3, 1-14, 3-2, 3-16, 4-121, 4-122, 4-124, 4-125, 4-126, 4-127, 4-159, 4-171, 4-306, 4-322, 4-364, 4-366, 4-372, 5-405, 5-414, 5-422, 5-424

Volatile Organic Compounds (VOCs), 4-184, 4-192

- Water quality, ES-5, ES-14, 1-11, 1-13, 1-25, 4-15, 4-17, 4-19, 4-21, 4-23, 4-24, 4-25, 4-26, 4-27, 4-28, 4-30, 4-31, 4-32, 4-75, 4-85, 4-112, 4-159, 4-175, 4-331, 4-338, 4-339, 4-340, 4-341, 4-342, 4-343, 4-344, 4-347, 4-348, 4-350, 4-359, 5-405, 5-407, 5-408, 5-420, 5-421
- Waterway Suitability Assessment (WSA), xviii, ES-13, 1-6, 1-22, 2-29, 4-237, 4-238, 4-239, 4-243, 4-304, 5-419

West Indian manatee, ES-8, 4-92, 4-94, 4-103, 4-104, 4-105, 4-351, 4-361, 5-412

Wetlands, ES-4, ES-5, ES-9, ES-18, ES-19, 1-3, 1-7, 1-15, 1-16, 1-20, 1-25, 2-17, 2-28, 3-1, 3-10, 3-14, 3-15, 4-4, 4-8, 4-18, 4-30, 4-31, 4-32, 4-34, 4-36, 4-37, 4-38, 4-40, 4-41, 4-42, 4-49, 4-51, 4-52, 4-53, 4-61, 4-82, 4-90, 4-96, 4-97, 4-99, 4-100, 4-106, 4-111, 4-306, 4-341, 4-342, 4-343, 4-357, 4-362, 4-385, 5-408, 5-413, 5-420, 5-424, 5-426

White-faced ibis, 4-96, 4-97

White-lipped frog, 4-100

White-tailed hawk, 4-51, 4-58, 4-97

Whooping crane, 4-90

Workforce, 1-14, 2-15, 4-160, 4-161, 4-162, 4-163, 4-164, 4-166, 4-167, 4-197, 4-283, 4-308, 4-366, 4-367, 4-368, 4-369, 5-415