APPENDIX T

VISUAL IMPACT ASSESSMENT FOR PIPELINE SEGMENTS
IN MONONGAHELA AND GEORGE WASHINGTON
NATIONAL FORESTS, AND NATIONAL PARK SERVICE LANDS,
INCLUDING THE APPALACHIAN NATIONAL SCENIC TRAIL
AND SENECA STATE FOREST



Atlantic Coast Pipeline

Visual Impact Assessment for Pipeline Segments in Monongahela and George Washington National Forests, and National Park Service Lands, including the Appalachian National Scenic Trail and Seneca State Forest

Prepared by:



May 2017

ATLANTIC COAST PIPELINE

VISUAL IMPACT ASSESSMENT FOR PIPELINE SEGMENTS IN MONONGAHELA AND GEORGE WASHINGTON NATIONAL FORESTS, AND NATIONAL PARK SERVICE LANDS, INCLUDING THE APPALACHIAN NATIONAL SCENIC TRAIL AND SENECA STATE FOREST

TABLE OF CONTENTS

1.0	INTE	RODUCTION	1			
	1.1	Overview				
	1.2	U.S. Forest Service Scenery Management System	2			
	1.3	National Park Service Visual Impact Framework				
2.0	MET	HODS	12			
	2.1	Seen Area Analysis and Identification of USFS Key Observation Points	12			
	2.2	NPS Key Observation Points	13			
	2.3	Field Surveys	21			
	2.4	Visual Analysis Types				
3.0	RESU	ULTS OF VISUAL ANALYSES	26			
	3.1	USFS Indicative Simulation	26			
	3.2	USFS Full Visual Simulations FOR THE GWNF and BRP (Proposed Action)	26			
	3.3	USFS Contingency Plan Simulations	44			
	3.4	ANST Full Visual Simulations	55			
	3.5	SSF Full Visual Simulations				
4.0	DISC	DISCUSSION OF POTENTIAL IMPACTS				
	4.1	George Washington National Forest and Blue Ridge Parkway	. 107			
	4.2	Monongahela National Forest	. 112			
	4.3	Visual Impacts of the ACP Contingency Plan	. 113			
	4.4	Appalachian National Scenic Trail and Seneca State Forest	. 114			
5.0	REFI	ERENCES	. 122			
LIST	OF TA	ABLES				
Table	2-1	Atlantic Coast Pipeline Key Observation Points (USFS)	18			
Table	2-2	Atlantic Coast Pipeline Key Observation Points (NPS)	21			
Table	2-3	Visual Analyses Conducted for KOPs Selected for Further Study	23			
Table	4-1	Summary of Scenic Integrity Objectives for KOPs in GWNF	. 108			
Table	4-2	Scenic Integrity Objectives crossed by ACP in GWNF				
Table	4-3	Summary of Scenic Classes crossed by ACP in MNF	. 112			
Table	4-4	Summary of Scenic Classes crossed by ACP in SSF	. 115			

LIST OF FIGURES

Figure 1-1: VIA Study Area for the ACP	3
Figure 1-2: Contingency Route	4
Figure 1-3: Scenic Integrity Objectives, GWNF	7
Figure 1-4: Scenic Classes, MNF	8
Figure 2-1: Seen Area Analysis and KOPs, GWNF (East)	15
Figure 2-2: Seen Area Analysis and KOPs, GWNF (West)	16
Figure 2-3: Seen Area Analysis and KOPs, MNF	17
Figure 2-4: Seen Area Analysis and KOPs for the Appalachian National Scenic Trail	19
Figure 2-5: Seen Area Analysis and KOPs for Seneca State Forest	
Figure 3-1: Baseline photography and Indicative Simulation, KOP 15	29
Figure 3-2: Full Simulation, KOP 34, Regrowth Following Construction	
Figure 3-3: Full Simulation, KOP 34, Regrowth 5 Years after Construction	
Figure 3-4: Full Simulation, KOP 34, Regrowth 15-20 Years after Construction	32
Figure 3-5: Full Simulation, KOP 35, Regrowth Following Construction	33
Figure 3-6: Full Simulation, KOP 35, Regrowth 5 Years after Construction	34
Figure 3-7: Full Simulation, KOP 35, Regrowth 15-20 Years after Construction	35
Figure 3-8: Full Simulation, KOP 38, Regrowth Following Construction	36
Figure 3-9: Full Simulation, KOP 38, Regrowth 5 Years after Construction	37
Figure 3-10: Full Simulation, KOP 38, Regrowth 15-20 Years after Construction	38
Figure 3-11: Full Simulation, KOP 39, Regrowth Following Construction	39
Figure 3-12: Full Simulation, KOP 39, Regrowth 5 Years after Construction	40
Figure 3-13: Full Simulation, KOP 39, Regrowth 15-20 Years after Construction	41
Figure 3-14: Full Simulation, KOP 39, Regrowth 15-20 Years after Construction with Vegeta	tive
Restoration	42
Figure 3-15: Full Simulation, KOP 40, Regrowth Following Construction	45
Figure 3-16: Full Simulation, KOP 40, Regrowth 5 Years after Construction	46
Figure 3-17: Full Simulation, KOP 40, Regrowth 15-20 Years after Construction	47
Figure 3-18: Full Simulation, KOP 40, Regrowth 15-20 Years after Construction, Permanent	
ROW Outlined	48
Figure 3-19: Full Simulation, KOP 34, Contingency Plan	49
Figure 3-20: Full Simulation, KOP 34, Contingency Plan, Permanent ROW Outlined	50
Figure 3-21: Full Simulation, KOP 40, Contingency Plan	51
Figure 3-22: Full Simulation, KOP 40, Contingency Plan, Permanent ROW Outlined	52
Figure 3-23: Full Simulation, KOP 65, Contingency Plan, Permanent ROW Outlined	53
Figure 3-24: Full Simulation, KOP ANST 02, Regrowth Following Construction	57
Figure 3-25: Full Simulation, KOP ANST 02, Regrowth Following Construction, Permanent	
ROW Outlined	
Figure 3-26: Full Simulation, KOP ANST 02, Regrowth 5 Years after Construction	59
Figure 3-27: Full Simulation, KOP ANST 02, Regrowth 15-20 Years after Construction	60
Figure 3-28: Full Simulation, KOP ANST 03, Regrowth Following Construction	61
Figure 3-29: Full Simulation, KOP ANST 03, Regrowth Following Construction, Permanent	
ROW Outlined	62
Figure 3-30: Full Simulation, KOP ANST 03, Regrowth 5 Years after Construction	63
Figure 3-31: Full Simulation KOP ANST 03 Regrowth 15-20 Years after Construction	64

Figure 3-32: Full Simulation, KOP ANST 04, Regrowth Following Construction
Figure 3-33: Full Simulation, KOP ANST 04, Regrowth Following Construction, Permanent
ROW Outlined
Figure 3-34: Full Simulation, KOP ANST 04, Regrowth 5 Years after Construction
Figure 3-35: Full Simulation, KOP ANST 04, Regrowth 15-20 Years after Construction 68
Figure 3-36: Full Simulation, KOP ANST 05, Regrowth Following Construction
Figure 3-37: Full Simulation, KOP ANST 05, Regrowth 5 Years after Construction
Figure 3-38: Full Simulation, KOP ANST 05, Regrowth 15-20 Years after Construction 71
Figure 3-39: Full Simulation, KOP ANST 06, Regrowth Following Construction
Figure 3-40: Full Simulation, KOP ANST 06, Regrowth 5 Years after Construction
Figure 3-41: Full Simulation, KOP ANST 06, Regrowth 15-20 Years after Construction 74
Figure 3-42: Full Simulation, KOP ANST 07, Regrowth Following Construction
Figure 3-43: Full Simulation, KOP ANST 07, Regrowth Following Construction, Permanent
ROW Outlined
Figure 3-44: Full Simulation, KOP ANST 07, Regrowth 5 Years after Construction
Figure 3-45: Full Simulation, KOP ANST 07, Regrowth 15-20 Years after Construction 81
Figure 3-46: Full Simulation, KOP ANST 08a, Regrowth Following Construction
Figure 3-47: Full Simulation, KOP ANST 08a, Regrowth 5 Years after Construction
Figure 3-48: Full Simulation, KOP ANST 08a, Regrowth 15-20 Years after Construction 84
Figure 3-49: Full Simulation, KOP ANST 08a, Regrowth 15-20 Years after Construction, with
Indicative Restoration
Figure 3-50: Full Simulation, KOP ANST 08b, Regrowth Following Construction
Figure 3-51: Full Simulation, KOP ANST 08b, Regrowth 5 Years after Construction
Figure 3-52: Full Simulation, KOP ANST 08b, Regrowth 15-20 Years after Construction 88
Figure 3-53: Full Simulation, KOP ANST 08b, Regrowth 15-20 Years after Construction, with
Indicative Restoration 89
Figure 3-54: Full Simulation, KOP SSF 01, Regrowth Following Construction
Figure 3-55: Full Simulation, KOP SSF 01, Regrowth 5 Years after Construction
Figure 3-56: Full Simulation, KOP SSF 01, Regrowth 15-20 Years after Construction
Figure 3-57: Full Simulation, KOP SSF 02, Regrowth Following Construction, Permanent ROW
Outlined
Figure 3-58: Full Simulation, KOP SSF 04, Regrowth Following Construction, Permanent ROW
Outlined
Figure 3-59: Full Simulation, KOP SSF 05, Regrowth Following Construction
Figure 3-60: Full Simulation, KOP SSF 05, Regrowth 5 Years after Construction
Figure 3-61: Full Simulation, KOP SSF 05, Regrowth 15-20 Years after Construction
Figure 3-62: Full Simulation, KOP SSF 06, Regrowth Following Construction
Figure 3-63: Full Simulation, KOP SSF 06, Regrowth 5 Years after Construction
Figure 3-64: Full Simulation, KOP SSF 06, Regrowth 15-20 Years after Construction 100
Figure 3-65: Full Simulation, KOP SSF 07, Regrowth Following Construction, Permanent ROW
Outlined
Figure 3-66: Full Simulation, KOP SSF 08, Regrowth Following Construction
Figure 3-67: Full Simulation, KOP SSF 08, Regrowth 5 Years after Construction
Figure 3-68: Full Simulation, KOP SSF 08, Regrowth 15-20 Years after Construction 105
Figure 4-1: Full Simulation, KOP 38, Regrowth 5 Years after Construction, 50-foot-wide
Permanent Right-of-Way
1 CHIIAHCH INPHEOI= WAY

APPENDICES

Appendix A Field Survey Photo Pages

Appendix B High-Resolution, Large-Format Full Visual Simulations

The full-size appendices to Visual Impact Assessment can be found on the FERC eLibrary site under FERC Accession No. 20170609-5196.

ACRONYMS

ACP Atlantic Coast Pipeline

ANST Appalachian National Scenic Trail
ATC Appalachian Trail Conservancy
Atlantic Atlantic Coast Pipeline, LLC

BRP Blue Ridge Parkway
DEM Digital Elevation Model

EIS environmental impact statement
FRV Fundamental Resource Value
GIS Geographic Information Systems
GWNF George Washington National Forest

HDD Hydraulic Directional Drill KOP Key Observation Point

LWCF Land and Water Conservation Fund MNF Monongahela National Forest

MP milepost

NPS National Park Service

ROW Right of Way

SIO Scenic Integrity Objective

SMS USFS Scenery Management System

SSF Seneca State Forest

USDA U.S. Department of Agriculture

U.S.C. United States CodeUSFS U.S. Forest Service

USGS United States Geological Survey

VIA Visual Impact Analysis

1.0 INTRODUCTION

1.1 **OVERVIEW**

Atlantic Coast Pipeline, LLC (Atlantic), conducted a visual impact assessment (VIA) to describe conditions and potential visual impacts for the segments of the proposed Atlantic Coast Pipeline (ACP) that would cross the Monongahela National Forest (MNF) in West Virginia and George Washington National Forest (GWNF) in Virginia. This VIA also describes conditions in and potential impacts to views associated with the Appalachian National Scenic Trail (ANST), which is located on both private lands and the GWNF at the ACP crossing location; the Blue Ridge Parkway (BRP), which is administered by the National Park Service (NPS); and Seneca State Forest (SSF) in West Virginia, which receives funding from the NPS-administered Land and Water Conservation Fund (LWCF), and is thus subject to NPS oversight related to potential visual impacts. This VIA was completed by staff from ERM (Atlantic's contractor), as well as staff from Truescape, Ltd, ERM's subcontractor responsible for preparing visual simulations to support the visual assessment. This report presents findings of field studies and desktop analyses.

1.1.1 Seen Area Analysis and VIA Study Area

At the initiation of the VIA project, Atlantic met with the U.S. Forest Service (USFS) to understand the content and analyses that the USFS required for their decision-making process regarding consideration of visual impacts resulting from the proposed action.

A USFS memorandum dated September 14, 2015, states that a "seen area" analysis should be completed, including all land up to 5 miles from the ACP centerline up to 5 miles beyond the National Forest proclamation boundary (USFS, 2015). The seen area analysis is a required first step in evaluating visual impacts for the USFS (see Section 2). This analysis requires the use of topographic data in a Geographic Information System (GIS) to determine areas that would be visible from a given feature (in this case the ACP proposed route). The seen area analysis assumes clear weather and absolutely no intervening vegetation or structures (i.e., a "cleared ground surface" analysis). In this sense, the seen area analysis represents a "worst-case" scenario that requires verification through on-the-ground observations of actual views with existing vegetation and other features not included in the seen area topographic mapping.

Consistent with the USFS memo, the study area for this VIA consists of a 5-mile buffer around the ACP's proposed centerline, as shown in Figure 1-1. Unless otherwise specified, the analyses in this VIA reflect the proposed route filed with FERC on July 18, 2016. The seen area analysis is discussed in more detail in Section 2.1.

1.1.2 Proposed Action

The ACP would cross approximately 5.2 miles of USFS-owned land within the MNF, 15.9 miles of USFS-owned land within the GWNF, and 4.8 miles of land subject to NPS oversight within the SSF. The landscape within the study area is generally characterized by mountainous terrain, largely covered by dense deciduous and evergreen forests. West of the Greenbrier River (within the MNF), the ACP corridor crosses the Appalachian Plateau

physiographic region, an area characterized by relatively flat ridgetops at approximately 4,400 to 4,800 feet above sea level, incised by stream and river valleys with elevations as low as 2,300 feet. East of the Greenbrier River (within the eastern MNF and western GWNF), the corridor is within the Valley and Ridge region. This area is characterized by narrow ridges running northeast-southwest, with maximum elevations between 3,200 and 3,800 feet, interspersed with broad stream and river valleys, often with elevations below 2,000 feet.

East of Staunton (within the GWNF Glenwood-Pedlar Ranger District), the corridor traverses through the Blue Ridge region, which reaches heights of approximately 3,500 feet along the BRP and ANST. River and stream valleys are often cleared and used for agriculture or livestock grazing, and also serve as north-south transportation routes.

The MNF and GWNF would be crossed by the AP-1 Mainline, which would consist of a 42-inch outside diameter pipeline. In non-agricultural areas, the AP-1 Mainline would require a nominal 125-foot wide construction right-of-way and a nominal 50-foot wide permanent right-of-way that would be converted from forest to herbaceous groundcover on USFS lands.

1.1.3 Contingency Analysis

Under the Proposed Action, the ACP corridor would cross underneath the Blue Ridge Mountains (including the BRP and ANST) using a Hydraulic Directional Drill (HDD) method, from approximately milepost (MP) 157.9 to 158.8. The entry and exit points for the HDD would be located on private land within the GWNF proclamation boundary, and the actual crossing would be several hundred feet beneath the BRP and ANST. Atlantic expects the HDD to be successful, however it has also developed a contingency plan for crossing the BRP and ANST. Under the contingency plan, the ACP corridor would cross underneath the BRP and ANST, the surrounding USFS and NPS lands, and a small amount of surrounding private land using a Direct Pipeline Drill directional bore process. Under the contingency plan, the remainder of the ACP corridor on private lands beyond the Direct Pipeline Drill would consist of typical trenched pipeline construction on both sides of the Blue Ridge. Figure 1-2 shows the contingency route.

1.2 U.S. FOREST SERVICE SCENERY MANAGEMENT SYSTEM

The information in this VIA, and particularly the evaluation of visual impacts in Section 4.0, is intended to be consistent with the USFS' Scenery Management System (SMS). The SMS is a "system for the inventory and analysis of the aesthetic values of National Forest lands" (U.S. Department of Agriculture [USDA], 1995), and is described in Agriculture Handbook 701, Landscape Aesthetics - A Handbook for Scenery Management. The SMS establishes a method for measuring the scenic value of lands in National Forests, according to the opinions of various types of viewers and USFS professionals and forest managers. It takes into account a wide variety of existing and desired landscape characteristics, such as (but not limited to) slope; vegetative cover type, pattern, height and distribution; soils; geology; and the "edge effect" where different landscape elements meet. This section describes the major concepts of the SMS relevant to the VIA, and also provides the SMS ratings for the portions of the MNF and GWNF potentially affected by the ACP.

Figure 1-1: VIA Study Area for the ACP

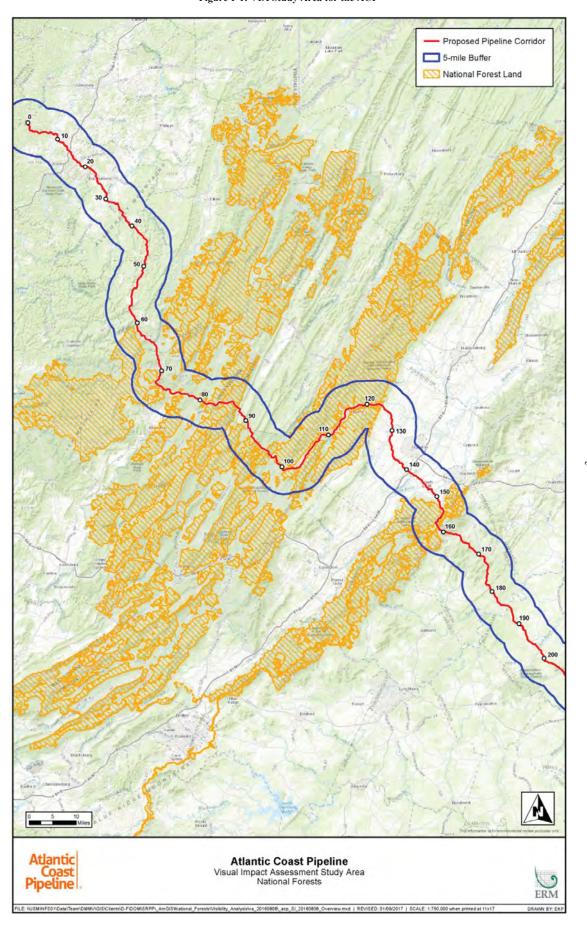
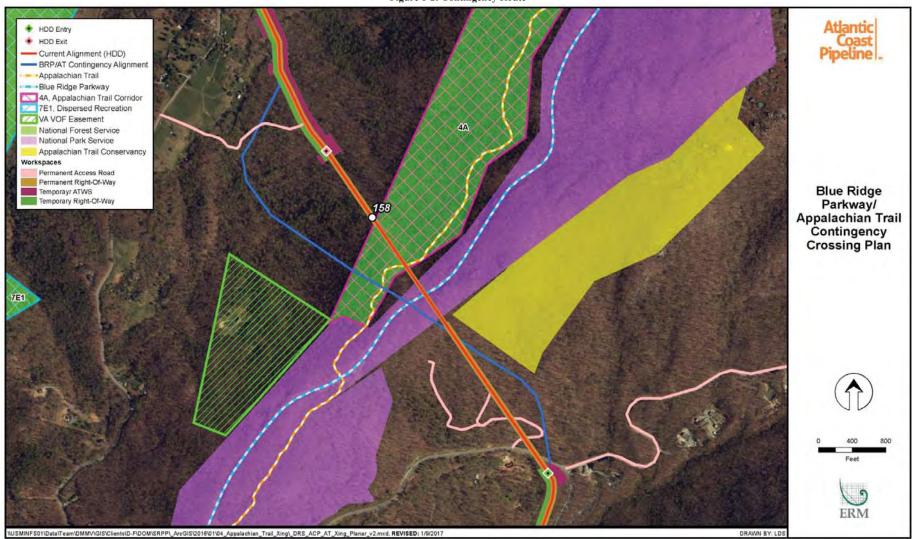


Figure 1-2: Contingency Route



1.2.1 Distance Zones

Distance zones are the generalized groupings used to describe how viewers see the landscape. The SMS identifies four distance zones:

- immediate foreground (0 to 300 feet);
- foreground (300 feet to 0.5 mile);
- middleground (0.5 mile to 4 miles); and
- background (4 miles to the horizon).

Immediate foreground and foreground views tend to highlight details ranging from individual leaves to individual trees. At this distance, details are important and individual forms are dominant. The middleground "is usually the predominant distance zone at which National Forest landscapes are seen, except for regions of...tall, dense vegetation." At middleground distances, people distinguish individual tree forms, large boulders, and small openings in the canopy. Form, color, and texture remain dominant and pattern is important. In the background, "texture has disappeared and color has flattened, but large patterns of vegetation or rock are still distinguishable and landform, ridgelines, and horizontal lines are the dominant visual characteristics (USDA, 1995)."

1.2.2 Scenic Classes

Scenic classes recognize the idea that all National Forests have "value" as scenery. The classes, which range from 1 (most valuable scenery) to 7 (least valuable scenery) are a measurement that can be used to consistently evaluate the scenic value and relative scenic importance of a particular area. They are used in forest planning to compare values of scenery with other types of resources. The higher the scenic value (i.e., the lower the class number), the more important it is to maintain.

1.2.3 Concern Levels

Concern Levels are a measure of the degree of public importance placed on landscapes viewed from travelways and use areas. Concern levels are divided into three categories: 1, 2, and 3, with 1 being the highest level of concern for valued landscape scenery and 3 being the lowest. Protocols for assigning concern levels to travelways and use areas are provided in the SMS Handbook (USDA, 1995).

1.2.4 Scenic Attractiveness

Scenic Attractiveness is the primary indicator of the intrinsic scenic beauty of a landscape and of the positive responses it evokes in people. It helps determine landscapes that are important for scenic beauty based on commonly held perceptions of the beauty of landform, vegetation pattern, composition, surface water characteristics, land use patterns, and cultural features. The combination of these valued landscape elements are used in determining the measure of Scenic Attractiveness. Scenic Attractiveness classifications in the SMS inventory include Class A – Distinctive, Class B – Typical, and Class C – Indistinctive (USDA, 1995).

1.2.5 Scenic Integrity Objectives

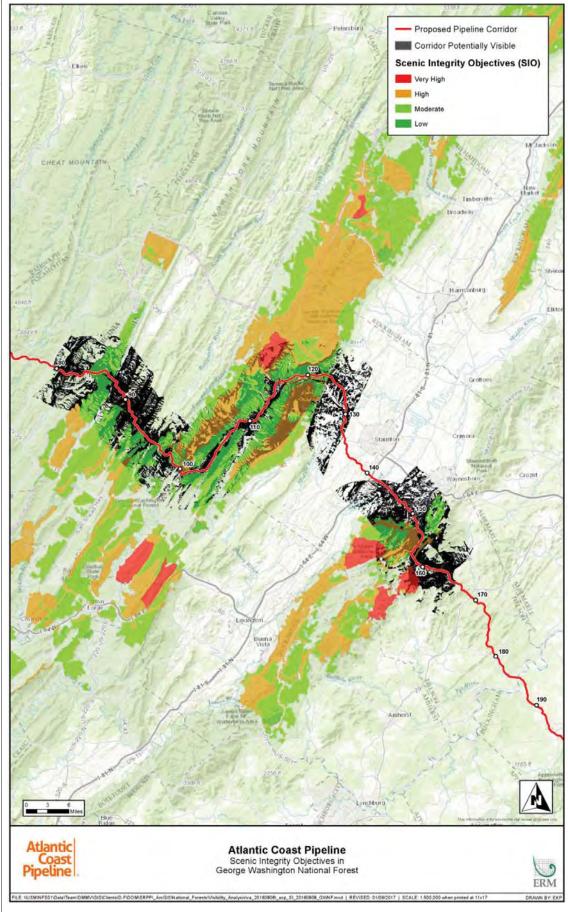
Whereas distance zones, scenic classes, concern levels, and scenic attractiveness express existing conditions within a forest, Scenic Integrity Objectives (SIO) express the desired future aesthetic condition of a forest. "Scenic integrity is a continuum ranging over five levels of integrity from very high to very low" (USDA, 1995). SIO descriptions, as defined below, generally express a comparison to existing or preferred conditions (USDA, 1995):

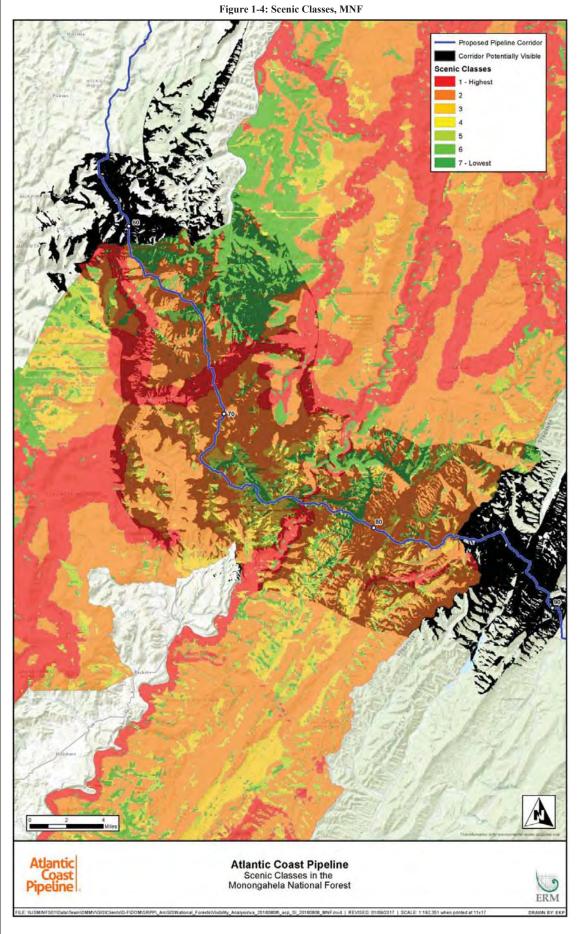
- Very High: "landscapes where the valued landscape character 'is' intact with only minute if any deviations."
- High: "landscapes where the valued landscape character 'appears' intact.

 Deviations may be present but must repeat the form, line, color, texture, and pattern common to the landscape character so completely and at such scale that they are not evident."
- Moderate: "landscapes where the valued landscape character 'appears slightly altered.' Noticeable deviations must remain visually subordinate to the landscape character being viewed."
- Low: "landscapes where the valued landscape character 'appears moderately altered' Deviations begin to dominate the valued landscape character being viewed but they borrow valued attributes such as size, shape, edge effect and pattern of natural openings, vegetative type changes or architectural styles outside the landscape being viewed."
- Very Low: "landscapes where the valued landscape character 'appears heavily altered' Deviations may strongly dominate the valued landscape character."

Based on discussions with USFS personnel, Atlantic understands that SIO designations do not exist for the MNF. At a March 4, 2016 meeting with Atlantic, the USFS agreed that Scenic Class (which is available for the MNF) would be an acceptable proxy for SIO. Atlantic understands that these two sets of designations are not the same. Scenic Classes are *descriptive*, while SIOs are *prescriptive*. For example, "heavily altered landscapes can be reclaimed [i.e., a higher SIO can be achieved] through future management activities and natural regeneration of vegetation" (USDA, 1995). Given the absence of SIO designations, scenic classes are the best available way to understand the ACP's potential visual impacts on the MNF. Figure 1-3 shows the SIO designations for the portions of the GWNF within the VIA study area. Figure 1-4 shows the Scenic Classes for the portions of the MNF within the VIA study area.

Figure 1-3: Scenic Integrity Objectives, GWNF





1.3 NATIONAL PARK SERVICE VISUAL IMPACT FRAMEWORK

The information in this VIA, and particularly the evaluation of visual impacts in Section 4.0, are intended to be generally consistent with NPS management designations and visual impact assessment techniques. The NPS does not have an agency-wide equivalent of the USFS SMS. Instead, the NPS manages visual resources and evaluates the visual impacts of proposed activities on a unit-by-unit basis. To the extent they are available, this VIA also addresses unit-specific visual resource management and assessment frameworks for the BRP and ANST.

1.3.1 Blue Ridge Parkway

The segment of the BRP crossed by the ACP is within the "Scenic Character" management zone, as defined in the 2013 General Management Plan and environmental impact statement (EIS) for the BRP. The Scenic Character zone identifies "areas of the parkway that would emphasize protection and sightseeing opportunities of the scenic landscapes and natural and cultural settings of the central and southern Appalachian highlands" (NPS, 2013). The general intent of the Scenic Character zone is to maintain "the visual variety of the parkway road's forested and pastoral/rural landscape settings consistent with early parkway design" (NPS, 2013).

While the Scenic Character management zone emphasizes high-quality visual experiences for BRP visitors, it does not require that views be absent of the evidence of human activity. As such, the intent of the Scenic Character management zone is generally comparable to that of Medium or High SIO designations in the GWNF.

As described in the BRP General Management Plan, NPS uses a Scenery Conservation System for the BRP, to

provide direction for inventory, analysis, and protection planning for desired conditions. This system is designed to maintain or improve the scenic landscape character and level of scenic quality of landscape areas viewed from parkway overlooks, vistas, and agricultural openings (NPS, 2013).

The basis for the NPS Scenery Conservation System is *The Blue Ridge Parkway Scenery Conservation System Guidebook*, a publication that is not readily available to the public, and that Atlantic has requested, but has not received from the NPS. Based on the information in the General Management Plan and EIS for the BRP, Atlantic understands that the Scenery Conservation System includes components that are similar to the USFS SMS, including a detailed inventory of existing scenic views, determinations of the sensitivity of those views to change, and identification of desired visual conditions (NPS, 2013). In addition,

scenery conservation works with the idea of a "Borrowed Landscape." Maintaining scenery viewed from overlooks and along the parkway road involves working with 29 county governments, private landowners, developers, and other agencies. Because the scenery is borrowed from adjacent lands that are not administered by the National Park Service, the parkway's scenery system is not a direct control "management" system (NPS, 2013).

The ACP right-of-way would cross only a relatively small amount of the NPS-administered land within the BRP viewshed. Most of the land crossed by the ACP right-of-way and visible from the BRP is therefore a Borrowed Landscape.

1.3.2 Appalachian National Scenic Trail

The National Trails System Act (16 United States Code [U.S.C.] 1241-1251) identifies the ANST as a National Scenic Trail. The National Scenic Trail designation identifies trails that "provide for maximum outdoor recreation potential and for the conservation and enjoyment of the nationally significant scenic, historic, natural, or cultural qualities of the areas through which such trails may pass" (16 U.S.C. 1242). The National Trails System Act does not specifically regulate visual resources (either within or external to the trail right-of-way), but does require that, "to the extent practicable, efforts shall be made to avoid activities incompatible with the purposes for which such trails were established" (16 U.S.C. 1246c).

The NPS planning and management framework for ANST includes the ANST Resource Management Plan (NPS, 2008) and ANST Foundation Document (NPS, 2014). The Foundation Document provides "basic guidance for planning and management decisions," and identifies planning and data issues, needs, and studies to be developed (NPS, 2014).

Visual resources are the subject of one of the Foundation Document's Significance Statements: "The Trail's varied topography, ecosystem diversity, and numerous view points offer a visual showcase including wild, natural, wooded, pastoral, and historic environments" (NPS, 2014). Visual resources are also considered a Fundamental Resource and Value (FRV) — components that are intrinsic parts of the ANST's identity and purpose. Specifically, the Foundation Document identifies FRVs for visual resources within and external to the trail right-of-way:

"Scenery along the Treadway. The Trail offers opportunities to view stunning scenery in proximity to the most populated areas of the United States. Within the boundaries of the protected trail corridor, visitors may see native wildlife and flowers, rustic cultural features, seasonal variations, and dynamic weather patterns" in diverse environments (NPS, 2014).

"Views Beyond the Corridor. Traversing the height of land, Trail visitors are afforded sweeping views of vast landscapes extending beyond the Trail corridor and are exposed to the splendid range of landforms and history along the Appalachian Mountains" (NPS, 2014).

While visual resources are unquestionably important for the ANST, no NPS-authored visual resource management guidelines or requirements are readily available. Indeed, the Foundation Document states that "a strategy is needed for protecting land that lies within important viewsheds and focus areas along the Trail, such as view points from mountaintops, balds, and prominent rock outcroppings (NPS, 2014).

Absent such a strategy, this VIA uses the principles of the USFS SMS and the BRP's General Management Plan to evaluate visual impacts to the ANST. The visual resources management objectives for the ANST are assumed to be the same as the SIO for the nearest portion of the GWNF, or for the nearest segment portion of the BRP.

1.3.3 Seneca State Forest

There are no readily available NPS-authored visual resource management guidelines or requirements for LWCF-recipient lands such as SSF. Although the SSF is not owned by the USFS, the MNF has mapped Scenic Classes within the SSF. Accordingly, this VIA uses the principles of the USFS SMS to evaluate visual impacts in the SSF. These evaluations reflect the MNF-provided Scenic Classes.

2.0 METHODS

Visual impacts are defined as the change in aesthetic value resulting from the introduction of modifications to the landscape. Atlantic initiated consultation with the USFS to identify and evaluate these impacts for the VIA. Impact assessment involved four primary steps, each of which is described below:

- Identify potentially visible areas based on terrain only by preparing "seen area" analysis, and identify Key Observation Points (KOP) in seen areas;
- Conduct field surveys to determine the extent to which existing natural and human-made features allow views from each KOP to the ACP project;
- Prepare simulations or other form of visual analysis to determine whether post-ACP visual conditions will meet SIOs; and
- Prepare SIA report, summarizing visual conditions and impacts.

2.1 SEEN AREA ANALYSIS AND IDENTIFICATION OF USFS KEY OBSERVATION POINTS

As described in Section 1.1.1., Atlantic prepared a seen area analysis as the initial step in evaluating visual impacts. The seen area analysis is based on the ACP preferred route (as mapped by Atlantic) and topography from 10-meter Digital Elevation Model (DEM) data provided by the United States Geological Survey (USGS). The analysis was performed using the Viewshed Analysis tool in ArcGIS, the industry standard for GIS mapping and analysis. The Viewshed Analysis tool creates a single polygon representing the portion of the earth's surface that is potentially visible from at least one point along the ACP corridor, based on topography.

In addition to requesting the seen area analysis, the USFS provided lists of potential KOPs (along with latitude/longitude coordinates) to be evaluated in this study. Figures 2-1 through 2-3 show the seen area for the GWNF and MNF, as well as the originally-suggested KOPs. USFS selected these KOPs to represent locations where the ACP crosses or could potentially be seen from roads, trails and floatable rivers, and other recreational or publicly used areas within national forest lands (USFS, 2015). The GWNF and MNF did not request a "times seen" analysis (i.e., identification of KOPs that offered views of multiple segments of the corridor). Instead, Atlantic understood that the KOPs selected by GWNF and MNF represented views that were prominent and provided views of substantial segments (or multiple segments) of the corridor.

Table 2-1 includes the list of suggested KOPs, as well as a determination, based on field work (see Section 2.3), of whether existing vegetation or other conditions permitted actual views of the ACP from those KOPs. Atlantic assigned unique ID numbers to each of these points for ease of identification.¹

The seen area analysis and KOP identification process were performed twice: once in October 2015, and again in March 2016. The second analysis was necessitated by a major ACP reroute in early 2016. That reroute resulted in the

As requested by the USFS in its September 2015 communication, Atlantic met with the USFS on October 1, 2015 at Dominion Virginia Power's Staunton, VA offices to review the seen area analysis and list of KOPs, particularly the potential (or lack of potential) for actual views of the ACP, in light of existing vegetation at each KOP. As a result of this review, several KOPs were removed from further evaluation due to the absence of actual views of the proposed pipeline corridor. The discussion at the October 1, 2015 meeting also touched on concerns about potential views of the pipeline right-of-way from the ANST within the Three Ridges Wilderness area, including Bee Mountain. As a result of the October 1 meeting, Atlantic added four KOPs (numbers 38 through 41 in Table 2-1) to supplement the list of KOPs provided by the USFS.

After announcement of the revised ACP route in February 2016, Atlantic re-initiated the KOP selection process with the USFS, provided a revised list of potential KOPs to the USFS, and discussed that list (and the visual impact assessment process in general) at a March 4, 2016 meeting with the USFS at the North River Ranger District in Harrisonburg, Virginia. The USFS provided a list of additional recommended KOPs via email on March 11, 2016. That additional list of KOPs comprises numbers 42 through 65 in Table 2-1.

As a result of consultation with the USFS, Atlantic further revised the ACP route in July 2016. The current proposed route runs north of Fort Lewis. As a result, KOPs 61 through 64 no longer provide a potential view of the ACP corridor. The current route would cross the Shenandoah Mountain Trail at approximately MP 98.7. While field surveys did not include this location, and no KOP was identified to address this crossing, Section 3.2.6 describes this location, and 4.1.3 discusses visual impacts at this location.

2.2 NPS KEY OBSERVATION POINTS

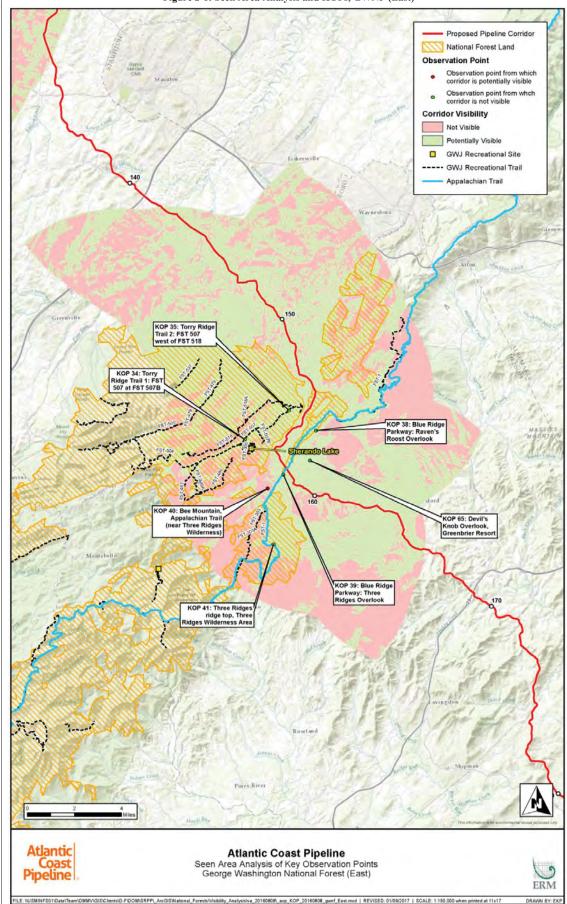
In August 2016, the NPS met with Atlantic and indicated the need for additional analysis of visual impacts to the ANST, as well as in the SSF. In a comment letter submitted on October 7, 2016 to the FERC docket for the ACP project, the Appalachian Trail Conservancy (ATC) provided a list of recommended KOPs specific to the ANST. NPS confirmed that these KOPs should be evaluated as part of this VIA, and on October 18, 2016 also provided a map of KOPs to be evaluated in the SSF.

In total, NPS recommended evaluation of 17 KOPs (9 for the ANST and 8 for the SSF) where the ACP crosses or could potentially be visible from publicly accessible trails, roads and floatable rivers. Figures 2-4 and 2-5 show the NPS KOPs, while Table 2-2 lists the NPS KOPs, along with a determination, based on field work (see Section 2.3), of whether existing vegetation or other conditions permitted actual views of the ACP corridor. NPS also recommended that the previously identified KOP at the Three Ridges Overlook (USFS KOP 39) be revised to reflect the removal of trees that occurred at the overlook after the original images for KOP 39 were captured.

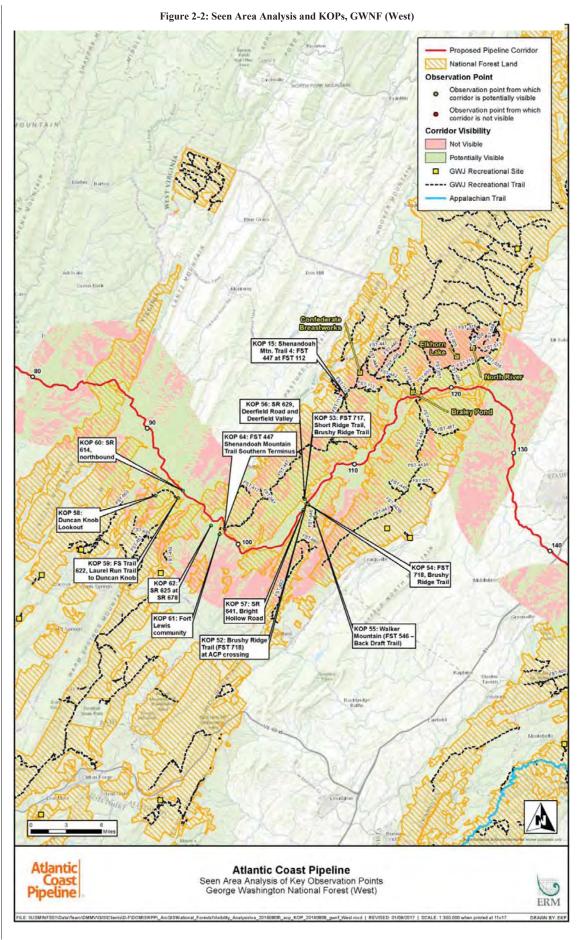
limination of several KOPs from analysis, and the addition of others. As a result, there are gaps in the KOP numbering sequence, which are described in Note 1 of Table 2-1.

Page intentionally left blank.

Figure 2-1: Seen Area Analysis and KOPs, GWNF (East)

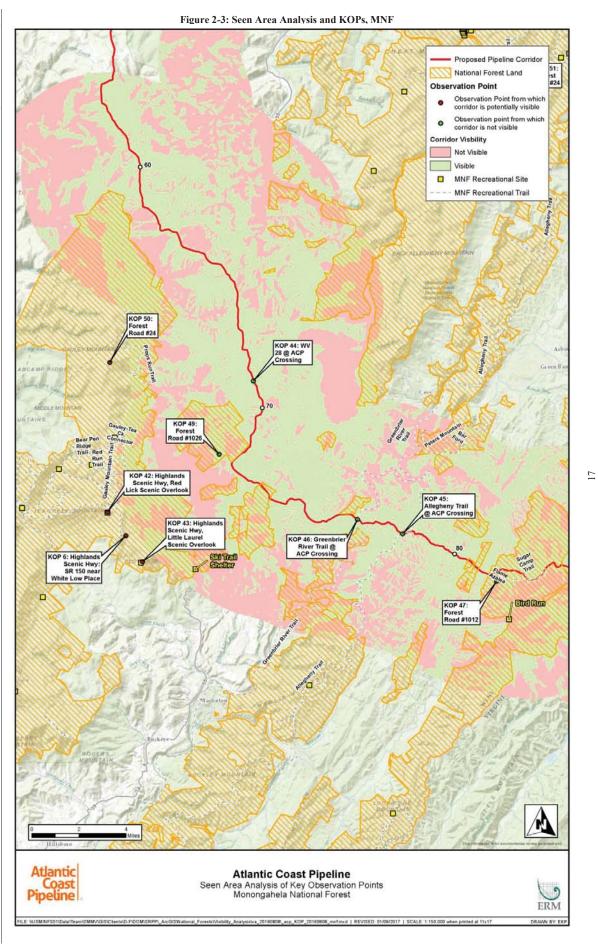


15



16

T-22



T-23

Atlantic	Coast Pipeline	Key Observation	Points

TABLE 2-1

			Atlantic Coast 1 ipcinic i	itty Obstivi	ation 1 onto
ID^1	Location/Description	Latitude (decimal degrees)	Longitude (decimal degrees)	In Seen Area?	Observations and recommendations
Monongahe	la National Forest		<u> </u>		
6	Highlands Scenic Hwy: SR 150 near White Low Place	38.325861	-80.149833	Yes	No further analysis: Intervening topography and vegetation make views of corridor unlikely.
42	Highlands Scenic Hwy, Red Lick Scenic Overlook	38.340653	-80.164013	Yes	No further analysis: Intervening topography and vegetation make views of corridor unlikely.
43	Highlands Scenic Hwy, Little Laurel Scenic Overlook	38.309747	-80.137148	Yes	No further analysis: Intervening topography and vegetation make views of corridor unlikely.
44	WV 28 @ ACP Crossing	38.420182	-80.049290	Yes	No further analysis: KOP is not on USFS-owned land.
45	Allegheny Trail @ ACP Crossing	38.325259	-79.934017	Yes	No further analysis: KOP is not on or visible from USFS-owned land.
46	Greenbrier River Trail @ ACP Crossing 2	38.334449	-79.969086	Yes	No further analysis: Greenbrier River crossing location would not be on or visible from USFS-owned land
47	Forest Road #1012	38.295338	-79.861307	Yes	No further analysis: KOP is entirely forested, at similar elevation, and looking perpendicular to the corridor.
49	Forest Road #1026 3	38.375442	-80.076633	Yes	No further analysis: No clear view of corridor from this location. Open pasture at top of mountain, but views toward corridor are screened by trees.
50	Forest Road #24	38.432544	-80.161221	Yes	No further analysis: FR 24 runs along Gauley Mountain, which is heavily forested. While sporadic views through trees could exist, the corridor is
51	Forest Road #24	38.590442	-79.823805	Yes	nearly 6 miles away, with intervening topography and vegetation.
George Was	shington National Forest				
15	Shenandoah Mtn. Trail 4: Forest Service Trail (FST) 447 at FST 112	38.283878	-79.406025	Yes	New analysis recommended to reflect current ACP alignment.
34	Torry Ridge Trail 1: Torry Ridge Trail (FST 507) at FST 507B4	37.929205	-79.008426	Yes	New analysis recommended to reflect current ACP alignment and/or contingency route.
35	Torry Ridge Trail 2: Torry Ridge Trail (FST 507) west of FST 5185	37.946467	-78.973737	Yes	NA: Analysis already completed.
38	Blue Ridge Parkway:6 Ravens Roost Overlook	37.933781	-78.953122	Yes	NA: Analysis already completed.
39	Blue Ridge Parkway: 6 Three Ridges Overlook	37.907171	-78.979086	Yes	NA: Analysis already completed.
40	Bee Mountain, ANST (near Three Ridges Wilderness)	37.898960	-78.991512	Yes	Further analysis recommended.
41	Three Ridges ridge top, Three Ridges Wilderness Area	37.864571	-78.987966	Yes	No further analysis: corridor is at top of ridge, well above viewer, and through dense forest. View is unlikely.
52	Brushy Ridge Trail (FST 718) at ACP crossing	38.151542	-79.470442	Yes	No further analysis: corridor is at top of ridge, well above viewer, and through dense forest. View is unlikely.
53	FST 717, Short Ridge Trail, Brushy Ridge Trail	38.157792	-79.473510	Yes	No further analysis: Trail and overall mountainside are heavily forested. No obvious outcroppings or clearings where a clear view is likely.
54	FST 718, Brushy Ridge Trail	38.151175	-79.468091	Yes	No further analysis: Corridor is not on USFS land for most of Deerfield Valley, and parallels VA 629, making views unlikely.
55	Walker Mountain (FST 546 - Back Draft Trail)	38.135072	-79.457438	Yes	No further analysis: Trail and overall mountainside are heavily forested. No obvious outcroppings or clearings where a clear view is likely.
56	SR 629, Deerfield Road and Deerfield Valley	38.157551	-79.473170	Yes	No further analysis: view from publicly accessible area at base of fire tower is screened by vegetation.
57	SR 641, Bright Hollow Road	38.144371	-79.475055	Yes	No further analysis: Trail and overall mountainside are heavily forested. No obvious outcroppings or clearings where a clear view is likely.
58	Duncan Knob Lookout	38.164775	-79.704961	Yes	No further analysis: ACP crossing of VA 614 is not on USFS land, nearby USFS land is moderate to low SIO.
59	FS Trail 622, Laurel Run Trail to Duncan Knob (trailhead shown in coordinates)	38.161151	-79.670111	Yes	No further analysis: Trail and overall mountainside are heavily forested. No obvious outcroppings or clearings where a clear view is likely.
60	SR 614, northbound	38.170135	-79.662638	Yes	No further analysis. Topography of this location makes views of corridor unlikely; corridor here would also be under pasture, not forest.
61	Fort Lewis community	38.115896	-79.606576	Yes	No further analysis: KOPs 60, 61, and 62 do not provide potential views of the ACP.
62	SR 625 at SR 678	38.126913	-79.619436	Yes	
63	Cowpasture River Crossing (general location in the vicinity of KOPs 61 and 62)	NA	NA	Yes	
64	Shenandoah Mountain Trail (FST 447) Southern Terminus	38.122953	-79.598759	Yes	ACP route has changed since this KOP was identified; no simulation is available, but conditions and impacts are discussed qualitatively.
65	Devil's Knob Overlook, Wintergreen Resort ³	37.915545	-78.958294	Yes	Further analysis recommended to reflect contingency route.
1					

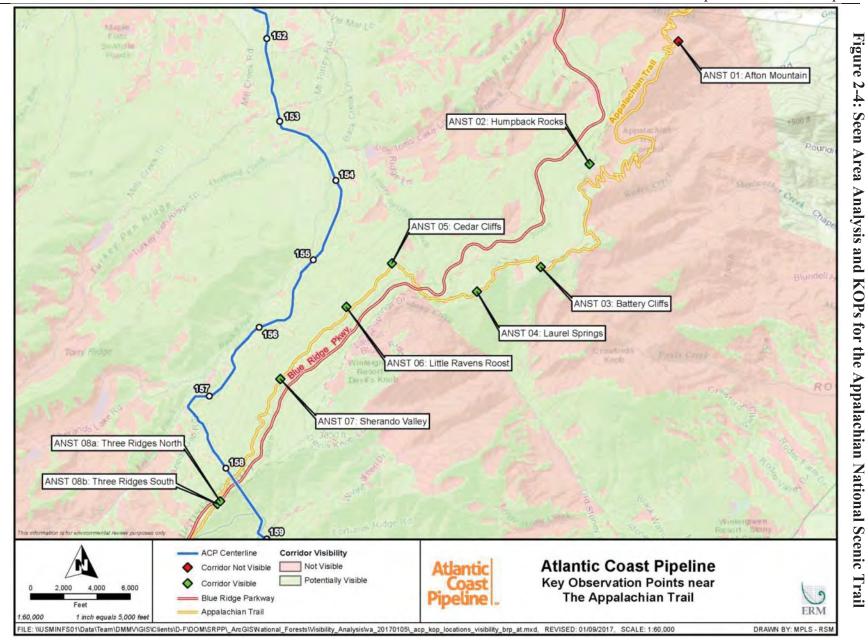
The ACP alignment was changed after the initial set of KOPs was identified, numbered from KOP 1 to KOP 41. Of that initial set, KOPs 1-5, 7-14, and 16-33 had potential views of the previous alignment, but no longer have a potential view of the current alignment. The remaining initial KOPs had no potential view of the previous or current alignment. As a result, these ID numbers no longer appear in this table.

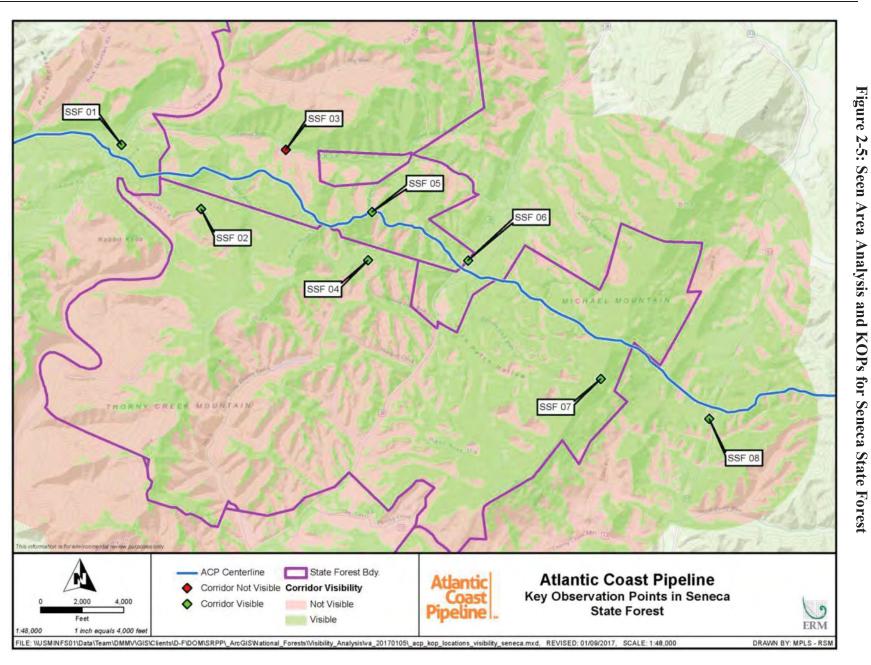
Subsequent to USFS identification of this KOP, the Greenbrier River crossing location was shifted approximately 1,200 feet north.

Modified location to approximately 3,000 feet east (crow-fly) of location provided by USFS. Modified location to 3,555 feet southwest (crow-fly) of location provided by USFS.

Modified location to 2,165 feet northeast (crow-fly) from location provided by USFS.

KOP added by Atlantic to original list provided by USFS.





20

KOPs SSF 01 and 08 are near the SSF, but are on private land outside of the SSF, and do not offer meaningful views of the SSF itself. These viewpoints are included in this VIA, although Atlantic notes the lack of NPS, USFS, or state visual resource management purview in these locations.

The KOP ANST 08b at the Three Ridges Overlook was adjusted slightly from the location provided by the ATC. The original KOP 08b ("Three Ridges South") was located on the ANST approximately 200 feet south of the overlook parking lot within the forest, surrounded by mature trees, with no view of the ACP corridor or the overlook parking area. The location for KOP 08b was adjusted to a point on the ANST where it crosses the south end of the Three Ridges Overlook parking area. KOP ANST 08a was not moved and is located at the north end of the overlook parking lot, approximately 200 feet north of the ANST and 50 feet north of USFS KOP 39.

		TABI	E 2-2		
	At	lantic Coast Pipeline	Key Observation Poin	nts	
ID	Location/Description	Latitude (decimal degrees)	Longitude (decimal degrees)	In Seen Area?	Observations and recommendations
Appalachian I	National Scenic Trail				
ANST 01	Afton Mountain	37.981281	-78.881777	No	No further analysis: Intervening topography and vegetation make views of corridor unlikely.
ANST 02	Humpback Rocks	37.961297	-78.900669	Yes	Further analysis recommended.
ANST 03	Battery Cliffs	37.944532	-78.911484	Yes	Further analysis recommended.
ANST 04	Laurel Springs	37.940646	-78.924887	Yes	Further analysis recommended.
ANST 05	Cedar Cliffs	37.945684	-78.942436	Yes	Further analysis recommended.
ANST 06	Little Ravens Roost	37.938559	-78.952123	Yes	Further analysis recommended.
ANST 07	Sherando Valley	37.927035	-78.966247	Yes	Further analysis recommended.
ANST 08a	Three Ridges Overlook, North	37.907362	-78.978863	Yes	Further analysis recommended.
ANST 08b	Three Ridges Overlook, South	37.906998	-78.979555	Yes	Further analysis recommended.
Seneca State	Forest				
SSF 01	Greenbrier River Crossing	38.336228	-79.968812	Yes	Further analysis recommended.
SSF 02	Public Road 1/8	38.327362	-79.955411	Yes	Further analysis recommended.
SSF 03	Laurel Run Road	38.335097	-79.941281	No	No further analysis: Intervening topography and vegetation make views of corridor unlikely.
SSF 04	Loop Road	38.320637	-79.927463	Yes	Further analysis recommended.
SSF 05	Allegheny Trail	38.327042	-79.926916	Yes	Further analysis recommended.
SSF 06	WV Route 28	38.320746	-79.910436	Yes	Further analysis recommended.
SSF 07	Michael Mountain	38.304387	-79.888666	Yes	Further analysis recommended.
SSF 08	WV Route 92	38.298723	-79.870065	Yes	Further analysis recommended.

2.3 FIELD SURVEYS

Atlantic conducted field surveys in October and November of 2015 and March, October, and November of 2016. The primary purpose of these field surveys was to gain a better understanding of actual conditions (terrain, vegetation, accessibility, etc.) at and near the KOPs provided by the USFS and NPS. Field surveys included driving along many of the state and USFS roads near the KOPs and throughout the pipeline corridor, to obtain a broad understanding of how the ACP corridor might (or might not) be visible within the region as a whole. Where

feasible, conditions at each KOP were documented with photography (separate from the baseline photographs used for the visual simulations described in Chapter 3).

The field surveys served as input into whether actual views of the ACP corridor existed (considering vegetation and site-specific conditions), as well as the type of analysis that could best characterize the ACP's potential visual impacts to USFS and NPS lands, as viewed from these locations. The surveys also helped to identify the exact location from which baseline photography should be captured for the visual simulations (Chapter 3). The intent of this micro site selection was to identify the best view of the corridor at or near each KOP. The only meaningful deviations from the originally-identified KOPs (as a result of field surveys) were for KOPs 34, 35, and 49, as described in the footnotes for Table 2-1, and to KOP ANST 08b, as described above in Section 2.2.

2.3.1 2015 Field Surveys

Field work in 2015 for the initial ACP route and primarily to assess KOPs identified on USFS lands) consisted of direct visits to KOPs in late October 2015 (with the majority of leaves still on deciduous trees) and early November 2015 during leaf-off conditions. During the October survey, Atlantic was able to visit most USFS-designated KOPs within the "seen area" (except for KOPs 34 and 35 in Table 2-1). The October survey also included observation of the general terrain, scenery, and visibility along the public and Forest Roads listed in Table 2-1. In general, the potential for views along those roads was similar to the potential for views at the nearest KOP. During the early November field survey, KOPs 38-41 were visited, and alternative locations (locations with clearer views of the ACP corridor) were identified for KOPs 34 and 35, as noted in Table 2-1.

Atlantic personnel discussed the results of these field surveys with the USFS at a meeting held in Roanoke, VA on November 19, 2015. At that meeting, Atlantic and USFS agreed on the KOPs that required further visual analysis, including photo simulations, as well as the KOPs that did not require further analysis, based on field survey photography, topographic maps, and publicly available satellite maps and photos.

2.3.2 2016 Field Surveys

The adoption in February 2016 of a major route alternative for the ACP resulted in approximately 95 miles of new pipeline corridor that had not been discussed during previous consultation with the USFS. As described above, Atlantic and USFS identified additional KOPs for this route alteration. The new KOPs were visited in mid-March 2016. Following NPS consultation in 2016, ERM and Truescape personnel visited the NPS KOPs (see Section 2.2) in October and November 2016. The purpose and outcomes of the 2016 field surveys were similar in scope to those of the October and November 2015 surveys.

2.4 VISUAL ANALYSIS TYPES

Table 2-3 summarizes the recommended types of analysis for each of the KOPs for which actual views of the ACP corridor potentially exist. Sections 2.4.1 and 2.4.1 describe these

techniques. KOPs not included in Table 2-3 did not offer potential views of the ACP corridor, primarily due to the presence of vegetation between the viewer and the corridor.²

2.4.1 Indicative Simulation

In an indicative simulation, Truescape overlays aerial photography onto a digital terrain model, and then adds simple graphics (in this case, a red line) to indicate the approximate location of the ACP corridor. This technique is intentionally generalized and does not simulate the location and height of vegetation or other aboveground structures such as transmission lines. It is primarily intended to determine whether the ACP right-of-way could be seen from the KOP, and whether a more detailed simulation would be warranted.

	TABLE 2-3				
ID	Visual Analyses Conducted for KOPs Selected for Fu				
ID Managed at a	Location	Type of Analysis			
Mononganeia	National Forest No KOPs on or within view USFS land, with views of the ACP corridor.	NA			
Caaraa Washi		NA			
15	orge Washington National Forest Shenandoah Mtn. Trail 4: Forest Service Trail 447 near Tims Knob Indicative Simulation				
34	Torry Ridge Trail 1 (revised location, per Table 2-1)	Full simulation (Proposed Action)			
5-1	Torry Ridge Train 1 (revised location, per 14010 2-1)	Full simulation (Contingency Plan)			
35	Torry Ridge Trail 2 (revised location, per Table 2-1)	Full simulation			
38	Blue Ridge Parkway: Ravens Roost Overlook	Full simulation			
39	Blue Ridge Parkway: Three Ridges Overlook	Full simulation ¹			
40	ANST: Bee Mountain, near Three Ridges Wilderness	Full simulation (Proposed Action)			
		Full simulation (Contingency Plan)			
65	Wintergreen Resort, Devil's Knob Overlook	Full simulation (Contingency Plan)			
Appalachian N	lational Scenic Trail				
ANST 02	Humpback Rocks	Full simulation			
ANST 03	Battery Cliffs	Full simulation			
ANST 04	Laurel Springs	Full simulation			
ANST 05	Cedar Cliffs	Full simulation			
ANST 06	Little Ravens Roost	Full simulation			
ANST 07	Sherando Valley	Full simulation			
ANST 08a	Three Ridges Overlook, North	Full simulation			
ANST 08b	Three Ridges Overlook, South	Full simulation			
Seneca State F	Corest				
SSF 01	Greenbrier River Crossing	Full simulation			
SSF 02	Public Road 1/8	Full simulation			
SSF 04	Loop Road	Full simulation			
SSF 05	Allegheny Trail	Full simulation			
SSF 06	WV Route 28	Full simulation			
SSF 07	Michael Mountain	Full simulation			
SSF 08	WV Route 92	Full simulation			

While KOP 45 (Allegheny Trail) and KOP 46 provided a view of the pipeline corridor, those views were not on and/or near USFS-owned land, and were thus excluded from this analysis.

2.4.2 Full Visual Simulations

As part of this project, Truescape developed a series of TrueView^{TM3} photo simulations. TrueView is a high resolution photo simulation that accurately represents to scale the "human field of view" that would be seen if standing at the actual KOP. Specifically, TrueView simulates a 124 degree horizontal field of view and a 55 degree vertical field of view.

KOP locations were either survey or terrain-aligned, depending on the remoteness and the availability of survey crews. For surveyed KOP locations, Truescape noted the camera's exact position, along with the position of reference points within the camera's field of view, as provided by a registered surveyor. Reference points include existing features such as fences or vegetation, or temporary markers placed in the scene. Each of these surveyed points are imported into the true-scale 3D model of the scene and matched to the simulation photography.

Viewpoints that were aligned using terrain data used the camera's mounted GPS unit to record the camera's position. The camera's position, height, focal length was imported and matched to imported digital terrain data. Truescape used the best available digital terrain data, and reprinted the source of those data on the title block of each respective simulation as follows: "Viewpoint location has been terrain-aligned using 1/9 and 1/3 arc degrees terrain, sourced from USGS. Heights are above mean sea level. Projection/Zone/Datum: UTM ZONE 17, NAD83."

GIS data identifying the location of cleared areas, including permanent and temporary ROWs, additional temporary workspaces, and access paths/roads were imported and are used to determine the location and extent of vegetation to be removed in the simulations.

The photographic base of each TrueView simulation consists of a series of nine overlapping photographs (from a 16 megapixel digital camera) that are digitally color-adjusted and "stitched" together to create a single, seamless image. Truescape then develops a 3D model of the terrain in the photograph, using detailed topographic mapping (including Lidar, where available). The terrain model is matched to the photograph using known surveyed locations within the field of view.

Baseline photography is taken during the best conditions possible, considering the limitations of project and site access schedule and weather. Advanced planning for baseline photography includes reviewing weather forecasts for each site and logistics of travel, coordination with survey crews, as well as the order of multiple sites to be photographed. While preferred, "Ideal" conditions (sunny, clear skies, with sunlight directly illuminating the proposed ACP corridor) are rare. Instead, baseline photography reflects conditions that commonly experienced by viewers in each location. For example, this may include cloudy days.

Other factors that can affect the appearance of baseline imagery (and thus of the final Trueview simulations) include:

³ A registered trademark of Truescape, Ltd.

- Viewpoint direction: photography from viewpoints generally facing south is less likely to have direct or indirect sunlight illumination, due to sun position;
- Time of day and year: photography taken in fall and winter months will show a lower sun angle;
- Safety: Many viewpoint locations are remote, reachable only on foot and requiring hours of hiking to access. As a result, there is a limited ability to wait for ideal or preferred weather conditions while still allowing for a safe return trip.

Project components and right-of-way locations, based on information provided by Atlantic, are included in the terrain model, which is incorporated into the base photography. All camera positions are included on the simulation's title block for reference. All heights were recorded as above mean sea level and the Projection/Zone/Datum used was UTM ZONE 17, NAD83. Project information includes not only the location of aboveground facilities (if any), but also their color and texture. The result is an image that accurately displays the location of proposed ACP facilities and rights-of-way as they would appear to a viewer at each KOP.

Variations in color shown in the simulations in Section 3 are due to direct sunlight, global illumination, and shadowing effects of the shape of the land and its respective post construction vegetation which is part of the 3D-model.

3.0 RESULTS OF VISUAL ANALYSES

This section presents the results of the field surveys and visual analyses described in Section 2.0. Appendix A contains the photographs taken during the field surveys. Unless otherwise specified, the discussions in this section and the remainder of this VIA refer to conditions along the ACP's permanent right-of-way that would be present several years after completion of construction of the affected pipeline segment. The approximate ACP mileposts visible from each KOP were determined based on a review of baseline photography and Seen Area mapping (see Section 2.1).

3.1 USFS INDICATIVE SIMULATION

Atlantic conducted an indicative simulation for one KOP, as listed in Table 2-2, using the methodology described in Section 2.4.1.

3.1.1 KOP 15: Shenandoah Mountain Trail 4

Figure 3-1 shows the raw baseline photography (prior to the digital "stitching" described in Section 2.4.2) and the indicative simulation image at KOP 15. The red line in this simulation shows the location of the corridor from the perspective of a view at this KOP. Based on these images, the ACP corridor would not actually be visible due to intervening vegetation. This KOP was not evaluated further.

3.2 USFS FULL VISUAL SIMULATIONS FOR THE GWNF AND BRP (PROPOSED ACTION)

Atlantic conducted full visual simulations of six KOPs, as listed in Table 2-2, using the TrueView methodology described in Section 2.4.2. The subsections below present the simulations, showing the ACP corridor as it would be seen from each of these KOPs. This includes imagery of existing conditions, as well as separate simulations of views one growing season following construction, and approximately 5 years and 15 to 20 years following construction.

High-resolution, large-format versions of these simulations are provided in Appendix B, along with instructions for proper viewing.

3.2.1 KOP 34: Torry Ridge Trail 1

Figures 3-2, 3-3, and 3-4 depict the full simulation image at KOP 34. From this KOP, the ACP corridor at approximately MP 157 would be visible as a narrow vegetated (but not forested) band on the far side of the Back Creek valley, in the shaded area of the photograph, approximately 1.2 miles to the southeast. Figures 3-2, 3-3, and 3-4 also show the ACP corridor up to approximately MP 157.7 as it starts to climb toward the BRP/ANST corridor, approximately 2.0 miles to the southeast. The width of the corridor would become narrower, and the contrast with surrounding areas less prominent, as trees and other vegetation reclaim the temporary right-of-way over time. The visible portion of the right-of-way ends where Atlantic's

proposed HDD would be located. Both of these views are in the middleground, as defined by the USFS.

The dark lighting conditions of the baseline and simulation images reflect actual atmospheric conditions present when baseline photography was captured. As described in Section 2.4.2, these atmospheric conditions, along with conditions reflected in all other imagery in this document, were entirely consistent with weather and lighting that viewers might reasonably experience from this location on any given day.

3.2.2 KOP 35: Torry Ridge Trail 2

Figures 3-5, 3-6, and 3-7 show the full simulation images for KOP 35. From this KOP, the ACP corridor at approximately MP 155.5 would be visible as a narrow vegetated (but not forested) band on the far side of the Back Creek valley, approximately 0.7 mile to the southeast. This is in the middleground, as defined by the USFS. As shown in the simulation images, the view of the ACP corridor would be through mixed coniferous and deciduous vegetation. The corridor may thus be less visible during leaf-on conditions in spring, summer, and fall. The width of the corridor would become narrower, and the contrast with surrounding areas less prominent, as trees and other vegetation reclaim the temporary right-of-way over time.

3.2.3 KOP 38: Blue Ridge Parkway at Ravens Roost

Figures 3-8, 3-9, and 3-10 show the full simulation images for KOP 38. From this KOP, the ACP corridor would be clearly visible as a narrow band of vegetated open land wrapping around Torry Ridge (the mountain feature in the approximate center of the image), approximately from MPs 152 to 156 (from right to left). The corridor is approximately 0.75 mile from Ravens Roost Overlook parking area (KOP 38) at its closest point (left of the bottom-center of the image, corresponding approximately to MP 156), with MP 152 approximately 2.5 miles away (right-center of the images, in shadow). These distances are in the middleground, as defined by the USFS. The appearance of the corridor would be similar to the cleared areas along Back Creek and Mount Torry Road, closer to the base of Torry Ridge. The width of the corridor would become narrower, and the contrast with surrounding areas less prominent, as trees and other vegetation reclaim the temporary right-of-way over time.

The vegetation that borders the ACP corridor right of way (ROW) closest to the KOP is higher than the vegetation on the other side of the ROW, due to the slope (i.e., away from the viewer). The screening effect of this higher vegetation is reflected in the simulation images. The simulated vegetation clearing has existing quantifiable features that help to validate the width of the proposed cleared ROW. For example, the existing clearing at the bottom of Torry Ridge is approximately 800 feet from the proposed edge of the ROW and a width of approximately 270' at its widest point. The full depth of the existing clearing is screened from view due to the vegetation, similar to how the proposed ROW clearing will be screened by vegetation closest to the viewer.

3.2.4 KOP 39: Blue Ridge Parkway at Three Ridges Overlook

Figures 3-11, 3-12, 3-13, and 3-14 show the full simulation images for KOP 39. From this KOP, viewers would have an axial view (facing southeast) of the ACP corridor at approximately MP 159 as it climbs over Piney Mountain, just south of Atlantic's proposed HDD entry point. This segment of the corridor would be approximately 0.75 to 1.0 mile from the viewer, in the middleground, as defined by the USFS. As shown in the simulation images, the bottom (closer) portion of the corridor is partially obscured by trees during leaf-off conditions. During leaf-on conditions, this portion of the corridor would likely not be visible at all, although the upper portion of the corridor would remain visible as a vegetated (but not forested) strip. The width of the corridor would become narrower, and the contrast with surrounding areas less prominent, as trees and other vegetation reclaim the temporary right-of-way over time.

.








Figure 3-2: Full Simulation, KOP 34, Regrowth Following Construction

KOP34 - Torry Ridge Trail 1, Looking Southeast - Existing View






Figure 3-3: Full Simulation, KOF 3-4, Regrowth 5 Years after Construction


Figure 3-3: Full Simulation, KOP 34, Regrowth 5 Years after Construction






KOP34 - Torry Ridge Trail 1, Looking Southeast - Proposed View 75' Permanent ROW (5 Year Tree Growth)





KOP34 - Torry Ridge Trail 1, Looking Southeast - Existing View



KOP34 - Torry Ridge Trail 1, Looking Southeast - Proposed View 75' Permanent ROW (15/20 Year Tree Growth)



Figure 3-5: Full Simulation, KOP 35, Regrowth Following Construction

KOP35 - Torry Ridge Trail 2, Looking Southeast - Existing View



KOP35 - Torry Ridge Trail 2, Looking Southeast - Following Construction

lony Ridge Iral 2 Truescape'

Figure 3-6: Full Simulation, KOP 35, Regrowth 5 Years after Construction





KOP35 - Torry Ridge Trail 2, Looking Southeast - Proposed View 75' Permanent ROW (5 Year Tree Growth)



Figure 3-7: Full Simulation, KOP 35, Regrowth 15-20 Years after Construction





KOP35 - Torry Ridge Trail 2, Looking Southeast - Proposed View 75' Permanent ROW (15/20 Year Tree Growth)




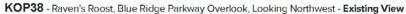


Figure 3-8: Full Simulation, KOP 38, Regrowth Following Construction

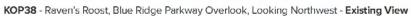




KOP38 - Raven's Roost, Blue Ridge Parkway Overlook, Looking Northwest - Following Construction



Figure 3-9: Full Simulation, KOP 38, Regrowth 5 Years after Construction



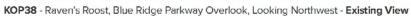


KOP38 - Raven's Roost, Blue Ridge Parkway Overlook, Looking Northwest - Proposed View 75' Permanent ROW (5 Year Tree Growth)

Atlantic see by desire 1, "V. Ju. 10, so year of the control Truescape^{*}



Figure 3-10: Full Simulation, KOP 38, Regrowth 15-20 Years after Construction





KOP38 - Raven's Roost, Blue Ridge Parkway Overlook, Looking Northwest - Proposed View 75' Permanent ROW (15/20 Year Tree Growth)



3 RIDGES MTN

Figure 3-11: Full Simulation, KOP 39, Regrowth Following Construction

KOP 39 (REVISED) - Three Ridges Overlook (REVISED), Looking Southeast - Existing View



KOP 39 (REVISED) - Three Ridges Overlook (REVISED), Looking Southeast - Proposed View: 75' Permanent ROW, 50' Temp. ROW



3 RIDGES MTN

Figure 3-12: Full Simulation, KOP 39, Regrowth 5 Years after Construction

KOP 39 (REVISED) - Three Ridges Overlook (REVISED), Looking Southeast - Existing View



KOP 39 (REVISED) - Three Ridges Overlook (REVISED), Looking Southeast - Proposed View: 75' Permanent ROW, 50' Temp. ROW (5 Year Tree Growth)



3 RIDGES MTN

Figure 3-13: Full Simulation, KOP 39, Regrowth 15-20 Years after Construction



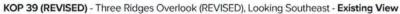


KOP 39 (REVISED) - Three Ridges Overlook (REVISED), Looking Southeast - Proposed View: 75' Permanent ROW, 50' Temp. ROW (15-20 Year Tree Growth)



3 RIDGES MTN

Figure 3-14: Full Simulation, KOP 39, Regrowth 15-20 Years after Construction with Vegetative Restoration





KOP 39 (REVISED) - Three Ridges Overlook (REVISED), Looking Southeast - Proposed View: 75' Permanent ROW, 50' Temp. ROW (15-20 Year Tree Growth with indicative restoration)



The simulations in Figures 3-11, 3-12, and 3-13 show the likely conditions after construction, with no visual mitigation incorporated. Figure 3-14 shows the right-of-way at this location, approximately 15-20 years after construction, with the incorporation of shallow-rooted perennial shrubs within the right-of-way, planted as visual mitigation to break up the linear nature of the gap in forest. With the incorporation of this mitigation, the corridor would remain visible, but would have less contrast with surrounding forested areas.

3.2.5 KOP 40: ANST (Bee Mountain)

Figures 3-15, 3-16, and 3-17 show the full simulation images for KOP 40. Figure 3-18 shows this simulation with the permanent right-of-way outlined in yellow, for viewer clarity. From this KOP, the segment of the ACP corridor within the "seen area" (see Section 2.1) is approximately at MP 160 along Piney Mountain, approximately 2.25 miles from the KOP (within the middleground, as defined by the USFS). The yellow line in Figure 3-18 shows the location of the right-of-way if it could be seen through the existing dense vegetation on Piney Mountain.

The ACP corridor as seen from this location runs west-northwest from Fortunes Point to Beech Grove Road. KOP 40 is located approximately two miles southwest of Fortunes Point. As a result, the corridor primarily runs perpendicular to the view from KOP 40, except for a short north-south segment, just south of the proposed HDD exit. As shown in the simulation images, Project-related changes in color, line, texture, and other characteristics considered in the SMS would be imperceptible from this KOP, even in leaf-off conditions (e.g. in November, when the baseline imagery was captured), due to intervening vegetation.

3.2.6 KOP 64: Shenandoah Mountain Trail Southern Terminus

As discussed in Section 2.1, the route of the ACP changed since KOP 64 was identified and since the completion of the field surveys described in Section 2.3. The ACP corridor would cross the Shenandoah Mountain Trail at approximately MP 98.7. From this location, the right-of-way would extend approximately 200 feet in either direction before turning, effectively ending the view corridor. At the trail's intersection with the right-of-way, the ACP corridor would be a dominant visual feature, although views of the ACP corridor from the trail would only be present within a few hundred feet of the crossing, due to the presence of screening vegetation.

The determination regarding density of vegetation was based on Atlantic's review of aerial photography of the area around KOP 64. Based on this finding, and after consultation with GWNF, no baseline or simulation images of this location were made.

The photography for this viewpoint was captured at 2:04pm, with the sun at an altitude of 29.04 degrees and azimuth of 214.51 degrees. At this location, the sun did not directly illuminate the slope with the proposed ACP corridor.

3.3 USFS CONTINGENCY PLAN SIMULATIONS

To evaluate the potential visual impacts of the contingency plan for the HDD crossing of the BRP and ANST, Atlantic conducted indicative and full simulations from KOPs on the eastern and western side of the crossing area. The results of those simulations are discussed below.

3.3.1 KOP 34: Torry Ridge Trail 1

KOP 34 presents potential views of the BRP HDD contingency corridor from the west. Figure 3-19 shows the full simulation image of the BRP HDD contingency corridor at KOP 34, 15 to 20 years after construction. Figure 3-20 shows this simulation with the permanent right-of-way outlined in yellow, for viewer clarity due to the relatively dark atmospheric conditions during baseline photography and presence of shade at the KOP. From this KOP, the ACP contingency corridor from approximately MP 157 to MP 158 would be visible as a narrow vegetated (but not forested) band on the far side of the Back Creek valley, approximately 1.2 to 2.0 miles to the southeast. The width of the corridor would become narrower, and the contrast with surrounding areas less prominent, as trees and other vegetation reclaim the temporary right-of-way over time. Both of these views are in the middleground, as defined by the USFS.

3.3.2 KOP 40: ANST (Bee Mountain)

Figure 3-21 shows the simulated views of the BRP HDD contingency corridor from KOP 40, 15 to 20 years after construction, while Figure 3-22 shows this simulation with the permanent right-of-way outlined in yellow, for viewer clarity. From this KOP, actual views of the BRP HDD contingency corridor would be minimal to nonexistent, due to a combination of factors, including the distance from the KOP; the presence of dense vegetation, even in leaf-off conditions; and the orientation of the ACP corridor perpendicular to the viewer. The latter factor prohibits any axial views of the corridor (where a gap in trees would be most noticeable), and enables intervening vegetation to screen views.

3.3.3 KOP 65: Devils Knob Overlook

Figure 3-23 shows the full simulation image of the ACP contingency corridor at KOP 65, 15 to 20 years after construction, with the permanent right-of-way outlined in yellow, for viewer clarity. (The fencing shown here has since been replaced.) From this KOP, the corridor, approximately 1.0 mile away, would be blocked by vegetation at the edge of the Devils Knob Overlook. Individual viewers could potentially obtain a view of the contingency corridor by standing at the extreme edge of the overlook (i.e., at the edge of the vegetation, where the slope begins to drop off); however, the typical viewer, standing in the designated overlook area, would not be able to see the contingency corridor (if used) as it would exit the potential directional bore crossing of the BRP on the east side of the Blue Ridge Mountains.

right 5-13. Full Simulation, NOT-40, Regiowill Following Construction

Figure 3-15: Full Simulation, KOP 40, Regrowth Following Construction

KOP40 - Bee Mountain, Appalachian Trail, Looking Northeast - Existing View



KOP40 - Bee Mountain, Appalachian Trail, Looking Northeast - Following Construction



right 5-18: Full Simulation, KOT-40, Kegrowul 5-Years after Construction

Figure 3-16: Full Simulation, KOP 40, Regrowth 5 Years after Construction





KOP40 - Bee Mountain, Appalachian Trail, Looking Northeast - Proposed View 75' Permanent ROW (5 Year Tree Growth)



Figure 3-17: Full Simulation, KOP 40, Regrowth 15-20 Years after Construction





KOP40 - Bee Mountain, Appalachian Trail, Looking Northeast - Proposed View 75' Permanent ROW (15/20 Year Tree Growth)




Figure 3-18: Full Simulation, KOP 40, Regrowth 15-20 Years after Construction, Permanent ROW Outlined

Figure 3-19: Full Simulation, KOP 34, Contingency Plan

Viewpoint KOP34 - Torry Ridge Trail 1, Looking Southeast - Existing View



Viewpoint KOP34 - Torry Ridge Trail 1, Looking Southeast - Proposed View



Figure 3-20: Full Simulation, KOP 34, Contingency Plan, Permanent ROW Outlined





Viewpoint KOP34 - Torry Ridge Trail 1, Looking Southeast - Proposed View (Right Of Way Overlayed)



Figure 3-21: Full Simulation, KOP 40, Contingency Plan





Viewpoint KOP40 - Bee Mountain, Appalachian Trail, Looking Northeast - Proposed View



Figure 3-22: Full Simulation, KOP 40, Contingency Plan, Permanent ROW Outlined



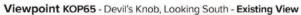


Viewpoint KOP40 - Bee Mountain, Appalachian Trail, Looking Northeast - Proposed View (Right Of Way Overlayed)

Truescape'



Figure 3-23: Full Simulation, KOP 65, Contingency Plan, Permanent ROW Outlined





Viewpoint KOP65 - Devil's Knob, Looking South - Proposed View (Right Of Way Overlayed)



T-60

Page intentionally left blank.

3.4 ANST FULL VISUAL SIMULATIONS

Atlantic conducted full visual simulations of eight KOPs associated with the ANST, as listed in Table 2-2, using the TrueView methodology described in Section 2.4.2. As indicated in Table 2-2, KOP ANST 01 provided no view of the ACP corridor at all, due to topography and direction of the only possible sight line. The subsections below present the simulations for the other ANST KOPs, showing the ACP corridor as it would be seen from each of these KOPs. This includes imagery of existing conditions, as well as separate simulations of views one growing season following construction, and approximately 5 years and 15 to 20 years following construction. High-resolution, large-format versions of these simulations are provided in Appendix B.

3.4.1 KOP ANST 02: Humpback Rocks

Figure 3-24, 3-25, 3-26, and 3-27 show the full simulation images for KOP ANST 02. Figure 3-25 shows this simulation with the permanent right-of-way outlined in yellow, for viewer clarity. From this KOP, the segment of the ACP corridor within the "seen area" (see Section 2.1) is approximately MP 152-154, and located approximately 3 to 4 miles from the KOP. As shown in the Figures, due to existing vegetation patterns in the vicinity of the ACP corridor, Project-related changes in color, line, texture, and other visual characteristics would be minimally perceptible from this KOP, and would be indistinguishable from other development and evidence of human activity already within the view. The corridor would become even less prominent as trees and other vegetation reclaim the temporary right-of-way over time.

3.4.2 KOP ANST 03: Battery Cliffs

Figure 3-28, 3-29, 3-30, and 3-31 show the full simulation images for KOP ANST 03. Figure 3-29 shows this simulation with the permanent right-of-way outlined in yellow, for viewer clarity. From this KOP, the segment of the ACP corridor within the "seen area" (see Section 2.1) is approximately MP 152-154, and located approximately 2.5 to 4 miles from the KOP. As shown in the Figures, only a short portion of the cleared pipeline corridor would be visible and clear of tree cover and at this distance, and views would be fairly minimal and not noticeable. Project-related changes in color, line, texture, and other visual characteristics would be minimally perceptible from this KOP. The ACP corridor would generally be indistinguishable from other development and evidence of human activity within the view.

3.4.3 KOP ANST 04: Laurel Springs

Figure 3-32, 3-33, 3-34, and 3-35 show the full simulation images for KOP ANST 04. Figure 3-33 shows this simulation with the permanent right-of-way outlined in yellow, for viewer clarity. From this KOP, the segment of the ACP corridor within the "seen area" (see Section 2.1) is approximately MP 152-154, and located approximately 2 to 4 miles from the KOP. As demonstrated by the yellow "indicative overlay" in Figure 3-32, the view of the right-of-way from this KOP would be blocked by vegetation, particularly during leaf-on conditions. A viewer standing slightly to the left of the location depicted in the Figures could see more of the right-of-way, but generally only during leaf off conditions. From such a view, project-related changes in color, line, texture, and other visual characteristics would be minimally perceptible

from this KOP, and would be indistinguishable from other development and evidence of human activity already within the view.

3.4.4 KOP ANST 05: Cedar Cliffs

Figure 3-36, 3-37, and 3-38 show the full simulation images for KOP ANST 05. From this KOP, the ACP corridor would be clearly visible as a narrow band of vegetated open land to the east of Torry Ridge (the mountain feature in the left-center of the image) and between two large cleared agricultural fields, approximately from MPs 153 to 156 (from right to left). The corridor is located approximately 0.8 mile from the Cedar Cliffs location on the ANST (KOP ANST 05) at its closest point (bottom-center of the images, corresponding approximately to MP 155), with MP 152 approximately 3 miles away (center of the images, approaching the horizon). The appearance of the corridor would be similar to the cleared areas along Back Creek and Mount Torry Road, closer to the base of Torry Ridge. As shown in the Figures, Project-related changes in color, line, texture, and other characteristics considered in the SMS would be apparent to the viewer, although these changes would not dominate the view. The corridor would become less prominent over time, as vegetation reclaims the temporary right-of-way, as demonstrated in Figure 3-38.

3.4.5 KOP ANST 06: Little Ravens Roost

Figure 3-39, 3-40, and 3-41 show the full simulation images for KOP ANST 06. From this KOP, the ACP corridor would be visible as a narrow band of vegetated open land wrapping around Torry Ridge (the mountain feature in the approximate center of the image), approximately from MPs 152 to 156 (from right to left). The corridor is approximately 0.65 mile from KOP ANST 06 at its closest point (bottom-center of the image, corresponding approximately to MP 155), with MP 152 approximately 3.3 miles away (middle-right of the images, approaching the horizon). The appearance of the corridor would be similar to the cleared areas along Back Creek and Mount Torry Road, closer to the base of Torry Ridge. As shown in the Figures, Project-related changes in color, line, texture, and other characteristics considered in the SMS would be apparent to the viewer, and would be a new and prominent element of the view. The corridor would become less prominent over time, as vegetation reclaims the temporary right-of-way.

Figure 3-24: Full Simulation, KOP ANST 02, Regrowth Following Construction





ANST 02 - Humpback Rocks, Looking Northwest - Proposed View: 75' Permanent ROW, 50' Temp. ROW





Figure 3-25: Full Simulation, KOP ANST 02, Regrowth Following Construction, Permanent ROW Outlined



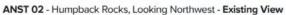


ANST 02 - Humpback Rocks, Looking Northwest - Indicative Overlay: 75' Permanent ROW, 50' Temp. ROW





Figure 3-26: Full Simulation, KOP ANST 02, Regrowth 5 Years after Construction





ANST 02 - Humpback Rocks, Looking Northwest - Proposed View: 75' Permanent ROW, 50' Temp. ROW (5 Year Tree Growth)

Tigure 3-27. Fun Simulation, KOT Arts) 02, Regrowth 13-20 Fun and Construction

Figure 3-27: Full Simulation, KOP ANST 02, Regrowth 15-20 Years after Construction





ANST 02 - Humpback Rocks, Looking Northwest - Proposed View: 75' Permanent ROW, 50' Temp. ROW (15-20 Year Tree Growth)



Figure 3-28: Full Simulation, KOP ANST 03, Regrowth Following Construction





ANST 03 - Battery Cliffs, Looking West-Northwest - Proposed View: 75' Permanent ROW, 50' Temp. ROW



Figure 3-29: Full Simulation, KOP ANST 03, Regrowth Following Construction, Permanent KOW Outlined

Figure 3-29: Full Simulation, KOP ANST 03, Regrowth Following Construction, Permanent ROW Outlined





ANST 03 - Battery Cliffs, Looking West-Northwest - Indicative Overlay: 75' Permanent ROW, 50' Temp. ROW



Figure 3-30: Full Simulation, KOP ANST 03, Regrowth 5 Years after Construction

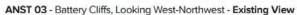




ANST 03 - Battery Cliffs, Looking West-Northwest - Proposed View: 75' Permanent ROW, 50' Temp. ROW (5 Year Tree Growth)



Figure 3-31: Full Simulation, KOP ANST 03, Regrowth 15-20 Years after Construction





ANST 03 - Battery Cliffs, Looking West-Northwest - Proposed View: 75' Permanent ROW, 50' Temp. ROW (15-20 Year Tree Growth)



Figure 3-32: Full Simulation, KOP ANST 04, Regrowth Following Construction





ANST 04 - Laurel Springs, Looking Northwest - Proposed View: 75' Permanent ROW, 50' Temp. ROW





Figure 3-33: Full Simulation, KOP ANST 04, Regrowth Following Construction, Permanent ROW Outlined





ANST 04 - Laurel Springs, Looking Northwest - Indicative Overlay: 75' Permanent ROW, 50' Temp. ROW

Figure 3-34: Full Simulation, KOP ANST 04, Regrowth 5 Years after Construction





ANST 04 - Laurel Springs, Looking Northwest - Proposed View: 75' Permanent ROW, 50' Temp. ROW (5 Year Tree Growth)



right 5-50. Full Simulation, KOT ATOT (94, Regrowth 15-20 Tears area Construction

Figure 3-35: Full Simulation, KOP ANST 04, Regrowth 15-20 Years after Construction





ANST 04 - Laurel Springs, Looking Northwest - Proposed View: 75' Permanent ROW, 50' Temp. ROW (15-20 Year Tree Growth)





Figure 3-36: Full Simulation, KOP ANST 05, Regrowth Following Construction





ANST 05 - Cedar Cliffs B, Looking Northwest - Proposed View: 75' Permanent ROW, 50' Temp. ROW





Figure 3-37: Full Simulation, KOP ANST 05, Regrowth 5 Years after Construction





ANST 05 - Cedar Cliffs B, Looking Northwest - Proposed View: 75' Permanent ROW, 50' Temp. ROW (5 Year Tree Growth)





Figure 3-38: Full Simulation, KOP ANST 05, Regrowth 15-20 Years after Construction





ANST 05 - Cedar Cliffs B, Looking Northwest - Proposed View: 75' Permanent ROW, 50' Temp. ROW (15-20 Year Tree Growth)

Truescape[®]

Figure 3-39: Full Simulation, KOP ANST 06, Regrowth Following Construction





ANST 06 - Little Ravens Roost A, Looking West-Northwest - Proposed View: 75' Permanent ROW, 50' Temp. ROW





Figure 3-40: Full Simulation, KOP ANST 06, Regrowth 5 Years after Construction





ANST 06 - Little Ravens Roost A, Looking West-Northwest - Proposed View: 75' Permanent ROW, 50' Temp. ROW (5 Year Tree Growth)

Figure 3-41: Full Simulation, KOP ANST 06, Regrowth 15-20 Years after Construction





ANST 06 - Little Ravens Roost A, Looking West-Northwest - Proposed View: 75' Permanent ROW, 50' Temp. ROW (15-20 Year Tree Growth)



3.4.6 KOP ANST 07: Sherando Valley

Figures 3-42, 3-43, 3-44 and 3-45 show the full simulation images for KOP ANST 07. Figure 3-43 shows this simulation with the permanent right-of-way outlined in yellow, for viewer clarity. From this KOP, cleared areas of the ACP corridor would be intermittently and only slightly visible among foliage during leaf-off conditions (as shown in the Figures), but would likely be totally obscured during leaf-on conditions. This is because this KOP viewing area is primarily covered in and within mature forest cover. The partially visible segments of the right-of-way correspond to approximately MPs 152 through 157. The corridor is approximately 0.5 mile from KOP ANST 07 at its closest point (bottom-center of the images, corresponding approximately to MP 156.5), with MP 152 approximately 4 miles away (center of the images, approaching the horizon). The appearance of the corridor would be similar to, but less distinct than the cleared areas along Back Creek and Mount Torry Road, closer to the base of Torry Ridge. The corridor would become less prominent over time, as vegetation reclaims the temporary right-of-way.

3.4.7 KOP ANST 08a: Three Ridges Overlook, North

Figures 3-46, 3-47, 3-48, and 3-49 show the full simulation images for KOP ANST 08a. As shown in the figures, observers would have a nearly axial view (facing southeast and down the right-of-way) of the ACP corridor at approximately MP 159 as it climbs over Piney Mountain, just south of Atlantic's proposed HDD. This segment of the corridor, which is not within the GWNF, would be approximately 0.75 to 1.0 mile from the viewer. The simulation in Figures 3-46, 3-47, and 3-48 show the likely conditions after construction, with no visual mitigation incorporated. With no mitigation, shortly after construction, the ACP corridor would be visible axially and prominently as a "stripe" for all viewers at the top of Piney Mountain. The grassy corridor would contrast with surrounding forest in terms of color (grasses would generally be lighter than trees, even during leaf-off conditions) and vegetative texture, and would introduce a linear feature inconsistent with the existing landscape.

As with other visible segments of the corridor, regrowth in the temporary right-of-way would reduce visual contrast over time. Figure 3-49 shows the right-of-way at this location, approximately 15-20 years after construction, with the incorporation of shallow-rooted perennial shrubs within the right-of-way, planted as visual mitigation to break up the linear nature of the corridor. The combination of these plantings, which would occur soon after completion of construction, and natural regrowth in the temporary right-of-way would significantly reduce contrast between the corridor and surrounding forest, in terms of color and texture, and would reduce the prominence of the corridor's linear character.

3.4.8 KOP ANST 08b: Three Ridges Overlook, South

Figures 3-50, 3-51, 3-52, and 3-53 show the full simulation images for KOP ANST 08b. Views and visual contrast from this location (approximately 200 feet southwest of ANST 8a), as shown in Figures 3-50, 3-51, and 3-52 would be similar to those described for KOP ANST 8a. This segment of the corridor, which is not within the GWNF, would be approximately 0.75 to 1.0 mile from the viewer.

With no mitigation, shortly after construction, the ACP corridor would be visible axially and prominently as a "stripe" for all viewers at the top of Piney Mountain. The grassy corridor would contrast with surrounding forest in terms of color (grasses would generally be lighter than trees, even during leaf-off conditions) and vegetative texture, and would introduce a linear feature inconsistent with the existing landscape.

As with other visible segments of the corridor, regrowth in the temporary right-of-way would reduce visual contrast over time. Figure 3-53 shows the right-of-way at this location, approximately 15-20 years after construction, with the incorporation of shallow-rooted perennial shrubs within the right-of-way, planted as visual mitigation to break up the linear nature of the corridor. As discussed for KOP 08a, the combination of these plantings and natural regrowth in the temporary right-of-way would significantly reduce contrast between the corridor and surrounding forest, in terms of color and texture, and would reduce the prominence of the corridor's linear character.

3.5 SSF FULL VISUAL SIMULATIONS

Atlantic conducted full visual simulations of seven KOPs associated with the SSF, as listed in Table 2-3, using the TrueView methodology described in Section 2.4.2. As indicated in Table 2-2, KOP SSF 03 provided no view of the ACP corridor at all, due to steep topography and tree cover. The subsections below present the simulations, which show the ACP corridor as it would be seen from each of these KOPs. This includes imagery of existing conditions, as well as separate simulations of views one growing season following construction, and approximately 5 years and 15 to 20 years following construction. High-resolution, large-format versions of these simulations are provided in Appendix B.

3.5.1 KOP SSF 01: Greenbrier River Crossing

Figures 3-54, 3-55, and 3-56 show the full simulation images for KOP SSF 01. From this KOP, located on the Greenbrier Trail adjacent to the Greenbrier River, the ACP corridor would be clearly visible at approximately MP 76.5, approximately 0.2 mile away, as it climbs southeastward from the Greenbrier River. Following construction, trail users, including cyclists and pedestrians, would cross directly over the right of way, although the cleared corridor on the opposite (west) side of the river would be the most distinct visible evidence of the corridor. As shown in the Figures, regrowth in the temporary right-of-way would reduce the scale of the right-of-way, and foliage on the trees adjacent to the river could partially screen views of the corridor at this KOP during leaf-on conditions; however, the right-of-way would remain a distinct visual feature, particularly for people using the Greenbrier trail along the west side of the river. The corridor would become narrower, but not meaningfully less distinct, over time, with regrowth of vegetation in the temporary right-of-way. This KOP, and the land visible from it, are adjacent to, but are not within the SSF.

3.5.2 KOP SSF 02: Public Road 1/8

Figure 3-57 shows the full simulation images for KOP SSF 02, immediately following construction, and shows the permanent right-of-way outlined in yellow, for viewer clarity. The segment of the ACP represented by the yellow overlay corresponds to approximately MP 77.5,

and would be 0.4 mile away through dense forest from the viewer at its closest point. The yellow overlay in Figure 3-57 shows the location of the right-of-way if it could be seen through the existing dense mature state forest lands. As shown in the Figures, this vegetation makes Project-related changes in color, line, texture, and other visual characteristics imperceptible from this KOP, even in leaf-off conditions (e.g., in late November, when the baseline imagery was captured).

3.5.3 KOP SSF 04: Loop Road

Figure 3-58 shows the full simulation images for KOP SSF 04, immediately following construction, and shows the permanent right-of-way outlined in yellow, for viewer clarity. The segment of the ACP represented by the yellow overlay corresponds to approximately MP 77.5, and would be 0.4 mile away from the viewer at its closest point. As shown in Figure 3-58, the view of the right-of-way would be entirely blocked by existing dense mature forest vegetation, even in leaf-off conditions (e.g., in November, when the baseline imagery was captured).

3.5.4 KOP SSF 05: Allegheny Trail

Figures 3-59, 3-60, and 3-61 show the full simulation images for KOP SSF 05. This KOP provides an axial view along the current Allegheny Trail and proposed ACP right-of-way east of MP 78.3, facing east. As shown in the Figures, the right-of-way would be a dominant visual feature in this location, and would remain so even after regrowth of vegetation in the temporary right-of-way.

As a mitigation measure to reduce the visual and recreational impacts associated with the pipeline corridor being collocated with the Allegheny trail in this location, Atlantic has proposed to and is working with the State of West Virginia to relocate the Allegheny Trail in this location, and to pay for vegetation clearing and other activities necessary to establish the new trail route. The State of West Virginia and Seneca State Forest have tentatively agreed to this relocation. As a result, the ACP would cross the relocated Allegheny Trail perpendicularly at approximately MP 78.1 (at the location of KOP 45—see Table 2-1), rather than being collocated with the trail for approximately 0.3 mile, between MPs 78.1 and 78.4. After trail relocation, KOP SSF 05 would no longer be on the Allegheny Trail. Views at the intersection of the Allegheny Trail and ACP—at MP 78.1—would be comparable to those shown in Figures 3-59 through 3-61.

3.5.5 KOP SSF 06: WV Route 28

Figures 3-62, 3-63, and 3-64 show the full simulation images for KOP SSF 06. From this KOP, the ACP corridor would be visible at approximately MP 79.2, about 0.1 miles away, as it crosses the road. The corridor in this location would appear as a gap in the trees on the right (west) side of the road and another gap in the trees to the east of the agricultural field on the left (east) side of the road. Land to the west is within SSF, while the land to the east is privately owned. Travelers on WV 28 would have an axial view along the corridor, but only at the right-of-way crossing while traveling along the roadway; however, as shown in the Figures, the corridor would be minimally perceptible from viewpoints not at or immediately adjacent to the crossing. As shown in the Figures, regrowth in the temporary right-of-way would further reduce the perceived size of the right-of-way.




Figure 3-42: Full Simulation, KOP ANST 07, Regrowth Following Construction

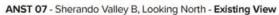




ANST 07 - Sherando Valley B, Looking North - Proposed View: 75' Permanent ROW, 50' Temp. ROW



Figure 3-43: Full Simulation, KOP ANST 07, Regrowth Following Construction, Permanent ROW Outlined





ANST 07 - Sherando Valley B, Looking North - Indicative Overlay: 75' Permanent ROW, 50' Temp. ROW



Figure 3-44: Full Simulation, KOP ANST 07, Regrowth 5 Years after Construction





ANST 07 - Sherando Valley B, Looking North - Proposed View: 75' Permanent ROW, 50' Temp. ROW (5 Year Tree Growth)



Figure 3-45: Full Simulation, KOP ANST 07, Regrowth 15-20 Years after Construction





ANST 07 - Sherando Valley B, Looking North - Proposed View: 75' Permanent ROW, 50' Temp. ROW (15-20 Year Tree Growth)



Figure 3-40. Full Simulation, KOT ANST 603, Regrowth Following Constitution

Figure 3-46: Full Simulation, KOP ANST 08a, Regrowth Following Construction





ANST 08a - Three Ridges North Overlook, Looking South-Southeast - Proposed View: 75' Permanent ROW, 50' Temp. ROW



Tigure 3-47.1 un simulation, NO. Arts a work Constitution

Figure 3-47: Full Simulation, KOP ANST 08a, Regrowth 5 Years after Construction



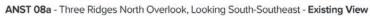


ANST 08a - Three Ridges North Overlook, Looking South-Southeast - Proposed View: 75' Permanent ROW, 50' Temp. ROW (5 Year Tree Growth)





Figure 3-48: Full Simulation, KOP ANST 08a, Regrowth 15-20 Years after Construction





ANST 08a - Three Ridges North Overlook, Looking South-Southeast - Proposed View: 75' Permanent ROW, 50' Temp. ROW (15-20 Year Tree Growth)





Figure 3-49: Full Simulation, KOP ANST 08a, Regrowth 15-20 Years after Construction, with Indicative Restoration





ANST 08a - Three Ridges North Overlook, Looking South-Southeast - Proposed View: 75' Permanent ROW, 50' Temp. ROW (15-20 Year Tree Growth with indicative restoration)





Figure 3-50: Full Simulation, KOP ANST 08b, Regrowth Following Construction





ANST 08b - Three Ridges South Overlook, Looking East-Southeast - Proposed View: 75' Permanent ROW, 50' Temp. ROW





Figure 3-51: Full Simulation, KOP ANST 08b, Regrowth 5 Years after Construction





ANST 08b - Three Ridges South Overlook, Looking East-Southeast - Proposed View: 75' Permanent ROW, 50' Temp. ROW (5 Year Tree Growth)





Figure 3-52: Full Simulation, KOP ANST 08b, Regrowth 15-20 Years after Construction

ANST 08b - Three Ridges South Overlook, Looking East-Southeast - Existing View



ANST 08b - Three Ridges South Overlook, Looking East-Southeast - Proposed View: 75' Permanent ROW, 50' Temp. ROW (15-20 Year Tree Growth)





Figure 3-53: Full Simulation, KOP ANST 08b, Regrowth 15-20 Years after Construction, with Indicative Restoration





ANST 08b - Three Ridges South Overlook, Looking East-Southeast - Proposed View: 75' Permanent ROW, 50' Temp. ROW (15-20 Year Tree Growth with indicative restoration)



Figure 3-54: Full Simulation, KOP SSF 01, Regrowth Following Construction





SSF 01 - Greenbrier River Trail, Looking South - Proposed View: 75' Permanent ROW, 50' Temp. ROW

Truescape[®] 39



Figure 3-55: Full Simulation, KOP SSF 01, Regrowth 5 Years after Construction







Tight 3-30. Full Simulation, NOT 533 VI, Negrowth 13-20 Tears and Constitution

Figure 3-56: Full Simulation, KOP SSF 01, Regrowth 15-20 Years after Construction





SSF 01 - Greenbrier River Trail, Looking South - Proposed View: 75' Permanent ROW, 50' Temp. ROW (15-20 Year Tree Growth)



Figure 3-57: Full Simulation, KOP SSF 02, Regrowth Following Construction, Permanent ROW Outlined



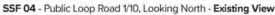


SSF 02 - Public Road 1/8, Looking North-Northwest - Indicative Overlay: 75' Permanent ROW, 50' Temp. ROW



Figure 5-56: Full Simulation, KOF SSF 04, Regrowth Following Construction, Permanent ROW Outlined

Figure 3-58: Full Simulation, KOP SSF 04, Regrowth Following Construction, Permanent ROW Outlined





SSF 04 - Public Loop Road 1/10, Looking North - Indicative Overlay: 75' Permanent ROW, 50' Temp. ROW





Figure 3-59: Full Simulation, KOP SSF 05, Regrowth Following Construction





SSF 05 - Existing Allegheny Trail East, Looking East - Proposed View: 75' Permanent ROW, 50' Temp. ROW





Figure 3-60: Full Simulation, KOP SSF 05, Regrowth 5 Years after Construction





SSF 05 - Existing Allegheny Trail East, Looking East - Proposed View: 75' Permanent ROW, 50' Temp. ROW (5 Year Tree Growth)



Figure 3-61: Full Simulation, KOP SSF 05, Regrowth 15-20 Years after Construction

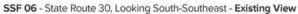




SSF 05 - Existing Allegheny Trail East, Looking East - Proposed View: 75' Permanent ROW, 50' Temp. ROW (15-20 Year Tree Growth)



Figure 3-62: Full Simulation, KOP SSF 06, Regrowth Following Construction





SSF 06 - State Route 30, Looking South-Southeast - Proposed View: 75' Permanent ROW, 50' Temp. ROW



Figure 3-63: Full Simulation, KOP SSF 06, Regrowth 5 Years after Construction





SSF 06 - State Route 30, Looking South-Southeast - Proposed View: 75' Permanent ROW, 50' Temp. ROW (5 Year Tree Growth)





Figure 3-64: Full Simulation, KOP SSF 06, Regrowth 15-20 Years after Construction





SSF 06 - State Route 30, Looking South-Southeast - Proposed View: 75' Permanent ROW, 50' Temp. ROW (15-20 Year Tree Growth)

3.5.6 KOP SSF 07: Michael Mountain

Figure 3-65 shows the full simulation images for KOP SSF 07, immediately following construction, and shows the permanent right-of-way outlined in yellow, for viewer clarity. KOP SSF 07 is located at the highest point along Crestline Trail, which traverses the ridge of Michael Mountain through heavily forested areas. The entire trail is within the forest and, although the trail runs along the ridgeline with multiple outcrops, there are no clear views to the east in the direction of the proposed pipeline right-of-way. The segment of the ACP represented by the yellow overlay corresponds to approximately MP 80.3 to 80.7, and would be 0.3 mile away from the viewer at its closest point. The yellow overlay in Figure 3-65 shows the location of the right-of-way if it could be seen through the existing dense vegetation. As shown in the Figures, this vegetation makes Project-related changes in color, line, texture, and other visual characteristics imperceptible from this KOP, even in leaf-off conditions (e.g., in late November, when the baseline imagery was captured).

3.5.7 KOP SSF 08: WV Route 92

Figures 3-66, 3-67, and 3-68 show the full simulation images for KOP SSF 08. From this KOP, the ACP corridor would be visible at approximately MP 81.1, approximately 0.1 mile away, as it crosses WV 92. The corridor in this location would appear as a gap in the trees on the right (west) side of the road and another gap in the trees to the east of the agricultural field on the left (east) side of the road. Travelers on WV 92 would have a brief axial view along the corridor at the right-of-way crossing; however, as shown in the Figures, the corridor would be minimally perceptible from viewpoints not at or immediately adjacent to the crossing. As shown in the Figures, regrowth in the temporary right-of-way would further reduce the perceived size of the right-of-way. This KOP is approximately 0.6 mile south of the nearest SSF boundary, and is approximately 0.9 mile southeast of the point at which the ACP would cross the SSF boundary.

Page intentionally left blank.





SSF 07 - Michael Ridge, Looking Southeast - Indicative Overlay: 75' Permanent ROW, 50' Temp. ROW



Figure 3-66: Full Simulation, KOP SSF 08, Regrowth Following Construction





SSF 08 - State Route 96, Looking Northwest - Proposed View: 75' Permanent ROW, 50' Temp. ROW



Figure 3-67: Full Simulation, KOP SSF 08, Regrowth 5 Years after Construction





SSF 08 - State Route 96, Looking Northwest - Proposed View: 75' Permanent ROW, 50' Temp. ROW (5 Year Tree Growth)



Figure 3-68: Full Simulation, KOP SSF 08, Regrowth 15-20 Years after Construction





SSF 08 - State Route 96, Looking Northwest - Proposed View: 75' Permanent ROW, 50' Temp. ROW (15-20 Year Tree Growth)



4.0 DISCUSSION OF POTENTIAL IMPACTS

This section discusses the potential visual impacts of the ACP on the Monongahela and George Washington National Forests, the NPS-managed Blue Ridge Parkway and Appalachian National Scenic Trail, and the Seneca State Forest. Visual assessments are based on the visual analyses presented in Section 3.0.

4.1 GEORGE WASHINGTON NATIONAL FOREST AND BLUE RIDGE PARKWAY

4.1.1 USFS Scenic Integrity Objectives

Table 4-1 lists the KOPs in the GWNF for which visual analyses were conducted (see Section 3.0), as well as the SIO present and generally within the viewshed (the area visible to an observer at the KOP). All of the KOPs listed in Table 4-1 have a Concern Level of 1, meaning users are considered to have a high regard for scenery and they value the natural appearing landscape character. Figure 1-2 shows SIOs in the study area within the GWNF. Table 4-2 shows the length of ACP corridor centerline within the GWNF by SIO. Approximately 13.9 miles of the ACP corridor's 14.2 mile crossing of GWNF-owned land would be through areas with medium SIO. The remaining 0.1 mile would be through areas with High SIO (including less than 0.1 mile where there would be no aboveground evidence of the corridor, due to the HDD crossing of the BRP and ANST).

4.1.2 Visual Impacts of the ACP in the GWNF and from the BRP

This section discusses potential visual impacts in the GWNF. Section 4.1.3 discusses the measures that Atlantic will implement to mitigate these measures.

4.1.2.1 Discussion

The 21 KOPs for the GWNF presented in Table 2-1 were intended to be representative of a wide variety of publicly accessible views from USFS-owned land within the GWNF. As described in Section 2.3, only 7 of these 21 KOPs provided potential views of the ACP corridor. Views of the corridor may be available from other locations within GWNF boundaries (although not on USFS-owned land), such as public roads; however, topography and the screening effect of existing forests would greatly limit the number of such views (see Appendix A).

As shown in Figures 3-3 through 3-18, middleground and background views of the ACP corridor would be most likely to occur from the two BRP overlooks and gaps in vegetation along the Torry Ridge Trail. Potential views from the ANST as it crosses the summit of Bee Mountain (KOP 40) would be through existing vegetation. As demonstrated by Figures 3-15 through 3-18, the ACP corridor would be imperceptible from this location. No potential views of the ACP corridor would be available from this location during leaf-on conditions. No views would be available from the summit of Three Ridges Mountain (KOP 41) due to dense mature tree vegetation. Section 4.3 discusses the visual impacts from other locations along the ANST.

Post-construction the ACP corridor would be noticeable to casual observers at most of the modeled KOPs. The degree of contrast introduced by the project will vary by KOP, depending on the distance viewed, the extensiveness of the view and the scale of the right-of-way within that view, the angle of view, the aspect of view, and the terrain upon which the pipeline is located. For some KOPs that view a small area at a relatively close distance to the project area, the pipeline corridor would begin to dominate the characteristic landscape. For KOPs that have a relatively expansive view at a greater distance and with other alterations visible on the landscape, the project is not likely to dominate the characteristic landscape.

The ACP corridor would be visible only from areas with open views of the potential right-of-way where it crosses forested areas. From the Torry Ridge Trail and BRP overlooks, these changes would take the form of a thin linear strip of open land in an otherwise forested area. Depending on the time of year a viewer would see this as a light green, tan, or brown stripe amid darker green (leaf-on) or gray-brown (leaf-off) forest, or a white stripe if snow cover were present.

	Summary of Scenic Integrity Objectives for KOPs					
ID	Location	Scenic Integrity Objective in Viewshed				
34	Torry Ridge Trail 1 (revised location, per Table 2-1)	High				
35	Torry Ridge Trail 2 (revised location, per Table 2-1)	High				
38	Blue Ridge Parkway: Ravens Roost Overlook	Moderate				
39	Blue Ridge Parkway: Three Ridges Overlook	NA^1				
40	ANST: Bee Mountain, near Three Ridges Wilderness	Very High				
64	Shenandoah Mountain Trail near MP 98.7	Moderate				
65	Devil's Knob (Wintergreen Resort)—Contingency only	NA^1				

Scenic Integrity Objectives crossed by ACP in GWNF							
Begin Milepost	End Milepost	Miles Crossed	Scenic Integrity Objective	Begin Milepost	End Milepost	Miles Crossed	Scenic Integrity Objective
83.9	86.7	3.9	Moderate	115.8	116.2	0.4	Moderate
86.8	86.9	0.1	Moderate	116.4	116.5	0.1	Moderate
93.7	94.3	0.7	Moderate	116.8	120.6	3.8	Moderate
96.1	96.3	0.4	Moderate	121.1	122.4	1.3	Moderate
96.5	96.6	0.2	Moderate	122.4	122.7	0.3	Moderate
96.9	97.5	0.8	Moderate	122.7	123.2	0.5	Moderate
99.3	99.7	0.5	Moderate	154.0	155.1	1.1	Moderate
105.9	106.0	0.1	Moderate	158.0	158.1	0.1	$High^1$

as a result, there would be no aboveground evidence of the corridor in this location.

From the BRP Ravens Roost overlook (KOP 38), while the corridor would be visible within the forested area at the base of Torry Ridge (the ridge in the middle of Figure 3-6) and in areas further to the northwest, it would be one of several visible human-made features within the overall view, including roads and buildings. As such, the ACP corridor at KOP 38 would not be inconsistent with NPS management objectives for visual resources.

As viewed from KOP 38, a small portion of the pipeline corridor in the valley is on the GWNF. The pipeline right-of-way mimics the road corridor at the base of Torry Ridge, but will be wider. It will be more highly visible than the road as it sweeps to the north through a forested area where there are no other openings in the immediate vicinity. The length of the pipeline that would be visible is substantial. The contrast in color and line will attract the viewer's eye. The northwest portion of the pipeline closest to the KOP is less visible than the northern portion that is further away. This is due to the height and density of the trees in front of the right-of-way which hinder visibility from KP 38. As the right-of-way continues, turning northwest, the view from the KOP becomes axial, thereby increasing visibility of its width.

The corridor would be visible from the BRP Three Ridges overlook (KOP 39) approximately 0.75 to 1.0 mile from the viewer, in the middleground, as defined by the USFS (although the corridor in this location is not within the GWNF). With no additional vegetative plantings, the ACP corridor would be clearly visible from this location, to a greater degree than from the Ravens Roost overlook (KOP 38) or other KOPs. The corridor here would be a prominent landscape feature. With no mitigation, the ACP corridor at KOP 39 would likely be inconsistent with NPS management objectives for visual resources. Atlantic would plant additional shrubs along the right-of-way, as shown in Figure 3-14. These plantings would help to reduce the contrast between the right-of-way and surrounding areas, and would reduce the inconsistency with NPS management objectives.

Hikers along the southern end of the Shenandoah Mountain Trail would see the ACP corridor crossing in the immediate foreground and foreground, where the ACP crosses the trail. In this location, alteration of the landscape would include permanent replacement of existing forest with open land (typically grasses and low shrubs). This change in vegetation type would dominate the view, and would thus be inconsistent with SMS objectives in this location. As a result of ongoing consultations (see Section 2.1), GWNF concurred with Atlantic's conclusion (based on field surveys and review of aerial photography) that the viewing area for these changes would be relatively small—limited to the area immediately near each intersection of the corridor with an existing road or trail. Outside of this immediate viewing location, trees and terrain (as visible on publicly available aerial photography and topographic maps) would likely minimize or eliminate the ability to see the remainder of the ACP corridor, particularly during leaf-on conditions.

The Shenandoah Mountain Trail crossing is the only known case in the GWNF where the ACP corridor would be visible from USFS-owned land in the immediate foreground or foreground. To the degree that other similar crossings exist, the views and visual effects at such locations would be similar to those described for the Shenandoah Mountain Trail crossing. Middleground and background views and visual effects from other USFS-owned land would be similar in nature to those described above. The ACP pipeline route would have no aboveground facilities within the GWNF except for small, widely-spaced mainline valves.

4.1.2.2 Summary

Based on the discussion above, the relationship between the ACP and SIOs in the GWNF would be as follows:

- Views from Torry Ridge (KOPs 34 and 35) would be somewhat inconsistent with the High SIO assigned to the area of the Blue Ridge Mountains visible from the Torry Ridge KOPs. The changes in form, line, color, texture, and pattern associated with the ACP right-of-way would be somewhat evident (although by no means dominant) on the landscape.
- Views of the ACP corridor from the Ravens Roost overlook (KOP 38) would not be inconsistent with NPS management objectives for visual resources, since the corridor would be one amongst other human-made features on the landscape.
- Views of the ACP corridor from the Three Ridges overlook (KOP 39) would likely be inconsistent with NPS management objectives, given the proximity to the viewer, the axial nature of the view, and the corridor's contrast with the surrounding forest. To mitigate this effect, Atlantic has committed to planting shrubs and other low vegetation in the right-of-way, to reduce visual contrast (see Figure 3-13).
- Views of the ACP corridor from Bee Mountain on the ANST (KOP 40) would be imperceptible.
- Views from KOP 64, the Shenandoah Mountain Trail near MP 98.7, would be inconsistent with the Moderate SIO designation, because views of the right-of-way where it intersects the trail would not be "visually subordinate to" the surrounding landscape character. The extent of such inconsistency would be limited to within a few hundred feet of the intersection location, due to the presence of dense forest.

The majority of GWNF-owned land crossed by the ACP has a Moderate SIO, a designation where human activities may be visible but where natural landscapes should be dominant. The ACP would be consistent with this designation: the corridor would be visible, but would not dominate the view, except in the area immediately surrounding any ACP crossings of public roads or trails.

4.1.3 Mitigation of Visual Impacts in the GWNF

In addition to the site-specific plantings described above for Piney Mountain (visible from KOP 39), Atlantic is considering specific clearing and replanting actions within the GWNF. These mitigation measures are described below.

4.1.3.1 Feathering Vegetation Clearing on the Right-of-Way

At the request of the USFS, on Forest Service lands Atlantic is considering "feathering" the edges of the right-of-way during construction. Feathering the edges of the right-of-way refers to the selective clearing of trees and vegetation at specific locations along the edges of the right-of-way such that existing vegetation, including fully grown trees, are left up to 10 feet within the boundaries of the construction right-of-way to create a visually uneven edge along both sides of the right-of-way. When viewed axially or along the length of the right-of-way at these locations, there are no parallel, straight edges and the cleared right-of-way appears more natural. Atlantic is considering applying this process within long straight line tangents of pipeline corridor where immediate foreground and foreground views (i.e., from trail or road crossings) and middleground and background views (i.e., from highways) of the pipeline corridor would be visible from publicly accessible locations.

If implemented, vegetation that is left standing within the edges of the construction right-of-way would extend 5 to 10 feet into the right-of-way, and would occur periodically along both edges of the right-of way in the selected areas. These areas would be identified and mapped by Atlantic on drawings, and the trees to be left standing would be flagged in the field and reviewed with the Forest Service prior to construction.

4.1.3.2 Replanting the Right-of-Way

Atlantic will replant the entire construction right-of-way with seed mixes that it has selected in consultation with the Forest. These seed mixes consists of a selection of warm season native grasses, some select cool season grasses in steep slope areas, and various native flowering forbs/pollinator species. Where it crosses U.S. Forest Service land, the temporary construction right-of-way will have a nominal width of 125 feet, including the 50-foot-wide permanent right-of-way that is centered on the installed pipeline.

To potentially reduce the visual contrast of the cleared construction right-of-way on Forest Service lands, Atlantic is also considering active replanting of the outer most 20 feet of the working side of the construction right-of-way and the remaining outer 15 feet of the spoil side of the construction right-of-way, including all additional temporary extra workspace areas, with a combination of indigenous tree and shrub seedlings. If replanting is conducted, tree and shrub species, seed stocks, and planting densities used within these areas would be selected based on availability within the project area, as well as consultations with Forest Service staff. Atlantic would monitor the planted areas for successful growth of the seedlings, but would not plan to actively maintain or manage the planted areas, which would allow natural revegetation from surrounding forest species and sprouting of stumps to occur and supplement the growing seedlings.

Additionally, in the area between the edge of the 50-foot-wide permanent right-of-way and the replanted area described above (about 40 feet on the working side of the construction right-of-way), Atlantic will allow the natural regrowth and succession of trees and shrubs following the initial planting of grasses and forbs after construction. During operation of the ACP pipeline, only the 50-foot-wide permanent right-of-way will be periodically mowed and maintained in an herbaceous state.

4.2 MONONGAHELA NATIONAL FOREST

This section discusses potential visual impacts in the GWNF. Section 4.2.3 discusses the measures that Atlantic is considering to mitigate these measures.

4.2.1 USFS Scenic Classes

The ten KOPs for the MNF in Table 2-1 were intended to be representative of a wide variety of publicly accessible views within the forest; however, field surveys (see Section 2.2) determined that none of these KOPs offered potential views of the ACP corridor, due to existing vegetation. Figure 1-4 shows Scenic Classes in the study area within the MNF, while Table 4-3 shows the length of the ACP corridor centerline within USFS-owned portions of the MNF by Scenic Class. Of the approximately 6.9 miles of USFS-owned land crossed by the ACP in the MNF, approximately 5.8 miles would be through areas with high scenic value, another 1.1 miles would be through areas with medium-high scenic value, and less than 0.1 mile would be through an area with medium scenic value.

	TABLE 4-3						
Summary of Scenic Classes crossed by ACP in MNF							
Begin Milepost	End Milepost	Miles Crossed	Scenic Class ¹				
71.2	71.5	0.6	2				
73.1	73.6	0.9	2				
80.4	80.6	0.3	2				
80.6	80.6	0.1	3				
80.7	80.9	0.3	2				
81.2	81.3	0.1	2				
81.3	81.4	0.1	3				
81.4	81.4	0.1	2				
81.4	81.8	0.6	3				
81.8	83.2	2.6	2				
83.2	83.3	0.2	3				
83.3	83.6	0.5	2				
83.6	83.7	0.1	3				
83.7	83.9	0.4	2				
83.9	83.9	<0.1	4				
Scenic classes correspond t	o the following general definitions:						
2 "high" scenic value.							
3 "medium-high" scenic valu	e.						
4 "medium" scenic value.							

4.2.2 Visual Impacts of the ACP in the MNF

Views of the ACP corridor may be available from USFS-owned land within the MNF, aside from the KOPs identified in Table 2-1. Middleground and background views of the ACP

Mapping provided by USFS includes Scenic Class designations for the entire MNF, including USFS-owned land and private land not owned or managed by USFS.

corridor would be particularly sporadic in the MNF due to screening from existing forest. To the degree that such views exist, visual effects in such locations would be similar in nature to those described for the KOPs in the GWNF.

Views of the ACP corridor within the MNF would be most likely to occur where the corridor crosses or is collocated with a public road or trail in forested areas (although few such instances appear to exist on USFS-owned land). In such cases, alteration of the landscape would occur in the immediate foreground and foreground, where existing forest would be permanently replaced with open land (typically grasses and low shrubs), which would become narrower as regrowth occurs along the temporary right-of-way. The change in vegetation type would dominate the view, particularly where viewers are able to look down the axis of the ACP corridor. The viewing area for these changes would be relatively small—limited to the area immediately near each intersection of the corridor with an existing road or trail. Outside of this immediate viewing location, trees and terrain would likely minimize or eliminate the ability to see the ACP corridor, particularly during leaf-on conditions. The ACP pipeline route would have no aboveground facilities within the MNF except for small, widely-spaced mainline valves.

As discussed in Section 4.2.1, a portion of the ACP corridor would cross areas of the MNF with high Scenic Class designations. For purposes of analysis, this VIA assumes that a high or very high Scenic Class designation carries the same management intent as a High SIO designation: changes in landscape character associated with the ACP or other human activities are intended to be imperceptible.

In locations where the ACP crosses areas with high Scenic Class designations on MNF lands, the ACP would be inconsistent with MNF scenery management goals. In such locations, the removal of forest along the corridor would be clearly visible for observers at that location. That finding notwithstanding, public opportunities to view the ACP corridor from or on USFS-owned land within the MNF are limited. No such locations were identified through this process.

4.2.3 Mitigation of Visual Impacts in the MNF

In addition to the site-specific plantings described above for Piney Mountain (visible from KOP 39), Atlantic is considering specific clearing and replanting actions to mitigate the Project's visual impacts in the MNF. These potential mitigation measures are the same as those described for the GWNF in Section 4.1.3.

4.3 VISUAL IMPACTS OF THE ACP CONTINGENCY PLAN

Under the HDD Contingency Plan, the ACP corridor would cross the BRP and ANST via a shorter, shallower tunnel. The right-of-way on the ground surface above this tunnel, including the crossing of the BRP and ANST, would not be disturbed or affected. Views of the corridor from other segments of the BRP and ANST would be similar to those under the Proposed Action, except that the extent of the cleared corridor on either side of the Blue Ridge would appear to be slightly longer.

As shown in the simulations in Figures 3-19 through 3-23, the contingency crossing area corridor would be visible from KOPs to the west of the crossing (i.e., Torry Ridge), but not from

KOPs to the east of the crossing. Comparing Proposed Action and contingency plan simulations from KOP 34 (Torrey Ridge) and KOP 40 (Bee Mountain) shows that the incremental difference in disturbed area during operations between Proposed Action and contingency plan is minimal. As with the proposed action, views of the ACP contingency corridor from KOP 40 would be minimal and only available during leaf-off conditions. Viewers on the ANST and BRP would not experience any changes in scenery conditions at the ACP crossing under either scenario. As a result, the visual impacts of the contingency plan would be essentially the same as the visual impacts of the proposed action.

4.4 APPALACHIAN NATIONAL SCENIC TRAIL AND SENECA STATE FOREST

4.4.1 National Park Service Visual Impact Considerations

As described in Section 1.3, there are no NPS management designations or visual impact guidance specific to the ANST. The ACP would drill under a segment of the ANST (approximately at MP 158.1) on GWNF land with a High SIO designation. (This crossing is adjacent to a segment of the BRP that is within the Scenic Character management zone, a designation whose objectives are generally consistent with High to Medium SIO). KOPs ANST 05, 06, and 07 are also on GWNF land with a High SIO designation, while KOPs ANST 02, 03, and 04 are near GWNF lands with High SIO designations. KOPs ANST 08a and 08b are part of the BRP; the management objectives for these locations are the same as for KOP 39 (the BRP's Scenic Character management designation), as discussed in Section 4.1.2.

Figure 1-4 shows Scenic Classes in the study area within the MNF, including for the SSF, which is within the MNF Proclamation Boundary, but is not owned by the USFS. Table 4-4 shows the length of the ACP corridor centerline within the SSF by Scenic Class. Of the approximately 3.3 miles of the SSF crossed by ACP, approximately 2.3 miles would be through areas with very high or high scenic value, another 0.4 mile would be through areas with medium or medium-high scenic value, and approximately 0.6 mile would be through areas with medium-low or very low scenic value.

Another 1.4 mile of the centerline would cross areas near, but not within SSF, which are visible from the KOPs listed in Section 3.5. These segments would cross approximately 3.4 miles of land with high or very high scenic value, 0.5 mile of land with medium-high or medium scenic value, 0.1 mile of land with medium-low scenic value, and 0.7 mile of very low scenic value.

4.4.2 Visual Impacts of the ACP on the ANST

4.4.2.1 Discussion of Impacts

The nine KOPs (including KOP 8a and 8b) for the ANST were identified by the ATC and NPS, and are intended to be representative of a wide variety of publicly accessible views from the ANST. As listed in Table 2-2, there is no view of the ACP from KOP ANST 01 (Afton Mountain), due to intervening topography and direction of view.

As shown in Figures 3-24 through 3-32, the corridor would be barely perceptible from KOPs ANST 02, 03, and 04, and would generally be visible from middleground distances (up to four miles away, as defined by the USFS) As shown in Figures 3-24 through 3-32, due to existing vegetation patterns, the corridor's contrast in color and line would be difficult to distinguish from, would be generally consistent with the surrounding landscape—which includes roads, buildings, and cleared agricultural lands—and would not meaningfully affect the character of the existing landscape. Some views of the corridor may only be present during leaf-off conditions. As such, the corridor would not be inconsistent with nearby High SIO designations.

TABLE 4-4						
Summary of Scenic Classes crossed by ACP in SSF ¹						
Begin Milepost	End Milepost	Miles Crossed	Scenic Class ²			
76.6	76.9	0.3 3	1 and 2			
76.9	77.0	0.1	1 and 2			
77.0	77.1	0.1	3			
77.1	77.2	0.1	5			
77.2	77.3	0.1	7			
77.3	77.4	0.1	3 and 4			
77.4	78.7	1.3	2			
78.7	78.8	0.1	3			
78.8	79.2	0.4	7			
79.2	79.4	0.2 3	7			
79.4	79.5	0.1	3			
79.5	80.4	0.9	2			
80.4	80.6	0.2 3	2			
80.6	80.7	0.1 3	3			
80.7	81.3	0.6^{3}	2			

MNF has identified Scenic Classes for all areas within its Proclamation Boundary. While the SSF is within the MNF Proclamation Boundary, it is not owned by USFS.

- 1 "very high" scenic value
- 2 "high" scenic value.
- 3 "medium-high" scenic value.
- 4 "medium" scenic value
- 5 "medium-low" scenic value
- 7 "very low" scenic value
- Segment is not within SSF, but may be visible from one or more KOP.

The ACP corridor would be clearly visible from KOPs ANST 05 (Cedar Cliffs) and ANST 06 (Little Ravens Roost). As shown in Figures 3-33 through 3-38, views from these locations would be similar to but closer to the corridor than the views described for KOP 38 (BRP Ravens Roost Overlook—see Section 4.1.2 and Figure 3-6). The corridor would be visible within the forested area at the base of Torry Ridge (the ridge in the middle of the Figures), approximately 0.6 mile from the viewer at the closest location, within the middleground, as defined by the USFS.

KOPs ANST 05 and 06 are on land with High SIO designation, although the corridor is not on USFS land. In such instances, the KOPs are considered to be located on Concern Level 1

² Scenic classes correspond to the following general definitions:

National Scenic Trail. From these locations, the corridor would be clearly visible, and would be a prominent new feature within the view, although trees along the southeast side of the corridor, closer to KOP would obscure views of this portion of the corridor. Although the corridor is as close as 0.65 mile from KOP ANST 06, this closest segment would be viewed from a perpendicular angle. The closest axial view would be near MP 154, approximately 1.0 mile from KOP ANST 05 and 1.3 miles from KOP ANST 06. On its own, the corridor would be inconsistent with the High SIO designation's intent of preserving apparently "intact" landscapes; however, the landscapes in question are not on USFS-owned land, and are already affected by human activity, including linear features such as roads, as well as buildings and cleared agricultural areas. Within this context, the ACP corridor would not be inconsistent with USFS management intent, particularly as vegetation and trees regrow over time in the temporary right-of-way, reducing the scale of the corridor.

As shown in Figures 3-39 through 3-41, the ACP corridor at KOP ANST 07 would be only slightly visible through scattered vegetation in leaf-off-conditions, but likely would not be visible during leaf-on conditions. To the degree that it is visible (approximately 0.5 mile from the viewer, within the middleground, as defined by the USFS), the corridor would be similar in appearance to, but less prominent than the cleared corridor created by Mount Torrey Road, just above the corridor in the Figures. As a result of this limited contrast, the corridor in this location would not be inconsistent with the High SIO designation.

The ACP corridor would be clearly visible from KOPs ANST 8a and 8b (Figures 3-42 through 3-49), at the BRP Three Ridges Overlook, where the ANST crosses the BRP. Views here would be similar to those described for KOP 39 (see Section 4.1.2): the corridor would be visible approximately 0.75 to 1.0 mile from the viewer, in the middleground, as defined by the USFS. Viewers at the Three Ridges Overlook would have an axial view along the corridor, approximately at eye level, at the crest of a ridge. As a result, with no additional vegetative plantings, the ACP corridor would be clearly visible from this location, and would have a more distinct contrast with the surrounding landscape than is the case at other KOPs on the ANST. For example, KOP ANST 05 also offers a clear axial view of the corridor approximately 1.0 mile away; however, the corridor at that location would be within a larger and more complex vegetated and forested landscape, and would not be visible on the horizon.

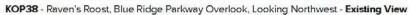
With no mitigation, the ACP corridor at KOP 39 would likely be inconsistent with NPS management objectives for visual resources. Atlantic would plant additional shrubs along the right-of-way, as shown in Figure, 3-14. These plantings would help to reduce the contrast between the right-of-way and surrounding areas, and would reduce—but not eliminate—the inconsistency with NPS management objectives.

4.4.2.2 Mitigation of Impacts

The site-specific plantings described in Section 4.1.3 for Piney Mountain (visible from KOP 39), will mitigate impacts on views from KOP ANST 08a and 08b. In addition, Atlantic will actively replant the entire construction right-of-way visible from KOPs 38 (Ravens Roost), ANST 05 (Cedar Cliffs) and ANST 06 (Little Ravens Roost) with a combination of indigenous tree and shrub seedlings, leaving a 50-foot-wide permanent right-of-way, centered on the installed pipeline (compared to a nominal 75-foot-wide permanent right-of-way along the

remainder of the corridor). Figures 4-1 and 4-2 show the full simulation images for KOP 38 with a 50-foot-wide permanent right-of-way, instead of the 75-foot-wide right of way shown in the simulation images in Section 3. This image is representative of the visual mitigation effects from ANST viewpoints effects resulting from a 50-foot-wide permanent right-of-way.

Figure 4-1: Full Simulation, KOP 38, Regrowth 5 Years after Construction, 50-foot-wide Permanent Right-of-Way



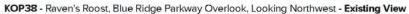


KOP38 - Raven's Roost, Blue Ridge Parkway Overlook, Looking Northwest - Proposed View 50' Permanent ROW (5 Year Tree Growth)

Reven's Roost, Blue Ridge Parkway Overlook

right #2. This Similation, NOT 30, Regional 13-20 Tears and Construction, So-note-mad Permanent Region-way

Figure 4-2: Full Simulation, KOP 38, Regrowth 15-20 Years after Construction, 50-foot-wide Permanent Right-of-Way





KOP38 - Raven's Roost, Blue Ridge Parkway Overlook, Looking Northwest - Proposed View 50' Permanent ROW (15/20 Year Tree Growth)

Atlantic

Tree and shrub species and planting densities used within these areas would be selected based on availability within the project area, as well as consultations with Forest Service staff. Atlantic would monitor the planted areas for successful growth of the seedlings, but would not plan to actively maintain or manage the planted areas, which would allow natural revegetation from surrounding forest species and sprouting of stumps to occur and supplement the growing seedlings. During operation of the ACP pipeline, only the 50-foot-wide permanent right-of-way will be periodically mowed and maintained in an herbaceous state.

4.4.3 Visual Impacts of the ACP in SSF

The eight KOPs for the SSF were identified by the NPS, and are intended to be representative of a wide variety of publicly accessible views from the ANST.

As listed in Table 2-2, there is no view of the ACP from KOP SSF 03, due to intervening topography and vegetation. As shown in Figures 3-53, 3-54, and 3-61, views of the corridor from KOPs SSF 02, 04, and 07 (respectively) are effectively blocked by intervening vegetation. The ACP would have no visual impact in these locations.

Observers at from KOP SSF 01 would have a relatively clear view of the corridor as it climbs from the Greenbrier River toward the SSF. Because this KOP is not within, and does not have a meaningful view of the SSF or other federal or state lands, visual resources management considerations are not applicable here.

Among the SSF viewpoints, the clearest views of the ACP corridor would be from KOP SSF 05 (Figures 3-55 through 3-57), along the Allegheny Trail. As described in Section 3.5.4, the trail in this location would be relocated; nonetheless, the simulations in the Figures are consistent with what a viewer might see at the nearest Allegheny Trail crossing: alteration of the landscape would occur in the immediate foreground and foreground, where existing forest would be permanently replaced with a linear stretch of open land (typically grasses and low shrubs), which would become narrower as regrowth occurs along the temporary right-of-way. The change in vegetation type would dominate the view, particularly where viewers are able to look down the axis of the ACP corridor. The viewing area for these changes would be relatively small—limited to the area immediately near each intersection of the corridor with an existing road or trail. Outside of this immediate viewing location, trees and terrain would likely minimize or eliminate the ability to see the ACP corridor, particularly during leaf-on conditions.

MNF has identified the area around KOP ANST 05 as being in Scenic Class 2, equivalent to "high" scenic value. The ACP corridor at the trail crossing would be generally inconsistent with this designation, although this inconsistency would apply to a limited area as described above.

As shown in Figures 3-58 through 3-60 (KOP SSF 06) and Figures 3-62 through 3-64 (KOP SSF 08), views of corridor crossings of roadways would be minimally distinguishable, even at relatively close range. At the crossing itself, observers would have axial views along the corridor, where alteration of the landscape (replacement of trees with low vegetation) would be dominant, even after trees and other vegetation reclaim the temporary right-of-way. The viewing area for these changes would be relatively small—limited to the area immediately near each

intersection of the corridor with an existing road or trail. Outside of this immediate viewing location, trees and terrain would likely minimize or eliminate the ability to see the ACP corridor, particularly during leaf-on conditions.

The visual mitigation measures described in Section 4.2.3, including feathering of right-of-way edges and replanting, will also help to reduce contrast between the right-of-way and surrounding areas for all SSF KOPs.

5.0 REFERENCES

- National Park Service. 2008. Appalachian National Scenic Trail Resource Management Plan. September 2008. Accessed on January 3, 2017. Available online at: https://www.nps.gov/appa/learn/management/upload/Appalachian_Trail_Resource_Management_Plan.pdf
- ------. 2013. Final Blue Ridge Parkway General Management Plan/Environmental Impact Statement. January 2013. Accessed on November 20, 2015. Available online at: http://parkplanning.nps.gov/document.cfm?parkID=355&projectID = 10419&documentID=51305.
- ------ 2014. Foundation Document: Appalachian National Scenic Trail. December 2014. Accessed on January 3, 2017. Available online at:

 https://www.nps.gov/appa/getinvolved/upload/APPA_Foundation-Document December 2014.pdf
- U.S. Department of Agriculture. 1995. Agriculture Handbook 701, Landscape Aesthetics-A Handbook for Scenery Management.
- U.S. Forest Service. 2015. Recommended Key Observation Points for Proposed Atlantic Coast Pipeline On the George Washington and Jefferson National Forests and the Monongahela National Forest. E-mail from Ted Coffman, received on September 14, 2015.
- -----. 2016. ACP Visuals KOP route 6. Email from Ted Coffman, received on March 11, 2016.

ATLANTIC COAST PIPELINE ENVIRONMENTAL SURVEY

Visual Impact Assessment Report

APPENDIX A

Field Survey Photo Pages

Field Survey Photos, Monongahela National Forest

Unless otherwise specified, all images are in the general direction of the nearest proposed portions of the ACP corridor.



KOP 06: Highlands Scenic Highway near White Low Place



KOP 42: Highlands Scenic Highway at Red Lick Scenic Overlook



KOP 43: Highlands Scenic Highway at Little Laurel Scenic Overlook



KOP 44: WV 28 at ACP Crossing, Looking East (left) and Northwest (right)



KOP 45: Greenbrier River Trail near ACP Corridor Crossing looking East (left) and West (right) Note: Crossing location has shifted south of this position since photos were taken.




KOP 46: Allegheny Trail Crossing, looking East (top) and West (bottom)





KOP 47: Entrance to FR 1012 (view of ACP Corridor not accessible)

KOP 49: FR 1026



Slaty Fork, WV, looking in the direction of KOP 50. Actual KOP (FR 24) not accessible.

Field Survey Photos, George Washington National Forest

Unless otherwise specified, all images are in the general direction of the nearest proposed portions of the ACP corridor.



KOP 15: Shenandoah Mountain Trail 4, Looking West (ACP corridor no longer in this view)



KOP 39:Three Ridges Overlook



KOP 40: Bee Mountain (Appalachian Trail)



KOP 41: Three Ridges ridge top, Three Ridges Wilderness Area



KOP 52: ACP crossing at FST 718 (Brushy Ridge Trail/Back Draft Trail), looking North (left) and South (top)



KOP 53: Trailhead of FST 717 (Short Ridge Trail)



KOP 54: Trailhead of FST 718 (Brushy Ridge Trail/Back Draft Trail)



KOP 58: Duncan Knob Lookout



KOP 61: Route 624 at Route 625 (Fort Lewis Area)



KOP 62: Route 625 at Route 678 (Fort Lewis Area)



KOP 63: ACP corridor in vicinity of Cowpasture River crossing (looking west)



KOP 64: Near Southern Terminus of Shenandoah Mountain Trail



KOP 65: Devil's Knob Overlook, Wintergreen Resort

Field Survey Photos, Appalachian National Scenic Trail

Unless otherwise specified, all images are in the general direction of the nearest proposed portions of the ACP corridor.



ANST 01: Afton Mountain



ANST 02: Humpback Rocks



ANST 03: Battery Cliffs



ANST 04: Laurel Springs



ANST 05: Cedar Cliffs



ANST 06:Little Ravens Roost



ANST 07: Sherando Valley



ANST 08a: Three Ridges Overlook (North)



Field Survey Photos, Seneca State Forest


Unless otherwise specified, all images are in the general direction of the nearest proposed portions of the ACP corridor.



SSF 01: Greenbrier River



SSF 02:Public Road 1/8



SSF 03: Laurel Run Road



SSF 04: Loop Road (Public Road 1/10)



SSF 05: Allegheny Trail Looking East (top) and West (bottom)



SSF 06: WV Route 28



SSF 08: WV Route 92

ATLANTIC COAST PIPELINE ENVIRONMENTAL SURVEY

National Forest Visual Impact Assessment Report

APPENDIX B

High-Resolution, Large-Format Full Visual Simulation Images



KOP34 - Torry Ridge Trail 1, Looking Southeast - Existing View



KOP34 - Torry Ridge Trail 1, Looking Southeast - **Following Construction**





Viewpoint KOP

Torry Ridge Trail 1 with Contingency Right of Way (ROW) shown

Viewpoint Location

nora 💆

NOTE: The above pipeline ROW alignment has been exaggerated in width for visual purposes only and does not represent the actual wid

Easting Position (LTIM - Zone 17) 22144570.3
Northing Position (LTIM - Zone 17) 22147897.8
Envision of Protection (LTIM - Zone 17) 22147897.18
Envision of Protection Position (PMAVDIS) 2444.2
Height of Camera Above Ground (PM - S. A.
Date of Protectionship: 6-Nev-5 st QACA PM
Collection of View: 5444.4
Hollocation Field of View: 124*
Vertical Field of View: 55*

NOTES:

Tewpoint location has been terrain-aligned using 1/9 and 13 arc degrees terrain, sourced from USGS and with a cam nounted gps unit.

reignts are above mean sea levitojection/Zone/Datum: ITM 70NE 17 NAD92

No part of this photo simulation shall be altered in any w

Visual assessments should be made from the full size TrueView" only.

> TrueView TM Technology (Patent No.: US 8,184,906 B2)

> > Provided by

Truescape[®]

www.truescape.com

21 April 2016



KOP34 - Torry Ridge Trail 1, Looking Southeast - Existing View



KOP34 - Torry Ridge Trail 1, Looking Southeast - Proposed View 75' Permanent ROW (5 Year Tree Growth)







KOP34 - Torry Ridge Trail 1, Looking Southeast - Existing View



KOP34 - Torry Ridge Trail 1, Looking Southeast - Proposed View 75' Permanent ROW (15/20 Year Tree Growth)







KOP35 - Torry Ridge Trail 2, Looking Southeast - Existing View



KOP35 - Torry Ridge Trail 2, Looking Southeast - Following Construction



Atlantic



KOP35 - Torry Ridge Trail 2, Looking Southeast - Existing View



KOP35 - Torry Ridge Trail 2, Looking Southeast - Proposed View 75' Permanent ROW (5 Year Tree Growth)








KOP35 - Torry Ridge Trail 2, Looking Southeast - Existing View



KOP35 - Torry Ridge Trail 2, Looking Southeast - Proposed View 75' Permanent ROW (15/20 Year Tree Growth)





KOP38 - Raven's Roost, Blue Ridge Parkway Overlook, Looking Northwest - Existing View



KOP38 - Raven's Roost, Blue Ridge Parkway Overlook, Looking Northwest - Following Construction





NOTES: Viewpoint locations have been surveyed

I3 Engineering Sciences
PO Box 1808 Bluefield WV 2470

Heights are above mean sea level

No part of this photosism ulation shall be altered in source

Visual assessments should be made from the full size TrueVie only.

> Photo Simulation Created Usi TrueView TM Technology (Patent No.: US 8,184,906 B)

> > Provided by

Truescape

www.truescape.com

26 February 2016



KOP38 - Raven's Roost, Blue Ridge Parkway Overlook, Looking Northwest - Existing View



KOP38 - Raven's Roost, Blue Ridge Parkway Overlook, Looking Northwest - Proposed View 75' Permanent ROW (5 Year Tree Growth)





Truescape[®]



KOP38 - Raven's Roost, Blue Ridge Parkway Overlook, Looking Northwest - Existing View



KOP38 - Raven's Roost, Blue Ridge Parkway Overlook, Looking Northwest - Proposed View 75' Permanent ROW (15/20 Year Tree Growth)





NOTES: Viewpoint locations have been surveyed

I3 Engineering Sciences

Heights are above mean sea level.

JTM ZONE 17, NADB3

Visual assessments should be made from the full size TrueVie only.

> Photo Simulation Created Usi TrueView TM Technology (Patent No.: US 8.184.906 B.

> > Provided by

Truescape°

www.truescape.com

19 July 2016



KOP 39 (REVISED) - Three Ridges Overlook (REVISED), Looking Southeast - Existing View



KOP 39 (REVISED) - Three Ridges Overlook (REVISED), Looking Southeast - Proposed View: 75' Permanent ROW, 50' Temp. ROW







KOP 39 (REVISED) - Three Ridges Overlook (REVISED), Looking Southeast - Existing View



KOP 39 (REVISED) - Three Ridges Overlook (REVISED), Looking Southeast - Proposed View: 75' Permanent ROW, 50' Temp. ROW (5 Year Tree Growth)



Atlantic



KOP 39 (REVISED) - Three Ridges Overlook (REVISED), Looking Southeast - Existing View



KOP 39 (REVISED) - Three Ridges Overlook (REVISED), Looking Southeast - Proposed View: 75' Permanent ROW, 50' Temp. ROW (15-20 Year Tree Growth)





KOP 39 (REVISED) - Three Ridges Overlook (REVISED), Looking Southeast - Existing View



KOP 39 (REVISED) - Three Ridges Overlook (REVISED), Looking Southeast - Proposed View: 75' Permanent ROW, 50' Temp. ROW (15-20 Year Tree Growth with indicative restoration)



Atlantic



KOP40 - Bee Mountain, Appalachian Trail, Looking Northeast - Existing View



KOP40 - Bee Mountain, Appalachian Trail, Looking Northeast - **Following Construction**





Bee Mountain, Appalachian Trail ith Contingency Right of Way (ROW) show



2219906.	Easting Position (UTM - Zone 17):
13760771.	Northing Position (UTM - Zone 17):
3068.	Elevation of Photopoint Position (NAVD88):
5.	Height of Camera Above Ground (ft):
/-15 at 2:04 p.n	Date of Photography: 5-No
N	Orientation of View:
124	Horizontal Field of View:
55	Vertical Field of View:

Truescape[®]



KOP40 - Bee Mountain, Appalachian Trail, Looking Northeast - Existing View



KOP40 - Bee Mountain, Appalachian Trail, Looking Northeast - Proposed View 75' Permanent ROW (5 Year Tree Growth)





KOP40 - Bee Mountain, Appalachian Trail, Looking Northeast - Existing View



KOP40 - Bee Mountain, Appalachian Trail, Looking Northeast - Proposed View 75' Permanent ROW (15/20 Year Tree Growth)







KOP40 - Bee Mountain, Appalachian Trail, Looking Northeast - Existing View



KOP40 - Bee Mountain, Appalachian Trail, Looking Northeast - Proposed View (Permanent Right-of-Way Overlayed)







KOP34 - Torry Ridge Trail 1, Looking Southeast - Existing View



KOP34 - Torry Ridge Trail 1, Looking Southeast - Proposed View- Contingency Plan








Easting Position (LTM - Zone 17): 2214670.3 Northing Position (LTM - Zone 17): 27789718 Elevation of Photopolin Position (Native) Besides of Lamena Above Ground (ft): 5.4 Date of Photography. 6Nov+5 st 04.04 PM Olicination of View: 124* Holisbontal Field of View: 55* Viettical Failed of View: 55*		
Elevation of Photogopint Position (NAVIDES) 26442 Height of Camera Above Ground (ft) 5.4 Date of Photography: 6-New-15 at 04.04 PM Inferitation of View 58 Horizontal Field of View: 724*	2214670.3	Easting Position (UTM - Zone 17):
Height of Camera Above Ground (ft): 5.4 Date of Photography: 6-Nov-15 at 04.04 PM Orientation of View: SE Horizontal Field of View: 124*	13778971.8	Northing Position (UTM - Zone 17):
Date of Photography: 6-Nov-15 at 04.04 PM Orientation of View: SE Horizontal Field of View: 124*	2644.2	Elevation of Photopoint Position (NAVDB)
Orientation of View: SE Horizontal Field of View: 124*	5.4	Height of Camera Above Ground (ft):
Horizontal Field of View: 124	6-Nov-15 at 04.04 PM	Date of Photography:
	SE	Orientation of View:
Vertical Field of View: 55°	124"	Horizontal Field of View:
	55*	Vertical Field of View:

Truescape[®]



KOP34 - Torry Ridge Trail 1, Looking Southeast - Existing View



KOP34 - Torry Ridge Trail 1, Looking Southeast - Proposed View (Right Of Way Overlayed) - Contingency Plan





Viewpoint KOP34

orry Ridge Irail 1 with Contingency Right of Way (ROW) show

Viewpoint Location
 Project Area

MOPSM

NOTE: The above pipeline ROW alignment has been exaggerated is width for visual purposes only and does not represent the actual wid

Easting Poolition (LTM - Zone 17): 2244670.3 Notifying Poolition (LTM - Zone 17): 12778971.8 Elevation of Protopoid Protition (PMCVBB): 264442 Height of Camera Above Ground (R): 5.4 Date of Photopoid Protition (PMCVBB): 6.5 Observation of View: 5.4 Heolitical Field of View: 524* Vertical Field of View: 55*

NOTES:

wpoint location has been terrain-aligned using 1/9 and arc degrees terrain, sourced from USGS and with a camera unted gps unit.

ojection/Zone/Datum:

No part of this photo simulation shall be altered in any war.

Visual assessments should be made from the full size

Photo Simulation Created Using TrueView TM Technology (Patent No.: US 8,184,906 B2)

Provided by

Truescape[®]

www.truescape.com

21 April 2016

4



KOP40 - Bee Mountain, Appalachian Trail, Looking Northeast - Existing View



KOP40 - Bee Mountain, Appalachian Trail, Looking Northeast - Proposed View - Contingency Plan





Viewpoint KOP40

Bee Mountain, Appalachian Trail with Contingency Right of Way (ROW) show

ewpoint Location Project Are



NOTE: The above pipeline ROW alignment has been exaggerated in width for visual purposes only and does not represent the actual width

2219906	Easting Position (UTM - Zone 17):
1376077	Northing Position (UTM - Zone 17):
3068	Elevation of Photopoint Position (NAVD88):
5	Height of Camera Above Ground (ft):
-15 at 2:04 p.	Date of Photography: 5-No
	Orientation of View:
12	Horizontal Field of View:
9	Vertical Field of View:

NOTES:

point location has been terrain-aligned using 1/9 and ic degrees terrain, sourced from USGS and with a came nted gps unit.

ojection/Zone/Datum:

Visual assessments should be made from the full size TrueView* only.

> Photo Simulation Created Usi TrueViewTM Technology (Patent No.: US 8,184,906 B)

> > Provided by

Truescape®

www.truescape.com

21 April 2016



Viewpoint KOP40 - Bee Mountain, Appalachian Trail, Looking Northeast - Existing View



Viewpoint KOP40 - Bee Mountain, Appalachian Trail, Looking Northeast - Proposed View (Right Of Way Overlayed) - Contingency Plan





Bee Mountain, Appalachian Trail Contingency Right of Way (ROW) show



2219906.	Easting Position (UTM - Zone 17):
13760771.	Northing Position (UTM - Zone 17):
3068.	Elevation of Photopoint Position (NAVD88):
5.	Height of Camera Above Ground (ft):
-15 at 2:04 p.r	Date of Photography: 5-No
N	Orientation of View:
124	Horizontal Field of View:
55	Vertical Field of View:

Truescape



KOP65 - Devil's Knob, Looking South - Existing View



KOP65 - Devil's Knob, Looking South - Proposed View (Right Of Way Overlayed) - Contingency Plan





Viousoint VORGE

Devil's Knob with Contingency Right of Way (ROW) showr

Viewpoint Locat

NOTE: The above pipeline ROW alignment has been exaggerated in width for visual purposes only and does not represent the actual widt of the pipeline ROW.

Earling Position (LTM - Zone 17) 22292511
Northing Position (LTM - Zone 17) 12774276.5
Envision of Processing Position Psychology 127231
Height of Camera Above Ground (t):
5.4
Date of Protography 5.4
Nov 5 at 250 p.m.
Cristostion of Views 124°
Vertical Field of Views 55°

NOTES:

Viewpoint locations have been precision surveyed in

I3 Engineering LLC

Heights are above mean sea leve Projection/Zone/Datum:

No part of this photo simulation shall be altered in any

"sual assessments should be made from the full size

hoto Simulation Created Using TrueView TM Technology (Patent No.: US 8,184,906 B2)

Provided by

Truescape[®]

www.truescape.co

21 April 2016



ANST 01 - Afton Mountain, Looking North - Existing View



ANST 01 - Afton Mountain, Looking North - Proposed View: No View of ROW







ANST 02 - Humpback Rocks, Looking Northwest - Existing View



ANST 02 - Humpback Rocks, Looking Northwest - Proposed View: 75' Permanent ROW, 50' Temp. ROW





ANST 02
Humpback Rocks



NOTE

viewpoint location has been terrain-argined using 19 and 1/3 and degrees terrain, sourced from USGS and with a camer mounted gps unit. Heights are above mean sea level. Projection/Zone/Datum: LTM 2/ONE 17

> Photo Simulation Created Using TrueView TM Technology (Patent No.: US 8,184,906 B2)

Provided by

Truescape[®]

www.truescape.com

05 January 2017

SHEET ary 2017



ANST 02 - Humpback Rocks, Looking Northwest - Existing View



ANST 02 - Humpback Rocks, Looking Northwest - Indicative Overlay: 75' Permanent ROW, 50' Temp. ROW





ANST 02

Easting Position (LTM - Zone 17) 22454449.9
Nomining Position (LTM - Zone 17) 2195223.7
Silvation of Photopopine Position (AMSL) 31942.4
Height of Clamera Above Ground (It) 5.4
Date of Photography. 21 Nevember 2016 at 0521 PM
Ontentation of View: 124*
Hollotenal Field of View: 515*

NOTE

viewpoint location has been terrain-argined using 19 and 1/3 and degrees terrain, sourced from USGS and with a camer mounted gps unit. Heights are above mean sea level. Projection/Zone/Datum: LTM 2/ONE 17

> Photo Simulation Created Using TrueView TM Technology (Patent No.: US 8,184,906 B2)

Provided by

Truescape[®]

www.truescape.com

05 January 2017



ANST 02 - Humpback Rocks, Looking Northwest - Existing View



ANST 02 - Humpback Rocks, Looking Northwest - Proposed View: 75' Permanent ROW, 50' Temp. ROW (5 Year Tree Growth)





ANST 02



NOTE

Mewpoint location has been terrain-aligned using 19 and 1/3 arc degrees terrain, sourced from USGS and with a cam mounted gps unit. Heights are above mean sea level. Projection/Cone/Datum:

Photo Simulation Created Using TrueView TM Technology (Patent No.: US 8,184,906 B2)

Provided by

Truescape®

www.truescape.com

05 January 2017



ANST 02 - Humpback Rocks, Looking Northwest - Existing View



ANST 02 - Humpback Rocks, Looking Northwest - Proposed View: 75' Permanent ROW, 50' Temp. ROW (15-20 Year Tree Growth)





ANST 02



2245449.9	ne 17):	Easting Position (UTM - Zo
13791328.7	one 17):	Northing Position (UTM - Z
3114.2	osition (AMSL):	Elevation of Photopoint Po
5.4	Ground (ft):	Height of Camera Above 0
016 at 05:21 PM	21 November 2	Date of Photography:
NW		Orientation of View:
124"		Horizontal Field of View:
55*		Vertical Field of View:

NOTE

Viewpoint location has been terrain-aligned using 19 and 19 are degrees terrain, sourced from USGS and with a camer mounted gis unit. Heights are above mean sea level. Projection/Zone/Deature.

> Photo Simulation Created Using TrueView TM Technology (Patent No.: US 8,184,906 B2)

Provided by

Truescape®

www.truescape.com

05 January 2017

SHEET 8



ANST 03 - Battery Cliffs, Looking West-Northwest - Existing View



ANST 03 - Battery Cliffs, Looking West-Northwest - Proposed View: 75' Permanent ROW, 50' Temp. ROW





Ratton/ Cliffs

int Location Project An



2242516.9	ne 17):	Easting Position (UTM - Zor
13785131.6	one 17):	Northing Position (UTM - Zo
3542.0	sition (AMSL):	Elevation of Photopoint Po
5.4	Ground (ft):	Height of Camera Above G
016 at 10:38 AM	1 December 2	Date of Photography:
WNW		Orientation of View:
124"		Horizontal Field of View:
55*		Vertical Field of View:

NOTES:

Viewpoint location has been terrain-aligned using 1/9 and 1/3 arc degrees terrain, sourced from USGS and with a camer mounted gps unit. Heights are above mean sea level. Projection/ConnolDatum:

> Photo Simulation Created Usi TrueViewTM Technology (Patent No.: US 8,184,906 B)

Provided by

Truescape®

www.truescape.com

05 January 2017

SHEET 9



ANST 03 - Battery Cliffs, Looking West-Northwest - Existing View



ANST 03 - Battery Cliffs, Looking West-Northwest - Indicative Overlay: 75' Permanent ROW, 50' Temp. ROW





.....



Easting Position (UTM - Zone	17): 2242516.9
Northing Position (UTM - Zone	e 17): 13785131.6
Elevation of Photopoint Positi	ion (AMSL): 3542.0
Height of Camera Above Gro	ound (ft): 5.4
Date of Photography:	1 December 2016 at 10:38 AM
Orientation of View:	WNW
Horizontal Field of View:	124"
Vertical Field of View:	55*

NOTES:

Viewpoint location has been terrain-aligned using 1/9 and 1/3 arc degrees terrain, sourced from USGS and with a camer mounted gps unit. Heights are above mean sea level. Projection/ConnolDatum:

> Photo Simulation Created Usin TrueViewTM Technology (Patent No.: US 8,184,906 BZ

Provided by

Truescape®

www.truescape.com



ANST 03 - Battery Cliffs, Looking West-Northwest - Existing View



ANST 03 - Battery Cliffs, Looking West-Northwest - Proposed View: 75' Permanent ROW, 50' Temp. ROW (5 Year Tree Growth)





.....



Easing Position (LTM - Zone 17) 244256.9 Northing Position (LTM - Zone 17) 17785516 Blevistion of Photopoine Position (MMSL) 3542.0 Height of Camera Above Ground (II) 5.4 Date of Photography: 1 December 2016 at 103.8 Chiestasson of View: 1984 Vertical Field of View: 55*

NOTES:

Viewpoint location has been terrain-aligned using 19 and 103 arc degrees terrain, sourced from USGS and with a came mounted gas unit. Heights are above mean sea level. Projection/Zone Datum:

> Photo Simulation Created Usi TrueViewTM Technology (Patent No.: US 8,184,906 B)

Provided by

Truescape®

www.truescape.com



ANST 03 - Battery Cliffs, Looking West-Northwest - Existing View



ANST 03 - Battery Cliffs, Looking West-Northwest - Proposed View: 75' Permanent ROW, 50' Temp. ROW (15-20 Year Tree Growth)





t Location Project A



NOTES:

Viewpoint location has been terrain-aligned using 1/9 and 1/3 arc degrees terrain, sourced from USGS and with a camer mounted gps unit. Heights are above mean sea level. Projection/ConnolDatum:

> Photo Simulation Created Usin TrueViewTM Technology (Patent No.: US 8,184,906 B2

Provided by

Truescape®

www.truescape.com

05 January 2017

12



ANST 04 - Laurel Springs, Looking Northwest - Existing View



ANST 04 - Laurel Springs, Looking Northwest - Proposed View: 75' Permanent ROW, 50' Temp. ROW







ANST 04 - Laurel Springs, Looking Northwest - Existing View



ANST 04 - Laurel Springs, Looking Northwest - Indicative Overlay: 75' Permanent ROW, 50' Temp. ROW







ANST 04 - Laurel Springs, Looking Northwest - Existing View



ANST 04 - Laurel Springs, Looking Northwest - Proposed View: 75' Permanent ROW, 50' Temp. ROW (5 Year Tree Growth)







ANST 04 - Laurel Springs, Looking Northwest - Existing View



ANST 04 - Laurel Springs, Looking Northwest - Proposed View: 75' Permanent ROW, 50' Temp. ROW (15-20 Year Tree Growth)







ANST 05 - Cedar Cliffs B, Looking Northwest - Existing View



ANST 05 - Cedar Cliffs B, Looking Northwest - Proposed View: 75' Permanent ROW, 50' Temp. ROW





Cedar Cliffs B

Viewpoint Location O Pr



2233562.7	ne 17):	Easting Position (UTM - Zor
13785356.2	one 17):	Northing Position (UTM - Zo
2829.7	osition (AMSL):	Elevation of Photopoint Po
5.4	Ground (ft):	Height of Camera Above G
2016 at 02:44 PM	1 December	Date of Photography:
NW		Orientation of View:
124"		Horizontal Field of View:
55*		Vertical Field of View:

NOTE

Viewpoint location has been termin-aligned using 19 and 1/3 arc degrees termin, sourced from USGS and with a camer mounted gas unit. Heights are above mean sea level. Projection/Cone Deturn:

> Photo Simulation Created Usin TrueViewTM Technology (Patent No.: US 8,184,906 B2

Provided by

Truescape[®]

.



ANST 05 - Cedar Cliffs B, Looking Northwest - Existing View



ANST 05 - Cedar Cliffs B, Looking Northwest - Proposed View: 75' Permanent ROW, 50' Temp. ROW (5 Year Tree Growth)





Photo Simulation Created Using TrueView TM Technology (Patent No : US 8184 906 R2)

Provided by

Truescape°

www.truescape.com

05 January 2017

SHEET 18



ANST 05 - Cedar Cliffs B, Looking Northwest - Existing View



ANST 05 - Cedar Cliffs B, Looking Northwest - Proposed View: 75' Permanent ROW, 50' Temp. ROW (15-20 Year Tree Growth)







2233562.7	17):	Easting Position (UTM - Zone 17):	
13785356.2	ne 17):	Northing Position (UTM - Zone 17):	
2829.7	ition (AMSL):	Elevation of Photopoint Position (AMSL):	
5.4	ound (ft):	Height of Camera Above Ground (ft):	
1 December 2016 at 02:44 PM		Date of Photography:	
NW	Orientation of View:		
124"		Horizontal Field of View:	
55*		Vertical Field of View	

NOTES:

Viewpoint location has been termin-aligned using 19 and 1/3 arc degrees termin, sourced from USGS and with a camer mounted gas unit. Heights are above mean sea level. Projection/Cone Deturn:

> Photo Simulation Created Usin TrueViewTM Technology (Patent No.: US 8,184,906 B2

Provided by

Truescape[®]

.




ANST 06 - Little Ravens Roost A, Looking West-Northwest - Existing View



ANST 06 - Little Ravens Roost A, Looking West-Northwest - Proposed View: 75' Permanent ROW, 50' Temp. ROW







ANST 06 - Little Ravens Roost A, Looking West-Northwest - Existing View



ANST 06 - Little Ravens Roost A, Looking West-Northwest - Proposed View: 75' Permanent ROW, 50' Temp. ROW (5 Year Tree Growth)







ANST 06 - Little Ravens Roost A, Looking West-Northwest - Existing View



ANST 06 - Little Ravens Roost A, Looking West-Northwest - Proposed View: 75' Permanent ROW, 50' Temp. ROW (15-20 Year Tree Growth)







ANST 07 - Sherando Valley B, Looking North - Existing View



ANST 07 - Sherando Valley B, Looking North - Proposed View: 75' Permanent ROW, 50' Temp. ROW







ANST 07 - Sherando Valley B, Looking North - Existing View



ANST 07 - Sherando Valley B, Looking North - Indicative Overlay: 75' Permanent ROW, 50' Temp. ROW







ANST 07 - Sherando Valley B, Looking North - Existing View



ANST 07 - Sherando Valley B, Looking North - Proposed View: 75' Permanent ROW, 50' Temp. ROW (5 Year Tree Growth)







ANST 07 - Sherando Valley B, Looking North - Existing View



ANST 07 - Sherando Valley B, Looking North - Proposed View: 75' Permanent ROW, 50' Temp. ROW (15-20 Year Tree Growth)







KOP 39 (REVISED) - Three Ridges Overlook (REVISED), Looking Southeast - Existing View



KOP 39 (REVISED) - Three Ridges Overlook (REVISED), Looking Southeast - Proposed View: 75' Permanent ROW, 50' Temp. ROW







KOP 39 (REVISED) - Three Ridges Overlook (REVISED), Looking Southeast - Existing View



KOP 39 (REVISED) - Three Ridges Overlook (REVISED), Looking Southeast - Proposed View: 75' Permanent ROW, 50' Temp. ROW (5 Year Tree Growth)





KOP 39 (REVISED) - Three Ridges Overlook (REVISED), Looking Southeast - Existing View



KOP 39 (REVISED) - Three Ridges Overlook (REVISED), Looking Southeast - Proposed View: 75' Permanent ROW, 50' Temp. ROW (15-20 Year Tree Growth)





KOP 39 (REVISED) - Three Ridges Overlook (REVISED), Looking Southeast - Existing View



KOP 39 (REVISED) - Three Ridges Overlook (REVISED), Looking Southeast - Proposed View: 75' Permanent ROW, 50' Temp. ROW (15-20 Year Tree Growth with indicative restoration)





ANST 08a - Three Ridges North Overlook, Looking South-Southeast - Existing View



ANST 08a - Three Ridges North Overlook, Looking South-Southeast - Proposed View: 75' Permanent ROW, 50' Temp. ROW







ANST 08a - Three Ridges North Overlook, Looking South-Southeast - Existing View



ANST 08a - Three Ridges North Overlook, Looking South-Southeast - Proposed View: 75' Permanent ROW, 50' Temp. ROW (5 Year Tree Growth)






ANST 08a - Three Ridges North Overlook, Looking South-Southeast - Existing View



ANST 08a - Three Ridges North Overlook, Looking South-Southeast - Proposed View: 75' Permanent ROW, 50' Temp. ROW (15-20 Year Tree Growth)





ANST 08a - Three Ridges North Overlook, Looking South-Southeast - Existing View



ANST 08a - Three Ridges North Overlook, Looking South-Southeast - Proposed View: 75' Permanent ROW, 50' Temp. ROW (15-20 Year Tree Growth with indicative restoration)





ANST 08b - Three Ridges South Overlook, Looking East-Southeast - Existing View



ANST 08b - Three Ridges South Overlook, Looking East-Southeast - Proposed View: 75' Permanent ROW, 50' Temp. ROW








ANST 08b - Three Ridges South Overlook, Looking East-Southeast - Existing View



ANST 08b - Three Ridges South Overlook, Looking East-Southeast - Proposed View: 75' Permanent ROW, 50' Temp. ROW (5 Year Tree Growth)





ANST 08b - Three Ridges South Overlook, Looking East-Southeast - Existing View



ANST 08b - Three Ridges South Overlook, Looking East-Southeast - Proposed View: 75' Permanent ROW, 50' Temp. ROW (15-20 Year Tree Growth)





ANST 08b - Three Ridges South Overlook, Looking East-Southeast - Existing View



ANST 08b - Three Ridges South Overlook, Looking East-Southeast - Proposed View: 75' Permanent ROW, 50' Temp. ROW (15-20 Year Tree Growth with indicative restoration)





SSF 01 - Greenbrier River Trail, Looking South - Existing View



SSF 01 - Greenbrier River Trail, Looking South - Proposed View: 75' Permanent ROW, 50' Temp. ROW







Truescape®



SSF 01 - Greenbrier River Trail, Looking South - **Existing View**



SSF 01 - Greenbrier River Trail, Looking South - Proposed View: 75' Permanent ROW, 50' Temp. ROW (5 Year Tree Growth)





Easting Position (LTM-7-zeru Tr) 1936/564.7
Northing Position (LTM-7-zeru Tr) 1932/5751.1
Eastward of Prilogogian Position (MSI) 2286.4
Holigin CC Camara Above Ground rg) 5.4
East of Prilogogian V. 28 November 2016 in 1107 AM

Elevation of Photopoint Position (AMSL) 2286.4 Holight of Camera Above Ground (II) 5.4 Date of Photography: 22 November 2016 at 11.07 AM Orientation of View: 124* Vertical Field of View: 55* Vertical Field of View: 55*

NOTES:

Viewpoint location has been terrain-aligned using 1/9 and 1/3 arc degrees terrain, sourced from USGS and with a camer mounted gps unit. Heights are above mean sea level. Projection/Compliaturs.

> Photo Simulation Created Using TrueViewTM Technology (Patent No.: US 8,184,906 B2)

Provided by

Truescape®

www.truescape.com



SSF 01 - Greenbrier River Trail, Looking South - Existing View



SSF 01 - Greenbrier River Trail, Looking South - Proposed View: 75' Permanent ROW, 50' Temp. ROW (15-20 Year Tree Growth)





Viewpoint location has been terrain-aligned using 19 and 1/3 arc degrees terrain, sourced from USGS and with a ca mounted gps unit.

> Photo Simulation Created Usin TrueView TM Technology (Patent No.: US 8,184,906 B2

> > Provided by

Truescape®

www.truescape.com



SSF 02 - Public Road 1/8, Looking North-Northwest - **Existing View**



SSF 02 - Public Road 1/8, Looking North-Northwest - Indicative Overlay: 75' Permanent ROW, 50' Temp. ROW





1939976.0	ne 17):	Easting Position (UTM - Zor
13919490.1	Northing Position (UTM - Zone 17):	
2702.1	sition (AMSL):	Elevation of Photopoint Po
5.4	Height of Camera Above Ground (ft):	
r 2016 at 11:39 AM	22 Novemb	Date of Photography:
NNW		Orientation of View:
124"		Horizontal Field of View:
		Vertical Field of View

NOTES:

Viewpoint location has been terrain-aligned using 1/9 and 1/3 arc degrees terrain, sourced from USGS and with a came mounted gps unit. Heights are above mean sea level. Previertion/Consolitation:

> Photo Simulation Created Usir TrueViewTM Technology (Patent No.: US 8,184,906 B2

Provided by

Truescape®

www.truescape.com



SSF 03 - Laurel Run Road, Looking South - Existing View



SSF 03 - Laurel Run Road, Looking South - Proposed View: No View of ROW





Laurel Run Road

rwpoint Location O Project A



Easting Position (LTM - Zone 17) 1944-055.6 Northing Rostion (LTM - Zone 17) 1992/2340.1 Blaveston of Photopoine Position (MASL) 2942-3.1 Height of Camera Above Ground (II) 5.4 Date of Photography: 22 November 2016 at 10.38 AM Chiestinaton of View. 15.4 Vertical Field of View. 55*

NOTE

Wewpoint location has been terrain-aligned using 1/9 and 1/3 arc degrees terrain, sourced from USGS and with a can mounted gps unit. Heights are above mean sea level. Projection/Zone/Datum:

> Photo Simulation Created Usi TrueViewTM Technology (Patent No.: US 8,184,906 B

Provided by

Truescape[®]

www.truescape.com

05 January 2017

43



SSF 04 - Public Loop Road 1/10, Looking North - Existing View



SSF 04 - Public Loop Road 1/10, Looking North - Proposed View: 75' Permanent ROW, 50' Temp. ROW







SSF 04 - Public Loop Road 1/10, Looking North - Existing View



SSF 04 - Public Loop Road 1/10, Looking North - Indicative Overlay: 75' Permanent ROW, 50' Temp. ROW





Truescape[®]



SSF 05 - Existing Allegheny Trail East, Looking East - Existing View



SSF 05 - Existing Allegheny Trail East, Looking East - Proposed View: 75' Permanent ROW, 50' Temp. ROW







SSF 05 - Existing Allegheny Trail East, Looking East - Existing View



SSF 05 - Existing Allegheny Trail East, Looking East - Proposed View: 75' Permanent ROW, 50' Temp. ROW (5 Year Tree Growth)







SSF 05 - Existing Allegheny Trail East, Looking East - Existing View



SSF 05 - Existing Allegheny Trail East, Looking East - Proposed View: 75' Permanent ROW, 50' Temp. ROW (15-20 Year Tree Growth)







SSF 06 - State Route 30, Looking South-Southeast - Existing View



SSF 06 - State Route 30, Looking South-Southeast - Proposed View: 75' Permanent ROW, 50' Temp. ROW





551 00



Easting Position (UTM - Zone 17):		1952812.9
Northing Position (UTM - Z	one 17):	13917022.0
Elevation of Photopoint Po	sition (AMSL):	2584.6
Height of Camera Above Ground (ft):		5.4
Date of Photography: 22 November 2		2016 at 12:14 PM
Orientation of View:		SSE
Horizontal Field of View:		124"
Vertical Field of View:		55*

NOTES:

Viewpoint location has been termin-aligned using 19 and 1/3 arc degrees termin, sourced from USGS and with a camer mounted gas unit. Heights are above mean sea level. Projection/Cone Deturn:

> Photo Simulation Created Usi TrueViewTM Technology (Patent No.: US 8,184,906 B

Provided by

Truescape[®]

www.truescape.com

05 January 2017



SSF 06 - State Route 30, Looking South-Southeast - Existing View



SSF 06 - State Route 30, Looking South-Southeast - Proposed View: 75' Permanent ROW, 50' Temp. ROW (5 Year Tree Growth)





Viewpoint Location Proje



Easting Position (UTM - Zo	ne 17):	1952812.9
Northing Position (UTM - Z	one 17):	13917022.0
Elevation of Photopoint Po	sition (AMSL):	2584.6
Height of Camera Above Ground (ft):		5.4
Date of Photography: 22 November		2016 at 12:14 PM
Orientation of View:		SSE
Horizontal Field of View:		124"
Vertical Field of View:		55*
View:		55.

NOTE

Viewpoint location has been termin-aligned using 19 and 1/3 arc degrees termin, sourced from USGS and with a camer mounted gas unit. Heights are above mean sea level. Projection/Cone Deturn:

> Photo Simulation Created Usin TrueViewTM Technology (Patent No.: US 8,184,906 BZ

Provided by

Truescape[®]

www.truescape.com

05 January 2017



SSF 06 - State Route 30, Looking South-Southeast - Existing View



SSF 06 - State Route 30, Looking South-Southeast - Proposed View: 75' Permanent ROW, 50' Temp. ROW (15-20 Year Tree Growth)





55. 00

Viewpoint Location Project A



Easting Position (UTM - Zone 17):		1952812.9
Northing Position (UTM - Z	one 17):	13917022.0
Elevation of Photopoint Po	sition (AMSL):	2584.6
Height of Camera Above Ground (ft):		5.4
Date of Photography: 22 November 2		2016 at 12:14 PM
Orientation of View:		SSE
Horizontal Field of View:		124"
Vertical Field of View:		55*

NOTE

Viewpoint location has been terrain-aligned using 199 and 193 arc degrees terrain, sourced from USGS and with a camera mounted gps unit. Heights are above mean sea level. Projection/20-non/Datum:

> Photo Simulation Created Using TrueView TM Technology (Patent No.: US 8,184,906 B2)

Provided by

Truescape[®]

www.truescape.com

05 January 2017



SSF 07 - Michael Ridge, Looking Southeast - Existing View



SSF 07 - Michael Ridge, Looking Southeast - Indicative Overlay: 75' Permanent ROW, 50' Temp. ROW







SSF 08 - State Route 96, Looking Northwest - Existing View



SSF 08 - State Route 96, Looking Northwest - Proposed View: 75' Permanent ROW, 50' Temp. ROW





Viewpoint Location Project Ar



1964416.9	ie 17):	Easting Position (UTM - Zor
13909400.8	Northing Position (UTM - Zone 17):	
2695.5	sition (AMSL):	Elevation of Photopoint Po
5.4	iround (ft):	Height of Camera Above 6
2016 at 10:02 AM	Date of Photography: 22 November	
NW		Orientation of View:
124*		Horizontal Field of View:
55*		Vertical Field of View:

NOTE

Viewpoint location has been terrain-aligned using 19 and 163 are degrees terrain, sourced from USGS and with a came mounted gps unit. Heights are above mean sea level. Projection/Zone/Datum:

> Photo Simulation Created Usi TrueViewTM Technology (Patent No.: US 8,184,906 B

Provided by

Truescape[®]

www.truescape.com

05 January 2017



SSF 08 - State Route 96, Looking Northwest - Existing View



SSF 08 - State Route 96, Looking Northwest - Proposed View: 75' Permanent ROW, 50' Temp. ROW (5 Year Tree Growth)





331 00

Viewpoint Location O Project A



Easting Position (UTM - Zor	ie 17):	1964416.9
Northing Position (UTM - Zo	one 17):	13909400.8
Elevation of Photopoint Po	sition (AMSL):	2695.5
Height of Camera Above Ground (ft):		5.4
Date of Photography: 22 November		2016 at 10:02 AM
Orientation of View:		NW
Horizontal Field of View:		124"
Vertical Field of View:		55*

NOTES:

Viewpoint location has been terrain-eligned using 1/9 and 1/3 arc degrees terrain, sourced from USGS and with a came mounted gps unit. Heights are above mean sea level. Projection/Zone/Datum:

> Photo Simulation Created Usi TrueViewTM Technology (Patent No.: US 8,184,906 B)

Provided by

Truescape[®]

www.truescape.com

05 January 2017



SSF 08 - State Route 96, Looking Northwest - Existing View



SSF 08 - State Route 96, Looking Northwest - Proposed View: 75' Permanent ROW, 50' Temp. ROW (15-20 Year Tree Growth)





Viewpoint Location O Project A



1964416.9	Easting Position (UTM - Zone 17):	
13909400.8	Northing Position (UTM - Zone 17):	
2695.5	Elevation of Photopoint Position (AMSL):	
5.4	Height of Camera Above Ground (ft):	
2016 at 10:02 AM	Date of Photography: 22 November	
NW		Orientation of View:
124"		Horizontal Field of View:
55*		Vertical Field of View:

NOTE

Viewpoint location has been termin-aligned using 19 and 1/3 arc degrees termin, sourced from USGS and with a camer mounted gas unit. Heights are above mean sea level. Projection/Cone Deturn:

> Photo Simulation Created Usin TrueViewTM Technology (Patent No.: US 8,184,906 BZ

Provided by

Truescape[®]

www.truescape.com

05 January 2017



KOP38 - Raven's Roost, Blue Ridge Parkway Overlook, Looking Northwest - Existing View



KOP38 - Raven's Roost, Blue Ridge Parkway Overlook, Looking Northwest - Proposed View 50' Permanent ROW (5 Year Tree Growth)





Viewpoint KOP3

Raven's Roost, Blue Ridge Parkway Overlook

NOTE To an appairs now agree of the control of the

asting Position (UTM - Zone	2230689.4	
lorthing Position (UTM - Zor	13780972.7	
Sevation of Photopoint Posi	3188.8	
leight of Camera Above Gr	5.4	
late of Photography:	6 November 2	015 at 02:55 PM
Prientation of View:		NW
forizontal Field of View:	124"	
fertical Field of View:		55*

NOTES: Viewpoint locations have been surveyed

(3 Engineering Sciences

Heights are above mean sea level.

Projection/Zone/Datum: UTM ZONE 17. NAD83

Visual assessments should be made from the full size TrueVier only.

> Photo Simulation Created Usi TrueView TM Technology

> > Provided by

Truescape[®]

www.truescape.com

29 July 2016



KOP38 - Raven's Roost, Blue Ridge Parkway Overlook, Looking Northwest - Existing View



KOP38 - Raven's Roost, Blue Ridge Parkway Overlook, Looking Northwest - Proposed View 50' Permanent ROW (15/20 Year Tree Growth)





Viewpoint KOP3

Raven's Roost, Blue Ridge Parkway Overlo

Vanepant Location
 Pedros Right-of-Way

Easting Position (UTM - Zone 17) 22206894.

Northing Position (UTM - Zone 17) 13780972.1

Bievation of Photopoini Position (PAVD88) 31888.8

Height of Clamera Above Ground (t) 54.

Bate of Photography.

Officination of View: 6 November 2016 at 0255 PM

Hotizonal Field of View: 55.

Which I Seld of View: 55.

NOTES: Viewpoint locations have been surveye

3 Engineering Sciences

Heights are above mean sea level.

No part of thir photographic phall be altered in service

Visual assessments should be made from the full size TrueVier only.

> Photo Simulation Created Usi TrueView TM Technology (Patent No.: US 8,184,906 B)

> > Provided by

Truescape®

www.truescape.com

29 July 2016

APPENDIX U

RACIAL, ETHNIC, AND POVERTY STATISTICS FOR CENSUS TRACTS WITHIN 1 MILE OF THE ATLANTIC COAST PIPELINE AND SUPPLY HEADER PROJECT

_	_
Г	
ì	
	٠.

TABLE U-1												
Racial,	Ethnic, and Pove	rty Statistics	for Census	Tracts Within	1 Mile of	the Atlantic	Coast Pip	eline an	d Supply He	ader Project		
Project/Location	Total population		Black or African American (%) ^a	American Indian and Alaska Native (%) ^a	Asian (%) ª	Native Hawaiian and Other Pacific Islander (%) ^a	Some other race (%)	Two or more races (%) a	Hispanic or Latino origin (of any race) (%) a	Total Minority Population (%) a	Median income (dollars) ^a	Percent Below Poverty Level (%) ^a
United States	314,107,084	73.8	12.6	0.8	5	0.2	4.7	2.9	16.9	26.2	\$26,714	15.6
ATLANTIC COAST PIPELINE												
West Virginia	1,853,881	93.6	3.2	0.2	0.7	0	0.3	2	1.3	6.4	\$22,148	18.1
Harrison	69,069	95.8	1.7	0.4	0.5	0.2	0.1	1.3	1.4	4.2	N/A	N/A
CT 313	2,595	98.3	0.7	0	0	0	0.2	8.0	1	1.7	\$25,184	12.5
CT 314 °	2,860	94.7	0	0	1.5	0	0.3	3.5	0.3	5.3	\$20,998	15.5
Lewis	16,412	97.2	0.9	0	0.2	0.1	0	1.7	0.2	2.9	N/A	N/A
CT 9672 °	3,549	95.5	0	0	0.3	0	0	4.2	0	4.5	\$19,656	22
CT 9673	3,818	98.7	0.1	0	0	0.5	0	0.7	0	1.3	\$24,754	9.8
CT 9674	2,596	99.2	0	0	0.3	0	0	0.4	0.8	0.7	\$20,677	19.5
Pocahontas ^f	8,710	96.7	1.5	0.1	0	0	0	1.7	0.4	3.3	N/A	N/A
CT 9601.01 ^d	1,186	99.9	0	0	0	0	0.1	0	0.8	0.1	\$23,185	13
CT 9601.02	1,172	93.1	5.5	0	0	0	0	1.4	0	6.9	\$20,815	15.1
CT 9602 ^d	3,800	95.8	1	0	0	0	0	3.2	0.4	4.2	\$17,764	23
Randolph	29,446	97	1.4	0.2	0.3	0.1	0.1	0.9	0.7	3	N/A	N/A
CT 9659 °	4,087	97.2	1.8	1	0	0	0	0	1	2.8	\$18,578	16.1
CT 9664 ^d	5,579	98.8	0.3	0	0	0	0	0.9	0.2	1.2	\$23,344	12.4
CT 9665 ^d	4,541	96.9	2.8	0.1	0	0	0	0.2	0.1	3.1	\$15,620	21.7
Upshur	24,487	97.6	0.9	0.1	0.2	0.2	0.1	0.9	1.1	2.4	N/A	N/A
CT 9666 ^d	4,690	97.8	0	0.3	0	0	0	1.9	0	2.2	\$20,761	20.9
CT 9668	3,673	99.5	0.5	0	0	0	0	0	3.6	0.5	\$17,829	27.1
CT 9669	3,347	98.6	0	0	1.4	0	0	0	0	1.4	\$26,125	17.1
CT 9670	4,870	96.4	2.1	0	0	1	0	0.5	0	3.6	\$20,640	17.4
CT 9671	4,361	98.9	0	0	0	0	0	1.1	0	1.1	\$20,290	16.7
Virginia	8,185,131	69.3	19.3	0.3	5.8	0.1	2.2	3.1	8.4	30.8	\$31,329	11.5
Amelia ^e	12,764	72.5	24.9	0.5	0.1	0.1	0.5	1.4	0.9	27.5	N/A	N/A
CT 9301	6,697	71.3	26.1	0.2	0.2	0	0.7	1.4	1.4	28.6	\$30,589	10.8
Augusta ^f	73,707	93	4.1	0.3	0.6	0	1	1	2.3	7	N/A	N/A
CT 701 ^d	5,477	74.5	22.6	0	0.6	0	1.5	0.8	2.8	25.5	\$15,487	13.2
CT 702	3,666	90.9	0.8	0	0.3	0.1	7	0.8	9.4	9	\$28,977	12.4
CT 708	5,868	96.2	2.6	0	0.3	0	0	0.9	0.3	3.8	\$28,306	8.1
CT 709	4,822	94.9	3.4	0	0	0	0	1.7	1.5	5.1	\$27,757	9.9

TABLE U-1 (cont'd)

Racial, Ethnic, and Poverty Statistics for Census Tracts Within 1 Mile of the Atlantic Coast Pipeline and Supply Header P	roject
---	--------

	acial, Ethnic, and Pover					Native				•		
			Disele	A		Hawaiian	C	T	Hispanic or			D
			Black or African	American Indian and		and Other Pacific	Some other	Two or more	Latino origin (of	Total Minority	Median	Percent Below
	Total population	White (%) a,	American	Alaska	Asian	Islander	race (%)	races	any race)	Population	income	Poverty
Project/Location	a	b \ ' '	(%) ^a	Native (%) a	(%) ^a	(%) ^a	a (70)	(%) a	(%) ^a	(%) ^a	(dollars) a	Level (%)
CT 711.01	4,163	93.7	3.2	0	0	0	1.1	2	1.5	6.3	\$26,220	18.7
CT 711.02	5,934	97.5	2.1	0.5	0	0	0	0	2	2.6	\$26,604	3.8
CT 712	5,876	93.6	3.8	0.1	1.2	0	0.3	1	0.4	6.4	\$27,698	7.3
Bath ^f	4,644	91.7	5.9	0	0	0	0	2.3	1.8	8.2	N/A	N/A
CT 9201 c, d	4,644	91.7	5.9	0	0	0	0	2.3	1.8	8.2	\$26,429	9.3
Brunswick	16,961	41.7	56.4	0.3	0	0	0.5	1.1	1.9	58.3	N/A	N/A
CT 9301	3,511	43.7	52.3	1.5	0	0	0	2.5	0	56.3	\$22,048	16.9
CT 9302.01	2,301	24	75.2	0	0.2	0	0.2	0.3	0.8	75.9	\$14,922	20.8
CT 9302.03 c, d	4,321	34.9	63.2	0	0	0	1.1	8.0	5.4	65.1	\$18,389	28.9
CT 9303	5,231	60.1	39.3	0	0	0	0.1	0.5	0.4	39.9	\$19,258	24.6
Buckingham	17,072	62.2	34.7	0	0.2	0	0.7	2.1	2	37.7	N/A	N/A
CT 9301.01 °	4,200	68.3	27.9	0	0	0	2.1	1.8	5.6	31.8	\$22,752	26.6
CT 9302.01	5,954	54.4	42.7	0.1	0.3	0.1	0.4	2	1.2	45.6	\$16,396	20.7
CT 9302.02 d	4,239	71.7	23.7	0	0.6	0	0.3	3.7	0.6	28.3	\$23,583	22.5
Cumberland	9,916	63.1	34.4	0.7	0	0	0	1.8	0.1	36.9	N/A	N/A
CT 9301	6,375	64.3	33.4	1.1	0	0	0	1.1	0	35.6	\$22,036	15.5
CT 9302	3,541	60.8	36.3	0	0	0	0	2.9	0.3	39.2	\$26,778	24
Dinwiddie	27,993	64.8	32.7	0.1	0.3	0	0.4	1.6	2.7	35.1	N/A	N/A
CT 8401	5,446	71.7	27.1	0	0.4	0	0	0.7	0.3	28.2	\$25,418	17.6
CT 9801	-	-	-	-	-	-	-	-	-	0	-	-
Greensville	11,911	38.2	59.7	0.4	0.4	0	0.4	1	2	61.9	N/A	N/A
CT 8801.01 °	4,253	41.8	57	0.5	0	0	0.3	0.4	1.3	58.2	\$20,532	18.4
CT 8802 °	4,391	37.6	60.9	0.1	1.1	0	0	0.3	0	62.4	\$20,473	21.5
Highland ^f	2,258	99.8	0	0	0	0	0	0.2	0	0.2	N/A	N/A
CT 9701 ^d	2,258	99.8	0	0	0	0	0	0.2	0	0.2	\$23,482	12.5
Isle of Wight e	35,518	71.4	23.4	0.1	1.1	0	1	3	2.3	28.6	N/A	N/A
CT 2804	3,773	84.2	15.6	0.2	0	0	0	0	0.5	15.8	\$24,411	13.2
Nelson ^f	14,892	83.6	13.6	0.2	0.4	0	1.6	0.5	3.3	16.3	N/A	N/A
CT 9501	5,588	79.7	18.7	0.3	0.7	0	0.1	0.5	1.3	20.3	\$25,272	19.8
CT 9502	4,965	90.2	7.2	0	0.6	0	1	1	2.8	9.8	\$30,657	6.9
CT 9503	4,339	81.1	14.5	0.2	0	0	4.1	0	6.5	18.8	\$23,182	15
Nottoway	15,756	56.4	39.4	0.3	0.3	0	2.1	1.6	3.9	43.7	N/A	N/A
CT 1	6,395	50.3	43.5	0.6	0.5	0	3.6	1.5	5.9	49.7	\$19,181	20.8

<u>__</u>

	_		4	
r			7	
	-	-	4	
	ı			

TABLE U-1 (cont'd)

Racial, Ethnic, and Poverty Statistics for Census Tracts Within 1 Mile of the Atlantic Coast Pipeline and Supply Header Project

Raci	ial, Ethnic, and Povei	ty Statistics	tor Census	rracts Within	1 WILLS OF		Coast Pip	eiine an	а эирріу не	ader Project		
						Native Hawaiian			Hispanic or			
			Black or	American		and Other	Some	Two or	Latino			Percent
			African	Indian and		Pacific	other	more	origin (of	Total Minority	Median	Below
	Total population	White (%) a,	American	Alaska	Asian	Islander	race (%)	races	any race)	Population	income	Poverty
Project/Location	a	b	(%) ^a	Native (%) a	(%) a	(%) ^a	a	(%) a	(%) ^a	(%) ^a	(dollars) a	Level (%) a
CT 2	2,731	71.6	26.3	0	0	0	1	1.2	1	28.5	\$26,161	20.3
CT 3	6,620	56	40.6	0.2	0.2	0	1.2	1.8	3.3	44	\$20,084	21.3
CT 9801	10	0	100	0	0	0	0	0	0	100	-	0
Prince Edward	23,140	63.7	33.6	0.1	1.2	0	0.5	1	2.4	36.4	N/A	N/A
CT 9301	7,241	53.3	42.6	0	3.4	0	0.3	0.3	1	46.6	\$16,842	36
Rockbridge f	22,367	93.9	2.9	0.2	0.7	0.1	0.7	1.6	1.5	6.2	N/A	N/A
CT 9301 ^d	8,117	94.1	2.7	0	1.2	0.2	0	1.7	0.9	5.8	\$24,280	14.5
CT 9302	4,087	96.7	0.5	0	0.6	0	1.3	0.9	1.8	3.3	\$20,586	15.2
Southampton	18,364	61	36.3	0.3	0.1	0	0.3	2.1	1.3	39.1	N/A	N/A
CT 2004	6,298	61.4	36.2	0.3	0	0	0.7	1.4	1	38.6	\$27,520	16.4
CT 2005	3,516	53.1	42.7	0	0.5	0	0.1	3.7	0.3	47	\$22,512	13.3
Chesapeake, City of	228,168	62.5	29.8	0.3	3.2	0.1	1.1	2.9	4.9	37.4	N/A	N/A
CT 205	1,381	47.7	28.2	0	2.4	0	21.4	0.3	29.5	52.3	\$21,671	7.1
CT 206	4,240	82	15	0	0.3	0	0	2.7	7.1	18	\$29,805	7.3
CT 207	5,305	22.3	75.1	0	0	0	0	2.5	5.7	77.6	\$22,972	15.5
CT 209.03 °	2,588	26	70.5	0.2	1.8	0	0	1.5	4.7	74	\$32,525	9.9
CT 209.04	8,616	59.9	31.7	0	4.3	0	0.2	3.9	2.9	40.1	\$41,867	10.2
CT 209.05	2,753	78.7	17.1	0	3.9	0	0	0.3	12.5	21.3	\$34,107	7.7
CT 213.01	5,401	68.1	27.8	0.2	1.4	0.2	1.1	1.4	3.5	32.1	\$36,708	7.8
CT 213.02	9,740	59.1	33	0	2.1	0	1.2	4.5	5.8	40.8	\$42,722	6.5
CT 214.01	1,884	65.9	28.3	0.5	0	0	2.3	3	2.3	34.1	\$39,132	8.3
CT 214.02	6,534	75.2	19.7	0	1.8	0	0.2	3.2	0.9	24.9	\$34,986	10
CT 214.03	4,586	59.2	30.6	0.8	0	0	6.6	2.7	8.3	40.7	\$23,675	12.8
CT 214.04	7,620	22	75	0	1.5	0	1.4	0.2	6.7	78.1	\$26,045	14.9
CT 215.01	10,725	51.1	38.6	0.5	3.9	0	1.9	4.1	6.8	49	\$36,667	10.5
Franklin, City of	8,534	38.8	58	0	0.9	0	0.2	2.2	0.6	61.3	N/A	N/A
CT 901 d	4,830	60.4	35	0	1.4	0	0.3	3	1	39.7	\$26,535	7.7
CT 902	3,704	10.7	87.9	0	0.2	0	0	1.2	0	89.3	\$12,684	48.9
Suffolk, City of	85,477	52.3	41.9	0.1	1.4	0	0.6	3.8	3.3	47.8	N/A	N/A
CT 753.02	2,271	71.8	20.4	0.4	1	0	1.1	5.3	1.7	28.2	\$34,259	19.2
CT 754.02	4,117	53.7	40	0	0.8	0	1.6	4	6.8	46.4	\$44,191	5.2
CT 754.03	4,314	46	46	0	1.2	0	3.1	3.8	4.4	54.1	\$41,023	5.8
CT 754.04	971	90.7	9.3	0	0	0	0	0	0	9.3	\$41,773	1.3

Project/Location	Total population	White (%) a,	Black or African American (%) ^a	American Indian and Alaska Native (%) ^a	Asian (%) ^a	Native Hawaiian and Other Pacific Islander (%) ^a	Some other race (%)	Two or more races (%) ^a	Hispanic or Latino origin (of any race) (%) a	Total Minority Population (%) ^a	Median income (dollars) ^a	Percent Below Poverty Level (%)
CT 754.05	2,192	92.5	6.9	0	0	0.4	0	0.2	0.5	7.5	\$36,129	1.7
CT 755.01	4,735	46.2	48.2	0	0.7	0	0.1	4.8	1.2	53.8	\$26,866	20.4
CT 755.02	4,370	51.8	40.5	0	5	0	0.7	2	2.3	48.2	\$36,964	7
CT 757.02	3,555	74.6	22.4	0	0	0	0	3	2.4	25.4	\$37,386	7.6
CT 757.03	1,344	70.3	29.7	0	0	0	0	0	0	29.7	\$26,313	4.9
CT 758.01	2,872	80.2	17.2	0.9	0.3	0	0.2	1.2	0.6	19.8	\$26,891	4.7
CT 758.02	1,677	53.5	44.1	0	1	0	0	1.4	0	46.5	\$24,979	7.9
CT 758.03	1,343	75.9	20.5	0	0	0	0	3.6	2.6	24.1	\$33,772	15.3
North Carolina	9,750,405	69.6	21.5	1.2	2.4	0.1	3	2.3	8.7	30.5	\$24,957	17.6
Cumberland	324,002	52	36.2	1.2	2.3	0.3	2.5	5.4	10.4	47.9	N/A	N/A
CT 14 ^d	6,038	47.7	45.4	3.1	0	0	0.3	3.5	5.4	52.3	\$20,906	23.6
CT 26 °	4,041	69	25.7	1.5	1.2	0	0.1	2.5	0.4	31	\$27,145	17.2
CT 27	8,742	69.8	20.7	0	2.3	0.4	2.5	4.3	6.3	30.2	\$28,/829	8.2
CT 28	6,538	80.2	12.1	1.7	0.2	0.7	0.8	4.3	2.3	19.8	\$26,374	12.2
CT 29	4,639	67.3	24	1.3	1.8	0	0	5.7	5.6	32.8	\$26,484	17.1
CT 30.01	11,543	65	19.3	5.5	1.2	0	3.7	5.3	10.5	35	\$31,878	8.9
CT 30.02	2,789	69.2	24.1	3.4	0	0	1	2.3	9.5	30.8	\$25,432	13.4
CT 37	7,035	72.4	22.2	1.1	0.2	0	0	4.2	6.3	27.7	\$29,625	13.1
Halifax	53,803	40	51.6	3.3	8.0	0	0.9	3.4	2.4	60	N/A	N/A
CT 9306	4,085	36.4	57	0.7	1.2	0	1.2	3.5	2	63.6	\$17,943	26.6
CT 9308	5,667	8.3	51	29.3	1.2	0.1	1.6	8.5	3.4	91.7	\$15,304	29.7
CT 9309	5,026	9.1	88.6	0.1	1.6	0	0	0.7	0	91	\$13,533	34
CT 9310 ^d	3,285	25.4	67.1	1.3	0.2	0	0	6	1.1	74.6	\$18,516	17.3
CT 9301	3,272	24.4	73.8	0.1	0	0	0	1.7	0.3	75.6	\$14,967	40.2
Johnston	175,343	78.5	15.1	0.4	0.7	0	3.1	2.2	13.1	21.5	N/A	N/A
CT 401	6,263	85.5	13.2	0	0	0	0.9	0.4	8.8	14.5	\$22,975	22.8
CT 403.01	3,535	53.7	20.7	1.8	0	0	22.6	1.2	40	46.3	\$15,600	41.2
CT 404	4,335	82.6	10.5	0	0.1	0	6	0.7	16.7	17.3	\$22,165	20.3
CT 406 ^d	3,354	59.1	27.6	0	0.6	0	11.6	1.1	15.5	40.9	\$17,420	23.6
CT 407 °	3,399	60.9	27	0.2	7.1	0	2.5	2.2	6.4	39	\$18,182	18.3
CT 412.02	5,413	87.4	7.5	0.5	0.1	0	4.4	0	31.2	12.5	\$17,267	35.7
CT 413	5,686	76.8	14.7	0.4	0	0	3.9	4.2	9.4	23.2	\$20,622	23.1
CT 414	6,768	71	14.5	0	1	0	11.5	2.1	17.3	29.1	\$20,698	26.8

TABLE U-1 (cont'd)

_	

TABLE U-1 (cont'd)

Racia	Racial, Ethnic, and Poverty Statistics for Census Tracts Within 1 Mile of the Atlantic Coast Pipeline and Supply Header Project											
Project/Location	Total population	White (%) a,	Black or African American (%) ^a	American Indian and Alaska Native (%) ^a	Asian (%) ^a	Native Hawaiian and Other Pacific Islander (%) ^a	Some other race (%)	Two or more races (%) a	Hispanic or Latino origin (of any race) (%) ^a	Total Minority Population (%) ^a	Median income (dollars) ^a	Percent Below Poverty Level (%) ^a
Nash	95,174	55.1	37.8	0.7	8.0	0	3.4	2.3	6.4	45	N/A	N/A
CT 107	2,538	39.1	55.1	0	1.3	0	0	4.4	1.8	60.8	\$22,102	11.4
CT 108	7,087	79.1	20.2	0.3	0.1	0	0.2	0.2	8.0	21	\$30,743	9.9
CT 111.01	5,582	49.5	43.7	0	0	0	3	3.9	7.7	50.6	\$26,202	11.7
CT 111.02	7,647	65.8	29	3.2	0	0	0.9	0.9	1.6	34	\$22,013	19.1
CT 113	5,163	72.9	9.4	0	0	0	15.4	2.2	23.6	27	\$22,208	13.4
CT 114	4,748	52	27.9	0.5	0.4	0	18.1	1.1	24.6	48	\$23,612	18.1
Northampton	21,310	40.1	56.4	0.2	0.1	0.1	0.2	2.9	1.7	59.9	N/A	N/A
CT 9201	5,141	65.1	32.6	0	0	0	0	2.4	1.8	35	\$24,813	16.4
CT 9203 °	6,180	19.1	75.6	0.2	0.1	0	0	5.1	0.4	81	\$17,625	32.3
Robeson	134,913	30.8	24.1	37.6	0.8	0.1	3.8	2.9	8.1	69.3	N/A	N/A
CT 9601.01	4,057	54	34.4	5.3	0	0	4.1	2.1	22.1	45.9	\$17,859	43
CT 9601.02	4,970	54.9	21.5	16.7	0.5	0	2.5	3.8	9.3	45	\$17,449	23.3
CT 9602.01	5,879	46.4	30.7	16	0	0	2.9	4	5	53.6	\$19,557	22.5
CT 9602.02	4,446	22.5	9.8	58.5	0.9	0	4.4	3.9	19.6	77.5	\$18,844	33.1
CT 9603	7,167	36.6	35.9	22.1	0.3	0.5	2.2	2.3	20.7	63.3	\$16,283	43.8
CT 9604.01	7,782	9.1	2	82.4	0.7	0	0.6	5.2	0.7	90.9	\$17,623	36.3
CT 9604.02	3,654	11.2	7.3	73.9	1.3	0	4.3	2	5.8	88.8	\$19,864	29.4
CT 9605.01 °	3,612	4.5	9.3	81.3	0	0	0.2	4.7	0.7	95.5	\$17,737	32.3
CT 9606	6,920	16	10.9	67.3	1.1	0	4.1	0.7	6.5	84.1	\$17,718	29.8
CT 9607.01	6,253	22.4	6.1	54.2	1	0	12.7	3.5	20.2	77.5	\$19,694	36.3
Sampson	63,842	58.5	26	1.7	0.3	0	10.8	2.7	17.5	41.5	N/A	N/A
CT 9703.01	5,932	75.2	15.2	0.1	0.3	0	5.2	4.1	13.4	24.9	\$25,698	18.7
Wilson	81,499	51.1	38.6	0.4	0.9	0.1	6.9	2.1	9.8	49	N/A	N/A
CT 15	5,668	69.6	15.2	0	0.1	0	12.4	2.6	17	30.3	\$26,142	13.1
CT 16	3,179	69.2	20.4	1.1	0.4	0	8.8	0	8.8	30.7	\$26,047	17.6
SUPPLY HEADER PROJECT												
Pennsylvania	12,758,729	81.9	10.9	0.2	3	0	2	2	6.1	18.1	\$26,729	13.5
Greene	38,171	92.3	5.4	0.5	0.2	0	0.3	1.3	1.3	7.7	N/A	N/A
CT 9702	3,204	93.2	6.5	0	0.1	0	0	0.3	0.9	6.9	\$23,707	10.4
CT 9703 ^d	4,520	98.9	0.2	0	0.2	0	0.1	0.6	0.3	1.1	\$26,172	12.4
CT 9705.01	5,130	57.3	33.3	2.8	0.3	0.1	2.1	4.2	7.2	42.8	\$15,159	4.2

TABLE U-1 (cont'd)

Racial, Ethnic, and Poverty Statistics for Census Tracts Within 1 Mile of the Atlantic Coast Pipeline and Supply Header Project

	<u>, , , , , , , , , , , , , , , , , , , </u>											
Project/Location	Total population	White (%) ^{a,}	Black or African American (%) a	American Indian and Alaska Native (%) ^a	Asian (%) ^a	Native Hawaiian and Other Pacific Islander (%) ^a	Some other race (%)	Two or more races (%) a	Hispanic or Latino origin (of any race) (%) a	Total Minority Population (%) a	Median income (dollars) ^a	Percent Below Poverty Level (%) ^a
Westmoreland	362,587	95.1	2.3	0.1	0.9	0	0.2	1.3	1	4.8	N/A	N/A
CT 8017.02	4,607	99.9	0	0.1	0	0	0	0	0.3	0.1	\$32,063	4.2
CT 8017.03	2,750	99.8	0.2	0	0	0	0	0	0.4	0.2	\$24,167	4.3
CT 8019 ^d	6,605	95.6	1	0	1.1	0	0	2.2	0.3	4.3	\$25,504	4.7
CT 8020.01 °	2,562	96.1	1	0	2.5	0	0.1	0.4	0.8	4	\$29,909	3.1
CT 8020.02	7,673	94.8	0.7	0.2	3.3	0	0.1	1	1.2	5.3	\$31,727	6.6
CT 8021.02 °	6,048	96.5	0	0	1.8	0	0	1.6	3.2	3.4	\$37,182	5.7
West Virginia	1,853,881	93.6	3.2	0.2	0.7	0	0.3	2	1.3	6.4	\$22,148	18.1
Doddridge	8,282	97.2	0.9	0.1	0	0	0	1.8	1	2.8	N/A	N/A
CT 9650 ^d	3,906	97.8	0.4	0.3	0	0	0	1.6	0.7	2.3	\$19,244	11
Harrison	69,069	95.8	1.7	0.4	0.5	0.2	0.1	1.3	1.4	4.2	N/A	N/A
CT 314 °	2,860	94.7	0	0	1.5	0	0.3	3.5	0.3	5.3	\$20,998	15.5
Lewis	16,412	97.2	0.9	0	0.2	0.1	0	1.7	0.2	2.9	N/A	N/A
CT 9672 °	3,549	95.5	0	0	0.3	0	0	4.2	0	4.5	\$19,656	22
Marshall	32,716	97.8	0.9	0.3	0.4	0	0.2	0.5	0.9	2.3	N/A	N/A
CT 209	4,435	98.1	1.1	0.1	0.3	0	0	0.3	0	1.8	\$22,830	11.4
Ritchie	10,221	98.3	0.4	0	0	0	0	1.3	0.6	1.7	N/A	N/A
CT 9623 ^d	4,333	98.5	0.3	0	0	0	0	1.2	1.2	1.5	\$19,398	21
Tyler	9,084	98.8	0.2	0.1	0	0	0	8.0	0.6	1.1	N/A	18
CT 9620	2,161	99.4	0	0.4	0	0	0	0.3	0	0.7	\$18,830	16.8
Wetzel	16,314	98.6	0.1	0	0.5	0.1	0	0.7	0.6	1.4	N/A	N/A
CT 304	2,936	99.5	0	0.2	0	0	0	0.3	0.5	0.5	\$18,190	24.6
CT 305 c, d	4,251	98.6	0	0	0.6	0.3	0	0.5	0	1.4	\$19,390	23.6

Sources:

- U.S. Census Bureau 2014.
- b White Alone, Not Hispanic or Latino
- ^c Census tract contains permanent aboveground facility.
- d Census tract contains contractor yard.
- Includes census tracts within one mile of the proposed pipeline facilities and major aboveground facilities, but does not contain any project facilities.
- f Counties with federal lands crossed by the projects.

Grey highlighted values indicate percentage exceeds thresholds defined in text, and is an environmental justice population.

APPENDIX V

SUMMARY OF COMMUNICATIONS WITH FEDERALLY AND STATE RECOGNIZED INDIAN TRIBES FOR THE ATLANTIC COAST PIPELINE AND SUPPLY HEADER PROJECT

		TABLE V-1	
Summary of Communi	ications with Federal	ly Recognized Indian Tribes for the Atlantic Coast Pipeline and Supply Header Proje	ect
Tribe	Date	Summary	Filed to the Docket
Absentee-Shawnee Tribe of Indians of Oklahoma	7/29/2014	Initial letter from Atlantic to the Tribe requesting comments on the ACP.	9/18/2015
	10/17/2014	Follow-up letter from Atlantic to the Tribe requesting comments on the ACP.	9/18/2015
	10/28/2014	Initial letter from DETI to the Tribe requesting comments on the SHP.	9/18/2015
	12/4/2014	Follow-up telephone phone call (message) from Atlantic and DETI to the Tribe requesting comments on the ACP and SHP.	9/18/2015
	3/25/2015	Consultation letter from FERC to the Tribe requesting comments on the ACP and SHP.	9/18/2015
	10/28/2015	Letter from Atlantic to the Tribe, a MNF Tribal Partner, transmitting a draft archaeological survey report and draft unanticipated discoveries plan for the MNF.	10/30/2015
	6/21/2016	Email from FERC to the Tribe requesting comments on the ACP and SHP.	9/15/2016
	8/29/2016	Letter from Atlantic to the Tribe, a MNF Tribal Partner, transmitting an updated draft archaeological survey report for the MNF. (Note: this letter also references an updated unanticipated discoveries plan for the MNF; however, a copy of the plan inadvertently was omitted from this submittal.)	9/15/2016
	10/4/2016	Letter from Atlantic to the Tribe, a MNF Tribal Partner, transmitting an updated unanticipated discoveries plan for the MNF. (Note: the updated plan inadvertently was omitted from a submittal on 8/29/2016.)	10/31/2016
	10/18/2016	Letter from Atlantic and DETI to the Tribe transmitting updated route maps and renewing requests for comments for the ACP and SHP.	10/31/2016
Catawba Indian Nation	10/17/2014	Initial letter from Atlantic to the Tribe requesting comments on the ACP.	9/18/2015
	11/12/2014	Letter from the Tribe to Atlantic requesting a cultural resources survey for the ACP.	9/18/2015
	3/25/2015	Consultation letter from FERC to the Tribe requesting comments on the ACP and SHP.	9/18/2015
	6/21/2016	Email from FERC to the Tribe requesting comments on the ACP and SHP.	9/15/2016
	6/22/2016	Email from the Tribe to FERC requesting additional information on the ACP and SHP.	9/15/2016
	8/8/2016	Letter from Atlantic and DETI to the Tribe (sent at FERC's request) providing updated project descriptions and maps for the ACP and SHP.	8/15/2016
	8/25/2016	Letter from the Tribe to Atlantic/DETI in which the Tribe states there are no concerns regarding cultural resource sites in the ACP and SHP project areas. The Tribe additionally asked to be notified in the event of an unanticipated find.	9/1/2016
	10/18/2016	Letter from Atlantic and DETI to the Tribe transmitting updated route maps and renewing requests for comments on the ACP and SHP.	10/31/2016

		TABLE V-1 (cont'd)	
Summary of	Communications with Federall	y Recognized Indian Tribes for the Atlantic Coast Pipeline and Supply Header Proje	ct
Tribe	Date	Summary	Filed to the Docket
Cherokee Nation	7/29/2014	Initial letter from Atlantic to the Tribe requesting comments on the ACP.	9/18/2015
	10/17/2014	Follow-up letter from Atlantic to the Tribe requesting comments on the ACP.	9/18/2015
	12/4/2014	Follow-up telephone call (message) from Atlantic to the Tribe requesting comments on the ACP.	9/18/2015
	12/19/2014	Voicemail message from the Tribe regarding the ACP.	9/18/2015
	12/19/2014	Email from Atlantic to the Tribe transmitting copies of Atlantic's 7/29/14 and 10/17/14 letters requesting comments on the ACP.	9/18/2015
	3/25/2015	Consultation letter from FERC to the Tribe requesting comments on the ACP and SHP.	9/18/2015
	10/28/2015	Letter from Atlantic to the Tribe, a MNF Tribal Partner, transmitting a draft archaeological survey report and draft unanticipated discoveries plan for the MNF.	10/30/2015
	6/21/2016	Email from FERC to the Tribe requesting comments on the ACP and SHP.	9/15/2016
	8/29/2016	Letter from Atlantic to the Tribe, a MNF Tribal Partner, transmitting an updated draft archaeological survey report for the MNF. (Note: this letter also references an updated unanticipated discoveries plan for the MNF; however, a copy of the plan inadvertently was omitted from this submittal.)	9/15/2016
	10/4/2016	Letter from Atlantic to the Tribe, a MNF Tribal Partner, transmitting an updated unanticipated discoveries plan for the MNF. (Note: the updated plan inadvertently was omitted from a submittal on 8/29/2016.)	10/31/2016
	10/18/2016	Letter from Atlantic and DETI to the Tribe transmitting updated route maps and renewing requests for comments on the ACP and SHP.	10/31/2016
Delaware Nation	7/29/2014	Initial letter from Atlantic to the Tribe requesting comments on the ACP.	9/18/2015
	10/17/2014	Follow-up letter from Atlantic to the Tribe requesting comments on the ACP.	9/18/2015
	10/28/2014	Initial letter from DETI to the Tribe requesting comments on the SHP.	9/18/2014
	12/1/2014	Letter from the Tribe to FERC in which the Tribe states that no sites of interest to the Tribe will be affected by the ACP. The Tribe additionally asked to be notified in the event of an unanticipated find.	9/18/2015
	2/11/2015	Letter from the Tribe to DETI in which the Tribe states that no sites of interest to the Tribe will be affected by the SHP. The Tribe additionally asked to be notified in the event of an unanticipated find.	9/18/2015
	3/25/2015	Consultation letter from FERC to the Tribe requesting comments on the ACP and SHP.	9/18/2015
	10/28/2015	Letter from Atlantic to the Tribe, a MNF Tribal Partner, transmitting a draft archaeological survey report and draft unanticipated discoveries plan for the MNF.	10/30/2015
	1/8/2016	Email from the Tribe to Atlantic concurring with the unanticipated discoveries plan for the MNF.	1/29/2016
	6/21/2016	Email from FERC to the Tribe requesting comments on the ACP and SHP.	9/15/2016

		TABLE V-1 (cont'd)	
Summary of Commu	unications with Federal	ly Recognized Indian Tribes for the Atlantic Coast Pipeline and Supply Header Proje	ct
Tribe	Date	Summary	Filed to the Docket
	8/29/2016	Letter from Atlantic to the Tribe, a MNF Tribal Partner, transmitting an updated draft archaeological survey report for the MNF. (Note: this letter also references an updated unanticipated discoveries plan for the MNF; however, a copy of the plan inadvertently was omitted from this submittal.)	9/15/2016
	10/4/2016	Letter from Atlantic to the Tribe, a MNF Tribal Partner, transmitting an updated unanticipated discoveries plan for the MNF. (Note: the updated plan inadvertently was omitted from a submittal on 8/29/2016.)	10/31/2016
	10/18/2016	Letter from Atlantic and DETI to the Tribe transmitting updated route maps and renewing requests for comments on the ACP and SHP.	10/31/2016
Delaware Tribe of Indians	7/29/2014	Initial letter from Atlantic to the Tribe requesting comments on the ACP.	9/18/2015
	10/17/2014	Follow-up letter from Atlantic to the Tribe requesting comments on the ACP.	9/18/2015
	10/28/2014	Initial letter from DETI to the Tribe requesting comments on the SHP.	9/18/2014
	12/4/2014	Follow-up telephone phone call (message) from Atlantic/DETI to the Tribe requesting comments on the ACP and SHP.	9/18/2015
	3/25/2015	Consultation letter from FERC to the Tribe requesting comments on the ACP and SHP.	9/18/2015
	10/28/2015	Letter from Atlantic to the Tribe, a MNF Tribal Partner, transmitting a draft archaeological survey report and draft unanticipated discoveries plan for the MNF.	10/30/2015
	6/21/2016	Email from FERC to the Tribe requesting comments on the ACP and SHP.	9/15/2016
	6/21/2016	Email from the Tribe to FERC in which the Tribe states that its land interests in Virginia are in Accomack and Northampton Counties and its land interests in West Virginia are in Brooke, Hancock, Marshall, and Ohio Counties. (Note: the ACP and SHP do not cross these Counties.)	9/15/2016
	8/10/2016	Letter from Atlantic and DETI to the Tribe (sent at FERC's request) providing updated project descriptions and maps for the ACP and SHP and copies of survey reports for Pennsylvania and West Virginia.	8/15/2016
	8/29/2016	Letter from Atlantic to the Tribe, a MNF Tribal Partner, transmitting an updated draft archaeological survey report for the MNF. (Note: this letter also references an updated unanticipated discoveries plan for the MNF; however, a copy of the plan inadvertently was omitted from this submittal.)	9/15/2016
	10/4/2016	Letter from Atlantic to the Tribe, a MNF Tribal Partner, transmitting an updated unanticipated discoveries plan for the MNF. (Note: the updated plan inadvertently was omitted from a submittal on 8/29/2016.)	10/31/2016
	10/18/2016	Letter from Atlantic and DETI to the Tribe transmitting updated route maps and renewing requests for comments on the ACP and SHP.	10/31/2016
	2/9/2017	Letter from Atlantic and DETI to the Tribe transmitting recent Phase I archaeological survey reports and requesting comments on the ACP and SHP.	
Eastern Band of Cherokee Indians	7/29/2014	Initial letter from Atlantic to the Tribe requesting comments on the ACP.	9/18/2015
	10/17/2014	Follow-up letter from Atlantic to the Tribe requesting comments on the ACP.	9/18/2015

		TABLE V-1 (cont'd)	
Summary of Commur	nications with Federal	ly Recognized Indian Tribes for the Atlantic Coast Pipeline and Supply Header Proje	ect
Tribe	Date	Summary	Filed to the Docket
	11/5/2014	Email from the Tribe to FERC in which the Tribe states that the ACP is outside the aboriginal territory of the Cherokee people.	9/18/2015
	3/25/2015	Consultation letter from FERC to the Tribe requesting comments on the ACP and SHP.	9/18/2015
	10/28/2015	Letter from Atlantic to the Tribe, a MNF Tribal Partner, transmitting a draft archaeological survey report and draft unanticipated discoveries plan for the MNF.	10/30/2015
	6/21/2016	Email from FERC to the Tribe requesting comments on the ACP and SHP.	9/15/2016
	9/7/2016	Letter from the Tribe to FERC in which the Tribe states that the ACP and SHP are within the aboriginal territory of the Cherokee. The Tribe additionally requested updated project information and copies of archaeological survey reports.	9/22/2016
	10/5/2016	Letter from Atlantic to the Tribe providing updated information on the ACP and SHP and transmitting copies of archaeological survey reports for the projects.	10/17/2016
	8/29/2016	Letter from Atlantic to the Tribe, a MNF Tribal Partner, transmitting an updated draft archaeological survey report for the MNF. (Note: this letter also references an updated unanticipated discoveries plan for the MNF; however, a copy of the plan inadvertently was omitted from this submittal.)	9/15/2016
	9/7/2016	Letter from the Tribe to FERC requesting topographic maps and survey reports.	9/22/16
	10/4/2016	Letter from Atlantic to the Tribe, a MNF Tribal Partner, transmitting an updated unanticipated discoveries plan for the MNF. (Note: the updated plan inadvertently was omitted from a submittal on 8/29/2016.)	10/31/2016
	10/5/2016	Letter from Atlantic and DETI to the Tribe transmitting Phase I archaeological survey reports and updated, revised route maps and renewing requests for comments on the ACP and SHP.	10/31/2016
	2/9/2017	Letter from Atlantic and DETI to the Tribe transmitting recent Phase I archaeological survey reports and requesting comments on the ACP and SHP.	
Eastern Shawnee Tribe of Oklahoma	7/29/2014	Initial letter from Atlantic to the Tribe requesting comments on the ACP.	9/18/2015
	10/17/2014	Follow-up letter from Atlantic to the Tribe requesting comments on the ACP.	9/18/2015
	10/28/2014	Initial letter from DETI to the Tribe requesting comments on the SHP.	9/18/2014
	12/4/2014	Follow-up telephone phone call (message) from Atlantic/DETI to the Tribe requesting comments on the ACP and SHP.	9/18/2015
	3/25/2015	Consultation letter from FERC to the Tribe requesting comments on the ACP and SHP.	9/18/15
	10/28/2015	Letter from Atlantic to the Tribe, a MNF Tribal Partner, transmitting a draft archaeological survey report and draft unanticipated discoveries plan for the MNF.	10/30/2015
	6/21/2016	Email from FERC to the Tribe requesting comments on the ACP and SHP.	9/15/2016
	8/1/2016	Email from the Tribe to FERC requesting a follow-up telephone call.	9/15/2016
	8/4/2016	Follow-up telephone call from FERC to the Tribe in which the Tribe requested additional information on the ACP.	9/15/2016

<	
7	

		TABLE V-1 (cont'd)	
•		ly Recognized Indian Tribes for the Atlantic Coast Pipeline and Supply Header Project	
Tribe	Date	Summary	Filed to the Docket
	8/29/2016	Letter from Atlantic to the Tribe, a MNF Tribal Partner, transmitting an updated draft archaeological survey report for the MNF. (Note: this letter also references an updated unanticipated discoveries plan for the MNF; however, a copy of the plan inadvertently was omitted from this submittal.)	9/15/2016
	10/4/2016	Letter from Atlantic to the Tribe, a MNF Tribal Partner, transmitting an updated unanticipated discoveries plan for the MNF. (Note: the updated plan inadvertently was omitted from a submittal on 8/29/2016.)	10/31/2016
	10/18/2016	Letter from Atlantic and DETI to the Tribe transmitting updated route maps and renewing requests for comments on the ACP and SHP.	10/31/2016
Pamunkey Tribe	4/24/2015	Initial letter from Atlantic to the Commonwealth recognized Tribe requesting comments on the ACP.	9/18/2015
	8/5/2015	Initial letter from Atlantic to the federally recognized Tribe requesting comments on the ACP.	9/18/2015
	10/18/2016	Letter from Atlantic and DETI to the Tribe transmitting updated route maps and renewing requests for comments on the ACP and SHP.	10/31/2016
	5/3/2017	Meeting of Virginia tribes and Dominion about ACP project impacts	5/26/2017
	5/12/2017	Letter from Atlantic to the Tribe transmitting archaeology and architecture reports for the Virginia segment of the ACP.	5/26/2017
Seneca-Cayuga Nation	10/28/2014	Initial letter from DETI to the Tribe requesting comments on the SHP.	9/18/2015
	10/28/2015	Letter from Atlantic to the Tribe, a MNF Tribal Partner, transmitting a draft archaeological survey report and draft unanticipated discoveries plan for the MNF.	10/30/2015
	12/4/2014	Follow-up phone call from NRG to the Tribe requesting comments on the SHP.	9/18/2015
	6/21/2016	Email from FERC to the Tribe requesting comments on the ACP and SHP.	9/15/2016
	8/29/2016	Letter from Atlantic to the Tribe, a MNF Tribal Partner, transmitting an updated draft archaeological survey report for the MNF. (Note: this letter also references an updated unanticipated discoveries plan for the MNF; however, a copy of the plan inadvertently was omitted from this submittal.)	9/15/2016
	10/4/2016	Letter from Atlantic to the Tribe, a MNF Tribal Partner, transmitting an updated unanticipated discoveries plan for the MNF. (Note: the updated plan inadvertently was omitted from a submittal on 8/29/2016.)	10/31/2016
	10/18/2016	Letter from Atlantic and DETI to the Tribe transmitting updated route maps and renewing requests for comments on the ACP and SHP.	10/31/2016
Seneca Nation of Indians	10/28/2014	Initial letter from DETI to the Tribe requesting comments on the SHP.	
	10/28/2015	Letter from Atlantic to the Tribe, a MNF Tribal Partner, transmitting a draft archaeological survey report and draft unanticipated discoveries plan for the MNF.	10/30/2015
	12/4/2014	Follow-up phone call from NRG to the Tribe requesting comments on the SHP.	
	6/21/2016	Email from FERC to the Tribe requesting comments on the ACP and SHP.	9/15/2016

_	
^	
Ġ	١
_	

		TABLE V-1 (cont'd)	
Summary of Comm	unications with Federal	ly Recognized Indian Tribes for the Atlantic Coast Pipeline and Supply Header Proje	ct
Tribe	Date	Summary	Filed to the Docket
	7/5/2016	Email from the Tribe to FERC expressing interest in the ACP and SHP and requesting an archaeological survey in undisturbed areas.	9/15/2016
	8/29/2016	Letter from Atlantic to the Tribe, a MNF Tribal Partner, transmitting an updated draft archaeological survey report for the MNF. (Note: this letter also references an updated unanticipated discoveries plan for the MNF; however, a copy of the plan inadvertently was omitted from this submittal.)	9/15/2016
	10/4/2016	Letter from Atlantic to the Tribe, a MNF Tribal Partner, transmitting an updated unanticipated discoveries plan for the MNF. (Note: the updated plan inadvertently was omitted from a submittal on 8/29/2016.)	10/31/2016
	10/18/2016	Letter from Atlantic and DETI to the Tribe transmitting updated route maps and renewing requests for comments on the ACP and SHP.	10/31/2016
The Shawnee Tribe	7/29/2014	Initial letter from Atlantic to the Tribe requesting comments on the ACP.	9/18/2015
	10/17/2014	Follow-up letter from Atlantic to the Tribe requesting comments on the ACP.	9/18/2015
	10/28/2014	Initial letter from DETI to the Tribe requesting comments on the SHP.	
	12/4/2014	Follow-up phone call from Atlantic to the Tribe requesting comments on the ACP.	9/18/2015
	12/4/2014	Follow-up phone call from DETI to the Tribe requesting comments on the SHP.	
	3/25/2015	Consultation letter from FERC to the Tribe requesting comments on the ACP and SHP.	9/18/2015
	10/28/2015	Letter from Atlantic to the Tribe, a MNF Tribal Partner, transmitting a draft archaeological survey report and draft unanticipated discoveries plan for the MNF.	10/30/2015
	6/21/2016	Email from FERC to the Tribe requesting comments on the ACP and SHP.	9/15/2016
	8/29/2016	Letter from Atlantic to the Tribe, a MNF Tribal Partner, transmitting an updated draft archaeological survey report for the MNF. (Note: this letter also references an updated unanticipated discoveries plan for the MNF; however, a copy of the plan inadvertently was omitted from this submittal.)	9/15/2016
	10/4/2016	Letter from Atlantic to the Tribe, a MNF Tribal Partner, transmitting an updated unanticipated discoveries plan for the MNF. (Note: the updated plan inadvertently was omitted from a submittal on 8/29/2016.)	10/31/2016
	10/18/2016	Letter from Atlantic and DETI to the Tribe transmitting updated route maps and renewing requests for comments on the ACP and SHP.	10/31/2016
Stockbridge Munsee Community	3/25/2015	Consultation letter from FERC to the Tribe requesting comments on the ACP and SHP.	9/18/2015
	4/24/2015	Initial letter from Atlantic to the Tribe requesting comments on the ACP.	9/18/2015
	4/30/2015	Letter from the Tribe to Atlantic deferring consultation on the ACP.	9/18/2015
	6/21/2016	Email from FERC to the Tribe requesting comments on the ACP and SHP.	9/15/2016
Tonawanda Band of Seneca	10/28/2014	Initial letter from DETI to the Tribe requesting comments on the SHP.	9/18/2015
	12/4/2014	Follow-up phone call from DETI to the Tribe requesting comments on the SHP.	

Summary of Communicat	tions with Federal	TABLE V-1 (cont'd) Iy Recognized Indian Tribes for the Atlantic Coast Pipeline and Supply Header Proje	ct
Tribe	Date	Summary	Filed to the Docket
	10/28/2015	Letter from Atlantic to the Tribe, a MNF Tribal Partner, transmitting a draft archaeological survey report and draft unanticipated discoveries plan for the MNF.	10/30/2015
	6/21/2016	Email from FERC to the Tribe requesting comments on the ACP and SHP.	9/15/2016
	6/23/2016	Telephone call from FERC to the Tribe in which the Tribe requested additional information on the ACP and SHP.	
	8/8/2016	Letter from Atlantic and DETI to the Tribe (sent at FERC's request) providing updated project descriptions and maps for the ACP and SHP.	8/15/2016
	8/29/2016	Letter from Atlantic to the Tribe, a MNF Tribal Partner, transmitting an updated draft archaeological survey report for the MNF. (Note: this letter also references an updated unanticipated discoveries plan for the MNF; however, a copy of the plan inadvertently was omitted from this submittal.)	9/15/2016
	10/4/2016	Letter from Atlantic to the Tribe, a MNF Tribal Partner, transmitting an updated unanticipated discoveries plan for the MNF. (Note: the updated plan inadvertently was omitted from a submittal on 8/29/2016.)	10/31/2016
	10/18/2016	Letter from Atlantic and DETI to the Tribe transmitting updated route maps and renewing requests for comments on the ACP and SHP.	10/31/2016
Tuscarora Nation of New York	7/29/2014	Initial letter from Atlantic to the Tribe requesting comments on the ACP.	9/18/2015
	10/17/2014	Follow-up letter from Atlantic to the Tribe requesting comments on the ACP.	9/18/2015
	12/4/2014	Follow-up phone call from NRG to the Tribe requesting comments on the ACP.	9/18/2015
	3/25/2015	Consultation letter from FERC to the Tribe requesting comments on the ACP and SHP.	9/18/2015
	10/28/2015	Letter from Atlantic to the Tribe, a MNF Tribal Partner, transmitting a draft archaeological survey report and draft unanticipated discoveries plan for the MNF.	10/30/2015
	6/21/2016	Email from FERC to the Tribe requesting comments on the ACP and SHP.	9/15/2016
	6/23/2016	Telephone call from FERC to the Tribe in which the Tribe requested additional information on the ACP and SHP.	9/15/2016
	8/8/2016	Letter from Atlantic and DETI to the Tribe (sent at FERC's request) providing updated project descriptions and maps for the ACP and SHP.	8/15/2016
	8/29/2016	Letter from Atlantic to the Tribe, a MNF Tribal Partner, transmitting an updated draft archaeological survey report for the MNF. (Note: this letter also references an updated unanticipated discoveries plan for the MNF; however, a copy of the plan inadvertently was omitted from this submittal.)	9/15/2016
	10/4/2016	Letter from Atlantic to the Tribe, a MNF Tribal Partner, transmitting an updated unanticipated discoveries plan for the MNF. (Note: the updated plan inadvertently was omitted from a submittal on 8/29/2016.)	10/31/2016
	10/18/2016	Letter from Atlantic and DETI to the Tribe transmitting updated route maps and renewing requests for comments on the ACP and SHP.	10/31/2016
United Keetoowah Band of Cherokee Indians	7/29/2014	Initial letter from Atlantic to the Tribe requesting comments on the ACP.	9/18/2015
	10/17/2014	Follow-up letter from Atlantic to the Tribe requesting comments on the ACP.	9/18/2015

Summ	nary of Communications with Federall	ly Recognized Indian Tribes for the Atlantic Coast Pipeline and Supply Header Proje	ct	
Tribe	Date	Summary	Filed to the Docket	
	10/29/2014	Email from the Tribe to Atlantic deferring consultation on the ACP.	9/18/2015	
	3/25/2015	Consultation letter from FERC to the Tribe requesting comments on the ACP and SHP.	9/18/2015	
	10/28/2015	Letter from Atlantic to the Tribe, a MNF Tribal Partner, transmitting a draft archaeological survey report and draft unanticipated discoveries plan for the MNF.	10/30/2015	
	6/21/2016	Email from FERC to the Tribe requesting comments on the ACP and SHP.	9/15/2016	
	8/29/2016	Letter from Atlantic to the Tribe, a MNF Tribal Partner, transmitting an updated draft archaeological survey report for the MNF. (Note: this letter also references an updated unanticipated discoveries plan for the MNF; however, a copy of the plan inadvertently was omitted from this submittal.)	9/15/2016	
	10/4/2016	Letter from Atlantic to the Tribe, a MNF Tribal Partner, transmitting an updated unanticipated discoveries plan for the MNF. (Note: the updated plan inadvertently was omitted from a submittal on 8/29/2016.)	10/31/2016	

		TABLE V-2	
Sum	mary of Communication	ns with State Recognized Indian Tribes for the Atlantic Coast Pipeline ^a	
Tribe	Date	Summary	Filed to the Docket
VIRGINIA			
Cheroenhaka (Nottoway) Tribe	10/18/2016	Letter from Atlantic to the Tribe transmitting updated route maps and requesting comments on the ACP.	10/31/2016
	5/3/2017	Meeting of Virginia tribes and Dominion about ACP project impacts	5/26/2017
Chickahominy Tribe	10/18/2016	Letter from Atlantic to the Tribe transmitting updated route maps and requesting comments on the ACP.	10/31/2016
	5/3/2017	Meeting of Virginia tribes and Dominion about ACP project impacts	5/26/2017
Eastern Chickahominy Tribe	4/24/2015	Initial letter from Atlantic to the Tribe requesting comments on the ACP.	9/18/2015
	10/18/2016	Follow-up letter from Atlantic to the Tribe transmitting updated route maps and renewing the request for comments on the ACP.	10/31/2016
Monacan Indian Nation	3/31/2015	Letter from the Tribe to the FERC opposing construction of the ACP through Nelson County, Virginia, and requesting a Traditional Cultural Properties study.	4/6/2015
	4/24/2015	Initial letter from Atlantic to the Tribe requesting comments on the ACP.	9/18/2015
	10/18/2016	Follow-up letter from Atlantic to the Tribe transmitting updated route maps and renewing the request for comments on the ACP.	10/31/2016
	5/3/2017	Meeting of Virginia tribes and Dominion about ACP project impacts	5/26/2017
Mattaponi Tribe	4/24/2015	Initial letter from Atlantic to the Tribe requesting comments on the ACP.	9/18/2015
	10/18/2016	Follow-up letter from Atlantic to the Tribe transmitting updated route maps and renewing the request for comments on the ACP.	10/31/2016
	5/3/2017	Meeting of Virginia tribes and Dominion about ACP project impacts	5/26/2017
Nansemond Tribe	4/24/2015	Initial letter from Atlantic to the Tribe requesting comments on the ACP.	9/18/2015
	10/18/2016	Follow-up letter from Atlantic to the Tribe transmitting updated route maps and renewing the request for comments on the ACP.	10/31/2016
Nottoway Tribe	4/24/2015	Initial letter from Atlantic to the Tribe requesting comments on the ACP.	9/18/2015
	5/3/2017	Meeting of Virginia tribes and Dominion about ACP project impacts	5/26/2017
	10/18/2016	Follow-up letter from Atlantic to the Tribe transmitting updated route maps and renewing the request for comments on the ACP.	10/31/2016
Patawomeck Tribe	4/24/2015	Initial letter from Atlantic to the Tribe requesting comments on the ACP.	9/18/2015
	10/18/2016	Follow-up letter from Atlantic to the Tribe transmitting updated route maps and renewing the request for comments on the ACP.	10/31/2016
Rappahannock Tribe	4/24/2015	Initial letter from Atlantic to the Tribe requesting comments on the ACP.	9/18/2015
	10/18/2016	Follow-up letter from Atlantic to the Tribe transmitting updated route maps and renewing the request for comments on the ACP.	10/31/2016
Upper Mattaponi	4/24/2015	Initial letter from Atlantic to the Tribe requesting comments on the ACP.	9/18/2015
	10/18/2016	Follow-up letter from Atlantic to the Tribe transmitting updated route maps and renewing the request for comments on the ACP.	10/31/2016
	5/3/2017	Meeting of Virginia tribes and Dominion about ACP project impacts	5/26/2017

		TABLE V-2 (cont'd)					
Summary of Communications with State Recognized Indian Tribes for the Atlantic Coast Pipeline ^a							
ribe Date Summary							
NORTH CAROLINA							
Coharie Tribe	4/24/2015	Initial letter from Atlantic to the Tribe requesting comments on the ACP.	9/18/2015				
	10/18/2016	Follow-up letter from Atlantic to the Tribe transmitting updated route maps and renewing the request for comments on the ACP.	10/31/2016				
Haliwa-Saponi Indian Tribe	10/17/2014	Initial letter from Atlantic to the Tribe requesting comments on the ACP.	9/18/2015				
	1/26/2015	Letter from the Tribe to FERC expressing support for the ACP.	2/5/2015				
	9/15/2016	Minutes from a meeting to discuss the ACP.	10/17/2016				
	10/18/2016	Follow-up letter from Atlantic to the Tribe transmitting updated route maps and renewing the request for comments on the ACP.	10/31/2016				
Lumbee Tribe of North Carolina	10/17/2014	Initial letter from Atlantic to the Tribe requesting comments on the ACP.	9/18/2015				
	10/18/2016	Follow-up letter from Atlantic to the Tribe transmitting updated route maps and renewing the request for comments on the ACP.	10/31/2016				
	10/31/2016	Email from Tribe to Atlantic requesting more detailed maps.	11/29/2016				
	11/2/2016	Letter from Atlantic to the Tribe transmitting more detailed project maps.	11/29/2016				
Meherrin Indian Tribe	4/24/2015	Initial letter from Atlantic to the Tribe requesting comments on the ACP.	9/18/2015				
	10/18/2016	Follow-up letter from Atlantic to the Tribe transmitting updated route maps and renewing the request for comments on the ACP.	10/31/2016				
Occaneechi Band of the Saponi Nation	4/24/2015	Initial letter from Atlantic to the Tribe requesting comments on the ACP.	9/18/2015				
	10/18/2016	Follow-up letter from Atlantic to the Tribe transmitting updated route maps and renewing the request for comments on the ACP.	10/31/2016				
Sappony Tribe	4/24/2015	Initial letter from Atlantic to the Tribe requesting comments on the ACP.	9/18/2015				
	10/18/2016	Follow-up letter from Atlantic to the Tribe transmitting updated route maps and renewing the request for comments on the ACP.	10/31/2016				
Waccamaw Siouan Tribe	4/24/2015	Initial letter from Atlantic to the Tribe requesting comments on the ACP.	9/18/2015				
	10/18/2016	Follow-up letter from Atlantic to the Tribe transmitting updated route maps and renewing the request for comments on the ACP.	10/31/2016				

There are no state recognized tribes in West Virginia or Pennsylvania.

APPENDIX W

CUMULATIVE IMPACTS

- TABLE W-1 PAST, PRESENT, AND REASONABLY FORESEEABLE
 FUTURE ACTIONS WITHIN THE GEOGRAPHIC SCOPE OF
 INFLUENCE FOR THE ATLANTIC COAST PIPELINE AND
 SUPPLY HEADER PROJECT
- FIGURE W-1 POTENTIAL EFFECT ZONE FOR CUMULATIVE IMPACTS

TABLE W-1 PAST, PRESENT, AND REASONABLY FORESEEABLE FUTURE ACTIONS WITHIN THE GEOGRAPHIC SCOPE OF INFLUENCE FOR THE ATLANTIC COAST PIPELINE AND SUPPLY HEADER PROJECT

				TABLE W-1				
	Past, Present, and Reason	onably Foreseeable Futu	re Actions withir	the Geographic Scope of Infl	uence for the Atla	ntic Coast Pipel	ine and Supply Header Pr	oject
Project/ Facility	Project Name	Proponent	Common Counties/Cities	Description	Nearest Approx. Milepost or Facility	Approx. Distance and Direction from Project	Status	Past, Present, or RFFA ^a
	TIC COAST PIPELINE							
	urisdictional Projects							
AP-1	Mountain Valley Pipeline Project	EQT Midstream Partners, LP	Harrison, Lewis	See section 4.13.2.2	0.0	0.7 mile northwest	Anticipated in-service December 2018	Present
AP-1	Virginia Southside Expansion Project	Transcontinental Gas Pipe Line Company, LLC	Brunswick	See section 4.13.2.2	0.6	0.3 mile west	Completed September 2015	Past
AP-1	Virginia Southside Expansion Project II	Transcontinental Gas Pipe Line Company, LLC	Brunswick	See section 4.13.2.2	0.6	0.3 mile west	Anticipated completion Winter 2017	Present
AP-1	WB Xpress Project	Columbia Gas Transmission, LLC	Randolph	See section 4.13.2.2	55-56	<0.25 mile	Anticipated to start in January 2017; in-service June and October 2018	Present
Nonjuri	sdictional Projects							
AP-1	Atlantic Coast Pipeline Utility Services	Atlantic Coast Pipeline, LLC	Lewis	Utility services for Compressor Station 1	7.5	Compressor Station 1	To coincide with construction of Compressor Station 1	Present
AP-1	Atlantic Coast Pipeline, Pipeline Relocation and Road Upgrade	Atlantic Coast Pipeline, LLC	Lewis	Upgrade an existing road within/near Compressor Station 1	7.5	Compressor Station 1	To coincide with construction of Compressor Station 1	Present
AP-1	Atlantic Coast Pipeline Communications Network	Atlantic Coast Pipeline, LLC	Lewis	Microwave tower at Compressor Station 1	7.5	Compressor Station 1	To coincide with construction of Compressor Station 1	Present
AP-1	Atlantic Coast Pipeline Communications Network	Atlantic Coast Pipeline, LLC	Randolph	Microwave tower at the Long Run M&R Station	47.3	Long Run M&R Station	To coincide with construction of the Long Run M&R Station	Present
AP-1	Atlantic Coast Pipeline Utility Services	Atlantic Coast Pipeline, LLC	Buckingham	Utility services for Compressor Station 2	191.5	Compressor Station 2	To coincide with construction of Compressor Station 2	Present
AP-1	Atlantic Coast Pipeline Communications Network	Atlantic Coast Pipeline, LLC	Buckingham	Microwave tower at Compressor Station 2	191.5	Compressor Station 2	To coincide with construction of Compressor Station 2	Present
AP-1	Atlantic Coast Pipeline Communications Network	Atlantic Coast Pipeline, LLC	Prince Edward	Microwave tower at or adjacent to Valve Site 12	225.8	Valve Site 12	To coincide with construction of MLV 12	Present
AP-1	Atlantic Coast Pipeline Communications Network	Atlantic Coast Pipeline, LLC	Nottoway	Microwave tower at or adjacent to Valve Site 13	245.2	Valve Site 13	To coincide with construction of MLV 13	Present

_	•
-	۲
_	
- 1	
ĸ	١

TABLE W-1 (cont'd) Past, Present, and Reasonably Foreseeable Future Actions within the Geographic Scope of Influence for the Atlantic Coast Pipeline and Supply Header Project Approx.

Project/ Facility	Project Name	Proponent	Common Counties/Cities	Description	Nearest Approx. Milepost or Facility	Approx. Distance and Direction from Project	Status	Past, Present, or RFFA ^a
AP-2	Atlantic Coast Pipeline Office Building	Atlantic Coast Pipeline, LLC	Northampton	A new office building for pipeline operations to be built on the same site as Compressor Station 2	0.0	Compressor Station 3	To coincide with construction of Compressor Station 3	Present
AP-2	Atlantic Coast Pipeline Utility Services	Atlantic Coast Pipeline, LLC	Northampton	Utility services for Compressor Station 3 and office building	0.0	Compressor Station 3	To coincide with construction of Compressor Station 3	Present
AP-2	Atlantic Coast Pipeline Communications Network	Atlantic Coast Pipeline, LLC	Northampton	Microwave tower at Compressor Station 3	0.0	Compressor Station 3	To coincide with construction of Compressor Station 3	Present
AP-2	Atlantic Coast Pipeline Office Building	Atlantic Coast Pipeline, LLC	Johnston	A new office building for pipeline operations to be built on the same site as the Smithfield M&R Station	92.7	Smithfield M&R Station	To coincide with construction of the M&R station	Present
AP-2	Atlantic Coast Pipeline Utility Services	Atlantic Coast Pipeline, LLC	Johnston	Utility services for the Smithfield M&R Station and office	92.7	Smithfield M&R Station	To coincide with construction of the M&R Station	Present
AP-2	Atlantic Coast Pipeline Communications Network	Atlantic Coast Pipeline, LLC	Johnston	Microwave tower at the Smithfield M&R Station	92.7	Smithfield M&R Station	To coincide with construction of the M&R Station	Present
AP-2	Piedmont Facility Modifications	Piedmont Natural Gas	Johnston	Piping modifications and additions for interconnect at the Smithfield M&R Station	92.7	Smithfield M&R Station	Construction in Winter 2018	Present
AP-2	Piedmont Facility Modifications	Piedmont Natural Gas	Cumberland	Piping modifications and additions for the interconnect at the Fayetteville M&R Station	132.9	Fayetteville M&R Station	Construction in Winter 2018	Present
AP-2	Atlantic Coast Pipeline Utility Services	Atlantic Coast Pipeline, LLC	Cumberland	Utility services for the Fayetteville M&R Station	132.9	Fayetteville M&R Station	To coincide with construction of the M&R Station	Present
AP-2	Atlantic Coast Pipeline Communications Network	Atlantic Coast Pipeline, LLC	Cumberland	Microwave tower at the Fayetteville M&R Station	132.9	Fayetteville M&R Station	To coincide with construction of ACP aboveground facilities	Present
AP-2	Piedmont Pipeline	Piedmont Natural Gas	Robeson	26 miles of 20-inch natural gas pipeline	182.9	Crosses; Pembroke M&R Station	Anticipated Winter 2018	Present
AP-2	Piedmont Aboveground Facilities	Piedmont Natural Gas	Robeson	Piping modifications and additions for the interconnect at the Pembroke M&R Station	182.9	Pembroke M&R Station	Construction in Winter 2018	Present

TABLE W-1 (cont'd)

Project/			Common		Nearest Approx. Milepost or	Approx. Distance and Direction from		Past, Present, or
Facility	Project Name	Proponent	Counties/Cities	Description	Facility	Project	Status	RFFA ^a
AP-2	Atlantic Coast Pipeline Utility Services	Atlantic Coast Pipeline, LLC	Robeson	Utility services for the Pembroke M&R Station	182.9	Pembroke M&R Station	To coincide with construction of the M&R Station	Present
AP-2	Atlantic Coast Pipeline Communications Network	Atlantic Coast Pipeline, LLC	Robeson	Microwave tower at the Pembroke M&R Station	182.9	Pembroke M&R Station	To coincide with construction of the M&R Station	Present
AP-3	Atlantic Coast Pipeline Utility Services	Atlantic Coast Pipeline, LLC	Chesapeake	Utility services for the Elizabeth River M&R Station	82.6	Elizabeth River M&R Station	To coincide with construction of the M&R Station	Present
AP-3	Atlantic Coast Pipeline Communications Network	Atlantic Coast Pipeline, LLC	Chesapeake	Microwave tower at the Elizabeth River M&R Station	82.6	Elizabeth River M&R Station	To coincide with construction of the M&R Station	Present
AP-3	Virginia Natural Gas pipeline	Virginia Natural Gas	Chesapeake	Approximately 5 miles of 20- inch-diameter natural gas pipeline	Unknown	Unknown	Anticipated in 2017	Present
AP-4	Brunswick Power Station	Dominion Virginia Power	Brunswick	1.358-megawatt, natural gas- fired power station	0.6	Brunswick M&R Station	Completed Summer 2016	Past
AP-4	Atlantic Coast Pipeline Utility Services	Atlantic Coast Pipeline, LLC	Brunswick	Utility services for the Brunswick M&R Station	0.6	Brunswick M&R Station	To coincide with construction of the M&R Station	Present
AP-4	Atlantic Coast Pipeline Communications Network	Atlantic Coast Pipeline, LLC	Brunswick	Microwave tower at the Brunswick M&R Station	0.6	Brunswick M&R Station	To coincide with construction of the M&R Station	Present
AP-5	Greensville Power Station	Dominion Virginia Power	Greensville	1,600-megawatt natural gas- fueled power station	1.0	Greensville M&R Station	Anticipated construction mid-2016 and completion by 2019	Present
AP-5	Atlantic Coast Pipeline Utility Services	Atlantic Coast Pipeline, LLC	Greensville	Utility services for the Greensville M&R Station	1.0	Greensville M&R Station	To coincide with construction of the M&R Station	Present
AP-5	Atlantic Coast Pipeline Communications Network	Atlantic Coast Pipeline, LLC	Greensville	Microwave tower at the Greensville M&R Station	1.0	Greensville M&R Station	To coincide with construction of the M&R Station	Present
TL-635	Supply Header Project	Dominion Transmission, Inc.	Wetzel	Electric distribution line	0.0	Mockingbird Hill Compressor Station	To coincide with modifications at existing compressor station	Present

AP-2

McClauren Subdivision

TABLE W-1 (cont'd) Past, Present, and Reasonably Foreseeable Future Actions within the Geographic Scope of Influence for the Atlantic Coast Pipeline and Supply Header Project Approx. Nearest Approx. Distance and Past, Project/ Direction from Present, or Common Milepost or Facility Project Name Proponent Counties/Cities Description Facility Project Status RFFA a Residential, Commercial, Industrial, and Municipal **Developments** Extension of water service to AP-1 Northwest Lewis Water Lewis County Lewis 4.0 0.9 mile south Construction schedule **RFFA** Extension Commission homes located in areas served unknown by individual wells AP-1 **Upshur County Upshur County** Upshur Improvements to the industrial 26.2 4.6 miles In progress **Past Development Authority Development Authority** park including water, sewer, northeast Industrial Park and gas service AP-1 Linwood-Snowshoe Pocahontas Public Construction of a new **RFFA** Pocahontas 69.4 0.6 mile east Construction schedule Wastewater Project Service District wastewater treatment system unknown AP-1 Stone Valley Planned Unknown Augusta Remaining portion of a mixed-145.9 Crossed Completed Past Unit Development use planned unit development. including 247 townhouse lots and 128 single family residential lots AP-1 Wintergreen Resort Wintergreen Pacific LLC Nelson Luxury hotel 159.0 <0.25 mile east 2016 with a projected **RFFA** and Pacific Group opening in 2017 Resorts AP-1 Spruce Creek Resort and Nelson Hilltop, LLC and Nelson Approximately 100-acre resort 162.5 - 162.7 Crosses Construction schedule **RFFA** Rockfish Valley and market development Market unknown Investments, LLC straddling Spruce Creek AP-1 Water Treatment Plant Water and Sewer Buckingham Construction of a new water 198.0 3.8 miles In progress Past treatment facility Proiect Committee northwest AP-1 Foreign Affairs Security U.S. Department of Dinwiddie Training center for diplomatic 250.0 5.1 miles south-Construction schedule **RFFA** Training Center security personnel within Fort State southwest unknown Pickett AP-1 Greensville Power Station County Greensville Road improvements 284.0 Construction schedule **RFFA** and Crossed utilities unknown AP-2 Halifax Solar Power Duke Energy Halifax 20-megawatt (alternating 12.0 7.4 miles In progress **RFFA** Proiect Renewables current) solar project northwest Construction schedule **RFFA** AP-2 Bone Development, Inc. Bone Development, Inc. Nash Residential development 50.8 Crossed unknown AP-2 Elm City Solar Facility **Duke Energy** Wilson Expansion of existing solar 60.0 9.5 miles Completed 2016 Past facility southeast AP-2 TR Lamm Subdivision TR Lamm Subdivision Wilson 10 to 11 planned platted lots 67.8 Crossed Construction schedule **RFFA** unknown

36-lot residential development

131.6

Crossed

Construction schedule

unknown

RFFA

McClauren Subdivision

Cumberland

TABLE W-1 (cont'd)

Project/ Facility	Project Name	Proponent	Common Counties/Cities	Description	Nearest Approx. Milepost or Facility	Approx. Distance and Direction from Project	Status	Past, Present, o RFFA ^a
AP-2	St. Pauls Johnson Brothers Facility	Johnson Brothers Utility and Paving Company	Robeson	New asphalt plant	166.6	2.2 miles southeast	Phase I completed in July 2014	Past
AP-2	Chemtex Cellulosic Biofuel Plant	Chemtex	Sampson	New biofuel plant facility	Unknown	Unknown	Planned; Construction schedule unknown	RFFA
AP-2	Enviva Project	Enviva	Sampson	New wood pellet production facilities	Unknown	Unknown	Anticipated completion in 2017	Present
AP-3	Market Street SAVE Project	Virginia Natural Gas	Suffolk	Replacement of 20,000 feet of main and service lines	60.7	4.4 miles south	Construction schedule unknown	RFFA
AP-3	Planter's Station	Planters Station LLC	Suffolk	Planned residential development, +200 homes	63.1	0.4 mile south	Completed 2016	Past
AP-3	Bridlewood Estates	Bridlewood Estates	Suffolk	Recently constructed residential development	65.8	0.1 mile south	Completed	Past
AP-3	Copart Auto Auction Expansion	Copart Auto Auction	Suffolk	Southward extension of auto auction yard	68.8	1.2 miles southwest	Planned; Construction schedule unknown	RFFA
AP-3	Red Top Raw Water Main	City of Chesapeake	Chesapeake	Water main	68.9	Adjacent	Construction schedule unknown	RFFA
AP-3	Red Top Raw Water Transmission Main	City of Chesapeake	Suffolk	Installation of a raw water tank and pump station, a 1-million gallon concrete ground storage tank, site piping, and other site improvements.	63.9 - 66.8	Adjacent, <0.25 mile	Completed	Past
AP-3	Future connection between Colony Manor and future regional stormwater facility	City of Chesapeake	Chesapeake	Stormwater line	76.0	0.1 mile north	Construction schedule unknown	RFFA
AP-3	Co-Part Auto Auction Expansion	Copart	Chesapeake	Lot expansion	76.6	0.1 mile north	Construction schedule unknown	RFFA
AP-3	W.L. Black & Associates Waste Transfer	W.L. Black & Associates	Chesapeake	Conditional Use Permit	78.6	0.1 mile north	Construction schedule unknown	RFFA
AP-3	WL Black and Associates Waste Transfer Facility	WL Black and Associates	Chesapeake	Waste water transfer facility	78.5	0.1 mile north	Construction schedule unknown	RFFA
AP-3	City of Chesapeake Future Stormwater Outfall and Related Facilities	City of Chesapeake	Chesapeake	Stormwater outfall improvements and associated activities	79.9	<0.25 mile north	Phased construction starting in 2015	Past
AP-3	Chesapeake Energy Center Decommissioning/ Fly Ash Removal	Dominion Virginia Power	Chesapeake	Decommissioning of four coal- fired generating units and removal of fly ash stored at the site	81.5	0.1 mile south	Construction schedule unknown	RFFA

TABLE W-1 (cont'd) Past, Present, and Reasonably Foreseeable Future Actions within the Geographic Scope of Influence for the Atlantic Coast Pipeline and Supply Header Project Approx. Nearest Approx. Distance and Past, Project/ Common Milepost or Direction from Present, or RFFA a Facility Project Name Proponent Counties/Cities Description Facility Project Status AP-3 Military Highway 36-inch-City of Chesapeake Chesapeake Construction of water main 81.5 <0.2 mile north Construction schedule RFFA diameter water main unknown AP-3 **Battlefield Boulevard** Install new 6-inch-diameter 82.6 Virginia Natural Gas Chesapeake 2.1 miles Completed Past Pressure Improvement pipeline southeast RFFA AP-3 Suffolk Gate 1 Heater Virginia Natural Gas Suffolk Installation of water bath for Unknown Construction schedule Unknown Installation heating gas unknown AP-5 **Dominion Power Plant** Proposed; activities will Dominion Virginia Power Greensville Installation of road and sewer 1.0 Adjacent (south) Present road and sewer lines lines likely coincide with construction of the ACP (nonjurisdictional activities)

Transp	ortation Projects °							
AP-1	Route 633 (Virso Road) Bridge Replacement over Bush River	Virginia Department of Transportation	Prince Edward	Bridge replacement	22.7	15.1 miles southwest	In progress; completion date unknown	Past
AP-1	Route 687(Jackson River Turnpike) – Cowardin Run Bridge Replacement	Virginia Department of Transportation	Bath	Bridge replacement	94.1	14.0 miles southwest	Completed in November 2014	Past
AP-1	Route 250 (Highland Turnpike) – Crab Run Bridge Replacement	Virginia Department of Transportation	Highland	Widening of existing bridge	114.0	9.7 miles west	Completed in November 2012	Past
AP-1	Augusta County – Route 250 (Shenandoah Mountain Road) Ramseys Draft Bridge Replacement	Virginia Department of Transportation	Augusta	Bridge replacement	115.0	1.5 miles northwest	Completed in Spring 2015	Past
AP-1	Augusta County – Route 250 (Hankey Mountain Highway) Calfpasture River Bridge Replacement	Virginia Department of Transportation	Augusta	Bridge replacement	116.3	0.5 mile south	Completed in Spring 2015	Past
AP-1	Augusta County – Route 250 (Hankey Mountain Highway) White Oak Draft Bridge	Virginia Department of Transportation	Augusta	Bridge replacement	120.2	0.5 mile south- southeast	Completed in Spring 2016	Past
AP-1	Augusta County – Route 616 (Dam Tower Road)	Virginia Department of Transportation	Augusta	Two-mile-long road widening	128.9	10.5 miles east	Anticipated in Summer 2018	Present

TABLE W-1 (cont'd)

				TABLE W-T (CONTO)				
Project/ Facility	Past, Present, and Reason Project Name	onably Foreseeable Future	Common Counties/Cities	n the Geographic Scope of Infl Description	Nearest Approx. Milepost or Facility	Approx. Distance and Direction from Project	line and Supply Header Pro Status	Past, Present, or RFFA a
AP-1	Augusta County – Route 801 (Hangers Mill Road) Jennings Branch Bridge	Virginia Department of Transportation	Augusta	Replacement of truss bridge with new structure	129.2	0.5 mile east	Completed in 2015	Past
AP-1	Augusta County – Route 250 (Churchville Avenue) – Bridge Replacement Over Whiskey Creek	Virginia Department of Transportation	Augusta	Replacement of two-lane bridge	129.2	0.5 mile west	Under construction; to be completed September 2017	Past
AP-1	Augusta County – Route 612 and Route 792 Intersection Improvements	Virginia Department of Transportation	Augusta	Improve intersection alignments	131.0	8.2 miles west- northwest	Anticipated in Spring 2016: status unknown	Past
AP-1	Augusta County – Route 262 (Woodrow Wilson Parkway) and Route 613 (Spring Hill Road)	Virginia Department of Transportation	Augusta	Intersection improvement project	131.1	4.8 miles east	Construction pending funding	RFFA
AP-1	Augusta County – Interstate 81 Southbound Pavement Rehabilitation	Virginia Department of Transportation	Augusta	Repaying of 1.5 miles of Interstate 81	140.9	Crosses	Completed in Summer 2015	Past
AP-1	Augusta County – Interstate 64, Exit 91 Improvements and Route 285 (Tinkling Spring Road)	Virginia Department of Transportation	Augusta	Improvements to entrance/exit ramps, expanding lanes near intersection, bridge widening	144.0	3.2 miles northeast	Completed in Fall 2015	Past
AP-1	Augusta County – Route 608 (Tinkling Springs Road)	Virginia Department of Transportation	Augusta	Intersection improvement project	144.0	2.5 miles northeast	Completed in December 2015	Past
AP-1	Augusta County – Route 610 Improvements	Virginia Department of Transportation	Augusta	Half-mile-long road widening	146.5	0.5 mile southeast	Anticipated in 2017 and 2018	Present
AP-1	Route 29 Shoulder Widening, Nelson County	Virginia Department of Transportation	Nelson	Shoulder widening at various locations from intersection with Highway 6 (River Road) to the north at the Albemarle County border.	169.0	0.7 mile southwest	Completed	Past
AP-1	Route 623 (Stagebridge Road) Bridge Superstructure Replacement over Rockfish River	Virginia Department of Transportation	Nelson	Bridge replacement	170.7	1.1 miles northeast	Completed in September 2014	Past

TABLE W-1 (cont'd)

	Past, Present, and Reaso	onably Foreseeable Futu	ıre Actions withir	n the Geographic Scope of Infl	uence for the Atla	intic Coast Pipel	ine and Supply Header Pro	ject
Project/ Facility	Project Name	Proponent	Common Counties/Cities	Description	Nearest Approx. Milepost or Facility	Approx. Distance and Direction from Project	Status	Past, Present, o RFFA ª
AP-1	Route 20 (Constitution Route)	Virginia Department of Transportation	Buckingham	Intersection improvement	198.1	5.6 miles northeast	Completed August 2015	Past
AP-1	Route 20 over Slate River	Virginia Department of Transportation	Buckingham	Bridge replacement	198.1	8.7 miles northeast	In progress; anticipated completion in 2017	Present
AP-1	Route 460 Bridge Replacement	Virginia Department of Transportation	Nottoway	Bridge replacement	245.2	1.7 miles south	In progress; anticipated completion in Summer 2017	Present
AP-1	Route 708 (Namozine Road) Bridge Replacement	Virginia Department of Transportation	Dinwiddie	Bridge replacement	251.5	14.4 miles east	Anticipated in Fall 2017	Present
AP-1	Route 600/226 Roundabout and Route 1/226 Improvements	Virginia Department of Transportation	Dinwiddie	Two existing intersections will be replaced with roundabouts	255.7	22.5 miles northeast	In progress; estimated completion in Winter 2016	Past
AP-1	Route 633 Improvements	Virginia Department of Transportation	Greensville	Pavement replacement along 1.5 miles	291.0	2.2 miles southwest	Completed in August 2012	Past
AP-2	U.S. 158 Widening Project	North Carolina Department of Transportation	Halifax	Widening of U.S. 158 from the Interstate-95/North Carolina 46 interchange west of Garysburg to the Murfreesboro Bypass	8.2	Crosses	In development	RFFA
AP-2	U.S. 70 Corridor	North Carolina Department of Transportation	Johnston	Raleigh to Morehead City major road expansion from U.S. Highway to Interstate Highway	92.2	Crosses	In development	RFFA
AP-2	Fayetteville Outer Loop	North Carolina Department of Transportation	Cumberland	New road construction and existing road improvements	133.0	6.3 miles west	In progress – 2016 through 2020	Present
AP-2	I-95 Diverging Diamond Interchange in Lumberton	North Carolina Department of Transportation	Robeson	Intersection improvement project	178.0	9.2 miles south- southeast	Completed January 2017	Past
AP-2	Complete 540	North Carolina Department of Transportation	Johnston	Completion of Highway 540 toll road	Unknown	Unknown	Anticipated Spring 2018 to Spring 2022	Present
AP-3	Route 659 Bridge Over Flat Swamp Creek	Virginia Department of Transportation	Southampton	Bridge replacement	17.0	1.0 mile north	Completed November 2016	Past
AP-3	Route 35 Bridge Replacement over Tarrara Creek	Virginia Department of Transportation	Southampton	Bridge replacement	19.0	0.9 mile southeast	Estimated completion December 2017	Past

TABLE W-1 (cont'd)

Project/ Facility	Project Name	Proponent	Common Counties/Cities	Description	Nearest Approx. Milepost or Facility	Approx. Distance and Direction from Project	Status	Past, Present, or RFFA ^a
AP-3	Route 671 over Nottoway River	Virginia Department of Transportation	Southampton	Replacement of two major bridges	33.0	1.4 miles northwest	Anticipated Summer 2019 to Summer 2021	Present
AP-3	Route 671 Widening	Virginia Department of Transportation	Southampton	Widening from two to five lanes between Delaware and Shady Brooke Roads	33.0	1.3 miles north- northwest	Completed in September 2013	Past
AP-3	General Thomas Highway and Rose Valley Road widening	Virginia Department of Transportation	Southampton	Road widening to accommodate increased truck traffic	34.0	0.5 mile north	In progress through 2017 or 2018	Present
AP-3	Route 58/Holland Road Improvements	Virginia Department of Transportation	Suffolk	Widening two-lane road to five lanes, with bike lanes	57.3	4.1 miles south	Anticipated in Summer 2021	RFFA
AP-3	Route 460 Project in Southeast Virginia	Virginia Department of Transportation	Suffolk	Widening two-lane road to four lanes	59.0	Crosses	Anticipated; schedule unknown	RFFA
AP-3	I-64 High Rise Bridge Waterproof and Repair Deck	Virginia Department of Transportation	Chesapeake	Bridge repair and deck replacement	80.7	0.9 mile southeast	Estimated completion January 2018	Past
AP-3	Gilmerton Bridge Replacement	Virginia Department of Transportation	Chesapeake	Bridge replacement	81.9	<0.1 mile north	Completed in 2015	Past
AP-3	Dominion Boulevard Improvements	Virginia Department of Transportation	Chesapeake	Widening two-lane highway to four lanes	82.6	1.4 miles southeast	Estimated completion in April 2017	Past
Electric	Generation and Transmis	ssion Projects						
AP-1	Oak Mound – Waldo Run 138 kV Transmission Project	Trans-Allegheny Interstate Line Company (TrAILCo), a FirstEnergy Company	Harrison	A new 18-mile-long 138 kV transmission line	8.6	9.7 miles northeast	Status unknown; was anticipated to be completed December 2015	Past
AP-1	Buckhannon – Glen Falls 138kV Transmission Project	Trans-Allegheny Interstate Line Company (TrAILCo), a FirstEnergy Company	Harrison, Lewis	New 138 kV transmission line	8.6	5.1 miles northeast	Status unknown; was anticipated to be completed December 2015	Past
AP-1	Dooms – Lexington Transmission Line Rebuild Project	Dominion	Augusta	Replacement of original 500 kV lattice-style transmission towers with new, galvanized steel towers between Lexington and Dooms	142.8	Crosses	Completed in December 2015	Past
AP-1	Brunswick Power Line	Dominion Virginia Power	Brunswick	13.5 miles of 500 kV electric transmission line	267.1 - 279.1	Adjacent	Completed Summer 2016	Past
AP-2	Rocky Mount – Wilson Transmission Line – Elm City Solar Facility	Duke Energy	Nash	Construction of electric transmission tap	60.0	10.0 miles east	Completed June 2016	Past

TABLE W-1 (cont'd)

Past, Present, and Reasonably Foreseeable Future Actions within the Geographic Scope of Influence for the Atlantic Coast Pipeline and Supply	Header Project
--	----------------

Project/ Facility	Project Name	Proponent	Common Counties/Cities	Description	Nearest Approx. Milepost or Facility	Approx. Distance and Direction from Project	Status	Past, Present, or RFFA ^a
AP-2	Wilson –Zebulon 230 kV Line	Duke Energy	Wilson	Line rebuild	65.0	12.4 miles west	Completed in Summer 2015	Past
AP-2	Greenville – Zebulon 230 kV Line Relocation	Duke Energy	Wilson	Line relocation	70.0	11.7 miles east	Completed in Spring 2015	Past
AP-2	Black Creek-Wilson Line Switch	Duke Energy	Wilson	Install new line switch	70.0	8.8 miles east	Anticipated Winter 2016 through Summer 2017	Present
AP-2	Lee-Selma 115 kV Line	Duke Energy	Johnston	Line relocation	95.0	4.3 miles east	Anticipated Spring 2016 through Summer 2017	Present
AP-2	Erwin-Selma 230 kV Line	Duke Energy	Johnston	Line replacement	103.0	9.5 miles west	Anticipated 2017	Past
AP-2	Clinton-Erwin 230 kV Line	Duke Energy	Sampson	Line replacement	117.0	3.9 miles northwest	In progress; status unknown	Past
AP-2	Fort Bragg Woodruff – Manchester	Duke Energy	Cumberland	Install reconductor line	134.0	12.8 miles west	In progress – Fall 2014 through Spring 2017	Past
AP-2	Erwin-Fayetteville 115 kV – Change and Relocate	Duke Energy	Cumberland	Relocate structures for North Carolina Department of Transportation project	142.0	7.7 miles northwest	Completed in Spring 2015	Past
AP-2	Fayetteville Vander 115 kV Line – Tap to Vander	Duke Energy	Cumberland	Install new tap line	142.0	2.7 miles west	In progress; status unknown	Past
AP-2	Fayetteville Dupont 115 kV Line – Cumberland Solar	Duke Energy	Cumberland	Install new tap line	142.0	6.8 miles west	In progress; status unknown	Past
AP-2	Fayetteville Dupont 115 kV Line – Grays Creek Tap	Duke Energy	Cumberland	Install new tap line	142.0	6.8 miles west	Completed in Summer 2015	Past
AP-2	Fayetteville Dupont 115 kV Line – Line Switches	Duke Energy	Cumberland	Install line switches	142.0	6.8 miles west	In progress; status unknown	Past
AP-2	Weatherspoon Plant – Fayetteville Solar Farm Tap	Duke Energy	Robeson	Install tap for solar facility	167.0	2.8 miles southeast	In progress; status unknown	Past
AP-2	Weatherspoon Plant – Solar Tap	Duke Energy	Robeson	Install tap for solar facility	167.0	2.3 miles southeast	In progress; status unknown	Past
AP-2	Weatherspoon Plant – LOF 115 kV Structure Replace	Duke Energy	Robeson	Replace existing structures	170.0	10.6 miles south	Anticipated – Winter 2016 through Spring 2017	Past
AP-2	Weatherspoon- Raeford 230 kV Line Relocate	Duke Energy	Robeson	Line relocation	170.0	11.6 miles northwest	In progress – Summer 2015 through Fall 2018	Present

				TABLE W-1 (cont'd)				
Project/ Facility		pnably Foreseeable Futo Proponent	Common Counties/Cities	n the Geographic Scope of Infl Description	Nearest Approx. Milepost or Facility	Approx. Distance and Direction from Project	ine and Supply Header Pro	Past, Present, or RFFA a
AP-2	Weatherspoon- Raeford 230 kV Line Replacement	Duke Energy	Robeson	Line replacement	170.0	Crosses	In progress – Summer 2015 through Spring 2017	Past
AP-2	Weatherspoon – LOF 115 kV	Duke Energy	Robeson	Convert to remote control	180.0	3.2 miles south	Completed	Past
U.S. Fo	rest Service Projects b							
AP-1	Upper Greenbrier North Project	U.S. Forest Service/Monongahela National Forest (MNF)	Pocahontas	Timber stand improvement (including mechanical and chemical methods), timber harvest and prescribed fire areas, road decommissioning, riparian restoration, and recreational trail improvements/expansions at various locations throughout the Upper Greenbrier River Watershed	85.8	11.4 miles north	Decision Notice/Finding of No Significant Impact No. 4 issued in May 2015; components of this project currently in various stages of implementation	Past
AP-1	Re-issuance of Forest- wide Outfitter and Guide Permit for Snowshoe Resort Management Categorical Exclusion (CE)	U.S. Forest Service/MNF	Pocahontas	Authorization for a new 10- year permit for commercial guiding for backpacking, hiking, mountain biking, snowshoeing, Nordic skiing, and fishing on various parts of the MNF.	Forestwide; see table 4.8.9-1	Forestwide; see table 4.8.9-1	Scoping Start 10/2016; Decision: 04/2017; Implementation: 04/2017	Past
AP-1	Wildlife Openings Environmental Assessment (EA)	U.S. Forest Service/MNF	Pocahontas	Maintenance of wildlife openings across the Forest through mowing, prescribed fire, herbicide, and other treatments, and will include long-term strategies for determining, prioritizing, and treating existing and new areas.	Forestwide; see table 4.8.9-1	Forestwide; see table 4.8.9-1	On hold	RFFA

TABLE W-1 (cont'd) Past, Present, and Reasonably Foreseeable Future Actions within the Geographic Scope of Influence for the Atlantic Coast Pipeline and Supply Header Project Approx. Nearest Approx. Distance and Past, Common Direction from Present, or Project/ Milepost or Facility Project Name Proponent Counties/Cities Description Facility Project Status RFFA a AP-1 Columbia Gas Road U.S. Forest Randolph Columbia Gas Transmission, Varies b In Progress. Scoping Start 73 - 83 **Past** Right-of-Way Special Use Service/MNF LLC has applied for an 09/14/2016; Decision Permit (Amendment 1) amendment (#1) to an existing Expected: 06/2017; permit for an access road not Implementation Expected: CE currently authorized. This 06/2017 access road already exists on the ground and needs maintenance, which would be addressed if appropriate. AP-1 West Fork of Greenbrier U.S. Forest Pocahontas Grant the West Virginia State 73 - 83 Varies b On hold **RFFA** Rail With Trail Rail Authority a long-term Service/MNF Development EA easement and authorization to return 27.2 miles of railroad right-of-way to active railroad status, and construct a parallel 21-mile trail segment. AP-1 Forestwide Maintenance U.S. Forest Highland, Bath, Open maintenance of 14,000 Forestwide; see Forestwide; see In Progress. Comment **RFFA** of Open and Semi Open acres of permanent grass and Period 10/03/2016: Service/George table 4.8.9-1 Augusta table 4.8.9-1 Lands, Roadside Washington National shrublands, 59,000 acres of Decision Expected: Corridors, and Utility Forest (GWNF) road corridors, and 6,500 12/2017; Implementation Rights-of-Way EA Expected: 03/2018 acres of existing gas and power line utility rights-of-way across the entire Forest AP-1 Campground Concession U.S. Forest Bath The Lake Moomaw Recreation 93 - 106Varies b Developing Proposal. Past Special Use Authorization Service/GWNF Scoping Start: 06/2016; Areas concessionaire special (Re-Issue) CE use authorization will expire Decision: 10/2016: Implementation: 01/2017 12/31/16. A prospectus for concession-operated campgrounds, day use areas, and marina areas will be issued for reissuance of these special use permits. AP-1 Loves Run Yellow Pine U.S. Forest Augusta Use prescribed fire and 112 - 123: 155 Varies b Developing Proposal. **RFFA** Scoping Start: 10/2016: Restoration Project CE Service/GWNF mechanical treatments to promote the restoration of Decision: 03/2017; Short Leaf and Pitch Pine Implementation Expected: species within a 266-acre 05/2017 (approximate) project area. U.S. Forest Prescribed burn on the 1,100 **RFFA** AP-1 Elkhorn Rx CE Bath 93 - 106Varies ^b On hold

acre Elkhorn burn unit.

Service/GWNF

				TABLE W-1 (cont'd)				
	Past, Present, and Reason	onably Foreseeable F	uture Actions withir	the Geographic Scope of Infl	uence for the Atla	ntic Coast Pipel	ine and Supply Header Pro	ject
Project/ Facility	Project Name	Proponent	Common Counties/Cities	Description	Nearest Approx. Milepost or Facility	Approx. Distance and Direction from Project	Status	Past, Present, or RFFA ^a
AP-1	Hearthstone Dam Rehabilitation EA	U.S. Forest Service/GWNF	Augusta	Rehabilitation to bring the dam into State of Virginia compliance standards	112 – 123; 155	Varies ^b	Developing Proposal. Comment Period: 10/2016; Decision Expected: 12/2017; Implementation Expected: 03/2018	RFFA
AP-1	South Archer Project EA	U.S. Forest Service/GWNF	Augusta	Several hundred acres of thinning and regeneration treatments to improve wildlife habitat.	112 – 123; 155	Varies ^b	In Progress. Scoping Start: 08/03/2015; Comment Period: 01/2016; Decision Expected: 12/2017; Implementation Expected: 01/2018	RFFA
AP-1	Verizon Virginia Fiber Optic Line CE	U.S. Forest Service/GWNF	Augusta	Installation of Fiber Optic Line in existing utility corridor.	112 – 123; 155	Varies ^b	Developing Proposal. Scoping Start: 10/2016; Decision Expected: 10/2017; Implementation Expected: 10/2017	Past
AP-1	Wallace and Marshall Tracts Prescribed Burns CE	U.S. Forest Service/GWNF	Bath	Rx burn about 276 acres on the Wallace Tract and 56 acres on the Marshall Tract for wildlife habitat improvement and convert areas from cool season grasses to warm season grasses.	93 – 106	Varies ^b	In Progress. Scoping Start: 01/12/2015; Decision: 10/2015; Implementation: 01/2016	Past
AP-1	Border Restoration Project CE	U.S. Forest Service/GWNF	Bath	Prescribe burn 31,475 acres within 23 areas on National Forest and VDGIF property as part of the Appalachian Fire Learning Network.	93 – 106	Varies ^b	On hold	RFAA
AP-1	Fiber Optic Line on Warm Spring Mountain CE	U.S. Forest Service/GWNF	Bath	Bury approximately 12,000 feet of fiber optic cable in an existing utility corridor.	93 – 106	Varies ^b	Developing Proposal. Scoping Start: 07/2016; Decision: 09/2016; Implementation: 09/2016	Past
AP-1	Hidden Valley Campground Host Site Improvements CE	U.S. Forest Service/GWNF	Bath	Upgrade Hidden Valley Campground host with an electrical hookup.	93 – 106	Varies ^b	On hold	RFAA

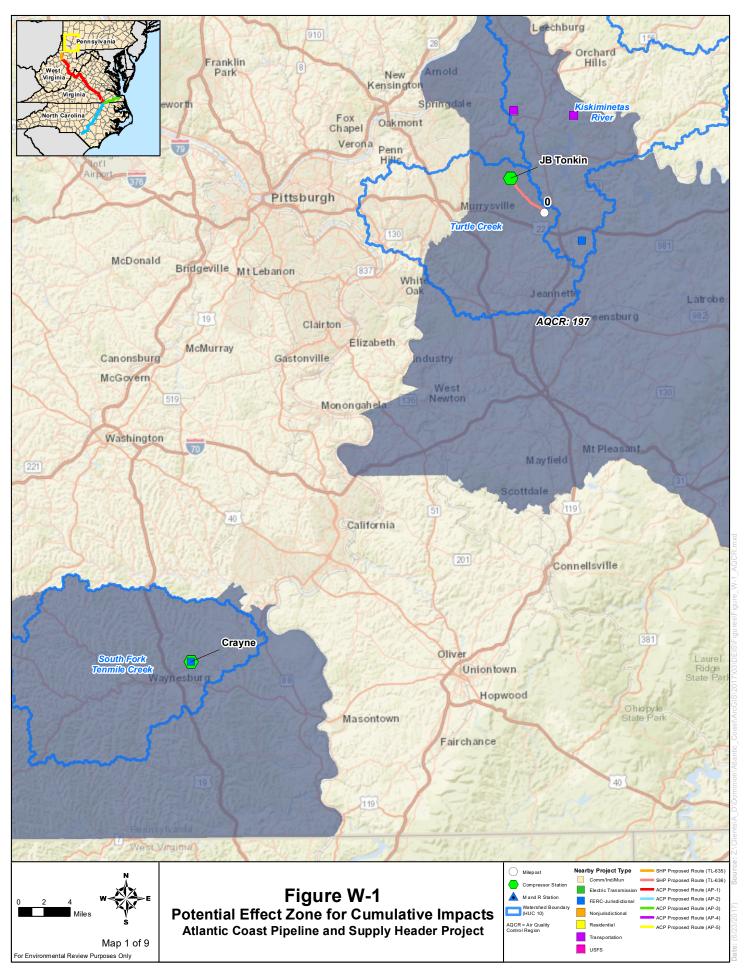
TABLE W-1 (cont'd) Past, Present, and Reasonably Foreseeable Future Actions within the Geographic Scope of Influence for the Atlantic Coast Pipeline and Supply Header Project Approx. Nearest Approx. Distance and Past, Project/ Common Milepost or Direction from Present, or Facility Project Name Proponent Counties/Cities Description Facility Project Status RFFA a AP-1 Lockridge Cross Region U.S. Forest Prescribe fire is proposed for 93 - 106Varies b In Progress. Scoping Past Bath Collaborative Prescribe Service/GWNF multiple burn units totaling an Start: 10/13/2016; Burn Project CE estimated 12 acres in Decision: 12/2016; conjunction with a 1.239-acre Implementation: 04/2017 prescribe burn on the Marlinton RD of the MNF in Region 9. This will be part of the Fire Learning Network. **RFAA** AP-1 Paddy Knob Early U.S. Forest Bath Create early successional 93 - 106Varies ^b On hold Successional Habitat CE Service/GWNF habitat in the vicinity of Paddy Knob. SUPPLY HEADER PROJECT **FERC-Jurisdictional Projects** TL-635 Mountain Valley Pipeline **EQT Midstream** Harrison, See section 4.13.2.2 0.7 Anticipated in-service Crosses Present Project Partners. LP Doddridge, December 2018 Wetzel, Tyler. TL-635 Rover Pipeline Project Rover Pipeline LLC Doddridge, See section 4.13.2.2 11.7 - 11.9 Adjacent Anticipated in-service date Present in 2017 Tyler TL-635 Clarington Project Dominion Transmission. Marshall See section 4.13.2.2 Burch Ridge Burch Ridge Placed in-service Past Inc. Compressor Compressor November 2016 Station Station TL-635 Monroe to Cornwell Dominion Transmission, Doddridge, See section 4.13.2.2 Mockingbird Hill Mockingbird Hill Placed in-service October Past Compressor Project Wetzel Compressor 2016 Inc. Station Station TL-636 Texas Eastern Texas Eastern See section 4.13.2.2 0.0 3.5 miles Westmoreland Completed in 2014 Past Appalachia Market 2014 Transmission, LP southeast of TL-Project 636: 7.6 miles southeast of the JB Tonkin Compressor Station TL-635 Mountaineer Xpress Columbia Gas See section 4.13.2.2 10.0 Doddridge, 1 mile west Anticipated to start in Present November 2017; in-service Project Transmission, LLC Wetzel November 2018

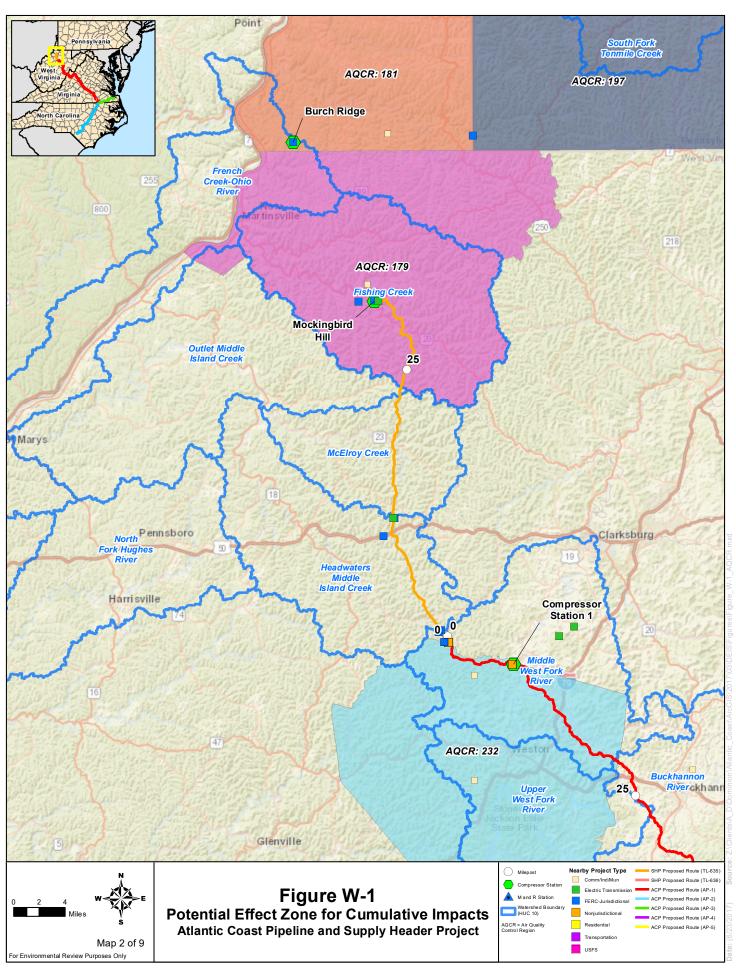
				TABLE W-1 (cont'd)				. ,
Project/ Facility	Project Name	Proponent	Common Counties/Cities	n the Geographic Scope of Influ Description	Nearest Approx. Milepost or Facility	Approx. Distance and Direction from Project	Ine and Supply Header Pro	Past, Present, o
TL-636	Natrium to Market Project	Dominion Transmission, Inc.	Greene, Westmoreland	See section 4.13.2.2	Crayne Compressor Station; JB Tonkin Compressor Station	Crayne Compressor Station; JB Tonkin Compressor Station	Completed 2014	Past
TL-635	Leach Xpress Project and Rayne Xpress Expansion Project		Greene, Marshall	See section 4.13.2.2	33.5	15 miles northeast	Construction began February 2017	Past
Nonjuri	sdictional Projects							
TL-635	Hastings Compressor Station	Dominion Transmission, Inc.	Wetzel	Replace existing gathering compressor units	Mockingbird Hill Compressor Station	1.0 mile west of Mockingbird Hill Compressor Station	Proposed	RFFA
Comme	rcial, Industrial, and Muni	cipal Developments						
TL-635	Hundred Littleton Public Service District Extension	Wetzel County Commission	Wetzel	Extension of water service to areas in the Hundred Littleton Public Service District that currently rely on private wells and cisterns	32.5	13.0 miles northeast	Construction schedule unknown	RFFA
TL-635	Pine Grove Sewage Collector Project	Town of Pine Grove	Wetzel	Improvements to the Town of Pine Grove sewage collection system	Mockingbird Hill Compressor Station	1.2 miles north- northwest	Construction schedule unknown	RFFA
Transpo	ortation Projects							
TL-636	Jeannette to Amos K. Bypass	Pennsylvania Department of Transportation	Westmoreland	Road expansion project	3.8	6.7 miles northeast	Completed in 2013/2014	Past
TL-636	PA 66 Beaver Run to 356	Pennsylvania Department of Transportation	Westmoreland	Road resurfacing and widening	JB Tonkin Compressor Station	5.3 miles northeast	Completed in 2014	Past
Electric	Generation and Transmis	ssion Projects						
TL-635	Buckhannon – Glen Falls 138kV Transmission Project	Trans-Allegheny Interstate Line Company (TrAILCo), a FirstEnergy Company	Harrison	New 138 kV transmission line from West Milford Substation to existing Buckhannon to Glen Falls 138 KV transmission line	0.0	8.5 miles east	Anticipated completion in December 2015; status unknown	Past

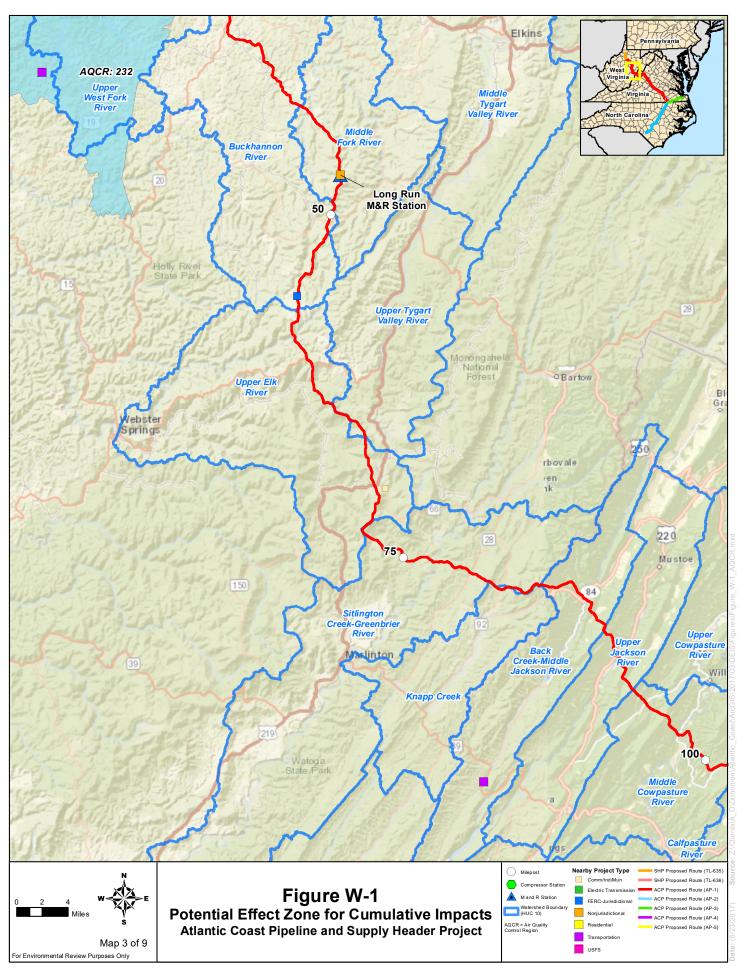
	Past, Present, and Reas	onably Foreseeable Futu	re Actions within	n the Geographic Scope of In	fluence for the Atla	ntic Coast Pipe	line and Supply Header Pre	oject
Project/ Facility	Project Name	Proponent	Common Counties/Cities	Description	Nearest Approx. Milepost or Facility	Approx. Distance and Direction from Project	Status	Past, Present, or RFFA ^a
TL-635	Oak Mound – Waldo Run 138 kV Transmission Project	Trans-Allegheny Interstate Line Company (TrAILCo), a FirstEnergy company		An 18-mile-long 138 kV transmission line from the existing Oak Mound Substation, located in the Clark District of Harrison County and the Waldo Run Substation	11.8	Crosses	Anticipated completion in December 2015; status unknown	Past
a	Past, Present, or Reasor schedules.	nably Foreseeable Future A	ction (RFFA) clas	ssification is based on the proje	ct's construction scho	edule in relation t	o Atlantic's and DETI's curre	ently proposed
b	Additional information ab for the GWNF.	out each project can be fou	und at: http://www	v.fs.fed.us/sopa/forest-level.php	<u>)?110921</u> for the MNI	f and at http://ww	vw.fs.fed.us/sopa/forest-leve	<u>l.php?110808</u>
С	We also received comme these projects would occ	3	ling several plann	ned roadway projects that would	d intersect or be near	the ACP (VDOT	, 2017). However, the timef	rame in which

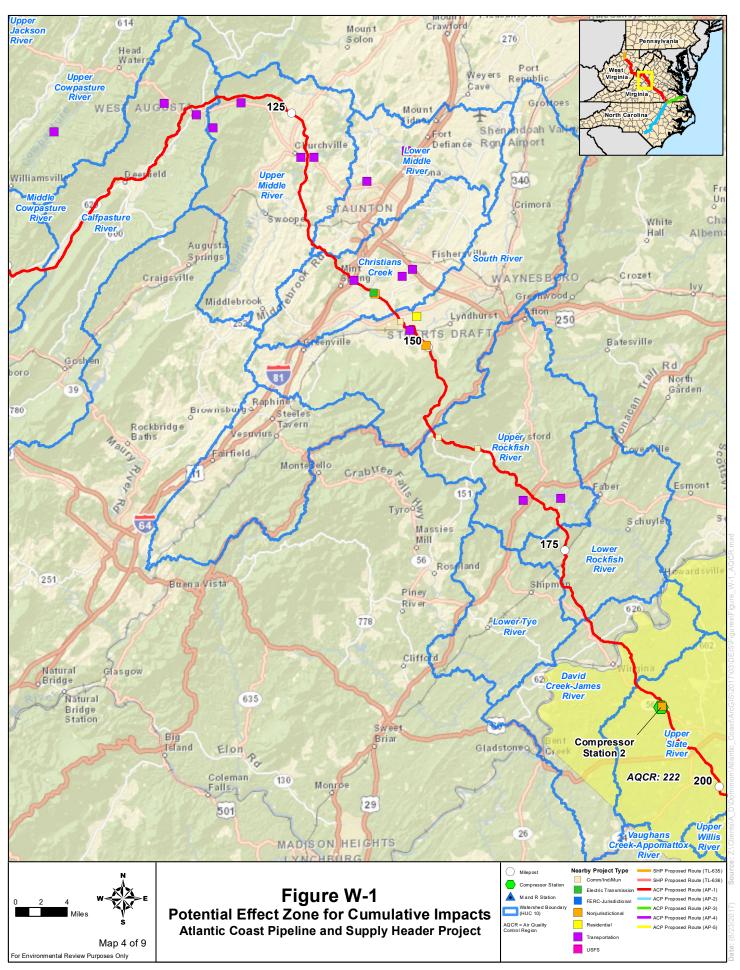
TABLE W-1 (cont'd)

FIGURE W-1	POTENTIAL EFFECT ZONE FOR CUMULATIVE IMPACTS

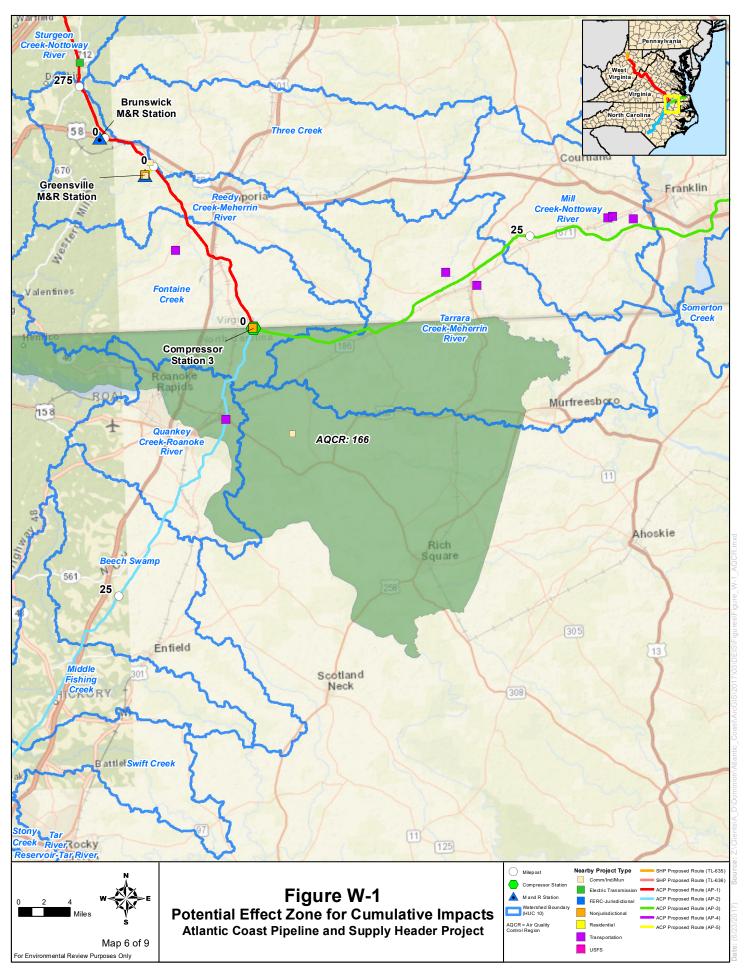


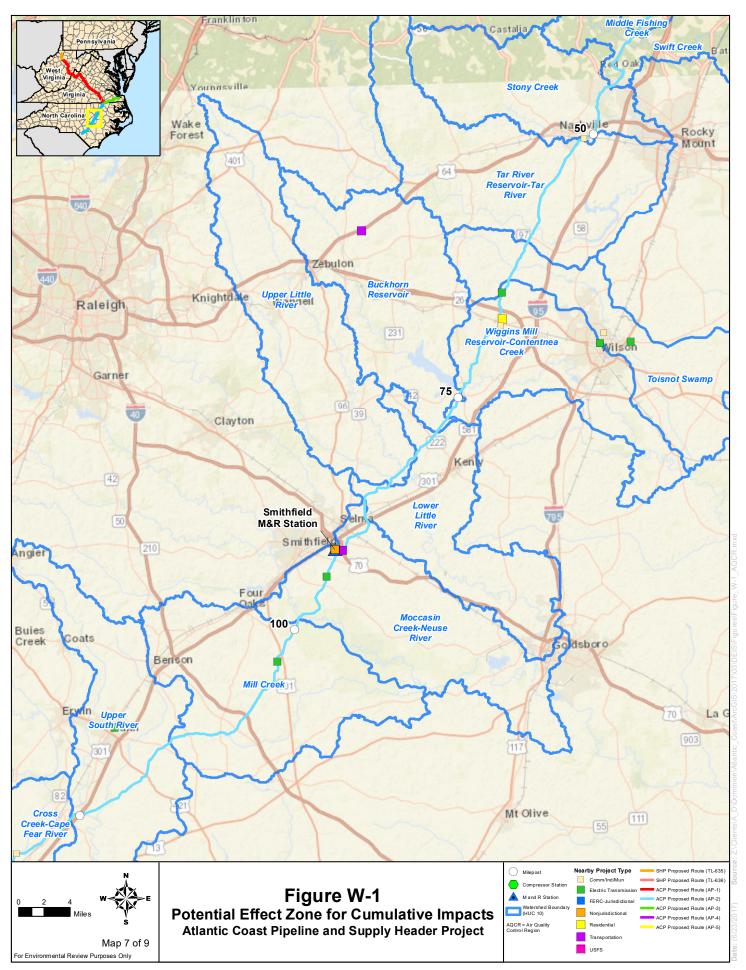


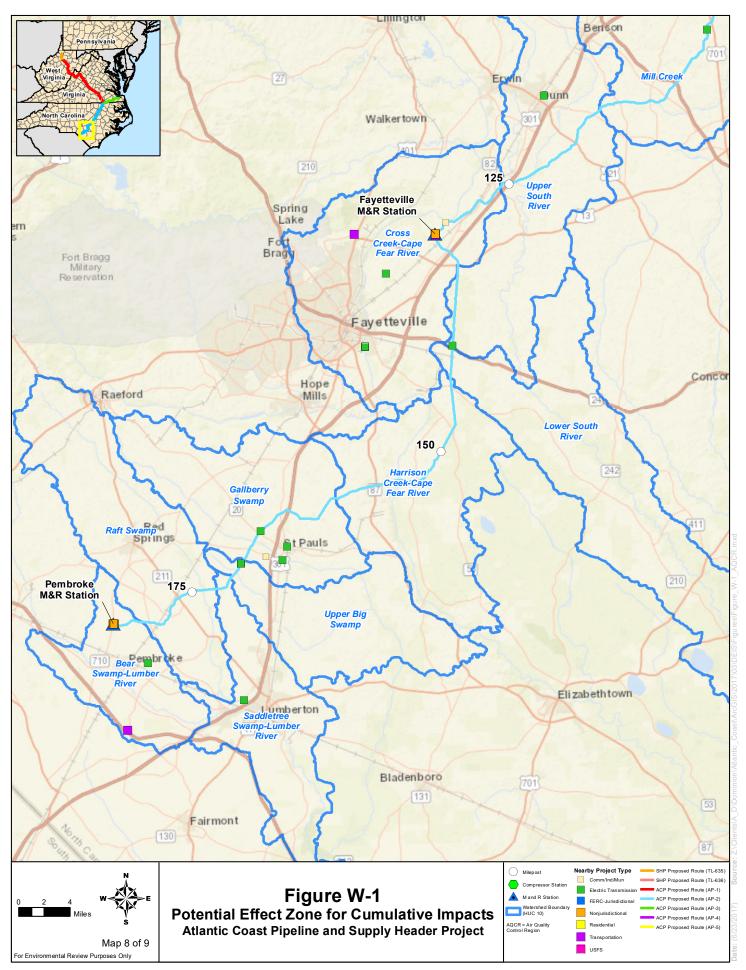


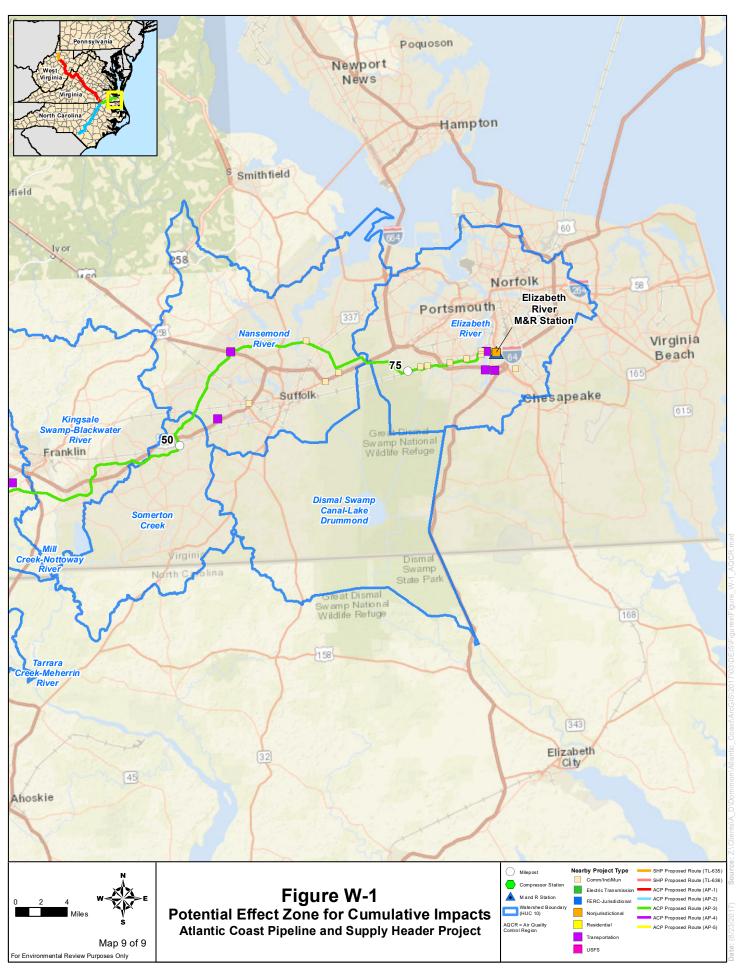












APPENDIX X

REFERENCES

Appendix X

References

- Allen, T.J. and R.E. Acciavatti. 2002. Tiger Beetles of West Virginia. WVDNR, Wildlife Resources Section, Elkins, WV. Available online at: http://www.wvdnr.gov/Publications/PDFFiles/tigerbeetlebrochure.pdf. Accessed December 2016.
- Allen, Williford and Seale, Inc. 2001. INGAA Foundation Natural Gas Pipeline Impact Study. Available online at: http://www.ingaa.org/File.aspx?id=5597. Accessed April 2017.
- Allen, Williford and Seale, Inc. 2014. Pipeline Impact Study: Study of a Williams Natural Gas Pipeline on Residential Real Estate: Saddle Ridge Subdivision, Dallas Township, Luzerne County, Pennsylvania.
- American Discovery Trail. 2016. ADT Background. Available online at: http://www.discoverytrail.org/about/background.html. Accessed December 2016.
- American Lung Association. 2010. State of Lung Disease in Diverse Communities. Available online at: http://action.lung.org/site/DocServer/state-of-lung-disease-in-diverse-communities-2010.pdf?docID=8744. Accessed April 26, 2017.
- Anderson, M.G., M. Clark, C.E. Ferree, A. Jospe, A. Olivero Sheldon, and K.J. Weaver. 2013. Northeast Habitat Guides: A companion to the terrestrial and aquatic habitat maps. Nature Conservancy, Eastern Conservation Science, Eastern Regional Office. Boston, MA. Available online at: http://easterndivision.s3.amazonaws.com/NortheastHabitatGuides.pdf. Accessed December 2016.
- Animal and Plant Health Inspection Service (APHIS). 2017a. Imported Fire Ants. Hungry Pests: The Threat. U.S. Department of Agriculture. Available online at: http://www.hungrypests.com/the-threat/imported-fire-ant.php. Accessed May 2017. http://www.hungrypests.com/the-threat/imported-fire-ant.php. Accessed May 2017.
- Animal and Plant Health Inspection Service (APHIS). 2017b. European Gypsy Moth. Hungry Pests: The Threat. U.S. Department of Agriculture. Available online at: http://www.hungrypests.com/the-threat/imported-fire-ant.php. Accessed May 2017.
- Appalachian Trail Conservancy. 2009. Appalachian Trail Conservancy's Local Management Planning Guide. April 2009. Available online at: http://www.appalachiantrail.org/docs/local-management-planning-guide.pdf. Accessed December 2016.
- Appalachian Trail Conservancy. 2014. Appalachian Trail Conservancy Strategic Plan. August 2014. Available online at: https://www.appalachiantrail.org/docs/default-document-library/strategic-plan---final-august-2014.pdf?sfvrsn=0. Accessed December 2016.
- Appalachian Trail Conservancy. 2015. Policy on Pipeline Crossings of the Appalachian Trail. Available online at: https://www.appalachiantrail.org/docs/default-source/trail-management-policies/pipeline-crossings-2015.pdf?sfvrsn=2. Accessed December 2016.
- Appalachian Trail Conservancy. 2016. Local Management Planning. Available online at http://www.appalachiantrail.org/home/volunteer/toolkit-for-trail-clubs/local-management-planning. Accessed December 2016.
- Aquatic Invasive Species Management Plan Committee. 2007. Commonwealth of Pennsylvania Invasive Species Council Aquatic Invasive Species Management Plan. Available online at: http://www.midatlanticpanel.org//wp-content/uploads/2016/04/PA AISMP.pdf. Accessed May 2017.

- Askins, R.A. 2000. Restoring North America's Birds. Lessons from Landscape Ecology. Yale University Press. 336 pages.
- Atlantic Coast Pipeline. 2016. Meeting minutes dated October 5, between Atlantic, WVDNR, and Seneca State Forest representatives.
- Atlantic Coast Pipeline. 2017. Meeting minutes dated March 1, between Atlantic and WVDNR representatives.
- Atlantic States Marine Fisheries Commission. 2016. Atlantic Sturgeon. Available online at: www.asmfc.org/species/atlantic-sturgeon. Accessed December 2016.
- Averitt, R. 2015. Letter dated April 9, from R. Averitt to K. Bose (FERC).
- Bailey, C.M. 2000. Major Faults and High-strain Zones in Virginia The Geology of Virginia. College of William and Mary.
- Barber, J.R., K.R. Crooks, and K.M. Fristrup. 2009. The costs of chronic noise exposure for terrestrial organisms. Cell Press. 15 September 2009. Available online at: http://www.soundandlightecologyteam.colostate.edu/pdf/trendsecologyevolution2010.pdf. Accessed December 2016.
- Bath County. 2014. Bath County, Virginia Comprehensive Plan. Adopted December 9, 2014. Available online at: http://www.bathcountyva.org/assets/Bath_County_Comp_Plan_2014-2019_ADOPTED_1.pdf. Accessed December 2016.
- Belwood, J.J. 2002. Endangered bats in suburbia: Observations and concerns for the future in A Kurta and J. Kennedy (eds.). The Indiana Bat: Biology and Management of an Endangered Species. Bat Conservation International, Austin, TX.
- Benson, A.J., D. Raikow, J. Larson, A. Fusaro, and A.K. Bogdanoff. 2017. *Dreissena polymorpha*. USGS Nonindigenous Aquatic Species Database, Gainesville, FL. Available online at: https://nas.er.usgs.gov/queries/FactSheet.aspx?speciesID=5 Revision Date: 6/26/2014. Accessed May 2017.
- Berg, T.M., Geyer, W.E., and others, compilers. 1980. Geologic Map of Pennsylvania (2nd Edition): Pennsylvania Geological Survey. 4th Series. Map 1. 3 sheets. Scale 1:250,000. Available online: http://www.dcnr.state.pa.us/topogeo/publications/pgspub/map/map1/index.htm. Accessed December 2016.
- Birchard, W. Jr., and R.D. Proudman. 2000. Appalachian Trail Design, Construction, and Maintenance. 2nd ed. Harpers Ferry, WV: Appalachian Trail Conference: ISBN 1-917953-72-X. 237p.
- Blickley, J.L., D. Blackwood, and G.L. Patricelli. 2012. Experimental Evidence for the Effects of Chronic Anthropogenic Noise on Abundance of Greater Sage-Grouse at Leks. Conservation Biology 26, 461-471.
- Blue Ridge Parkway. 2003. Blue Ridge Parkway Environmental Assessment Information Guide for Right-of-Ways. August 2003.
- Blue Ridge Parkway. 2016. About Blue Ridge Parkway. Available online at http://www.blueridgeparkway.org/v.php?pg=8. Accessed December 2016.

- Bolstad, P.V. and J.M. Vose. 2005. Forest and pasture carbon pools and soil respiration in the Southern Appalachian Mountains. Forest Science 51: 372-383.
- Brack, V. Jr. and LaVal, R.K. 2006. Diet of the Gray Myotis (*Myotis grisescens*): variability and consistency, opportunism, and selectivity. Journal of Mammalogy. 87 (1): 7–18.
- Braswell, A., Hammerson.G. 2004. Necturus lewisi. The IUCN Red List of Threatened Species 2004: e.T59432A11940982. http://dx.doi.org/10.2305/IUCN.UK.2004.RLTS.T59432A11940982.en. Accessed December 2016.
- Brooks, S., and A. J. Boulton. 1991. Recolonization dynamics of benthic invertebrates after artificial and natural disturbances in an Australian temporary stream. Australian Journal of Marine and Freshwater Research 42:295–308. Available online at www.ephemeroptera-galactica.com/pubs/pub_b/pubbrookss1991p295.pdf. Accessed December 2016.
- BugGuide. 2016. Identification, Images, & Information for Insects, Spiders, & Their Kin for the United States & Canada. Hosted by the University of Iowa, Department of Entomology. Available online at: http://bugguide.net/node/view/15740. Accessed December 2016.
- Bunkley, J.P., C.J.W. McClure, N.J. Kleist, C.D. Francis, and J.R. Barber. 2015. Anthropogenic noise alters bat activity levels and echolocation calls. Global Ecology and Conservation, 3: 62-71.
- Bureau of Labor Statistics. 2014a. Unemployment Rates for States, Annual Average Rankings, 2014. U.S. Department of Labor. Available online at http://www.bls.gov/lau/lastrk14.htm. Accessed December 2016.
- Bureau of Labor Statistics. 2014b. Labor Force Data by County, 2014 Annual Averages. U.S. Department of Labor. Available online at: http://www.bls.gov/lau/laucnty14.txt. Accessed December 2016.
- Bureau of Labor and Statistics. 2017. CPI Inflation Calculator. U.S. Department of Labor. Available at: http://www.bls.gov/data/inflation_calculator.htm. Accessed December 2016.
- Burke Museum of Natural History and Culture. 2016. University of Washington Herbarium (WTU) Image Collection: Plants and Lichens of Washington. Database available online at: http://biology.burke.washington.edu/herbarium/imagecollection.php. Accessed December 2016.
- Burns, A. 2007. Comparison of two electrofishing gears (backpack and parallel wires) and abundances of fishes of the upper Greenbrier River drainage. Master's Thesis. West Virginia University, Morgantown, WV. Available online at: http://www.wvuforestry.com/sWelsh/Burns_Angela_thesis.pdf. Accessed December 2016.
- Byers, E.A. 2010. Natural communities of the central Appalachian red spruce ecosystem and their conservation significance. In: Rentch, J. S.; Thomas M. Schuler, eds. 2010. Proceedings from the conference on the ecology and management of high-elevation forests in the central and southern Appalachian Mountains. 2009 May 14-15; Slatyfork, WV. Gen. Tech. Rep. NRS-P-64. Newtown Square, PA: U.S. Department of Agriculture, Forest Service, Northern Research Station: 206. Available online at: https://www.nrs.fs.fed.us/pubs/36047. Accessed December 2016.
- Carduner, J. 2016. Telephone communication on June 27, 2016, between T. Brunner (ERM) and J. Carduner (NOAA Office of Protected Resources).
- Cardwell, D.H., Erwin, R.B., and Woodward, H.P. 1968. Geologic Map of West Virginia. West Virginia Geological and Economic Survey. MAP-1. 3 sheets. Scale 1:250,000.

- Carlson, T., G. Johnson, C. Woodley, J. Skalski, and A. Seaburg. 2011. Compliance monitoring of underwater blasting for rock removal at Warrior Point, Columbia River Channel Improvement Project 2009/2010. Pacific Northwest National Laboratory Completion Report (PNNL-20388). Prepared for the U.S. Army Corps of Engineers.
- CarolinaFirePage.com. 2015. North Carolina Fire Station Lists by County. Available online at http://www.carolinasfirepage.com/members/nc_ctys.html. Accessed December 2016.
- Cassola, F. 2016a. *Microtus chrotorrhinus* (errata version published in 2017). The IUCN Red List of Threatened Species 2016: e. e.T42626A115196387. Downloaded on June 10, 2017.
- Cassola, F. 2016b. *Sorex palustris*. (errata version published in 2017) The IUCN Red List of Threatened Species 2016: e.T41410A115184897. Downloaded on June 8, 2017.
- Center for Biological Diversity (CBD). 2010. Petition To List 404 Aquatic, Riparian and Wetland Species From the Southeastern United States as Threatened or Endangered Under the Endangered Species Act. Available online at:

 https://www.fws.gov/southeast/candidateconservation/pdf/Petition_404Aquatic.pdf. Accessed December 2016.
- Center for Invasive Species and Ecosystem Health. 2016. Invasive Plants of the Thirteen Southern States. Available online at: http://www.invasive.org/south/seweeds.cfm. Accessed December 2016.
- Chipps, S.R., Perry, W.B. and Perry, S.A. 1993. Status and distribution of *Phenacobius teretulus*, *Etheostoma osburni*, and *Rhinichthys bowersi* in the Monongahela National Forest, West Virginia. Virginia Journal of Science 44(1): 47-58. Available online at: http://www.vacadsci.org/vjsArchives/V44/44-1/44-47.pdf. Accessed December 2016.
- Chmura Economics & Analytics. 2014. The Economic Impact of the Atlantic Coast Pipeline in West Virginia, Virginia, and North Carolina.
- Civil War Trust. 2016. Averasborough. Available online at: http://www.civilwar.org/battlefields/averasborough.html. Accessed December 2016.
- Clark, G.M. 1987. Debris slide and debris flow historical events in the Appalachians south of the glacial border in J.E. Costa and G.F. Wieczorek, (eds), Debris Flows/Avalanches: Process, Recognition and Mitigation: Geological Society of America Reviews in Engineering Geology, Vol. VII, p. 125-138.
- Clayton, J.L., B. Douglas, and P. Morrison. 2016. West Virginia Mussel Survey Protocols. U.S. Fish and Wildlife Service and West Virginia Division of Natural Resources. April 2016. Available online at: http://www.wvdnr.gov/Mussels/West%20Virginia%20Mussel%20Survey%20Protocols%20APR2016.
 pdf. Accessed December 2016.
- Collins, T. K. 2008. Debris flows caused by failure of fill slopes: Early detection, warning, and loss prevention. Landslides, 5, 107–119. Available online at: http://link.springer.com/article/10.1007/s10346-007-0107-y. Accessed December 2016.
- Commonwealth of Virginia. 1999. Report of the Joint Subcommittee Studying Agricultural /Forestal Districts to the Governor and General Assembly of Virginia; House Document No. 3.
- Conard, W., K. Dettloff, A. Fusaro, and R. Sturtevant. 2017. *Orconectes rusticus*. USGS Nonindigenous Aquatic Species Database, Gainesville, FL. Available online at:

- https://nas.er.usgs.gov/queries/factsheet.aspx?SpeciesID=214 Revision Date: 5/14/2015. Accessed May 2017.
- Cornell Lab of Ornithology. 2016a. Bird Guide: Red-cockaded woodpecker. Available online at: https://www.allaboutbirds.org/guide/Red-cockaded_Woodpecker/id. Accessed December 2016.
- Cornell Lab of Ornithology. 2016b. Bird Guide: Northern Saw-whet Owl. Available online at: https://www.allaboutbirds.org/guide/Northern Saw-whet Owl/lifehistory. Accessed December 2016.
- Cormier, S.A. 1989. The Siege of Suffolk: The Forgotten Campaign, April 11–May 4, 1863. H. E. Howard.
- Council on Environmental Quality. 1980. Procedures for Interagency Consultation to Avoid or Mitigate Adverse Effects on Rivers in the Nationwide Inventory. Available online at:

 http://energy.gov/nepa/downloads/procedures-interagency-consultation-avoid-or-mitigate-adverse-effects-rivers. Accessed December 2016.
- Council on Environmental Quality. 1997a. Environmental Justice Guidance Under the National Environmental Policy Act. December 10, 1997. Available online at: http://www.energy.gov/sites/prod/files/nepapub/nepa_documents/RedDont/G-CEQ-EJGuidance.pdf. Accessed December 2016.
- Council on Environmental Quality. 1997b. Considering Cumulative Effects Under the National Environmental Policy Act. January 1997. Available online at:

 http://energy.gov/sites/prod/files/nepapub/nepa_documents/RedDont/G-CEQ-ConsidCumulEffects.pdf. Accessed December 2016.
- Council on Environmental Quality. 2005. Guidance on the Consideration of Past Actions in the Cumulative Effects Analysis. Available online at:

 http://energy.gov/sites/prod/files/nepapub/nepa_documents/RedDont/G-CEQ-PastActsCumulEffects.pdf. Accessed December 2016.
- Cowardin, L.M., V. Carter, F.C. Golet, and E.T. LaRoe. 1979. Classification of Wetlands and Deepwater Habitats of the United States. U.S. Fish and Wildlife Service Biological Report 79/31. Washington DC.
- Crabtree, A.F. 1984. Resolving Conflicts between two Natural Resource User Groups: Pipeline Rights-of-Way and Off-Road Vehicles. Proceedings of the Third International Symposium on Environmental Concerns in Rights-of-Way Management. Mississippi State University, Mississippi State, Mississippi: 472-487.
- Crone, A.J., and Wheeler, R.I. 2000. Data for Quaternary faults, liquefaction features, and possible tectonic features in the Central and Eastern United States, east of the Rocky Mountain Front. U.G. Geological Survey Open File Report 00-260. Available online at: <a href="http://pubs.usgs.gov/of/2000/ofr-00-0260/ofr-
- Cummings, K. and J. Cordeiro. 2012. Lasmigona subvirdis. The IUCN Red List of Threatened Species 2012: e.T11361A502725. http://dx.doi.org/10.2305/IUCN.UK.2012.RLTS.T11361A502725.en. Accessed December 2016.
- Davis, Nevin W. 2015. Hydrogeology of Burnsville Cove. In: *The Caves of Burnsville Cove Virginia*. P. 335-352. William B. White editor. Published by Springer International Publishing AG Switzerland. 479 pages.

- Dean Runyan and Associates. 2012. Economic Impact of Travel on West Virginia. Available online at:

 http://www.wvcommerce.org/App_Media/assets/doc/travelandrec/industry/marketing/2012_Economic_Impact.pdf. Accessed December 2016.
- Dickinson, M.B., M.J. Lacki, and D.R. Cox. 2009. Fire and the endangered Indiana bat. Proceedings of the 3rd Fire in Eastern Oak Forests Conference; 2008 May 20-22; Carbondale, Illinois. Gen. Tech. Rep. NRS-P-46. Newtown Square, PA: U.S. Department of Agriculture, Forest Service, Northern Research Station. p 51.
- Diggins, C.A., D.S. Jachowski, J. Martin, and W.M. Ford. 2015. Incidental captures of Eastern Spotted Skunk in a High-elevation Red Spruce forest in Virginia. Northeastern Naturalist, Vol 22, Issue 2 (2015): N6-N10.
- Diskin, Barry A, Jack P. Friedman, Sepero C. Peppas, and Stephanie R. Peppas. 2011. The Effect of Natural Gas Pipelines on Residential Value. Available at: http://pstrust.org/docs/web_jan_NaturalGas-1.pdf. Accessed December 2016.
- East Coast Greenway Alliance. 2017. About the Greenway. Available online at: http://www.greenway.org/about-the-greenway. Accessed in March 2017.
- Eaton, L.S., Morgan, B. A., Kochel, R.C. and Howard A. D., 2003, Role of debris flows in long-term landscape denudation in the central Appalachians of Virginia, Geology 2003;31;339-342. http://geology.gsapubs.org/content/31/4/339.short. Accessed December 2016.
- Emerald Ash Borer Information Network. 2017. Virginia Information. Available online at: http://emeraldashborer.info/state/virginia.php. Accessed May 2017.
- U.S. Energy Information Administration. 2016a. Natural Gas Summary for Virginia. Available online at http://www.eia.gov/dnav/ng/ng sum lsum dcu SVA a.htm. Accessed October 2016.
- U.S. Energy Information Administration. 2016b. Natural Gas Summary for North Carolina. Available online at http://www.eia.gov/dnav/ng/ng sum lsum dcu SNC a.htm. Accessed October 2016.
- U.S. Energy Information Administration. 2016c. Market Trends; Natural Gas. Available online at http://www.eia.gov/forecasts/aeo/mt_naturalgas.cfm. Accessed October 2016.
- Environment Canada. 2013. How Much Habitat is Enough? Third Edition. Environment Canada, Toronto, Ontario. Available online at: https://www.ec.gc.ca/nature/default.asp?lang=En&n=E33B007C-1#_docInfo. Accessed May 2017.
- Environmental Law Institute. 2008. State Wetland Protection: Status, Trends & Model Approaches. Available online at: https://www.eli.org/sites/default/files/docs/core_states/North_Carolina.pdf. Accessed December 2016.
- U.S. Environmental Protection Agency. 1998. Final Guidance for Incorporating Environmental Justice Concerns in EPA's NEPA Compliance Analysis. April 1998. Available online at: https://www.epa.gov/sites/production/files/2015-04/documents/ej-guidance-nepa-compliance-analyses.pdf. Accessed December 2016.
- U.S. Environmental Protection Agency. 1999. Consideration of Cumulative Impacts in EPA Review of NEPA Documents. Available online at: https://www.epa.gov/sites/production/files/2014-08/documents/cumulative.pdf. Accessed December 2016.

- U.S. Environmental Protection Agency. 2003. Developing Water Quality Criteria for Suspended and Bedded Sediments (SABS): Potential Approaches. A. U.S. EPA Advisory Board Consultation. Draft. U.S. EPA Office of Water and Office of Science and Technology. August 2003. Available online at: https://www.epa.gov/sites/production/files/2015-10/documents/sediment-report.pdf. Accessed May 2017.
- U.S. Environmental Protection Agency. 2011. Environmental Justice Frequently Asked Questions. Available online at: https://compliancegov.zendesk.com/hc/en-us/sections/202370188. Accessed December 2016.
- U.S. Environmental Protection Agency. 2014. Office of Environmental Information Facility Registry System (EPA). EPA Facility Registry Public Map Service. Available online at: http://geodata.epa.gov/arcgis/rest/services/OEI/FRS_INTERESTS/MapServer. Accessed December 2016.
- U.S. Environmental Protection Agency. 2015. Green Book: Access to Non-attainment Data. Available online at: https://www.epa.gov/green-book/green-book-national-area-and-county-level-multi-pollutant-information. Accessed December 2016.
- U.S. Environmental Protection Agency. 2016a. Sole Source Aquifers for Drinking Water. Available online at: https://www.epa.gov/dwssa. Accessed December 2016.
- U.S. Environmental Protection Agency. 2016b. National Ambient Air Quality Standards Table. Last Updated September 2016. Available online at: https://www.epa.gov/criteria-air-pollutants/naaqs-table. Accessed December 2016.
- U.S. Environmental Protection Agency. 2016c. National Land Cover Database. Available online at: https://www.epa.gov/eco-research/multiresolution-land-characteristics-mrlc-consortium. Accessed December 2016.
- U.S. Environmental Protection Agency. 2016d. Inventory of U.S. Greenhouse Gas Emissions and Sinks: 1990-2014. April 15, 2016. Available online at: https://www.epa.gov/sites/production/files/2016-04/documents/us-ghg-inventory-2016-main-text.pdf. Accessed December 2016.
- U.S. Environmental Protection Agency. 2016e. The Carbon Pollution Emission Guidelines for Existing Stationary Sources: Electric Utility Generating Units, available online at http://www2.epa.gov/cleanpowerplan/clean-power-plan-existing-power-plants#CPP-final (prepublication version). Accessed August 2016.
- Ewing, A. 2017. ESSLog# 34825_ACPRev11bDEIS_DGIF_AME20170224. Email correspondence to Kristin Lenz (Merjent). April 12, 2017.
- Farm Service Agency. 2016a. Conservation Programs. U.S. Department of Agriculture. Available online at: https://www.fsa.usda.gov/programs-and-services/conservation-programs/index. Accessed December 2016.
- Farm Service Agency. 2016b. Conservation Reserve Program. U.S. Department of Agriculture. Available online at: https://www.fsa.usda.gov/programs-and-services/conservation-programs/conservation-reserve-program/index. Accessed December 2016.
- Farm Service Agency. 2016c. Conservation Reserve Enhancement Program. U.S. Department of Agriculture. Available online at: https://www.fsa.usda.gov/programs-and-services/conservation-programs/conservation-reserve-enhancement/index. Accessed December 2016.

- Farm Service Agency. 2016d. Landowners & Conservationists. U.S. Department of Agriculture. Available online at: http://www.fsa.usda.gov/FSA/webapp?area=home&subject=lown&topic=cep. Accessed December 2016.
- Federal Emergency Management Agency. 2006. Risk Management Series Designing for Earthquakes A Manual for Architects. FEMA Document 454. December 2006. 394 p. Available online at: https://www.fema.gov/media-library-data/20130726-1556-20490-5679/fema454_complete.pdf. Accessed December 2016.
- Federal Emergency Management Agency. 2016. National Flood Hazard Layer. Available online at: https://www.fema.gov/national-flood-hazard-layer-nfhl. Accessed December 2016.
- Federal Energy Regulatory Commission. 2008. Final Environmental Impact Statement for the Midcontinent Express Pipeline Project. Docket CP 08-6-000. May 2008.
- Federal Energy Regulatory Commission. 2014. Final Environmental Impact Statement for the Constitution Pipeline and Wright Interconnect Projects. Docket CP13-499-000; CP13-502-000; PF12-9-000. October 2014.
- Federal Highway Administration. 2006. Construction Noise Handbook. FHWA-HEP-06-015/DOT-VNTSC-FHWA-06-02/NTIS No. PB200-109102. Chapter 9: Construction Equipment Noise Levels and Ranges, Updated November 30, 2015. Washington, D.C. Available online at: http://www.fhwa.dot.gov/environment/noise/construction_noise/handbook/handbook09.cfm. Accessed December 2016.
- Federal Highway Administration. 2014. Guidance on Utilization of Highway Right-of-Way, Longitudinal Accommodation of Utilities in the Interstate System Right-of-Way. U.S. Department of Transportation. Available online at: http://www.fhwa.dot.gov/real_estate/right-of-way/policy and guidance/guidutil a.cfm. Accessed December 2016.
- Federal Highway Administration. 2016a. About America's Byways. U.S. Department of Transportation. Available online at: http://www.fhwa.dot.gov/byways/about. Accessed December 2016.
- Federal Highway Administration. 2016b. Staunton-Parkersburg Turnpike. U.S. Department of Transportation. Available online at: http://www.fhwa.dot.gov/byways/byways/10351. Accessed December 2016.
- Fenneman, N.M. 1938. Physiography of Eastern United States. McGraw-Hill Book Company, Inc. 714 pp.
- Fenneman, N.M., and Johnson, D.W. 1946. Physiographic Divisions of the Conterminous United States. U.S. Geological Survey. Reston, VA.
- U.S. Fish and Wildlife Service and Virginia Department of Game and Inland Fisheries. 2015. Draft Freshwater Mussel Guidelines for Virginia. Last Updated June 22, 2015. Available online at: https://www.dgif.virginia.gov/wp-content/uploads/mussel-guidelines.pdf. Accessed March 2017.
- U.S. Fish and Wildlife Service. 1989. Endangered and Threatened Wildlife and Plants; Determination of Threatened Status for the Cheat Mountain Salamander and Endangered Status for the Shenandoah Salamander. Final Rule. 54 Federal Register 34464 (August 18, 1989).
- U.S. Fish and Wildlife Service. 1990. James Spinymussel (*Pleurobema collina*) Recovery Plan. FWS Annapolis Field Office, Annapolis, MD. Available online at: http://ecos.fws.gov/docs/recovery_plan/900924b.pdf. Accessed December 2016.

- U.S. Fish and Wildlife Service. 1991a. Shale Barren Rock Cress (*Arabis serotina*) Recovery Plan. FWS, Region 5 Regional Office, Newton Corner, Massachusetts. Available online at: https://ecos.fws.gov/docs/recovery_plan/910815.pdf. Accessed December 2016.
- U.S. Fish and Wildlife Service. 1991b. Endangered and Threatened Wildlife and Plants; Proposed Endangered Status for the *Schwalbea Americana* (American chaffseed). Final Rule. 56 Federal Register 46277 (September 11, 1991).
- U.S. Fish and Wildlife Service. 1993. Northeastern Bulrush (*Scirpus ancistrochaetus*) Recovery Plan. Hadley, Massachusetts. 68 pp. Available online at: http://www.fws.gov/northeast/pafo/pdf/NB Recovery Plan.pdf. Accessed December 2016.
- U.S. Fish and Wildlife Service. 1994. Clubshell (*Pleurobema clava*) and Northern Riffleshell (*Epioblasma torulosa rangiana*) Recovery Plan. FWS, Region 5, Hadley, MA. 67 pp. Available online at: http://ecos.fws.gov/docs/recovery_plan/940921.pdf. Accessed December 2016.
- U.S. Fish and Wildlife Service. 1995. American Chaffseed (*Schwalbea Americana*) Recovery Plan. FWS, Region 5, Hadley, Massachusetts. 57 pp. Available online at: https://ecos.fws.gov/docs/recovery_plan/950929c.pdf. Accessed December 2016.
- U.S. Fish and Wildlife Service. 1999. Eastern Prairie Fringed Orchid (*Platanthera leucophaea*) Recovery Plan. Fort Snelling, Minnesota. 62 pp. Available online at: https://www.fws.gov/midwest/endangered/plants/pdf/epfoplan.pdf. Accessed December 2016.
- U.S. Fish and Wildlife Service. 2003. Prairie Fringed Orchids Factsheet. Available online at: http://www.fws.gov/midwest/endangered/plants/pdf/prairiefringedorchids.pdf. Accessed December 2016.
- U.S. Fish and Wildlife Service. 2005a. Biological Opinion on the Construction, Operation, and Maintenance of the U.S. 33 Nelsonville Bypass for the Federally-Listed Endangered Indiana Bat (*Myotis sodalis*). FWS Ohio Ecological Services Field Office. Submitted to the Federal Highway Administration.
- U.S. Fish and Wildlife Service. 2005b. Eastern Prairie Fringed Orchid (*Platanthera leucophaea*) Factsheet. Available online at: http://www.fws.gov/midwest/endangered/plants/epfo.html. Accessed December 2016.
- U.S. Fish and Wildlife Service. 2006a. Red-cockaded Woodpecker (*Picoides borealis*) 5-Year Review: Summary and Evaluation. Available online at: https://ecos.fws.gov/docs/five_year_review/doc787.pdf. Accessed December 2016.
- U.S. Fish and Wildlife Service. 2006b. Northeastern bulrush (*Scirpus ancistrochaetus*). Available online at: http://www.fws.gov/northeast/pdf/bulrush.pdf. Accessed December 2016.
- U.S. Fish and Wildlife Service. 2007a. Indiana Bat (*Myotis sodalis*) Draft Recovery Plan: First Revision. U.S. Fish and Wildlife Service, Fort Snelling, MN. 258 pp. Available online at: http://ecos.fws.gov/docs/recovery_plan/070416.pdf. Accessed December 2016.
- U.S. Fish and Wildlife Service. 2007b. Section 7 Technical Assistance Summary of Indiana Bat Ecology. Available online at: https://www.fws.gov/midwest/endangered/section7/s7process/mammals/inba/INBAEcologySummary.html. Accessed March 2017.

- U.S. Fish and Wildlife Service. 2007c. Roanoke Logperch (*Percina rex*) 5-Year Review: Summary and Evaluation. Available online at: http://ecos.fws.gov/docs/five_year_review/doc1113.pdf. Accessed December 2016.
- U.S. Fish and Wildlife Service. 2007d. Running Buffalo Clover (*Trifolium stoloniferum*) Recovery Plan: First Revision. June 2007. Available online at: https://ecos.fws.gov/docs/recovery_plan/070627.pdf. Accessed December 2016.
- U.S. Fish and Wildlife Service. 2008a. Birds of Conservation Concern. U.S. Fish and Wildlife Service, Division of Migratory Bird Management. 87 pp.
- U.S. Fish and Wildlife Service. 2008b. Virginia Big-Eared Bat (*Corynorhinus townsendii virginianus*) 5-Year Review: Summary and Evaluation. Available online at: https://ecos.fws.gov/docs/five_year_review/doc1963.pdf. Accessed December 2016.
- U.S. Fish and Wildlife Service. 2008c. Clubshell (*Pleurobema clava*) 5-year Review: Summary and Evaluation. Pennsylvania Field Office, State College, PA. Available online at: http://ecos.fws.gov/docs/five_year_review/doc2580.pdf. Accessed December 2016.
- U.S. Fish and Wildlife Service. 2008d. Small Whorled Pogonia (*Isotria medeoloides*) 5-year Review: Summary and Evaluation. FWS, New England Field Office, Concord, New Hampshire. Available online at: https://ecos.fws.gov/docs/five_year_review/doc2002.pdf. Accessed December 2016.
- U.S. Fish and Wildlife Service. 2008e. Northeastern Bulrush (*Scirpus ancistrochaetus*) 5-Year Review: Summary and Evaluation. FWS, Pennsylvania Field Office, State College, Pennsylvania. Available online at: https://ecos.fws.gov/docs/five_year_review/doc2618.pdf. Accessed December 2016.
- U.S. Fish and Wildlife Service. 2008f. Great Dismal Swamp Natural Wildlife Refuge. Available online at https://www.fws.gov/uploadedFiles/Region_5/NWRS/South_Zone/Great_Dismal_Swamp_Complex/Great_Dismal_Swamp/GDSNWRgeneral.pdf. Accessed December 2016.
- U.S. Fish and Wildlife Service. 2009a. Gray Bat (*Myotis grisescens*) 5-Year Review: Summary and Evaluation. Available online at: http://ecos.fws.gov/docs/five_year_review/doc2625.pdf. Accessed December 2016.
- U.S. Fish and Wildlife Service. 2009b. Indiana Bat (*Myotis sodalis*) 5-Year Review: Summary and Evaluation. Available online at: https://ecos.fws.gov/docs/five_year_review/doc2627.pdf. Accessed December 2016.
- U.S. Fish and Wildlife Service. 2009c. Cheat Mountain Salamander (*Plethodon nettingi*) 5-Year Review: Summary and Evaluation. Available online at: https://ecos.fws.gov/docs/five_year_review/doc3267.pdf. Accessed December 2016.
- U.S. Fish and Wildlife Service. 2010a. Madison Cave Isopod (*Antrolana lira*). Available online at: https://www.fws.gov/northeast/pdf/MadisonCaveIsopod.pdf. Accessed December 2016.
- U.S. Fish and Wildlife Service. 2010b. Virginia Sneezeweed (*Helenium virginicum*) Fact Sheet. Virginia Field Office, Gloucester, Virginia. Available online at: https://www.fws.gov/northeast/pdf/VAsneezeweed.pdf. Accessed December 2016.
- U.S. Fish and Wildlife Service. 2010c. Eastern Prairie Fringed Orchid (*Platanthera leucophaea*) 5-Year Review: Summary and Evaluation. FWS, Chicago Field Office, Barrington, Illinois. Available online at: https://ecos.fws.gov/docs/five_year_review/doc3273.pdf. Accessed December 2016.

- U.S. Fish and Wildlife Service. 2011a. James spinymussel (*Pleurobema collina*). Raleigh Ecological Services Field Office, Raleigh, North Carolina. Available online at: http://www.fws.gov/raleigh/species/es_james_spinymussel.html. Accessed December 2016.
- U.S. Fish and Wildlife Service. 2011b. Swamp Pink (*Helonias bullata*). Raleigh Ecological Services Field Office, Raleigh, North Carolina. Available online at:

 https://www.fws.gov/raleigh/species/es_swamp_pink.html. Accessed December 2016.
- U.S. Fish and Wildlife Service. 2011c. Rough-leaf Loosestrife (*Lysimachia asperulaefolia*). Raleigh Ecological Services Field Office, Raleigh, North Carolina. Available online at: http://www.fws.gov/raleigh/species/es_rough-leaf_loosestrife.html. Accessed December 2016.
- U.S. Fish and Wildlife Service. 2011d. Pondberry (*Lindera melissifolia*). Raleigh Ecological Services Field Office, Raleigh, North Carolina. Available online at: http://www.fws.gov/raleigh/species/es_pondberry.html. Accessed December 2016.
- U.S. Fish and Wildlife Service. 2011e. Michaux's Sumac (*Rhus michauxii*). Raleigh Ecological Services Field Office, Raleigh, North Carolina. Available online at: http://www.fws.gov/raleigh/species/es_michauxs_sumac.html. Accessed December 2016.
- U.S. Fish and Wildlife Service. 2011f. American Chaffseed (*Schwalbea Americana*). Raleigh Ecological Services Field Office, Raleigh, North Carolina. Available online at: https://www.fws.gov/raleigh/species/es_american_chaffseed.html. Accessed December 2016.
- U.S. Fish and Wildlife Service. 2011g. Running Buffalo Clover (*Trifolium stoloniferum*) 5-Year Review: Summary and Evaluation. FWS, Columbus Ohio Field Office, Columbus, Ohio. Available online at: https://ecos.fws.gov/docs/five_year_review/doc3646.pdf. Accessed December 2016.
- U.S. Fish and Wildlife Service. 2011h. Virginia Spirea (*Spiraea virginiana*). Raleigh Ecological Services Field Office, Raleigh, North Carolina. Available online at: https://www.fws.gov/raleigh/species/es_virginia_spiraea.html. Accessed December 2016.
- U.S. Fish and Wildlife Service. 2011i. Biological Opinion, Warren County Power Station Low Effect Habitat Conservation Plan for Madison Cave Isopod (*Antrolana lira*). FWS Ecological Services, Gloucester, Virginia. November 21, 2011. Available online at: https://ecos.fws.gov/docs/plan_documents/bobs/bobs_903.pdf. Accessed December 2016.
- U.S. Fish and Wildlife Service. 2011j. Golden Eagles Status Fact Sheet. Available online at: https://www.fws.gov/migratorybirds/pdf/management/golden-eagle-fact-sheet.pdf. Accessed December 2016.
- U.S. Fish and Wildlife Service. 2012a. Guidance on Developing and Implementing an Indiana Bat Conservation Plan. Available online at: https://www.fws.gov/northeast/pafo/pdf/IBATconservationplanguidance_PAFO_040412.pdf. Accessed March 2017.
- U.S. Fish and Wildlife Service. 2012b. Endangered and Threatened Wildlife and Plants; Final Listing Determinations for Two Distinct Population Segments of Atlantic Sturgeon (*Acipenser oxyrinchus oxyrinchus*) in the Southeast. Final Rule. 77 Federal Register 5914 (February 26, 2012).
- U.S. Fish and Wildlife Service. 2012c. Virginia Ecological Services Strategic Plan. Available online at: https://www.fws.gov/northeast/virginiafield/pdf/20140317_VAES%20Strategic%20Plan.pdf. Accessed December 2016.

- U.S. Fish and Wildlife Service. 2013a. Known and Potential Distribution of Federally Listed Endangered and Threatened Species and Proposed Species in West Virginia. Available online at: https://www.fws.gov/westvirginiafieldoffice/PDF/KnownandPotentialDistributionofFederally_Mar42013.pdf. Accessed March 2017.
- U.S. Fish and Wildlife Service. 2013b. Dwarf Wedgemussel (*Alasmidonta heterodon*) 5-Year Review: Summary and Evaluation. New England Field Office, Concord, New Hampshire. Available online at: http://ecos.fws.gov/docs/five_year_review/doc4647.pdf. Accessed December 2016.
- U.S. Fish and Wildlife Service. 2013c. U.S. Fish and Wildlife Service Clearance to Proceed with Communication Tower Projects. Raleigh Field Office, North Carolina. Available online at: https://www.fws.gov/raleigh/pdfs/CommunicationTowerGuidanceLetter12232013.pdf. Accessed April 2017.
- U.S. Fish and Wildlife Service. 2014a. Letter dated December 9, 2014 from J. Schmidt (WV FWS) to W. Scarpinato (DETI).
- U.S. Fish and Wildlife Service. 2014b. Northern Long-Eared Bat Interim Conference and Planning Guide. FWS Regions 2, 3, 4, 5, & 6. Available online at: https://www.fws.gov/northeast/virginiafield/pdf/NLEBinterimGuidance6Jan2014.pdf. Accessed March 2017.
- U.S. Fish and Wildlife Service. 2014c. Tar River Spinymussel (*Elliptio steinstansana*) 5-Year Review: Summary and Evaluation. FWS, Raleigh Field Office, Raleigh, North Carolina. Available online at: https://ecos.fws.gov/docs/five_year_review/doc4468.pdf. Accessed December 2016.
- U.S. Fish and Wildlife Service. 2014d. Swamp Pink (*Helonias bullata*) 5-Year Review: Summary and Evaluation. FWS, New Jersey Field Office, Pleasantville, New Jersey. Available online at: http://ecos.fws.gov/docs/five_year_review/doc4474.pdf. Accessed December 2016.
- U.S. Fish and Wildlife Service. 2014e. Rough-leaved Loosestrife (*Lysimachia asperulaefolia*) 5-Year Review: Summary and Evaluation. FWS, Raleigh Field Office, Raleigh, North Carolina. Available online at: https://ecos.fws.gov/docs/five_year_review/doc4450.pdf. Accessed December 2016.
- U.S. Fish and Wildlife Service. 2014f. Pondberry (*Lindera melissifolia*) 5-Year Review: Summary and Evaluation. FWS, Mississippi Field Office, Jackson, Mississippi. Available online at: https://ecos.fws.gov/docs/five_year_review/doc4358.pdf. Accessed December 2016.
- U.S. Fish and Wildlife Service. 2014g. Michaux's Sumac (*Rhus michauxii*) 5-Year Review: Summary and Evaluation. FWS, Raleigh Field Office, Raleigh, North Carolina. Available online at: https://ecos.fws.gov/docs/five_year_review/doc4440.pdf. Accessed December 2016.
- U.S. Fish and Wildlife Service. 2015a. Virginia big-eared bat (*Corynorhinus townsendii virginianus*) species profile. Available online at:

 https://ecos.fws.gov/tess public/profile/speciesProfile.action?spcode=A080. Accessed December 2016.
- U.S. Fish and Wildlife Service. 2015b. Email dated March 18, from S. Hoskin (FWS) to S. Throndson (NRG), K. Smith (FWS), and T. Andersen (FWS).
- U.S. Fish and Wildlife Service. 2015c. Fish and Wildlife Service Virginia Field Office. January 23, Letter from J. Schulz (FWS) to W. Scarpinato (DETI).

- U.S. Fish and Wildlife Service. 2015d. Endangered and Threatened Wildlife and Plants; Threatened Species Status for the Northern Long-Eared Bat With 4(d) Rule; Final Rule and Interim Rule. 80 Federal Register 17974 (April 2, 2015).
- U.S. Fish and Wildlife Service. 2015e. Final Environmental Assessment for the 4(d) Rule for the Northern Long-Eared Bat. Midwest Regional Ecological Services, Bloomington, MN. Available online at: https://www.fws.gov/Midwest/endangered/mammals/nleb/pdf/NLEB4dRuleEAFINALDec2015.pdf. Accessed March 2017.
- U.S. Fish and Wildlife Service. 2015f. Letter dated March 25, from P. Benjamin (NC FWS) to W. Scarpinato (DETI).
- U.S. Fish and Wildlife Service. 2015g. Roanoke logperch (*Percina rex*). Raleigh Ecological Services Field Office, Raleigh, North Carolina. Available online at: http://www.fws.gov/raleigh/species/es_roanoke_logperch.html. Accessed December 2016.
- U.S. Fish and Wildlife Service. 2015h. Dwarf wedgemussel (*Alasmidonta heterodon*). Raleigh Ecological Services Field Office, Raleigh, North Carolina. Available online at: https://www.fws.gov/raleigh/species/es_dwarf_wedgemussel.html. Accessed December 2016.
- U.S. Fish and Wildlife Service. 2015i. Tar River Spinymussel (*Elliptio steinstansana*). Raleigh Ecological Services Field Office, Raleigh, North Carolina. Available online at: https://www.fws.gov/raleigh/species/es_tar_spinymussel.html. Accessed: 12 April 2016.
- U.S. Fish and Wildlife Service. 2015j. Snuffbox (*Epioblasma triquetra*) Fact Sheet. FWS, Midwest Regional Office, Bloomington, MN. Available online at:

 http://www.fws.gov/midwest/endangered/clams/snuffbox/SnuffboxFactSheet.html. Accessed December 2016.
- U.S. Fish and Wildlife Service. 2015k. Running Buffalo Clover (*Trifolium stoloniferum*) Fact Sheet. Available online at: http://www.fws.gov/midwest/endangered/plants/runningb.html. Accessed December 2016.
- U.S. Fish and Wildlife Service. 2016a. Programmatic Biological Opinion on Final 4(d) Rule for the Northern Long-eared Bat and Activities Exempted from Take Prohibitions. Available at: https://www.fws.gov/midwest/endangered/mammals/nleb/pdf/BOnlebFinal4d.pdf
- U.S. Fish and Wildlife Service. 2016b. Gray bat (*Myotis grisescens*) Fact Sheet. Available online at: https://www.fws.gov/midwest/endangered/mammals/grbat_fc.html. Accessed December 2016.
- U.S. Fish and Wildlife Service. 2016c. Programmatic Biological Opinion for Transportation Projects in the Range of the Indiana Bat and Northern Long-Eared Bat. Available online at: https://www.fws.gov/midwest/endangered/section7/fhwa/pdf/BOFHWAIbatNLEBFinalMay2016.pdf
- U.S. Fish and Wildlife Service. 2016d. Northern long-eared bat (*Myotis septentrionalis*) Fact Sheet. Available online at: http://www.fws.gov/Midwest/endangered/mammals/nleb/nlebFactSheet.html. Accessed December 2016.
- U.S. Fish and Wildlife Service. 2016e. Endangered and Threatened Wildlife and Plants; 4(d) Rule for the Northern Long-Eared Bat; Final Rule. 81 Federal Register 1900 (January 14, 2016).
- U.S. Fish and Wildlife Service. 2016f. Red-cockaded Woodpecker Recovery Plan. Available online at: http://www.fws.gov/rcwrecovery/rcw.html. Accessed December 2016.

- U.S. Fish and Wildlife Service. 2016g. Chesapeake Bay Field Office Species Page: Atlantic sturgeon (*Acipenser oxyrinchus*). Available online at: http://www.fws.gov/chesapeakebay/sturgeon.html. Accessed December 2016.
- U.S. Fish and Wildlife Service. 2016h. Endangered and Threatened Wildlife and Plants; Endangered Species Status for Rusty Patched Bumble Bee; Proposed Rule. 81 Fed. Reg. 65324 (September 22, 2016).
- U.S. Fish and Wildlife Service. 2016i. Rusty Patched Bumble Bee (*Bombus affinis*) Species Status Assessment. Final Report, Version 1. June 2016. Available online at: https://www.fws.gov/midwest/endangered/insects/rpbb/pdf/SSAReportRPBB.pdf. Accessed December 2016.
- U.S. Fish and Wildlife Service. 2016j. Rusty Patched Bumble Bee (*Bombus affinis*). Fact Sheet. Available online at: https://www.fws.gov/midwest/endangered/insects/rpbb/factsheetrpbb.html. Accessed December 2016.
- U.S. Fish and Wildlife Service. 2016k. Small Whorled Pogonia (*Isotria medeoloides*) Fact Sheet. Website: https://www.fws.gov/midwest/endangered/plants/smallwhorledpogoniafs.html. Accessed December 2016.
- U.S. Fish and Wildlife Service. 2016l. Great Dismal Swamp National Wildlife Refuge, About the Refuge. Available online at https://www.fws.gov/refuge/Great_Dismal_Swamp/about.html. Accessed December 2016.
- U.S. Fish and Wildlife Service. 2016m. National Wetlands Inventory, Wetlands Mapper. Available online at https://www.fws.gov/wetlands/. Accessed December 2016.
- U.S. Fish and Wildlife Service. 2016n. Letter from the West Virginia Ecological Services Field Office (S. Schmidt) to FERC (K. Bose) regarding Water Withdrawals. January 7, 2016.
- U.S. Fish and Wildlife Service. 2016o. Recommended Best Practices for Communication Tower Design, Siting, Construction, Operation, Maintenance, and Decommissioning. Division of Migratory Bird Management, U.S. Fish and Wildlife Service, Falls Church, VA. August 2016. Available online at: https://www.fws.gov/migratorybirds/pdf/management/usfwscommtowerguidance2016update.pdf. Accessed May 2017.
- U.S. Fish and Wildlife Service. 2016p. Letter dated June 21, from C. Sculley, Chief, Wildlife and Sport Fish Restoration to R. Duncan, VDGIF.
- U.S. Fish and Wildlife Service. 2017a. Email to Maggie Voth (ERM), Katie O'Conner (ERM), and Sara Throndson (ERM) from Sumalee Hoskin (FWS ESFO Virginia) dated January 6, 2017.
- U.S. Fish and Wildlife Service. 2017b. Endangered and Threatened Wildlife and Plants; Endangered Species Status for Rusty Patched Bumble Bee; Final Rule. 82 Fed. Reg. 3186 (January 11, 2017).
- U.S. Fish and Wildlife Service. 2017c. Interagency Cooperation under Section 7(a)(2) of the Endangered Species Act Voluntary Implementation Guidance. Version 1.1 March 21, 2017. Available at https://www.fws.gov/midwest/endangered/insects/rpbb/pdf/S7GuidanceRPBB21Mar2017.pdf
- U.S. Fish and Wildlife Service. 2017d. Letter dated January 31 from Virginia Field Office (C. Schulz) to K. Bose, FERC.
- U.S. Fish and Wildlife Service. 2017e. Letter dated April 4, from C. Sculley, Chief, Wildlife and Sport Fish Restoration to N. Davis, FERC.

- U.S. Fish and Wildlife Service. 2017f. Letter dated March 30, from J. Schmidt, Field Supervisor, West Virginia Field Office to K. Bose, FERC.
- Flora of North America Editorial Committee, eds. 1993+. Flora of North America North of Mexico. 19+ vols. New York and Oxford. Database available online at: http://www.efloras.org/. Accessed December 2016.
- Forest Service. 1989. Vegetation Management in the Coastal Plain/Piedmont. Final Environmental Impact Statement. Volumes I and II. Management Bulletin R8-MB-23. Forest Service, Southern Region. 1720 Peachtree Road NW, Atlanta GA 30367.
- Forest Service. 1995. Landscape Aesthetics, A Handbook for Scenery Management. U.S. Department of Agriculture.
- Forest Service. 1997. Guidance for Conserving and Restoring Old-Growth Forest Communities on National Forests in the Southern Region. Report of the Region 8 Old-Growth Team. June 1997. Available online at: https://www.fs.usda.gov/Internet/FSE_DOCUMENTS/stelprdb5212346.pdf. Accessed April 2017.
- Forest Service. 2001a. Conservation Assessment for Greenbrier Cave Springtail (*Pseudosinella gisini*). USDA Forest Service, Eastern Region. Available online at: https://www.fs.usda.gov/Internet/FSE_DOCUMENTS/fsm91_054261.pdf. Accessed April 2017.
- Forest Service. 2001b. Conservation Assessment for Dry Fork Valley Cave Beetle (*Pseudanophthalmus montanus*). USDA Forest Service, Eastern Region. Available online at: https://www.fs.usda.gov/Internet/FSE_DOCUMENTS/fsm91_054267.pdf. Accessed April 2017.
- Forest Service. 2005. Conservation Assessment for the unexpected tiger moth (*Cycnia inopinatus*). U.S. Department of Agriculture, Eastern Region. Available online at: http://www.fs.usda.gov/Internet/FSE DOCUMENTS/fsm91 054246.pdf. Accessed August 2016.
- Forest Service. 2006. Monongahela National Forest, Final Environmental Impact Statement for Forest Plan Revision. U.S. Department of Agriculture. September 2006.
- Forest Service. 2011. Monongahela National Forest, Land and Resource Management Plan. U.S. Department of Agriculture. Updated 2011.
- Forest Service. 2013. FS-1017. Forest Service National Strategic Framework for Invasive Species Management, FS-1017. Available online at:

 http://www.fs.fed.us/foresthealth/publications/Framework_for_Invasive_Species_FS-1017.pdf.

 Accessed December 2016.
- Forest Service. 2014. George Washington National Forest Final Environmental Impact Statement and Revised Land and Resource Management Plan. Available online at: http://www.fs.usda.gov/detail/gwj/landmanagement/?cid=stelprd3799959. Accessed December 2016.
- Forest Service. 2015. Monongahela National Forest. Summary of Fish Distribution by 6th HUC for the ACP Project. Provided March 09, 2015.
- Forest Service. 2016a. Monongahela National Forest, Non-native Invasive Plants Known to Occur on Forest. Available online at: http://www.fs.usda.gov/resources/mnf/landmanagement/resourcemanagement. Accessed December 2016.

- Forest Service. 2016b. Wildflowers. Pollinators. Available online at: http://www.fs.fed.us/wildflowers/pollinators. Accessed April 2016.
- Forest Service. 2016c. Letter to FERC regarding Forest Service Comment on the Summary Report of Habitat Assessments and Surveys of Forest Sensitive Fishes and Freshwater Mussels on the George Washington National Forest OEP/DG2E/Gas 4 Atlantic Coast Pipeline, LLC. Docket Nos. CP15-554-000 and CP15-554-001. U.S. Department of Agriculture. August 28, 2016. Federal Ascension Number: 20160829-5095.
- Forest Service. 2016d. Letter to FERC regarding Forest Service Preliminary Comments Concerning Crossings of Proposed Streams and Recommendation for Continued Consultation, OEP/DG2E/Gas 4 Atlantic Coast Pipeline, LLC. Docket Nos. CP15-554-000 and CP15-554-001. U.S. Department of Agriculture. September 1, 2016. Federal Ascension Number: 20160901-5150.
- Forest Service. 2016e. Monongahela National Forest, Order No. 09-21-13-13 Cave Closure Order. U.S. Department of Agriculture. Available online at: http://www.fs.usda.gov/detail/mnf/notices/?cid=STELPRDB5426017. Accessed December 2016.
- Forest Service. 2016f. About the Agency. U.S. Department of Agriculture. Available online at: http://www.fs.fed.us/about-agency. Accessed December 2016.
- Forest Service. 2016g. Monongahela National Forest, Recreation. U.S. Department of Agriculture. Available online at: http://www.fs.usda.gov/recmain/mnf/recreation. Accessed December 2016.
- Forest Service. 2016h. Monongahela National Forest, Hunting. U.S. Department of Agriculture. Available online at: http://www.fs.usda.gov/activity/mnf/recreation/hunting. Accessed December 2016.
- Forest Service. 2016i. What are the definitions of inventoried roadless areas, potential wilderness areas, recommended wilderness areas and designated Wilderness? U.S. Department of Agriculture. Available online at: http://www.fs.usda.gov/Internet/FSE_DOCUMENTS/fsbdev3_000250.pdf. Accessed December 2016.
- Forest Service. 2016j. 2001 Roadless Rule. U.S. Department of Agriculture. Available online at: http://www.fs.usda.gov/roadmain/roadless/2001roadlessrule. Accessed December 2016.
- Forest Service. 2016k. George Washington & Jefferson National Forests, About Us. U.S. Department of Agriculture. Available online at: http://www.fs.usda.gov/main/gwj/learning. Accessed December 2016.
- Forest Service. 2017a. Letter to FERC regarding Forest Service Comment on the draft Environmental Impact Statement OEP/DG2E/Gas 4 Atlantic Coast Pipeline, LLC. Docket Nos. CP15-554-000 and CP15-554-001. U.S. Department of Agriculture. April 6, 2017. Federal Ascension Number: 20170406-5532.
- Forest Service. 2017b. Alien Forest Pest Explorer: Alien Pest Range Maps. U.S. Department of Agriculture, Northern Research Station. Available online at: https://www.nrs.fs.fed.us/tools/afpe/ Accessed May 2017.
- Forest Service. 2017c. Pesticide-Use Risk Assessments. U.S. Department of Agriculture. Available online at: http://www.fs.fed.us/foresthealth/pesticide/risk.shtml. Accessed June 2017.
- Forest Service, National Park Service, and U.S. Army Corps of Engineers. 2002. AEP 765kV Transmission Line American Electric Power Transmission Line Construction: Jacksons Ferry, Virginia to Oceana, West Virginia. George Washington National Forest & Jefferson National Forest, U.S. Department of Agriculture. Supplemental Draft Environmental Impact Statement. April 2002.

- Foster, Steven R., MIA (Member, Appraisal Institute). 2016. A Study of Natural Gas Compressor Stations and Residential Property Values. Prepared by Foster, LPC Commercial Services, Inc., Boston, MA for Tennessee Pipeline Company LLC. January 5, 2016. Available online at: https://williamscom2014.files.wordpress.com/2016/08/ned_property_values.pdf. Accessed April 21, 2017.
- Frame, Christina. 2010. Burning and Bats: Fire's Effect on the Endangered Indiana Bat. U.S. Joint Fire Science Program Briefs. Paper 97.
- Francis, C.D., J. Paritsis, C.P. Ortega, and A. Cruz. 2011a. Landscape patterns of avian habitat use and nest success are affected by chronic gas well compressor noise. Landscape Ecol (2011) 26: 1269. doi: 10.1007/s10980-011-9690-z.
- Francis, C.D., C.P. Ortega, and A. Cruz. 2011b. Noise Pollution Filters Bird Communities Based on Vocal Frequency. November 9, 2011. Available online at: http://dx.doi.org/10.1371/journal.pone.0027052.
- Francis, C.D., N.J. Kleist, C.P. Ortega, A. Cruz. 2012. Noise pollution alters ecological services: enhanced pollination and disrupted seed dispersal. Proc. R. Soc. B 279, 2727-2735.
- Fraser Institute. 2012. What is Acid Rock Drainage? Available online at: http://www.miningfacts.org/Environment/What-is-acid-rock-drainage/. Assessed June 2017.
- Freedman, B., P. Duinker, H. Barclay, R. Morash, and U. Prager. 1982. Forest biomass and nutrient studies in central Nova Scotia. Maritime Forest Research Centre. Can. For. Serv. Dept. of the Environ. Inf. Rep. M-X-134.
- Friends of Wintergreen. 2016. The Pipeline Economic Impact. Available online at: http://www.friendsofwintergreen.com/the-pipeline/economic-impact/. Accessed December 2016.
- Fruits, E. 2008. Natural Gas Pipelines and Residential Property Values: Evidence from Clackamas and Washington Counties. Available online at: http://pstrust.org/docs/NGPipesPropertyValues.pdf. Accessed December 2016.
- Garten, C.T. Jr., Post, W.M.III., Hanson, P.J., and Cooper, L.W. 1999. Forest Soil carbon inventories and dynamics along an elevation gradient in the southern Appalachian mountains. Biogeochemistry 45:115-145.
- Gawler, S. 2008. Northeastern Terrestrial Wildlife Habitat Classification (NETHCS), The Northeast Habitat Classification and Mapping Project, a report to the Virginia Department of Game and Inland Fisheries on behalf of the Northeast Association of Fish and Wildlife Agencies and the National Fish and Wildlife Foundation. Available online at: http://rcngrants.org/content/northeastern-terrestrial-wildlife-habitat-classification. Accessed December 2016.
- GeoConcepts Engineering, Inc. (GeoConcepts). 2017. Karst Survey Report Revision 1, Atlantic Coast Pipeline, Augusta, Bath, and Highland Counties, VA, and Pocahontas and Randolph Counties, WV. February 21, 2017.
- Geosyntec Consultants, Inc (Geosyntec). 2016. Geohazard Analysis Program Phase 2 Report, Atlantic Coast Pipeline and Supply Header Project. August 2016.
- Geosyntec Consultants, Inc (Geosyntec). 2017. Geohazard Analysis Program Phase 2 Addendum Report, Atlantic Coast Pipeline and Supply Header Project. April 24, 2017.

- Godard, D.R., L. Peters, R. Evans, K. Wautier, P.A. Cott, B. Hanna, and V. Palace. 2008. Histopathological assessment of the sub-lethal effects of instantaneous pressure changes (IPC's) on rainbow trout (*Onchorhynchus mykiss*) early life stages following exposure to detonation under ice cover. Environmental Studies Research Funds Report No. 164, Winnipeg. 93 p.
- Goldstein, H. 2016. Telephone communication on January 7, 2016, between T. Brunner (ERM) and H. Goldstein (NOAA Office of Protected Resources).
- Gorresen, P.M. and M.R. Willig. 2004. Landscape responses of bats to habitat fragmentation in Atlantic Forest of Paraguay. Jour. Mammal. 85(4): 688-697.
- Goulson, D., E. Nicholls, C. Botias, and E.L. Rotheray. 2015. Bee declines driven by combined stress from parasites, pesticides, and lack of flowers. Science, 347(6229), 1255957.
- Governor's Marcellus Shale Advisory Commission. 2011. Report. Commonwealth of Pennsylvania. Office of Lieutenant Governor, Harrisburg, Pennsylvania. Available at:

 http://files.dep.state.pa.us/PublicParticipation/MarcellusShaleAdvisoryCommission/MarcellusShaleAdvisoryPortalFiles/MSAC_Final_Report.pdf. Accessed December 2016.
- Grand Caverns.com. 2016. Welcome to Grand Caverns, America's Oldest Show Cave. Available online at http://www.grandcaverns.com/v.php?pg=15. Accessed December 2016.
- Green, R.A. 2012. Implications of Observed Liquefaction During the 2011 Central Virginia Earthquake on Regional Paleoliquefaction Studies. Geological Society of America Abstracts with Programs, Vol. 44, p. 382.
- Green, R.A., Lasley, S., Carter, M.W., Munsey, J.W., Maurer, B.W., and Tuttle, M.P. 2015. Geotechnical aspects in the epicentral region of the 2011 Mw 5.8 Mineral, Virginia, earthquake. Geological Society of America Special Paper 509, p. 151-172.
- Griebner, Donald A. 2015. Impact on Property Values Surrounding Compressor Stations. Prepared for National Fuel Gas Supply Corporation, Williamsville, New York. October 1, 2015. http://natfuel.com/supply/northernaccess2016/docs/property%20value%20assessment%20Study%2011-6-15.pdf. Accessed on April 21, 2017.
- Habib, L., E.M. Bayne, and S. Boutin. 2006. Chronic industrial noise affects pairing success and age structure of ovenbirds *Seiurus aurocapilla*. Journal of Applied Ecology 44:1. Available online at http://dx.doi.org/10.1111/j.1365-2664.2006.01234.x. Accessed December 2016.
- Hack, J.T., and Goodlett, J.C. 1960. Geomorphology and forest ecology of a mountain Region in the central Appalachians: U. S. Geological Survey Professional Paper 347, 66 p. Plate 1. Available online at: http://pubs.er.usgs.gov/publication/pp347. Accessed December 2016.
- Haddad, N.M., L.A. Brudvig, J. Clobert, K.F. Davies, A. Gonzalez, R.D. Holt, T.E. Lovejoy, J.O. Sexton, M.P. Austin, C.D. Collins, W.M. Cook, E.I Damschen, R.M. Ewers, B.L. Foster, C.N. Jenkins, A.J. King, W.F. Laurance, D.J. Levey, C.R. Margules, B.A. Melbourne, A.O. Nicholls, J.L. Orrock, D.-X. Song, and J.R. Townshend. 2015. Habitat fragmentation and its lasting impacts on Earth's ecosystems. Science Advances, Vol. 1, no. 2. Available online at: http://advances.sciencemag.org/content/1/2/e1500052.full. Accessed May 2017.
- Hammarstrom, J.M., Brady, K., Cravotta III, C.A. 2004. Acid-rock drainage at Skytop, Centre County, Pennsylvania, 2004. USGS Open-File Report 2005-1148.

- Hansen, E. and F. Boettner. 2008. State of the Watershed: Elk Headwaters, West Virginia. Submitted to West Virginia Department of Environmental Protection. Downstream Strategies. Available online at:

 http://www.downstreamstrategies.com/documents/reports_publication/State_of_the_Watershed_Elk_headwaters_Oct2008.pdf. Accessed December 2016.
- Hansen, E., Mulvaney, D., and M. Betcher. 2013. Water Resource Reporting and Water Footprint from Marcellus Shale Development in West Virginia and Pennsylvania. Available online at: http://www.downstreamstrategies.com/documents/reports publication/marcellus wv pa.pdf. Accessed December 2016.
- Hansen, E., S.J. Zegre, and A. Hereford. 2011. Elk Headwaters Watershed Protection Plan. Prepared by Downstream Strategies, Morgantown, WV on behalf of Elk Headwaters Watershed Association, Slatyfork, WV. Submitted to West Virginia Department of Environmental Protection, Charleston WV. August 30, 2011. Available online at:

 http://www.dep.wv.gov/WWE/Programs/nonptsource/Documents/WBPs/ElkHeadwatersWPP.pdf. Accessed December 2016.
- Hansen, E., D. Mulvaney, and M. Betcher. 2013. Water Resource Reporting and Water Footprint from Marcellus Shale Development in West Virginia and Pennsylvania. Available online at: http://www.downstreamstrategies.com/documents/reports_publication/marcellus_wv_pa.pdf. Accessed December 2016.
- Hansen, J.L., Benson, E.D., and Daniel A. Hagen. 2006. Environmental Hazards and Residential Property Values: Evidence from a Major Pipeline Event. Land Economics, Vol. 82, No. 4 (November 2006), pp. 529-541.
- Harmon, P.J., D. Ford-Werntz, and W. Grafton. 2006. Checklist and Atlas of the Vascular Flora of West Virginia. West Virginia Division of Natural Resources, Wildlife Resources Section, Elkins, WV. 381 p.
- Harper, K.A., S.E. Macdonald, P.J. Burton, J. Chen, K.D. Brosofske, S.C. Saunders, E.S. Euskirchen, D. Roberts, M.S. Jaiteh, and P-A. Esseen. 2005. Edge Influence on Forest Structure and Composition in Fragmented Landscapes. Conservation Biology, Vol. 19, No. 3, pp. 768-782. Available online at: http://harvardforest.fas.harvard.edu/sites/harvardforest.fas.harvard.edu/files/publications/pdfs/Harper-ConservationBio_2005.pdf. Accessed May 2017.
- Hastings, M.C. and A.N. Popper. 2005. Effects of sound on fish. Prepared for the California Dept. of Transportation. Subconsultant to Jones & Stokes; California Department of Transportation Contract No. 43A0139, Task Order 1. January 28, 2005.
- Helfrich, L., Newcomb, T., Hallerman, E., and Stein, K. 2005. Candy Darter, *Etheostoma osburni* in EFish: The Virtual Aquarium. The Department of Fisheries and Wildlife Science, Virginia Polytechnic Institute and State University, Blacksburg, VA. Available online at: http://www.web1.cnre.vt.edu/efish/families/candydart.html. Accessed April 2017.
- Heller, M. 2015. Atlantic/DETI Email communication with Virginia Department of Mines, Minerals, and Energy. Communication on March 30, 2015.
- Henderson, L. E., and H.G. Broders. 2008. Movements and Resource Selection of the Northern Long-eared Myotis (*Myotis septentrionalis*) in a Forest-Agricultural Landscape. Journal of Mammalogy 89:952-963.
- Hendricks, D.W., R. James, L. Alverson, J. Timpone, M. Muller, N. Nelson, and J. Smelser. 2004. Notable roost for the Indiana bat (*Myotis sodalis*) in K. Vories and A. Harrington (eds.). Indiana Bat and Coal Mining:

- A Technical Interactive Forum. USDI Office of Surface Mining, Alton, IL and Coal Research Center, Carbondale, IL.
- Hoffman, R.L. 1949. Three new species of Diplopoda from Virginia. Proceedings of the Biological Society of Washington, Vol. 62, pp. 81-88. Available online at: http://www.biodiversitylibrary.org/page/35878793#page/96/mode/1up. Accessed December 2016.
- Homer, C.G., Dewitz, J.A., Yang, L., Jin, S., Danielson, P., Xian, G., Coulston, J., Herold, N.D., Wickham, J.D., and Megown, K. 2015. Completion of the 2011 National Land Cover Database for the conterminous United States-Representing a decade of land cover change information. Photogrammetric Engineering and Remote Sensing, v. 81, no. 5, p. 345-354. Available online at: http://www.mrlc.gov/nlcd11_leg.php. Accessed December 2016.
- Horizons Village. 2016. Spruce Creek Resort. Posted February 7, 2016. Available online at: https://horizonsvillage.org/blog/page/2/. Accessed December 2016.
- Horton, J. W., Jr. and Zullo, V. A., editors. 1991. The Geology of the Carolinas: Carolina Geological Society 50th Anniversary Volume. University of Tennessee Press Knoxville. 424 p.
- Horton, J.W., Jr., Chapman, M.C., and Green, R.A. 2015a. The 2011 Mineral, Virginia, earthquake, and its significance for seismic hazards in eastern North America Overview and synthesis. Geological Society of America Special Paper 509, p. 1-25.
- Horton, J. W., A.K. Shah, D. E., McNamara, S. L. Snyder, and A. M. Carter. 2015b. Aftershocks illuminate the 2011 Mineral, Virginia earthquake causative fault zone and nearby active faults, in The 2011 Mineral, Virginia, Earthquake, and Its Significance for Seismic Hazards in Eastern North America. The Geological Society of America Special Paper 509. Edited by J. W. Horton, Jr., M. C. Chapman, and R. A. Green. P. 253-272. Available online at: https://profile.usgs.gov/myscience/upload_folder/ci2014Dec0213292844121Horton-2015.2509_14.pdf. Accessed December 2016.
- Hospitals Center. 2014. Available online at http://www.hospitalscenter.com/county-hospitals.html. Accessed December 2016.
- Hotopp, K.P., T.A. Pearce, J.C., Nekola, J. Slapcinsky, D.C. Dourson, M. Winslow, G. Kimber, and B. Watson. 2013. Land Snails and Slugs of the Mid-Atlantic and Northeastern United States. Carnegie Museum of Natural History, Pittsburgh, PA, USA. Available online at: http://www.carnegiemnh.org/science/mollusks/index.html. Accessed December 2016.
- Hove, M. 1990. Distribution and life history of the endangered James spinymussel, *Pleurobema collina* (Bivalvia: Unionidae). M.S. Thesis. Virginia Polytechnic Institute and State University, Blacksburg, Virginia. 113 pp.
- Hove, M. and R. Neves. 1994. Life History of the Endangered James spinymussel *Pleurobema collina* (Conrad, 1837) (Mollusca: Unionidae). American Malacological Bulletin, Vol. 11(1): 29-40.
- Huisman, W.H.T. and K. Attenborough. 1991. Reverberation and attenuation in a pine forest. Journal of the Acoustical Society of America 90(5): 2664-2677.
- ICF International. 2015. The Economic Impacts of the Atlantic Coast Pipeline. ICF International, Fairfax, Virginia. February 9, 2015.

- Integra Realty Resources (IRR). 2016. Pipeline Impact to Property Value and Property Insurability. Available online at: http://www.ingaa.org/File.aspx?id=27480&v=cac46a26
- International Code Council. 2006. International Building Code. Accessed at: https://law.resource.org/pub/us/code/ibr/icc.ibc.2006.pdf. Accessed December 2016.
- Interstate Natural Gas Association of America. 2013. Building Interstate Natural Gas Transmission Pipelines: A Primer. Available online at http://www.ingaa.org/file.aspx?id=19618. Accessed December 2016.
- Interstate Natural Gas Association of America. 2016. Mitigation of Land Movement in Steep and Rugged Terrain for Pipeline Projects: Lessons Learned from Constructing Pipelines in West Virginia. The INGA Foundation, Inc. Final Report No. 2015-03. April 2016.
- Jacobson, R.B., McGeehin, J.P., Cron, E.D., Carr, C.E., Harper, J.M., and Howard, A.D. 1993. Landslides triggered by the storm of November 3-5, 1985, Wills Mountain Anticline, West Virginia and Virginia: in, Jacobson, R.B., editor, 1993, Geomorphic studies of the storm and flood of November 3-5, 1985, in the upper Potomac and Cheat River Basins in West Virginia and Virginia: U.S. Geological Survey Bulletin 1981, Chapter C, p. C1-C33.
- Jenkins, J.C., D. C. Chojnacky, L.S. Heath, and R.A. Birdsey. 2003. National-scale biomass estimators for United States tree species. Forest Science 49:12-35.
- Johnson, G. 2015. Phone Communication with North Carolina Department of Environment and Natural Resources. Communication on April 7, 2015.
- Jones, D.J., G.S. Kramer, D.N. Gideon, and R.J. Eiber. 1986. "An Analysis of Reportable Incidents for Natural Gas Transportation and Gathering Lines 1970 through June 1984." American Gas Association. NG-18 Report No. 158, Pipeline Research Committee of the American Gas Association.
- Jones, W.K. 1997. Karst Hydrology Atlas of West Virginia. 1997. Karst Waters Institute Special Publication 4. 11 p.
- Jordan, S.F., and S.H. Black. 2012. Effects of Forest Land Management on Terrestrial Mollusks: A Literature Review. The Xerces Society for Invertebrate Conservation, Portland, OR. Under an Agreement with the Interagency Special Status and Sensitive Species Program. USDA Forest Service, Region 6 and USDI Oregon/Washington Bureau of Land Management. Available on-line at:

 http://www.xerces.org/wp-content/uploads/2012/04/forest-land-management-and-mollusks.pdf. Accessed June 2017.
- Kaiser, K., D.G. Scofield, M. Alloush, R.M. Jones, S. Marczak, K. Martineau, M.A. Oliva, and P.M. Narins. 2011. When sounds collide: the effect of anthropogenic noise on a breeding assemblage of frogs in Belize, Central America. Behaviour Vol. 148, No. 2 (2011), pp. 215-232.
- Kempf, N. and O. Huppop. 1997. The Effects of Aircraft Noise on Wildlife; a Review and Comment. Vogel and Luftverkehr, Bd. 1/97: 58-70.
- Kentucky Bat Working Group. 2016. Gray Bat (*Myotis grisescens*). Available online at: http://biology.eku.edu/bats/graybat.htm. Accessed December 2016.
- Kentucky Department of Fish and Wildlife Resources (KDFWR). 2016. Virginia big-eared bat (*Corynorhinus townsendii virginianus*) species page. Available online at: http://fw.ky.gov/Wildlife/Pages/Virginia-Big-Eared-Bat.aspx. Accessed December 2016.

- Ker, M. 1980. Tree biomass equations for ten major species in Cumberland County, Nova Scotia. Maritime For. Res. Centre Inf. Rep. M-X-114.
- Kielisch, K. 2015. Study on the Impact of Natural Gas Transmission Pipelines. Forensic Appraisal Group, Ltd. Neenah, WI.
- King, L. 2016a. Email Communication with the West Virginia Department of Health and Human Resources, Bureau for Public Health. Communication on March 11, 2016.
- King, L. 2016b. Letter response from West Virginia Department of Health and Human Resources, Bureau for Public Health. Communication on March 11, 2016.
- Kochanek, K.D., S.L. Murphy, K.D., J. Xu, and B. Tejada-Vera. 2016. National Vital Statistics Reports, Volume 65, Number 4. U.S. Department of Health and Human Services, Centers for Disease Control and Prevention, National Center for Health Statistics, National Vital Statistics System. Available online at https://www.cdc.gov/nchs/data/nvsr/nvsr65/nvsr65_04.pdf. Accessed April 2017.
- Kochanov, W. 2015. Atlantic/DETI Email communication with Pennsylvania Department of Conservation and Natural Resources. Communication on March 26, 2015.
- Lai, C. 2011. "Necturus lewisi". Animal Diversity Web. Available online at: http://animaldiversity.org/accounts/Necturus_lewisi/. Accessed December 2016.
- Land and Water Conservation Fund (LWCF) State Assistance Program. 2008. Federal Financial Assistance Manual (Volume 69), October 1, 2008.
- Latham, R. S., Wooten, R. M., Cattanach, B. L., Merschat, C. E., and Bozdog, G. N. 2009. Rockslope stability analysis along the North Carolina section of the Blue Ridge Parkway: Using a geographic information system (GIS) to integrate site data and digital geologic maps. 43rd US rock mechanics symposium and 4th US-Canadian rock mechanics symposium (p. 12). American Rock Mechanics Association, 28 June–1 July 2009, 171.
- Lausen, C. 2009. Status of the Northern Myotis (*Myotis septentrionalis*) in Alberta: Update 2009. Alberta Sustainable Resource Development. Wildlife Status Report No. 3 (Update 2009). Edmonton, AB. 34 pp.
- LeGrand, H.E., J.A. Ratcliffe, and J.T. Finnegan. 2015. Natural Heritage Program List of the Rare Animal Species of North Carolina 2014. North Carolina Natural Heritage Program, Office of Land and Water Stewardship, North Carolina Department of Environmental and Natural Resources, Raleigh, NC. Revised May 14, 2015. Available online at:

 http://portal.ncdenr.org/c/document_library/get_file?uuid=537d88dd-5168-4374-aaba-a159785bbfbe&groupId=61587. Accessed December 2016.
- Lengagne, T. 2008. Traffic noise affects communication behavior in a breeding anuran, *Hyla arborea*. Biological Conservation 141(8):2023-2031. August 2008.
- Lewis, J.J. 2001. Conservation Assessment for Monongahela Cave Springtail (*Sinella agna*). USDA Forest Service, Eastern Region.
- Lotts, K. and T. Naberhaus, coordinators. 2016. Butterflies and Moths of North America. http://www.butterfliesandmoths.org/. Accessed December 2016.
- Martinez, J.J., J.R. Myers, T. J. Carlson, Z.D. Deng, J.S. Rohrer, K.A. Caviggia, and M.A. Weiland. 2011. Design and implementation of an underwater sound recording device. Sensors 11:8519-8535.

- Matthaei, C.D. and C.R. Townsend. 2000. Long-term effects of local disturbance history on mobile stream invertebrates. Oecologia 125:119-126.
- Maupin, M.A., and Barber, N.L. 2005. Estimated withdrawals from principal aquifers in the United States, 2000. U.S. Geological Survey Circular 1279, 46 p. Available online at: http://pubs.usgs.gov/circ/2005/1279/pdf/circ1279.pdf. Accessed December 2016.
- McDowell, R. 2015. Atlantic/DETI Email communication with West Virginia Geological and Economic Survey. Communication on March 23, 2015.
- Medlin, R.E., M.B. Connior, K.F. Gaines, and T.S. Rich. 2010. Responses of bats to forest fragmentation in the Mississippi River Alluvial Valley, Arkansas, USA. Diversity. 2: 1146-1157.
- Mid-Atlantic Panel on Aquatic Invasive Species. 2015. Mid-Atlantic Field Guide to Aquatic Invasive Species. Available online at:

 http://seagrant.psu.edu/sites/default/files/MAP%20AIS%20Aquatic%20Invasive%20Species%20Guide%20Proof_reduced.pdf. Accessed May 2017.
- Miles, P.D. 2016. Forest Inventory EVALIDator web-application Version 1.6.0.03. USDA, Forest Service, Northern Research Station. St. Paul, MN. Accessed at: http://apps.fs.fed.usda.gov/fia/datamart/Workbooks/WV.xlsm.
- Missouri Plants. 2007. Photographs and Descriptions of the flowering and non-flowering plants of Missouri, USA. Available online at: http://www.missouriplants.com/index.html. Accessed December 2016.
- Morgan, B.A., Iovine, G., Chirico, P., and Wieczorek, G.F. 1999. Inventory of debris flows and floods in the Lovingston and Horseshoe Mountain, VA, 7.5' quadrangles, from the August 19/20, 1969, storm in Nelson County, Virginia. USGS Open-File Report 99-518. Available online at: http://pubs.usgs.gov/of/1999/ofr-99-0518/ofr-99-0518.html. Accessed December 2016.
- Moulds, S., H. Milliken, J. Sidleck, and B. Winn. 2005. The Alliance for the Chesapeake Bay and the Virginia Department of Environmental Quality. Restoring Virginia's Wetlands: A Citizen's Toolkit. http://www.deq.virginia.gov/Portals/0/DEQ/Water/WetlandsStreams/restoringvawetlandstoolkit.pdf. Accessed December 2016.
- Munday, D.R., G.L. Ennis, D.G. Wright, D.C. Jeffries, E.R. McGreer, and J.S. Mathers. 1986. Development and evaluation of a model to predict effects of buried underwater blasting charges on fish populations in shallow water areas. Canada Technical Report of Fisheries and Aquatic Sciences. No. 1418, Vancouver, BC, Department of Fisheries and Oceans, Habitat Management Division.
- Nafstad, P., L.L. Haheim, B. Oftedal, F. Gram, I. Holme, I. Hjermann, and P. Leren. 2003. Lung cancer and air pollution: a 27 year follow up of 16,209 Norwegian men. Thorax Journal, 58: 1071-1076.
- National Aeronautics and Space Administration. 1996. Sustainable Development Indicator Group. Accessed April 20, 2016. http://www.hq.nasa.gov/iwgsdi/Intertidal_Estuarine.html. Accessed December 2016.
- National Audubon Society. 2016a. Important Bird Areas. Available online at: http://netapp.audubon.org/iba. Accessed December 2016.
- National Audubon Society. 2016b. Important_Bird_Areas_Polygon_Web (FeatureServer). Updated May 9, 2016. Available online at:

 http://www.arcgis.com/home/webmap/viewer.html?useExisting=1&layers=2e401b20392449918f6b6b

 Obb7f49074. Accessed May 2017.

- National Caves Association. 2016. All Showcaves. Available online at https://cavern.com/Directory/. Accessed December 2016.
- National Invasive Species Information Center. 2017a. Emerald Ash Borer. U.S. Department of Agriculture. National Agricultural Library. Available online at: https://www.invasivespeciesinfo.gov/animals/eab.shtml. Accessed May 2017.
- National Invasive Species Information Center. 2017b. Sirex Woodwasp. U.S. Department of Agriculture. National Agricultural Library. Available online at: Available at: https://www.invasivespeciesinfo.gov/animals/sirexwasp.shtml. Accessed May 2017.
- National Marine Fisheries Service. 2003. Final Amendment 1 to the Fishery Management Plan for Atlantic Tunas, Swordfish, and Sharks. National Oceanic and Atmospheric Administration. NOAA Fisheries Highly Migratory Species Management Division, Silver Spring, MD. Available online at:

 http://www.nmfs.noaa.gov/sfa/hms/documents/fmp/tss_am1/am1_tunswoshk_fmp_total.pdf. Accessed December 2016.
- National Marine Fisheries Service. 2010a. Anadromous Fisheries in North Carolina. National Oceanic and Atmospheric Administration. Available online at: https://www.fws.gov/nc-es/fish/anadromous.html. Accessed November 2016.
- National Marine Fisheries Service. 2010b. A Biological Assessment of Shortnose Sturgeon (*Acipenser brevirostrum*). Report to National Marine Fisheries Service, Northeast Regional Office. November 1, 2010. Available online at:

 http://www.nmfs.noaa.gov/pr/pdfs/species/shortnosesturgeon-biological-assessment2010.pdf.

 Accessed April 2017.
- National Marine Fisheries Service. 2014a. E-mail to Sara Throndson (NRG) from David O-Brien (NMFS Biologist Virginia Field Office) dated September 2014. National Oceanic and Atmospheric Administration.
- National Marine Fisheries Service. 2014b. Final Consolidated Atlantic Highly Migratory Species (AHMS) Fishery Management Plan and Amendments. NOAA Fisheries, Atlantic Highly Migratory Species Management Division. Available online at:

 http://www.fisheries.noaa.gov/sfa/hms/documents/fmp/index.html. Accessed December 2016.
- National Marine Fisheries Service. 2014c. Summary of Essential Fish Habitat (EFH) Designations for the 10x10 Square Coordinates: 37o 00.0 N, 76o 20.0 W, 36o 50.0 N, and 76o 30.0 W. National Oceanic and Atmospheric Administration. Available online at: http://www.greateratlantic.fisheries.noaa.gov/hcd/STATES4/virginia/yirginia/36507620.html. Accessed December 2016.
- National Marine Fisheries Service. 2015a. Call dated December 15, 2015, from T. Brunner (NRG) to D. O'Brien (NMFS). National Oceanic and Atmospheric Administration.
- National Marine Fisheries Service. 2015b. Atlantic sturgeon (*Acipenser oxyrinchus*) species page. National Oceanic and Atmospheric Administration. Available online at: http://www.fisheries.noaa.gov/pr/species/fish/atlantic-sturgeon.html. Accessed December 2016.
- National Marine Fisheries Service. 2015c. Bottlenose Dolphin (*Tursiops truncatus*). National Oceanic and Atmospheric Administration. Available online at: http://www.fisheries.noaa.gov/pr/species/mammals/dolphins/bottlenose-dolphin.html. Accessed December 2016.

- National Marine Fisheries Service. 2015d. Harbor Seal (*Phoca vitulina*). National Oceanic and Atmospheric Administration. Available online at: http://www.fisheries.noaa.gov/pr/species/mammals/seals/harbor-seal.html. Accessed December 2016.
- National Marine Fisheries Service. 2015e. Shortnose Sturgeon (*Acipenser brevirostrum*). National Oceanic and Atmospheric Administration Fisheries. Available online at: http://www.fisheries.noaa.gov/pr/species/fish/shortnose-sturgeon.html. Accessed April 2017.
- National Marine Fisheries Service. 2016a. What is Essential Fish Habitat? National Oceanic and Atmospheric Administration. Available online at: http://www.habitat.noaa.gov/protection/efh/. Accessed December 2016.
- National Marine Fisheries Service. 2016b. Consultations to Protect Essential Fish Habitat. National Oceanic and Atmospheric Administration, Habitat Conservation. Available online at: http://www.habitat.noaa.gov/protection/efh/consultations.html. Accessed December 2016.
- National Marine Fisheries Service. 2016c. Common Bottlenose Dolphin (*Tursiops truncatus truncatus*):

 Northern North Carolina Estuarine System Stock. May 2016. National Oceanic and Atmospheric Administration. Available online at:

 http://www.fisheries.noaa.gov/pr/sars/pdf/stocks/atlantic/2015/f2015_bodonnces.pdf. Accessed December 2016.
- National Marine Fisheries Service. 2016d. Common Bottlenose Dolphin (*Tursiops truncatus truncatus*): Western North Atlantic Southern Migratory Coastal Stock. May 2016. National Oceanic and Atmospheric Administration. Available online at: http://www.fisheries.noaa.gov/pr/sars/pdf/stocks/atlantic/2015/f2015_bodosmig.pdf. Accessed December 2016.
- National Marine Fisheries Service. 2016e. Harbor Seal (*Phoca vitulina concolor*): Western North Atlantic Stock. May 2016. National Oceanic and Atmospheric Administration. Available online at: http://www.nmfs.noaa.gov/pr/sars/pdf/stocks/atlantic/2015/f2015 harborseal.pdf. Accessed December 2016.
- National Marine Fisheries Service. 2016f. Call to Tracy Brunner (NRG) from Howard Goldstein (NOAA Fisheries Office of Protected Resources) dated January 7, 2016. National Oceanic and Atmospheric Administration.
- National Marine Fisheries Service. 2016g. Email to Tracy Brunner (NRG) from Jordan Carduner (NOAA Fisheries Office of Protected Resources) dated July 1, 2016. National Oceanic and Atmospheric Administration.
- National Marine Fisheries Service. 2017a. Meeting notes dated March 1, between Atlantic Coast Pipeline (T. Brunner) and National Oceanic and Atmospheric Administration, Southeast Region (A. Herndon, S. Bolden, F. Rohde).
- National Marine Fisheries Service, 2017b. Email dated April 26 from National Oceanic and Atmospheric Administration, Southeast Region (A. Herndon) to Merjent (L. TeWinkel).
- National Oceanic and Atmospheric Administration. 1978. National Ocean Survey (NOS) National Geodetic Survey (NOS) 1 Geodetic Benchmarks. Accessed July 2016. U.S. Department of Commerce. Available online: http://www.ngs.noaa.gov/PUBS_LIB/GeodeticBMs/#figure13. Accessed December 2016.

- National Oceanic and Atmospheric Administration. 2012. State Coastal Boundaries, February 9, 2012. U.S. Department of Commerce. Available online at https://coast.noaa.gov/czm/media/StateCZBoundaries.pdf. Accessed December 2016.
- National Oceanic and Atmospheric Administration. 2013a. Regional Climate Trends and Scenarios for the U.S. National Climate Assessment, Part 3. Climate of the Midwest U.S. NOAA Technical Report NESDIS 142-3. U.S. Department of Commerce. Available at:

 https://scenarios.globalchange.gov/sites/default/files/NOAA NESDIS Tech Report 142-3-Climate_of_the_Midwest_U.S_0.pdf. Accessed December 2016.
- National Oceanic and Atmospheric Administration. 2013b. Regional Climate Trends and Scenarios for the U.S. National Climate Assessment, Part 2. Climate of the Southeast U.S. NOAA Technical Report NESDIS 142-2. U.S. Department of Commerce. Available at:

 https://www.sercc.com/NOAA_NESDIS_Tech_Report_Climate_of_the_Southeast_U.S.pdf. Accessed December 2016.
- National Park Service. 1981. Comprehensive Plan for the Protection, Management, Development and Use of the Appalachian National Scenic Trail. September 1981; abridged version 1987.
- National Park Service. 2008. Appalachian National Scenic Trail Resource Management Plan. September 2008.
- National Park Service. 2011. Nationwide Rivers Inventory. Available online at: https://www.nps.gov/ncrc/programs/rtca/nri/index.html. Accessed December 2016.
- National Park Service. 2012. Application Procedure for Right-of-Way Permits. Blue Ridge Parkway. Revised September 4, 2012. U.S. Department of the Interior. Available online at: https://www.nps.gov/blri/planyourvisit/upload/Application-procedure-for-ROWs-new-fees-with-SF-299-and-BLRI-Veg-Man-Plan.pdf. Accessed December 2016.
- National Park Service. 2013. Blue Ridge Parkway Virginia and North Carolina Final General Management Plan / Environmental Impact Statement. January 2013. Available online at: https://parkplanning.nps.gov/document.cfm?parkID=355&projectID=10419&documentID=51305. Accessed December 2016.
- National Park Service. 2016a. National Wild and Scenic Rivers Program. Available online at https://www.nps.gov/orgs/1912/index.htm. Accessed December 2016.
- National Park Service. 2016b. McDowell. Available online at https://www.nps.gov/abpp/shenandoah/svs3-2.html. Accessed December 2016.
- National Park Service. 2016c. Cumberland Church. Available online at https://www.nps.gov/abpp/battles/va094.htm. Accessed December 2016.
- National Park Service. 2016d. Sailor's Creek. Available online at https://www.nps.gov/abpp/battles/va093.htm. Accessed December 2016.
- National Park Service. 2016e. Averasborough. Available online at https://www.nps.gov/abpp/battles/nc019.htm. Accessed December 2016.
- National Park Service. 2016f. Suffolk. Available online at https://www.nps.gov/abpp/battles/va031.htm. Accessed December 2016.
- National Park Service. 2016g. Appalachian National Scenic Trail. Available online at https://www.nps.gov/appa/index.htm. Accessed December 2016.

- National Park Service. 2016h. Appalachian National Scenic Trail, 2015 Business Plan. Available online at https://www.nps.gov/appa/getinvolved/upload/APPA 2015 Business Plan page version.pdf. Accessed October 2015 to December 2016.
- National Park Service. 2016i. Frequently Asked Questions. Available online at https://www.nps.gov/aboutus/faqs.htm. Accessed October 2015 to December 2016.
- National Park Service. 2016j. Blue Ridge Parkway, Plan Your Visit. Available online at https://www.nps.gov/blri/planyourvisit/index.htm. Accessed December 2016.
- National Park Service. 2016k. Blue Ridge Parkway, Learn About the Park. Available online at https://www.nps.gov/blri/learn/index.htm. Accessed December 2016.
- National Speleological Society. 2016. A Guide to Responsible Caving. Available online at: http://caves.org/brochure/Guide_to_Resp_Caving_2016.pdf. Accessed December 2016.
- National Weather Service. 2016. 2015 Flash Flood/River Fatalities; Lightning Fatalities; and Tornado Fatalities. National Oceanic and Atmospheric Administration. Available at: http://www.nws.noaa.gov/om/hazstats.shtml. Accessed December 2016.
- National Wild and Scenic River System. 2016. About the WSR Act. Available online at https://www.rivers.gov/wsr-act.php. Accessed December 2016.
- Natural Resources Conservation Service. 2010. Conservation Practice Standard Code 527, Karst Sinkhole Treatment. Available online at:

 https://view.officeapps.live.com/op/view.aspx?src=https%3A%2F%2Fwww.nrcs.usda.gov%2FInternet%2FFSE_DOCUMENTS%2Fnrcs143_026190.docx. Accessed December 2016.
- Natural Resources Conservation Service. 2016a. National soil survey handbook, title 430-VI. U.S. Department of Agriculture. http://www.nrcs.usda.gov/wps/portal/nrcs/detail/soils/ref/?cid=nrcs142p2_054242. Accessed December 2016.
- Natural Resources Conservation Service. 2016b. Technical Soil Services Handbook. U.S. Department of Agriculture. Available online: https://www.nrcs.usda.gov/wps/portal/nrcs/detail/soils/ref/?cid=nrcs142p2_053399. Accessed December 2016.
- Natural Resources Conservation Service. 2016c. Easements. U.S. Department of Agriculture. Available online at http://www.nrcs.usda.gov/wps/portal/nrcs/main/national/programs/easements. Accessed December 2016.
- Nature Conservancy. 2001. Central Appalachian Forest Ecoregional Plan. Report Appendices: CAP Occurrences (table) February 2001. Available online at:

 https://www.conservationgateway.org/ConservationByGeography/NorthAmerica/UnitedStates/edc/reportsdata/terrestrial/ecoregional/cap/Pages/default.aspx. Accessed December 2016.
- Nature Conservancy. 2015. Terrestrial Habitat Map for the Northeast U.S. and Atlantic Canada. Eastern Conservation Science. Available online at http://northatlanticlcc.org/spatial-data/terrestrial/terrestrial-habitat-map-for-the-northeast-us-and-atlantic-canada. Accessed December 2016.
- NatureServe. 2014. U.S. National Map Conterminous United States. Version 3.0. Available online at http://www.natureserve.org/conservation-tools/terrestrial-ecological-systems-united-states. Accessed December 2016.

- NatureServe. 2015. NatureServe Explorer: An online encyclopedia of life [web application]. Version 7.1. NatureServe, Arlington, Virginia. Available online at: http://explorer.natureserve.org. Accessed September 2016.
- NatureServe. 2017. NatureServe Explorer: An online encyclopedia of life [web application]. Version 7.1. NatureServe, Arlington, Virginia. Available online at: http://explorer.natureserve.org. Accessed May 2017.
- Nelson County Department of Planning and Zoning. 2016. Summary of Application(s) dated January 5. Available online at https://horizonsvillage.files.wordpress.com/2016/02/spruce-creek-resort-roads-info.pdf. Accessed December 2016.
- Newcombe, C.P., and J.O.T. Jensen. 1996. Channel Suspended Sediment and Fisheries: A Synthesis for Quantitative Assessment of Risk and Impact. North American Journal of Fisheries Management 16(4):693–727.
- North American Bird Conservation Initiative. 2013. Bird Conservation Region Map. Available online at: http://iwjv.org/sites/default/files/nabci_map.pdf. Accessed December 2016.
- North Carolina Department of Agriculture and Consumer Services. 2016. Frequently Asked Legal Questions Regarding CREP Conservation Easements. Available online at http://www.ncagr.gov/SWC/easementprograms/CREP/documents/CREPLegalFAQs.pdf. Accessed December 2016.
- North Carolina Department of Environmental Quality. 2014a. NC OneMap Geospatial Portal. Available online at: http://data.nconemap.com/geoportal/catalog/main/home.page. Accessed December 2016.
- North Carolina Department of Environmental Quality. 2014b. Division of Waste Management Map. Available online at: http://portal.ncdenr.org/web/wm/gis/maps/dwmmap. Accessed December 2016.
- North Carolina Department of Environmental Quality. 2014c. Underground Storage Tank Program Databases. Available online at: http://portal.ncdenr.org/web/wm/ust/database. Accessed December 2016.
- North Carolina Department of Environmental Quality. 2014d. Natural Heritage Program List of the Rare Animal Species of North Carolina. Compiled by H.E. LeGrand, Jr., J. A. Ratcliffe, and J.T. Finnegan. Revised May 14, 2015. North Carolina Natural Heritage Program, Office of Land and Water Stewardship. Available online at: http://dncr-nhp.s3.amazonaws.com/s3fs-public/documents/files/2014-NHP-List-of-Rare-Animals-of-NC.pdf. Accessed December 2016.
- North Carolina Department of Environmental Quality. 2014e. Natural Heritage Program List of the Rare Plants of North Carolina. Eds. Robinson, L.G. and J. Finnegan. Revised October 29, 2014. North Carolina Natural Heritage Program, Office of Land and Water Stewardship. Available online at: http://dncr-nhp.s3.amazonaws.com/s3fs-public/documents/files/2014-NHP-List-of-Rare-Plants-of-NC-revised-29-Oct-2014.pdf. Accessed December 2016.
- North Carolina Department of Environmental Quality. 2015. Public Water Supply Water Sources, including Ground Water and Surface Water Sources (GIS data). July 2015. Division of Water Resources, Public Water Supply Section, Raleigh, North Carolina. Available online at:

 http://data.nconemap.com/geoportal/catalog/search/resource/details.page?uuid=%7B6D1FD333-DDC0-48B8-8B35-9FF4620276EB%7D. Accessed December 2016.
- North Carolina Department of Environmental Quality. 2016a. Mitigation Services. Available online at http://deq.nc.gov/about/divisions/mitigation-services. Accessed December 2016.

- North Carolina Department of Environmental Quality. 2016b. Land and Water Stewardship; Wetland Habitat. Available online at: http://portal.ncdenr.org/web/cpca/wetlands. Accessed December 2016.
- North Carolina Department of Health and Human Services. 2015. Hospitals by County. Available Online at http://www.ncdhhs.gov/dhsr/data/hllistco.pdf. Accessed December 2016.
- North Carolina Department of Transportation. 2014. County Area AADT Maps by Year. Available online at http://www.ncdot.gov/travel/statemapping/trafficvolumemaps/. Accessed December 2016.
- North Carolina Department of Transportation. 2016. NC Scenic Byways. Available online at https://www.ncdot.gov/download/travel/scenic_byways.pdf. Accessed December 2016.
- North Carolina Geological Survey. 1985. Geologic Map of North Carolina: North Carolina Geological Survey. Scale 1:500.000.
- North Carolina Geological Survey. 1998. Fossil Collecting in North Carolina. Bulletin 89. Raleigh, North Carolina.
- North Carolina Historic Sites. 2016. Bentonville Battlefield. Available online at http://www.nchistoricsites.org/bentonvi/. Accessed December 2016.
- North Carolina Natural Heritage Program. 2015. Summary of the North Carolina Natural Heritage Program Methods for Rating Natural Areas January 2015. Available online at: http://portal.ncdenr.org/c/document_library/get_file?uuid=34e07911-ef52-4836-b21c-be94f99186c1&groupId=61587. Accessed December 2016.
- North Carolina Sedimentation Control Commission, North Carolina Department of Environment and Natural Resources, and North Carolina Agricultural Extension Service. 2013. Erosion and Sediment Control Planning and Design Manual. May 2013. Available on-line at:

 https://deq.nc.gov/about/divisions/energy-mineral-land-permit-guidance/erosion-sediment-control-planning-design-manual. Accessed April 2017.
- North Carolina State University. 2016. Going Native; Habitat Loss. Available online at: https://www.ncsu.edu/goingnative/whygo/habloss.html. Accessed December 2016.
- North Carolina Wildlife Resources Commission. 2014. Letter to Natural Resources Group Regarding Scoping comments for Atlantic Coast Pipeline Project from Northampton County through Robeson County. November 21, 2014.
- North Carolina Wildlife Resources Commission. 2015a. North Carolina State Wildlife Action Plan. Available online at: http://www.ncwildlife.org/plan#6718619-2015-document-downloads. Accessed May 2017.
- North Carolina Wildlife Resources Commission. 2015b. Letter to Natural Resources Group Regarding Comments for Species' Surveys for the Atlantic Coast Pipeline project from Northampton County through Robeson County, North Carolina. April 10, 2015.
- North Carolina Wildlife Resources Commission. 2016a. North Carolina Species Database. Available online at: http://www.ncwildlife.org/Learning/Species. Accessed December 2016.
- North Carolina Wildlife Resources Commission. 2016b. North Carolina Wildlife Profiles: Carolina madtom. Available online at: http://www.ncwildlife.org/Portals/0/CarolinaMadtom.pdf. Accessed December 2016.

- North Carolina Wildlife Resources Commission. 2016c. Fishing in North Carolina. Available online at http://www.ncwildlife.org/Fishing/SeasonsLimits.aspx. Accessed December 2016.
- North Carolina Wildlife Resources Commission. 2016d. Hunting in North Carolina. Available online at: http://www.ncwildlife.org/Hunting.aspx. Accessed December 2016.
- Oak, S.W., C.M. Huber, and R.M. Sheffield. 1986. Incidence and Impact of Oak Decline in Western Virginia, 1986. USDA Forest Service, Southeastern Forest Experiment Station Resource Bulletin SE-1 23. Available online at: https://www.srs.fs.usda.gov/pubs/rb/rb_se123.pdf. Accessed April 2017.
- Obermeier, S.F. and McNulty, W.E. 1998. Paleoliquefaction Evidence for Seismic Quiescence in Central Virginia During Late and Middle Holocene Time. Eos Transactions of the American Geophysical Union 79 (17):S342.
- Occupational Safety and Health Administration. 1999. OSHA Technical Manual Noise. Directive Number 13-03 (TED 01). Effective Date August 15, 2013. Available online at: https://www.osha.gov/dts/osta/otm/new_noise/index.html. Accessed December 2016.
- Olcott, S. 2011. Final Report for the West Virginia Dragonfly and Damselfly Atlas. WVDNR, Wildlife Resources Section. Available online at: http://www.wvdnr.gov/Publications/PDFFiles/OdenateAtlasReportweb.pdf. Accessed December 2016.
- Onlyinyourstate.com. 2016a. 12 Places in West Virginia That'll Make You Wish You Lived Underground. Available online at http://www.onlyinyourstate.com/west-virginia/wv-underground/. Accessed December 2016.
- Onlyinyourstate.com. 2016b. 6 Caves in North Carolina That Are Like Entering Another World. Available online at http://www.onlyinyourstate.com/north-carolina/6-caves-in-nc/. Accessed December 2016.
- Orndorff, Z.W. and W.L. Daniels. 2004. Evaluation of acid-producing sulfidic materials in Virginia highway corridors. Environmental Geology 46:209-216.
- O'Rourke, T.D. and M.C. Palmer. 1994. The Northbridge, California Earthquake of January 17, 1994: Performance of Gas Transmission Pipelines. National Center for Earthquake Engineering Research. Technical Report NCEER-94-0011. Buffalo, New York.
- O'Rourke, T.D. and M.C. Palmer. 1996. Earthquake Performance of Gas Transmission Pipelines. Earthquake Spectra, Vol. 12, No. 3, 493-527.
- Orrock, J.L., and J.F. Pagels. 2003. Tree communities, microhabitat characteristics, and small mammals associated with the endangered rock vole, *Microtus chrotorrhinus*, in Virginia. Southeastern Naturalist 2(4): 547-558.
- Osmond, D.L., D.E. Line, J.A. Gale, R.W. Gannon, C.B. Knott, K.A. Bartenhagen, M.H. Turner, S.W. Coffey, J. Spooner, J. Wells, J.C. Walker, L.L. Hargrove, M.A. Foster, P.D. Robillard, and D.W. Lehning. 1995. WATERSHEDSS: Water, Soil and Hydro-Environmental Decision Support System: Major Causes of Wetland Loss and Degradation. Available online at: http://www.water.ncsu.edu/watershedss/info/wetlands/wetloss.html. Accessed December 2016.
- Page, L.M. and B.M. Burr. 1991. A field guide to freshwater fishes of North America north of Mexico. Houghton Mifflin Company, Boston. 432 p. In: R. and D. Pauly (Eds). 2016. FishBase. Available online at: www.fishbase.org. Accessed June 2016.

- Paucer, J. 2015. Phone Communication with West Virginia Department of Environmental Protection, Division of Water and Waste Management. Communication on March 10, 2015.
- Paul, E.A. and J.A. Van Veel. 1978. The use of tracers to determine the dynamic nature of organic matter. Department of Soil Science, University of Saskatchewan, Saskatoon, Canada S7N OWO.
- Pauley, T.K. 2004. Salamanders of West Virginia. WVDNR, Wildlife Resources Section, Elkins, WV. Available online at: http://www.wvdnr.gov/Publications/PDFFiles/salamanderbrochure.pdf. Accessed on August 2016.
- Pennsylvania Department of Conservation and Natural Resources. 2015. PaGWIS Download. May 2015. Available online at: http://www.dcnr.state.pa.us/topogeo/groundwater/pagwis/downloads/index.htm. Accessed December 2016.
- Pennsylvania Department of Environmental Protection. 2010. Technical Guide to Mine Subsidence. Available online at: http://www.dep.state.pa.us/msi/technicalguidetoms.html. Accessed December 2016.
- Pennsylvania Department of Environmental Protection. 2012. Erosion and Sediment Pollution Control Program Manual, Final. Technical Guidance Number 363-2134-008. March 2012. Bureau of Waterways Engineering and Wetlands, Division of Wetlands, Encroachment and Training. Available on-line at: http://www.elibrary.dep.state.pa.us/dsweb/Get/Document-88925/363-2134-008.pdf. Accessed April 2017.
- Pennsylvania Department of Environmental Protection. 2013. Streams Chapter 93 Designated Use. August 2013. GIS layer available online at: http://www.pacode.com/secure/data/025/chapter93/s93.9.html. Accessed December 2016.
- Pennsylvania Department of Environmental Protection. 2014. Municipal Waste Landfills and Resource Recovery Facilities. Available online at:

 http://www.dep.pa.gov/Business/Land/Waste/SolidWaste/MunicipalWaste/MunicipalWaste/Permitting/Pages/MW-Landfills-and-Resource-Recovery-Facilities.aspx. Accessed December 2016.
- Pennsylvania Department of Environmental Protection. 2015a. Pennsylvania Mining History. Available online: http://www.dep.state.pa.us/msi/mininghistory.html. Accessed December 2016.
- Pennsylvania Department of Environmental Protection. 2015b. Integrated List Non Attaining GIS layer. Available online at: http://www.pasda.psu.edu/uci/DataSummary.aspx?dataset=888. Accessed December 2016.
- Pennsylvania Department of Environmental Protection. 2016a. Surface Water Withdrawal Data. Available online at: http://www.depgis.state.pa.us/wave/. Accessed November 2016.
- Pennsylvania Department of Environmental Protection. 2016b. Technologically Enhanced Naturally Occurring Radioactive Materials (TENORM) Study Report. Prepared by Perma-Fix Environmental Services, Inc. http://www.elibrary.dep.state.pa.us/dsweb/Get/Document-112658/Pennsylvania%20Department%20of%20Environmental%20Protection%20TENORM%20Study%20Report%20Rev%201.pdf. Accessed December 2016.
- Pennsylvania Department of Health. 1999. Directory of Pennsylvania Hospitals and Ambulatory Surgery Centers. Available online at http://www.health.state.pa.us/pdf/hpa/stats/hospdir98/hospdir98.pdf. Accessed December 2016.

- Pennsylvania Department of Transportation. 2016. 2014 Traffic Volume Map (Westmoreland and Greene Counties). Published January 2016. Bureau of Planning and Research, Transportation Planning Division. Available online at http://www.penndot.gov/ProjectAndPrograms/Planning/Maps/Pages/Traffic-Volume.aspx. Accessed December 2016.
- Pennsylvania Geologic Survey. 2005. Geologic Units Containing Potentially Significant Acid-Producing Sulfide Minerals. Open-File Report OFMI 05–01.1.
- Pennsylvania Natural Heritage Program. 2008. Frosted Elfin (*Callophyrs irus*). Available online at: http://www.naturalheritage.state.pa.us/ccvi/frosted%20elfin.pdf. Accessed April 2017.
- Pennsylvania State University. 2016. Water: Science and Society. Potential Energy and Hydraulic Head. Available online at: https://www.e-education.psu.edu/earth111/node/931. Accessed June 2017.
- Pereira, L.A. and R.L. Hoffman. 1993. The American Species of Escaryus, a genus of holarctic centipeds (Geophilomorpha: Schendylidae). Jeffersoniana 3:1-72.
- Perry, Roger. 2011. A Review of Fire Effects on Bats and Bat Habitat in the Eastern Oak Region. Proceedings of the 4th Fire in Eastern Oak Forests Conference; 2011 May 17-19; Springfield, Missouri. Gen. Tech. Rep. NRS-P-102. Newtown Square, PA: U.S. Department of Agriculture, Forest Service, Northern Research Station. p. 170.
- Petersen, M.D., Moschetti, M.P., Powers, P.M., Mueller, C.S., Haller, K.M., Frankel, A.D., Zeng, Yuehua, Rezaeian, Sanaz, Harmsen, S.C., Boyd, O.S., Field, E.H., Chen, Rui, Luco, Nicolas, Wheeler, R.L., Williams, R.A., Olsen, A.H., and Rukstales, K.S. 2015. Seismic-hazard maps for the Conterminous United States, 2015: U.S. Geological Survey Scientific Investigations Map 3325, 6 sheets, scale 1: 7,000,000. Available online at: http://pubs.usgs.gov/sim/3325/. Accessed December 2016.
- Petersen, M.D., Mueller, C.S., Moschetti, M.P., Hoover, S.M., Llenos, A.L., Ellsworth, W.L., Michael, A.J., Rubinstein, J.L., McGarr, A.F., and Rukstales, K.S. 2016. 2016 One-year seismic hazard forecast for the Central and Eastern United States from induced and natural earthquakes: U.S. Geological Survey Open-File Report 2016-1035, 52 p. Available online at: https://pubs.er.usgs.gov/publication/ofr20161035. Accessed December 2016.
- PGP Valuation, Inc. 2008. Updated Market Analysis The Impact of Natural Gas Pipelines on Property Values. February 21, 2008. Available online at:

 http://pstrust.org/docs/Pipeline_Impact_on_Property_Values.pdf. Accessed December 2016.
- Phillips, S., S. Wang, and C. Bottorff. 2016. Economic Costs of the Atlantic Coast Pipeline: Effects on Property Value, Ecosystem Services, and Economic Development in Western and Central Virginia. Available online at: http://www.abralliance.org/wp-content/uploads/2016/02/Economic Costs Of The Atlantic Coast Pipeline-KeyLogic 2-16-16.pdf. Accessed December 2016.
- Pipeline and Hazardous Materials Safety Administration. 2015a. Pipeline Incident 20 Year Trends. Available online at: http://www.phmsa.dot.gov/pipeline/library/data-stats/pipelineincidenttrends. Accessed August 2015.
- Pipeline and Hazardous Materials Safety Administration. 2015b. State Pipeline Performance Metrics. Available online at: http://www.phmsa.dot.gov/pipeline/library/data-stats/state-pipeline-performance-metrics. Accessed August 2015.

- Pipeline and Hazardous Materials Safety Administration. 2016. Pipeline Incident 20 Year Trends. Available online at: http://www.phmsa.dot.gov/pipeline/library/data-stats/pipelineincidenttrends. Accessed April 2017.
- Pipeline Research Council International. 2004. Guidelines for the Seismic Design and Assessment of Natural Gas and Liquid Hydrocarbon Pipelines. Prepared by D. G. Honegger and D. J. Nyman.
- Plath, O.E. 1922. Notes on the nesting habits of several North American bumblebees. Pysche 29 (5-6):189-202.
- Radbruch-Hall, D.H., R.B. Colton, W.E. Davies, Ivo Lucchitta, B.A. Skipp, and D.J. Varnes. 1982. Landslide Overview Map of the Conterminous United States. Geological Survey Professional Paper 1183. Available online at: http://pubs.usgs.gov/pp/p1183/pp1183.html. Accessed December 2016.
- Reeve, S., S. Marshall, and R. Jacoby. 2016. Mountain Valley Pipeline Project, Phase I Archaeological Investigation in Jefferson National Forest, Monroe County. West Virginia, and Giles and Montgomery Counties, Virginia. Tetra Tech, Inc., Morris Plains, NJ. May 2016.
- Reid, S.M., and P.G. Anderson. 1999. Effects of Sediment Released During Open-cut Pipeline Water Crossings. Canadian Water Resources Journal 24:23-39.
- Reisch, C. 2015. Phone Communication with Pennsylvania Department Environmental Protection, Bureau of Safe Drinking Water. Communication on March 3, 2015.
- Richerson, M. and A. Benson. 2017. *Rapana venosa*. USGS Nonindigenous Aquatic Species Database, Gainesville, FL. Available online at: https://nas.er.usgs.gov/queries/FactSheet.aspx?speciesID=1018 Revision Date: 2/25/2015. Accessed May 2017.
- Roanoke River Partners. 2016a. Go Wild! Roanoke River Paddle Trail. Available online at http://www.roanokeriverpartners.org/pdfs/GoWild.pdf. Accessed December 2016.
- Roanoke River Partners. 2016b. About RRP. Available online at http://www.roanokeriverpartners.org/about-rrp.aspx. Accessed May to December 2016.
- Robbins, C.S., D.K. Dawson, B.A. Dowell. 1989. Habitat area requirements of breeding forest birds of the middle Atlantic states. Wildlife Monographs 103:1-34.
- Roble, S.M., G.N Woodie, and M.D. Kinsler. 2007. Discovery of a Population of Scarlet Kingsnakes (*Lampropeltis triangulum elapsoides*) in the Virginia Piedmont. Catesbeiana 27: 84-94 (2007).
- Roble, S.M. 2016. Natural Heritage Resources of Virginia: Animals. VDCR-DNR, Richmond, VA. Natural Heritage Technical Report 16-07. February 2016. Available online at: http://www.dcr.virginia.gov/natural-heritage/document/anlist2016.pdf. Accessed December 2016.
- Rockfish Valley Foundation. 2016a. Rockfish Valley Trails. Available online at http://www.rockfishvalley.org/blog/rockfish-valley-trails/. Accessed December 2016.
- Rockfish Valley Foundation. 2016b. Press Release dated June 7, 2016. Available online at http://www.rockfishvalley.org/blog/wp-content/uploads/PRESSRELEASE_RVF_FERC_CommentsJune8.pdf. Accessed December 2016.
- Rockfish Valley Investments. 2016. Comments on Environmental Issues and Impact of Spruce Creek Resort and Market Related to Horizons Village 2 Route Adjustment, Nelson County, VA. June 2, 2016.
- Rockfish Valley Investments. 2017. Letter dated March 27 to N. Davis (FERC). See comment letter CO-102.

- Salmon, J.S. 2001. The Official Virginia Civil War Battlefield Guide. Stackpole Books.
- Sas, R.J. Jr. and Eaton, L.S., 2008, Quartzite terrains, geologic controls, and basin denudation by debris flows: their role in long-term landscape evolution in the central Appalachians. Landslides. Springer-Verlag. 5:97–106. Available online at: http://link.springer.com/article/10.1007%2Fs10346-007-0108-x. Accessed December 2016.
- Schafale, M.P. 2012. Guide to the Natural Communities of North Carolina: Fourth Approximation. North Carolina DENR, Natural Heritage Program (cited as 4th Approximation Guide). Available online at: http://cvs.bio.unc.edu/pubs/4thApproximationGuideFinalMarch2012.pdf. Accessed December 2016.
- Schaub, A., J. Ostwald, and B.M. Siemers. 2008. Foraging bats avoid noise. Journal of Experimental Biology 2008 211: 3174-318.
- Shaver, R. 2015. Phone Communication with West Virginia Department of Health and Human Services, Source Water Assessment and Wellhead Protection Program. Communication on March 11, 2015.
- Shear, W.A. 2011. Cave millipedes of the United States. X. New species and records of the genus Pseudotremia Cope. 2. Species from Virginia, USA (Diplopoda, Chordeumatida, Cleidogonidae). Zootaxa 3109: 1-38.
- Shenandoah Valley Battlefields. 2016. About the Area. Available online at http://www.shenandoahatwar.org/about-the-area/. Accessed December 2016.
- Silvis, A., W.M. Ford, and E.R. Britzke. 2015. Effects of Hierarchical Roost Removal on Northern Long-Eared Bat (*Myotis septentrionalis*) Maternity Colonies. M.L. Baker (ed.). PLoS One. 2015; 10(1): e0116356. Available online at: https://www.ncbi.nlm.nih.gov/pmc/articles/PMC4303276/. Accessed March 2017.
- Soil Survey Staff. 2016. Web Soil Survey. Natural Resources Conservation Service. U.S. Department of Agriculture. Available online at: http://websoilsurvey.sc.egov.usda.gov/App/HomePage.htm. Accessed December 2016.
- Soller, D.R., M.C. Reheis, C.P. Garrity, and D.R. Van Sistine. 2009. Map database for surficial materials in the conterminous United States: U.S. Geological Survey Data Series 425; scale 1:500,000. Available online: http://pubs.usgs.gov/ds/425/. Accessed December 2016.
- Soto, R. 2015. Email Communication with the Virginia Department of Health, Office of Drinking Water. Communication on March 24, 2015.
- Southwest Pennsylvania Environmental Health Project. 2015. Summary of Compressor Stations and Health Impacts. Dated February 24, 2015. Available online at:

 http://www.environmentalhealthproject.org/files/Summary%20Compressor-station-emissions-and-health-impacts-02.24.2015.pdf. Accessed April 26, 2017.
- Steil, J.C., C.R. Blinn, and R. Kolka. 2009. Foresters' Perceptions of Windthrow Dynamics in Northern Minnesota Riparian Management Zones. Northern Journal of Applied Forestry 26(2): 76-82.
- Stihler, C. 2014. West Virginia State Update. 2014 Annual Meeting. Northeast Bat Working Group.
- Strager, M. and A Maxwell. 2012. Forest Fragmentation of WV (2011). Natural Resource Analysis Center (NRAC), West Virginia University. Available online at: http://wvgis.wvu.edu/data/dataset.php?ID=453. Accessed May 2017.

- Taylor, K.B. 2015. Email communication with the North Carolina Geological Survey. Communication on July 24, 2015.
- The Staunton-Parkersburg Turnpike. 2016. Welcome to the Staunton-Parkersburg Turnpike. Available online at http://www.spturnpike.org/. Accessed December 2016.
- Thomas, H.R. and Turkle, K. 2013. Field survey and damage assessment of the Mineral, Virginia, earthquake of August 23, 2011: U.S. Geological Survey Open-File Report 2012-1198, 20 p. Available online: http://pubs.usgs.gov/of/2012/1198/of2012-1198.pdf. Accessed December 2016.
- Thorne, E.D. and C. Waggy. 2017. First Reported Observation of Food Provisioning to Offspring by an Eastern Spotted Skunk, a Small Carnivore. Northeastern Naturalist; Steuben 24.1. (2017): N1-N4.
- Tiner, R. June 1987. Mid-Atlantic Wetlands: a Disappearing Natural Treasure. U.S. Fish and Wildlife Service, Newton Corner, MA.
- Tourism Economics. 2015. The Economic Impact of Travel in Pennsylvania. Available online at http://www.visitpa.com/sites/default/master/files/pa-visitor-economic-impact-2013-final.pdf. Accessed December 2016.
- Townsend, J.F. 2016. Natural Heritage Resources of Virginia: Rare Plants. Natural Heritage Technical Report 16-18. VDCR-DNH, Richmond, VA. Unpublished Report. November 2016. 59 pages plus appendices. . Available online at: http://www.dcr.virginia.gov/natural-heritage/document/plantlist17.pdf. Accessed May 2017.
- Trombulak, S.C. and C.A. Frissell. 2000. Review of Ecological Effects of Roads on Terrestrial and Aquatic Communities. Conservation Biology 14(1): 18-30.
- Trumbore, S.E., O.A. Chadwicj, and R. Amundson. 1996. Rapid exchange between soil carbon and atmospheric carbon dioxide driven by temperature change. Science 272:393-396.
- U.S. Army Corps of Engineers. 1987 Wetland Delineation Manual, Technical Report Y-87-1. Waterways Experiment Station, Vicksburg Massachusetts.
- U.S. Army Corps of Engineers. 2015. Meeting notes dated December 11, between Atlantic Coast Pipeline (K. Beatty) and U.S. Army Corps of Engineers, Wilmington District (J. Manning).
- U.S. Army Corps of Engineers. 2016. About Easements. Available online at http://www.saw.usace.army.mil/Missions/Navigation/Easements.aspx. Accessed December 2016.
- U.S. Census Bureau. 2010. Census 2010 Summary File 1. Population, Housing Units, Area, and Density: 2010 County County Subdivision and Place (GCT-PH1). Retrieved from: http://factfinder2.census.gov/faces/nav/jsf/pages/searchresults.xhtml?refresh=t.
- U.S. Census Bureau. 2013. 2009-2013 American Community Survey 5-Year Estimates. Demographic and Housing Estimates. Retrieved from: http://factfinder2.census.gov
- U.S. Census Bureau. 2015. Estimates of Resident Population Change and Rankings: July 1, 2013 to July 1, 2014. 2014 Population Estimates. Available online at http://www.census.gov/.
- U.S. Department of Agriculture. 2016a. What is a Specialty Crop? Available online at https://www.ams.usda.gov/services/grants/scbgp/specialty-crop. Accessed December 2016.

- U.S. Department of Agriculture. 2016b. Organic Agriculture. Available online at http://www.usda.gov/wps/portal/usda/usdahome?contentidonly=true&contentid=organic-agriculture.html. Accessed December 2016.
- U.S. Department of Agriculture. 2016c. FAQ: Becoming a Certified Operation. Available online at https://www.ams.usda.gov/services/organic-certification/faq-becoming-certified. Accessed December 2016.
- U.S. Department of the Army. 2016. Memorandum dated November 14, from W. Scott (LTC, FA, Commanding) regarding the Atlantic Coast Pipeline effects on Fort Picket training.
- U.S. Department of Health and Human Services, Centers for Disease Control and Prevention. 2013. Asthma Facts—CDC's National Asthma Control Program Grantees. Atlanta, GA: U.S. Department of Health and Human Services, CDC, July 2013. Available online at:

 http://www.cdc.gov/asthma/pdfs/asthma_facts_program_grantees.pdf. Accessed April 26, 2017.
- U.S. Department of Health and Human Services, Centers for Disease Control and Prevention. 2017. Social Determinants of Health. Available online at: http://www.cdc.gov/socialdeterminants/Index.html. Accessed April 26, 2017.
- U.S. Geological Survey. 1994. Hydrological Units Maps: United States Geological Survey Water-Supply Paper 2294. Available online at: https://pubs.usgs.gov/wsp/wsp2294/pdf/wsp_2294_a.pdf. Accessed December 2016.
- U.S. Geological Survey, 1996, Debris-Flow Hazards in the Blue Ridge of Virginia, U.S. Geological Survey Fact Sheet-159-96.
- U.S. Geological Survey. 1997a. Ground Water Atlas of U.S. Segment 11: Delaware, Maryland, New Jersey, North Carolina, Pennsylvania, Virginia, West Virginia, HA 730-L. Appalachian Plateaus Aquifers. Available online at: http://pubs.usgs.gov/ha/ha730/ch_l/L-text1.html. Accessed December 2016.
- U.S. Geological Survey. 1997b. Ground Water Atlas of U.S. Segment 11: Delaware, Maryland, New Jersey, North Carolina, Pennsylvania, Virginia, West Virginia, HA 730-L. Valley and Ridge Aquifers. Available online at: https://pubs.usgs.gov/ha/ha730/ch 1/L-text5.html. Accessed December 2016.
- U.S. Geological Survey. 1997c. Ground Water Atlas of U.S. Segment 11: Delaware, Maryland, New Jersey, North Carolina, Pennsylvania, Virginia, West Virginia, HA 730-L. Piedmont and Blue Ridge Aquifers. Available online at: http://pubs.usgs.gov/ha/ha730/ch_l/L-text4.html. Accessed December 2016.
- U.S. Geological Survey. 1997d. Ground Water Atlas of U.S. Segment 11: Delaware, Maryland, New Jersey, North Carolina, Pennsylvania, Virginia, West Virginia, HA 730-L. Northern Atlantic Coastal Plain Aquifer System. Available online at: http://pubs.usgs.gov/ha/ha730/ch_l/L-text3.html. Accessed December 2016.
- U.S. Geological Survey. 1997e. Ground Water Atlas of U.S. Segment 11: Delaware, Maryland, New Jersey, North Carolina, Pennsylvania, Virginia, West Virginia, HA 730-L. Regional Summary by Henry Trapp, JR and Marilee A. Horn. Available online at: http://pubs.usgs.gov/ha/ha730/ch_l/L-text1.html. Accessed December 2016.
- U.S. Geological Survey. 1999a. Ground Water Atlas of U.S. Introduction and National Summary. Sandstone Aquifers. Written by James Miller. Available online at: http://pubs.usgs.gov/ha/ha730/ch_a/A-text4.html. Accessed December 2016.

- U.S. Geological Survey. 1999b. Ground Water Atlas of U.S.—Introduction and National Summary. Carbonaterock Aquifers. Written by James Miller. Available online at: http://pubs.usgs.gov/ha/ha730/ch_a/A-text5.html. Accessed December 2016.
- U.S. Geological Survey. 2003. Principal Aquifers of 48 Conterminous United States, Hawaii, Puerto Rico, and the United States Virgin Islands. Digital Data Version 1.0. Reston, Virginia. Available at: https://water.usgs.gov/GIS/metadata/usgswrd/XML/aquifers_us.xml. Accessed December 2016.
- U.S. Geological Survey. 2006. Quaternary fault and fold database for the United States. Available online at http://earthquake.usgs.gov/hazards/qfaults/. Accessed December 2016.
- U.S. Geological Survey. 2008. U.S. Geological Survey Earthquake Hazards Program. Online: http://earthquake.usgs.gov/hazards/. Accessed December 2016.
- U.S. Geological Survey. 2013a. 2011 Minerals Yearbook: Statistical Summary. July 2013 (Revised December 2015). Available online: http://minerals.usgs.gov/minerals/pubs/commodity/statistical_summary/myb1-2011-stati.pdf. Accessed December 2016.
- U.S. Geological Survey. 2013b. LANDFIRE Existing Vegetation Type layer. (2013, June last update). Available online at: http://landfire.cr.usgs.gov/viewer. Accessed December 2016.
- U.S. Geological Survey. 2014. Mineral Resources On-Line Spatial Data. Geology by state. Available online: http://mrdata.usgs.gov/geology/state/map.html. Accessed September 2015.
- U.S. Geological Survey. 2015. Mineral Resource Data System. Available at: http://mrdata.usgs.gov/mrds/. Accessed January 2015.
- U.S. Geological Survey. 2016. Map of the Principal Aquifers of the United States. Available online at: http://water.usgs.gov/ogw/aquifer/map.html. Accessed December 2016.
- U.S. Global Change Research Program. 2014. U.S. Global Change Research Program, Third National Climate Assessment. Available online at: http://nca2014.globalchange.gov/downloads. Accessed December 2016.
- U.S. Travel Association. 2014a. The Economic Impact of Domestic Travel on Virginia Counties 2013. Available online at https://www.vatc.org/uploadedFiles/Research/2013EconomicImpactofDomesticTravelonVirginiaandLocalities.pdf. Accessed December 2016.
- U.S. Travel Association. 2014b. The Economics Impact of Travel on North Carolina Counties 2013. Available online at http://www.nccommerce.com/LinkClick.aspx?fileticket=2vuxET_5uHA%3d&tabid=1586&mid=4665. Accessed December 2016.
- USA Fire and Rescue. 2014. Available online at http://www.usafireandrescue.com. Accessed December 2016.
- USACOPS. 2013. Available online at http://www.usacops.com. Accessed December 2016.
- Virginia Botanical Associates. 2016. Digital Atlas of the Virginia Flora. http://vaplantatlas.org/. Accessed December 2016.

- Virginia Cave Board. 2015. Karst Assessment Standard Practice. 9 p. Available online at: http://www.dcr.virginia.gov/natural-heritage/document/karst-assessment-guidelines.pdf. Accessed December 2016.
- Virginia Cave Board. 2017. Virginia Cave Board. Available online at: http://www.dcr.virginia.gov/natural-heritage/cavehome. Accessed June 2017.
- Virginia Department of Agriculture and Consumer Services. 2016. Century Farms. Available online at: http://www.vdacs.virginia.gov/conservation-and-environmental-virginia-century-farms.shtml. Accessed December 2016.
- Virginia Department of Conservation and Recreation and Virginia Department of Game and Inland Fisheries. 2013. Atlas of Rare Butterflies, Skippers, Moths, Dragonflies, and Damselflies of Virginia. Available online at: www.vararespecies.org. Accessed December 2016.
- Virginia Department of Conservation and Recreation. 2016a. Natural Heritage Conservation Sites. Available online at: http://www.dcr.virginia.gov/land-conservation/tools02c. Accessed December 2016.
- Virginia Department of Conservation and Recreation. 2016b. Letter from VDCR to NRG regarding DCR-DNH review of natural heritage resources within the ACP Rev 10 Alignment and Associated Infrastructure. Dated March 31, 2016.
- Virginia Department of Conservation and Recreation. 2016c. Virginia Byways. Available online at http://www.dcr.virginia.gov/recreational-planning/sr-ivb. Accessed December 2016.
- Virginia Department of Conservation and Recreation. 2016d. What Scenic River Designation Does. Available online at http://townhall.virginia.gov/l/GetFile.cfm?File=C:%5CTownHall%5Cdocroot%5CGuidanceDocs%5C199%5CGDoc_DCR_2691_v8.pdf. Accessed December 2016.
- Virginia Department of Conservation and Recreation. 2017a. Memorandum dated March 31, from R. Rhur (Environmental Impact Review Coordinator) to J. Wellman, VDEQ. Part of the VDEQ letter (SA8) dated April 6, 2017.
- Virginia Department of Conservation and Recreation. 2017b. Beaches to Bluegrass Trail. Available online at http://www.dcr.virginia.gov/recreational-planning/trailb2b. Accessed in March 2017.
- Virginia Department of Conservation and Recreation. 2017c. James River Heritage Trail. Available online at http://www.dcr.virginia.gov/recreational-planning/trailjrh. Accessed in March 2017.
- Virginia Department of Conservation and Recreation. 2017d. Virginia Natural Landscape Assessment 2007. Virginia Natural Heritage Program. Available online at: http://www.dcr.virginia.gov/natural-heritage/vaconvisvnla. Accessed May 2017.
- Virginia Department of Conservation and Recreation. 2017e. Email dated April 6 from W. Orndorff (VDCR) to J. Mackenthun (Merjent).
- Virginia Department of Environmental Quality. 2014a. Commonwealth of Virginia Groundwater Management Areas (GWMA). Available online at: http://www.deq.

- <u>virginia.gov/Portals/0/DEQ/Water/GroundwaterPermitting/Virginia%20GWMA%20Map_effective_1</u> 0114.jpg. Accessed February 2015.
- Virginia Department of Environmental Quality. 2014b. Virginia Environmental GIS (VEGIS). Available online at: http://www.deq.virginia.gov/ConnectWithDEQ/VEGIS/VEGISDatasets.aspx. Accessed December 2016.
- Virginia Department of Environmental Quality. 2015a. Final 2012 305(b)/303(d) Water Quality Assessment Integrated Report; GIS Data. Available online at: http://www.deq.virginia.gov/Programs/Water/WaterQualityInformationTMDLs/WaterQualityAssessments/2012305(b)303(d)IntegratedReport.aspx. Accessed December 2016.
- Virginia Department of Environmental Quality. 2015b. A Report to The Honorable Terence R. McAuliffe, Governor and The General Assembly of Virginia. Status of Virginia's Water Resources. Available online at http://www.deq.virginia.gov/Portals/0/DEQ/Water/WaterSupplyPlanning/AWRR_092915.pdf. Accessed December 2016.
- Virginia Department of Environmental Quality. 2016a. What is the Virginia Coastal Zone Management Program? Available online at http://www.deq.virginia.gov/Programs/CoastalZoneManagement/DescriptionBoundary.aspx. Accessed December 2016.
- Virginia Department of Environmental Quality. 2016b. Telephone communication dated October 31 and November 1 between D. Grimes (VDEQ Voluntary Remediation Program [VRP] Project Manager), M. Anderson (Brownfield and VDEQ VRP Program Manager), and M. Tyler (Atlantic representative).
- Virginia Department of Environmental Quality. 2017. Impacts of the proposed Atlantic Coast Pipeline on Virginia's Forests and Mitigation Recommendations dated February 16, 2017, from Bettina Sullivan (Environmental Impact Review and Long Range Priorities Program) to the FERC. Part of the VDEQ letter (SA8) dated April 6, 2017.
- Virginia Department of Fire Programs. 2014. Active Primary/Fire Administration Fire Departments By Locality, Virginia. Available online at http://www.vafire.com/fire_data_statistics/fire_departments/Active%20Primary%20Fire%20Admin%20Fire%20Departments%20By%20Locality%20Final%20Report%20Updated%2004-22-15.pdf. Accessed December 2016.
- Virginia Department of Forestry. 2011. Virginia's Forestry Best Management Practices for Water Quality (4th edition). Available online at: http://dof.virginia.gov/infopubs/BMP-Technical-Guide_pub.pdf. Accessed December 2016.
- Virginia Department of Forestry. 2016. Virginia Forest Facts. Available online at http://www.dof.virginia.gov/stateforest/facts/forest-facts.htm. Accessed June 2016.
- Virginia Department of Game and Inland Fisheries. 2011a. Cold Water Stream Survey (CWSS) trout streams (GIS data). Virginia Department of Game and Inland Fisheries, Richmond, VA. Available online at: https://www.dgif.virginia.gov/gis/data/. Accessed December 2016.
- Virginia Department of Game and Inland Fisheries. 2011b. Canebrake Rattlesnake Conservation Plan. Bureau of Wildlife Resources. Virginia Department of Game and Inland Fisheries, Richmond, VA. 25 pp. Available online at: https://www.dgif.virginia.gov/wp-content/uploads/canebrake-rattlesnake-conservation-plan.pdf. Accessed December 2016.

- Virginia Department of Game and Inland Fisheries. 2015a. Letter dated February 19, 2015, from R.T. Fernald (VDGIF) to W. Scarpinato (Atlantic).
- Virginia Department of Game and Inland Fisheries. 2015b. Virginia's 2015 Wildlife Action Plan. Prepared by the Virginia Department of Game and Inland Fisheries, 7870 Villa Park Dr., Ste. 400, Henrico, VA 23228. August 20, 2015. Available online at: http://bewildvirginia.org/wildlife-action-plan/. Accessed December 2016.
- Virginia Department of Game and Inland Fisheries. 2015c. Meeting notes dated November 9, between representatives of Atlantic Coast Pipeline and the Virginia Department of Game and Inland Fisheries. FERC Accession 20151215-5252.
- Virginia Department of Game and Inland Fisheries. 2016a. VDGIF Time of Year Restrictions (TOYR) Table. Updated April 1, 2016. Available online at: https://www.dgif.virginia.gov/wp-content/uploads/VDGIF-Time-of-Year-Restrictions-Table.pdf. Accessed December 2016.
- Virginia Department of Game and Inland Fisheries. 2016b. Fish and Wildlife Information Service. Available online at: www.vafwis.org/fwis/. Accessed December 2016.
- Virginia Department of Game and Inland Fisheries. 2016c. Virginia big-eared bat (*Corynorhinus townsendii virginianus*). Available online at: https://www.dgif.virginia.gov/wildlife/information/virginia-big-eared-bat/. Accessed December 2016.
- Virginia Department of Game and Inland Fisheries. 2016d. Letter to Dominion Resources Services, Inc. Regarding Atlantic Coast Pipeline Rev 10a Corridor Review ESS Log#34825. June 1, 2016.
- Virginia Department of Game and Inland Fisheries. 2016e. Wildlife Management Areas. Available online at: http://www.dgif.virginia.gov/wma/?pid=28. Accessed December 2016.
- Virginia Department of Game and Inland Fisheries. 2016f. Freshwater Fish Regulations. Available online at: https://www.dgif.virginia.gov/fishing/regulations/. Accessed December 2016.
- Virginia Department of Game and Inland Fisheries. 2016g. Hunting and Trapping in Virginia: July 2016-June 2017. Available online at: https://www.dgif.virginia.gov/wp-content/uploads/2016-2017-virginia-hunting-and-trapping-regulations-digest.pdf. Accessed December 2016.
- Virginia Department of Game and Inland Fisheries. 2016h. White-Nose Syndrome in Virginia, DGIF Revision to the Closed Cave Policy on Agency Lands. Available online at: https://www.dgif.virginia.gov/wildlife/bats/white-nose-syndrome/. Accessed December 2016.
- Virginia Department of Game and Inland Fisheries. 2016i. James River WMA. Available online at: http://www.dgif.virginia.gov/wma/james-river/. Accessed December 2016.
- Virginia Department of Game and Inland Fisheries. 2016j. Horsepen Lake WMA. Available online at: http://www.dgif.virginia.gov/wma/horsepen-lake/. Accessed December 2016.
- Virginia Department of Game and Inland Fisheries. 2016k. Cow Knob Salamander (*Plethodon punctatus*). Available online at: https://www.dgif.virginia.gov/wildlife/information/cow-knob-salamander/. Accessed December 2016.
- Virginia Department of Game and Inland Fisheries. 2016l. Allegheny woodrat (*Neotoma magister*). Available online at: https://www.dgif.virginia.gov/wildlife/information/allegheny-woodrat/. Accessed December 2016.

- Virginia Department of Game and Inland Fisheries. 2016m. Eastern Tiger Salamander (*Amybstoma tigrinum tigrinum*). Available online at: https://www.dgif.virginia.gov/wildlife/information/eastern-tiger-salamander/. Accessed December 2016.
- Virginia Department of Game and Inland Fisheries. 2016n. Eastern pipistrelle (*Pipistrellus subflavus* subflavus). Available online at: https://www.dgif.virginia.gov/wildlife/information/eastern-pipistrelle/. Accessed December 2016.
- Virginia Department of Game and Inland Fisheries. 2016o. American water shrew (*Sorex palustris*). Available online at: https://www.dgif.virginia.gov/wildlife/information/american-water-shrew/. Accessed December 2016.
- Virginia Department of Game and Inland Fisheries. 2016p. Barking treefrog (*Hyla gratiosa*). Available online at: https://www.dgif.virginia.gov/wildlife/information/barking-treefrog/. Accessed December 2016.
- Virginia Department of Game and Inland Fisheries. 2016q. Mabee's Salamander (*Amybstoma mabeei*). Available online at: https://www.dgif.virginia.gov/wildlife/information/mabees-salamander/. Accessed December 2016.
- Virginia Department of Game and Inland Fisheries. 2016r. Dwarf waterdog (*Necturus punctatus*). Available online at: https://www.dgif.virginia.gov/wildlife/information/dwarf-waterdog/. Accessed December 2016.
- Virginia Department of Game and Inland Fisheries. 2016s. Letter dated June 7, from R. Duncan, Executive Director to C. Sculley, FWS, Wildlife and Sport Fish Restoration
- Virginia Department of Game and Inland Fisheries. 2016t. Virginia Department of Game and Inland Fisheries Guidance Document on Best Management Practices for Conservation of Little Brown Bats and Tri-Colored Bats. Approved February 16, 2016. Available online at: https://www.dgif.virginia.gov/wp-content/uploads/LBBA_TCBA_Guidance.pdf. Accessed May 2017.
- Virginia Department of Game and Inland Fisheries. 2017a. Letter dated February 7, from R.T. Fernald (VDGIF) to R.B. Gangle. (Dominion Resources Services, Inc.).
- Virginia Department of Game and Inland Fisheries. 2017b. Letter dated June 14, 2017, from R.T. Fernald (VDGIF) to R.B. Gangle (Dominion Resources Services, Inc.).
- Virginia Department of Historic Resources. 2016. Board meeting minutes accessed September 12, 2016. Available online at: http://dhr.virginia.gov/registers/SRB_Minutes_05-04-16_FINAL.pdf. Accessed December 2016.
- Virginia Department of Mines, Minerals, and Energy. 2015. Mineral Mining Interactive GIS Map. Available online: http://dmme.virginia.gov/webmaps/DMM/. Accessed March 2016.
- Virginia Department of Transportation. 2011. Utility Manual of Instructions, Utility Relocation Policies & Procedures. 10th Edition. January. Available online at:

 http://www.virginiadot.org/business/resources/right_of_way/utility_manual02132012_techrev.pdf. Accessed December 2016.
- Virginia Department of Transportation, 2014. Average Daily Traffic Volumes with Vehicle Classification Data on Interstate, Arterial and Primary Routes. Available online at:

 http://www.virginiadot.org/info/2014_traffic_data.asp. Accessed December 2016.

- Virginia Department of Transportation. 2016a. Printable Map. Available online at: http://www.virginiadot.org/programs/prog-byways-map-printable.asp. Accessed December 2016.
- Virginia Department of Transportation. 2016b. Welcome to Bicycling in Virginia brochure. Available online at: http://www.virginiadot.org/programs/resources/vdotbikebase.pdf. Accessed December 2016.
- Virginia Department of Transportation. 2017. Letter dated March 3, from A. Deem, Environmental Director, VDOT, to J. Wellman, VDEQ
- Virginia Division of Geology and Mineral Resources. 1993. Geologic Map of Virginia. Scale 1:500,000.
- Virginia Invasive Species Council. 2005. Virginia Invasive Species Management Plan. Available online at: http://www.midatlanticpanel.org//wp-content/uploads/2016/04/VISMP_final.pdf. Accessed May 2017.
- Virginia National Guard. 2015. Army Compatible Use Buffer. Available online at http://vko.va.ngb.army.mil/VirginiaGuard/environmental/ACUB.html. Accessed December 2016.
- Virginia National Guard. 2016. The Official Page of Fort Pickett Maneuver Training Center. Available at: http://vko.va.ngb.army.mil/fortpickett/. Accessed December 2016.
- Virginia Outdoors Foundation. 2015. Letter dated February 10, from M. Little (VOF) to W. Scarpinato, (DETI).
- Virginia Outdoors Foundation. 2016. Mission and History; Land Stewardship; How We Work; and Changes That Affect Your Easement. Available online at: http://www.virginiaoutdoorsfoundation.org/. Accessed December 2016.
- Virginia Outdoors Foundation. 2017. Letter dated March 10, from B. Glymph (Executive Director, VOF) to FERC. Part of the VDEQ letter (SA8) dated April 6, 2017.
- Virginia Speleological Survey. 2016a. Virginia Cave Statistics. Available online at: http://www.virginiacaves.org/va-cave-stats. Accessed May 2016.
- Virginia Speleological Survey. 2016b. VSS Project Areas. Available online at: http://www.virginiacaves.org/project-areas. Accessed December 2016.
- Vogt, Peter; Riitters, Kurt H.; Estreguil, Christine; Kozak, Jacek; Wade, Timothy G.; Wickham, James D. 2006. Mapping spatial patterns with morphological image processing. Landscape Ecol., vol. 22: 171-177. Available online at: http://clear.uconn.edu/tools/lft/lft2/index.htm. Accessed May 2017.
- Vuocolo, C., C. Sedgwick, S. Harding, F. Wolter, S. Chapel, D. Pashley, and S. Heath. 2016. Managing Land in the Piedmont of Virginia for the Benefit of Birds and Other Wildlife: Third Edition. Warrenton, Virginia. 32 pp.
- Wallace, J.B. 1990. Recovery of lotic macroinvertebrate communities from disturbance. Environmental Management 14: 605-620.
- Ward Burton Wildlife Foundation. 2016a. Army Compatible Use Buffer. Available online at http://www.twbwf.org/acub?ActionID=8&ProgramID=1. December 2016.
- Ward Burton Wildlife Foundation, Hawthorne & Hawthorne, and ACP. 2016b. Meeting notes dated January 27, between Atlantic Coast Pipeline representatives, Ward Burton Wildlife Foundation, and Hawthorne & Hawthorne, P.C.

- Washington and Jefferson College. 2014. Navigating Shale Gas Development, A Workbook for Local Government Offices in Pennsylvania.
- Weary, D.J. and D.H. Doctor. 2014. Karst in the United States: A Digital Map Compilation and Database, USGS Open-File Report 2014-1156, 23 p. Available online at: http://pubs.usgs.gov/of/2014/1156/. Accessed December 2016.
- West Virginia Department of Environmental Protection. 1996. Mining Abandoned Mine Lands (GIS data). Office of Abandoned Mine Lands and Reclamation. Available online at: http://wvgis.wvu.edu/data/dataset.php?ID=150. Accessed December 2016.
- West Virginia Department of Environmental Protection. 2005. Groundwater Protection Program, Sinkhole Mitigation Guidance. Division of Water and Waste Management. August 8, 2005. Available online at: http://www.dep.wv.gov/WWE/Programs/gw/Documents/9026 Sinkhole Mitigation Guidance Document A2005.pdf. Accessed December 2016.
- West Virginia Department of Environmental Protection. 2006a. Erosion and Sediment Control Best Management Practice Manual. Division of Water and Waste Management. Revised August 29, 2016. Available online at:

 http://www.dep.wv.gov/WWE/Programs/stormwater/csw/Documents/E%20and%20S_BMP_2006.pdf. Accessed December 2016.
- West Virginia Department of Environmental Protection. 2006b. Potential Effects of Surface Mine Blasts upon Bat Hibernaculum. WVDEP Office of Explosives and Blasting. Available online: https://www.osmre.gov/resources/blasting/docs/StateReports/2006WVOEBBats.pdf. Accessed March 15, 2017.
- West Virginia Department of Environmental Protection. 2012. West Virginia Integrated Water Quality Monitoring and Assessment Report. US EPA approved. Available online at: http://www.dep.wv.gov/WWE/watershed/IR/Pages/303d_305b.aspx. Accessed December 2016.
- West Virginia Department of Environmental Protection. 2013. Solid Waste Facilities Permitting: Municipal Solid Waste Landfills. Available online at http://www.dep.wv.gov/wwe/permit/solidwaste/Pages/default.aspx. Accessed December 2016.
- West Virginia Department of Environmental Protection. 2014a. Well Location Data as of 6/4/2014. Available online: http://www.dep.wv.gov/oil-and-gas/databaseinfo/Pages/default.aspx. Accessed September 2016.
- West Virginia Department of Environmental Protection. 2014b. Leaking Tank Program: Database of all Leaking Underground Storage Tank Sites. Available online at http://www.dep.wv.gov/dlr/oer/lustmain/Pages/default.aspx. Accessed November 2014.
- West Virginia Department of Environmental Protection. 2014c. Reporting Services: Bureau of Environmental Cleanup and Brownfields Regulated Storage Tank Cleanup Incidents. Available at:

 http://www.depreportingservices.state.pa.us/ReportServer/Pages/
 ReportViewer.aspx?/Cleanup/Tank_Cleanup_Incidents. Accessed November 2014.
- West Virginia Department of Environmental Protection. 2014d. 2012 GIS Shapefiles (WV2012_ImpairedStreams_24KNHD_20140131.sph). Available online at: http://www.dep.wv.gov/WWE/watershed/IR/Pages/303d_305b.aspx. Accessed December 2016.

- West Virginia Department of Environmental Protection. 2015. Annual Progress Report to the WV Joint Legislative Oversight Commission on State Water Resources. Water Use Section. October 18, 2015. Available online at http://www.dep.wv.gov/WWE/wateruse/Documents/2015%20Annual%20Report.pdf. Accessed December 2016.
- West Virginia Department of Environmental Protection. Undated(a). Mining Permit Boundaries (GIS data). Division of Mining and Reclamation. Available online at: http://wvgis.wvu.edu/data/dataset.php?ID=149. Accessed December 2016.
- West Virginia Department of Environmental Protection. Undated(b). Mining Underground Mining Limits (GIS data). Division of Mining and Reclamation. Available online at: http://wvgis.wvu.edu/data/dataset.php?ID=142. Accessed December 2016.
- West Virginia Department of Health and Human Resources. 2003a. Source Water Assessment and Protection Program, Source Water Assessment Report, Buckhannon Water Board, Upshur County. PWSID: WV3304902. Available online at: http://www.wvdhhr.org/oehs/eed/swap/search.cfm. Accessed February 2015.
- West Virginia Department of Health and Human Resources. 2003b. Source Water Assessment and Protection Program, Source Water Assessment Report, Grand Badger Community Hawthorne, Upshur County. PWSID: WV3304910. Available online at: http://www.wvdhhr.org/oehs/eed/swap/search.cfm. Accessed February 2015.
- West Virginia Department of Health and Human Resources. 2003c. Source Water Assessment and Protection Program, Source Water Assessment Report, Huttonsville Medium Security Prison, Randolph County. PWSID: WV3304205. Available online at: http://www.wvdhhr.org/oehs/eed/swap/search.cfm. Accessed February 2015.
- West Virginia Department of Health and Human Resources. 2003d. Source Water Assessment and Protection Program, Source Water Assessment Report, Mill Creek Water Department, Randolph County. PWSID: WV3304209. Available online at: http://www.wvdhhr.org/oehs/eed/swap/search.cfm. Accessed February 2015.
- West Virginia Department of Health and Human Resources. 2003e. Source Water Assessment and Protection Program, Source Water Assessment Report, Pine Grove Water Works, Wetzel County. PWSID: WV3305205. Available online at: http://www.wvdhhr.org/oehs/eed/swap/search.cfm. Accessed February 2015.
- West Virginia Department of Health and Human Resources. 2015a. Correspondence letter from the Bureau for Public Health, Office of Environmental Health Services in response to an informational request dated November 11, 2014 concerning source water data. Letter dated January 21, 2015.
- West Virginia Department of Health and Human Resources. 2015b. Email dated August 21, 2015 from B. Woods (WVDHHR) to H. Berman (NRG) containing shapefiles summarizing Source Water Protection Areas, Source Water Intakes, water protection areas, and Wellhead Protection Areas within 3 miles of the SHP and ACP.
- West Virginia Department of Health and Human Resources. 2016. Data for active Wellhead Protection Areas received by Merjent, Inc. from WVDHHR on October 24, 2016.
- West Virginia Department of Military Affairs and Public Safety. 2015. WV Hospitals by Region & County. Available online at:

- http://www.dmaps.wv.gov/exercises/Documents/WV%20Hospitals%20by%20County-Region.pdf. Accessed December 2016.
- West Virginia Department of Transportation. 2013. I-79 Charleston to Pennsylvania State Line. Available online at http://www.transportation.wv.gov/highways/programplanning/preliminary_engineering/traffic_analysis/Pages/default.aspx. Accessed December 2016.
- West Virginia Division of Forestry. 2010. Strategic Plan for the Sustainability of West Virginia Forests on 12 Major Topics Relevant to the Sustainable Management of West Virginia Forests. Prepared at the Request of the West Virginia Forest Management Review Commission from 67 Land Management Professionals & Specialists throughout West Virginia. Available online at http://www.wvforestry.com/10DOF_112 FMRC_report_lores.pdf. Accessed December 2016.
- West Virginia Division of Forestry. 2013. Guidelines for Managing West Virginia's Seven State Forests. Available online at http://www.wvforestry.com/guideline.pdf. Accessed December 2016.
- West Virginia Division of Forestry. 2016. About Seneca State Forest. Available online at http://www.wvforestry.com/senecastateforest.cfm. Accessed December 2016.
- West Virginia Division of Natural Resources. 2003. Rare, Threatened And Endangered Species [web application]. WVDNR, Wildlife Diversity Program and Natural Heritage Program. Available http://www.wvdnr.gov/Wildlife/Endangered.shtm. Accessed December 2016.
- West Virginia Division of Natural Resources. 2005. Wildlife Diversity Notebook: Cheat Mountain Salamander. Available online at:

 http://www.wvdnr.gov/wildlife/magazine/archive/05Summer/wildlife_diversity_salamander.shtm.

 Accessed December 2016.
- West Virginia Division of Natural Resources. 2006a. Wildlife Diversity Notebook: Virginia big-eared bat. Available online at: http://www.wvdnr.gov/wildlife/magazine/Archive/06fall/VaBEB.pdf. Accessed December 2016.
- West Virginia Division of Natural Resources. 2006b. Snakes of West Virginia. WVDNR, Wildlife Resources Section, Wildlife Diversity Program. Available online at:

 http://www.wvdnr.gov/Publications/PDFFiles/SnakesofWV05.pdf. Accessed December 2016.
- West Virginia Division of Natural Resources. 2012. Memo dated March 20, WV Cave Closures to Protect Bats.
- West Virginia Division of Natural Resources. 2015a. 2015 West Virginia State Wildlife Action Plan. Raleigh, NC. Available online at:

 http://www.wvdnr.gov/2015%20West%20Virginia%20State%20Wildlife%20Action%20Plan%20Submittal.pdf. Accessed December 2016.
- West Virginia Division of Natural Resources. 2015b. West Virginia Terrestrial Habitat Map. Elkins, WV. Available online at: http://wvgis.wvu.edu/data/dataset.php?ID=465. Accessed December 2016.

- West Virginia Division of Natural Resources. 2016a. WVDNR, Fishing Home. Available online at http://www.wvdnr.gov/fishing/Fishing_regs.shtm. Accessed December 2016.
- West Virginia Division of Natural Resources. 2016b. Hunting in West Virginia. Available online at http://www.wvdnr.gov/hunting/hunting.shtm. Accessed December 2016.
- West Virginia Division of Natural Resources. 2016c. District 1, Wildlife Management Areas. Available online at http://www.wvdnr.gov/hunting/D1WMAareas.shtm. Accessed December 2016.
- West Virginia Division of Natural Resources. 2017. Email communication from Barbara Sargent to T. Brunner, ERM on March 2.
- West Virginia Fire and EMS Department Directory. 2015. Available online at: http://www.wvfirefighters.com/directory.htm. Accessed December 2016.
- West Virginia Geological and Economic Survey. 2015. Coal Bed Mapping Project. Available online at http://www.wvgs.wvnet.edu/www/coal/cbmp/coalims.html. Accessed December 2016.
- West Virginia Invasive Species Working Group. 2014. West Virginia Invasive Species Strategic Plan and Voluntary Guidelines. West Virginia Division of Natural Resources, Wildlife Resources Section Potomac Highlands Cooperative Weed & Pest Management Area. Available online at:

 http://www.midatlanticpanel.org//wp-content/uploads/2016/04/WV_ISSP_2014.pdf. Accessed May 2017.
- West Virginia Natural Heritage Program. 2015. Geographic Information System (GIS) data. West Virginia Division of Natural Resources, Elkins, West Virginia. Data use agreement between ERM (NRG) and WVDNR dated March 11, 2015.
- West Virginia Scenic Trails Association, Inc. 2016. Home Page. Available online at http://wvscenictrails.org/. Accessed December 2016.
- West Virginia State Parks. 2016a. Seneca State Forest. Available online at: http://www.senecastateforest.com/. Accessed December 2016.
- West Virginia State Parks. 2016b. Kumbrabow State Forest. Available online at: http://www.kumbrabow.com/. Accessed December 2016.
- West Virginia State Parks and Forests. 2016a. Seneca State Forest brochure. Available online at http://www.wvstateparks.com/Brochures/SenecaStateForestBrochure.pdf. Accessed December 2016.
- West Virginia State Parks and Forests. 2016b. Seneca State Forest Map, Forest Map and Trails. Available online at http://www.senecastateforest.com/senecamap.pdf. Accessed December 2016.
- West Virginia State Parks. 2016c. Greenbrier River Trail. Available online at http://www.greenbrierrailstatepark.com/. Accessed December 2016.
- West Virginia State Parks. 2016d. North Bend Rail Trail. Available online at http://www.northbendrailtrailstatepark.com/. Accessed December 2016.
- West Virginia, Wild and Wonderful. 2016. Fall Foliage Driving Tours, Staunton-Parkersburg Turnpike. Available online at http://www.wvbyways.com/default.aspx. Accessed December 2016.
- Westmoreland Conservancy. 2017. Letter dated April 4, from S. Tichy, President, Westmoreland Conservancy to K. Bose, FERC.

- Wheeler, R.I. 2005. Known or Suggested Quaternary Tectonic Faulting, Central and Eastern United States New and Updated Assessments for 2005, U.S. Geological Survey Open-File Report 2005-1336, 37 pages.
- Wieczorek, G.F., Marrison, R.W., Morgan, B., Weems, R.E., and Obermeier, S.F. 2004. Detection of faults and fault traces in the Shenandoah Valley, Virginia using LiDAR imagery: Geological Society of America Abstracts with Programs, v. 36, n. 2, p.120.
- Wisconsin Department of Natural Resources. 2013. Northern Long-Eared Bat Species Guidance. Available at: http://dnr.wi.gov/files/PDF/pubs/er/ER0700.pdf.
- Wooten, R.M., Gillon, K.A., Douglas, T.J., Witt, A.C., Bauer, J.B., and Fuemmeler. S.J. 2009. Report on the Bear Trail debris flow of January 7, 2009. North Carolina Geological Survey Report of investigation to Haywood County Erosion and Sedimentation Control Officer. Raleigh: North Carolina Geological Survey.
- Wooten, R.M., Cattanach, B.L., Bozdog, G.N., and Bullard, A.R. 2014. The North Carolina Geological Survey's response to landslide events in 2012 and 2013 in the Blue Ridge Mountains of western North Carolina: Using a geodatabase, LiDAR and ortho-imagery in a geographic information system to augment field investigations and map production. In Abstract with programs (p. 23): Geological Society of America Southeast Sect 46, Blacksburg. Boulder: Geological Society of America.
- Wooten, R.M., Witt, A.C., Miniat, C.F., Hales, T.C., Aldred, J.A. 2015. Frequency and Magnitude of Selected Historical Landslide Events in the Southern Appalachian Highlands of North Carolina and Virginia: Relationships to Rainfall, Geological and Ecohydrological Controls, and Effects, In: Natural Disturbances and Historic Range of Variation: Type, Frequency, Severity, and Post-disturbance Structure in Central Hardwood Forests USA (Greenberg, C.H. and Collins, B.S. eds), pp 203-262.
- Yates, M.D. and R.M. Muzika. 2006. Effect of Forest Structure and Fragmentation on Site Occupancy of Bat Species in Missouri Ozark Forests. Journal of Wildlife Management, 70(5): 1238-1248. Available online at: https://www.efis.psc.mo.gov/mpsc/commoncomponents/viewdocument.asp?DocId=935970789. Accessed March 2017.
- Yellowbook. 2016. Online search by county/city conducted at http://www.yp.com.
- Yelverton, J.T., D.R. Richmond, W. Hicks, H. Saunders, and E.R. Fletcher. 1975. The relationship between fish size and their response to underwater blast. Lovelace Foundation for Medical Education and Research Topical Report, DNA 3677T, Albuquerque, NM. Prepared for the Defense Nuclear Agency.

APPENDIX Y

LIST OF PREPARERS

Appendix Y

List of Preparers

Federal Energy Regulatory Commission

Bowman, Kevin – Environmental Project Manager

B.S., Chemistry, McDaniel College, 2010

B.S., Environmental Policy and Science, McDaniel College, 2009

Fernandez Johnson, Gertrude – Deputy Project Manager

B.S., Mechanical Engineering, Virginia Commonwealth University, 2003

Armbruster, Ellen – Cultural Resources

M.A., Anthropology, University of Pennsylvania, 1986

B.A., Anthropology, Bryn Mawr College, 1979

Fox-Fernandez, Nancy – Vegetation; Wildlife; Aquatic Resources; Special Status Species

M.S., Natural Resources: Wildlife, Humboldt State University, 2006

B.A., Psychology, Skidmore College, 1993

Glaze, James – Geology; Soils

B.S., Geology, California Lutheran University, Thousand Oaks, 1975

Kopka, Robert - Soils (Draft EIS)

M.S., Soil Science, Cornell University, 1990

B.S., Agronomy, Delaware Valley College of Science and Agriculture, 1987

Rana, Anthony – Geology; Groundwater

M.S., International Development, Tulane University, 2012

Graduate Studies, Hydrogeology and Geochemistry, Oklahoma State University, 1988

B.S., Geology, New Jersey City University, 1984

Merjent, Inc.

Mackenthun, Jeff – Project Manager, Project Description; Alternatives; Surface Waters; Wetlands

B.S., Environmental Studies, Bemidji State University, 1997

Lenz, Kristin – Deputy Project Manager, Vegetation; Wildlife; Aquatic Resources; Special Status Species

B.A., Environmental Studies, Biology emphasis, Alaska Pacific University, 2003

Rice, Zeke - Deputy Project Manager, Introduction; Reliability and Safety

B.A., Anthropology/Archaeology and Sociology, Hamline University, 1992

Anderson, Chad – Wetlands (Draft EIS)

M.S., Water Resources Science, University of Minnesota-Twin Cities, 2008

Beard, Scott – Reliability and Safety (Draft EIS)

B.S., Chemical Engineering, University of Minnesota-Duluth, 2010

Boden, Dr. Peggy J. – Cultural Resources

Ph.D., Near Eastern Studies, John Hopkins University, 1999

M.S., Near Eastern Studies, John Hopkins University, 1999

B.A., Anthropology/Near Eastern Studies, University of Minnesota, 1987

Dozier, Jessica – Air Quality and Noise

M.S. Candidate, Energy Policy and Climate, Johns Hopkins University, 2015

B.S., Mechanical Engineering, Clark Atlanta University, 2006

Galer, Bruce – Geology

B.A., Geology, University of Minnesota, Morris, 1991

Getty, Allison – Visual Resources

M.A., Natural Resources and Environmental Management, Ball State University, 2004

B.S., Natural Resources and Environmental Management, Ball State University, 2001

Hansen, Shannon – Vegetation; Wildlife; Aquatic Resources

B.S., Natural Resources & Environmental Studies, Forest Resources and Recreation, College of Natural Resources, University of Minnesota, 1999

Graduate Studies in GIS, St. Mary's University of Minnesota, 2007-2013

Hartzheim, Paul – Surface Waters (Draft EIS)

M.S., Water Resources Science, University of Minnesota-Twin Cities, 2012

B.S., Environmental Science (Hydrology Emphasis), University of Minnesota-Twin Cities, 2003

Jessen, Kim – Land Use, Special Interest Areas, and Visual Resources; Cumulative Impacts

B.A., Anthropology/Archaeology, Moorhead State University, 1994

Mize, Kate - Soils

B.S., Environmental Science, Land Use Management and Soils Areas of Emphasis, University of Minnesota, 2004

Richards, Diana - Technical Editor

B.A., English, Saint Olaf College, 2005

Sampson, Andrea – Special Status Species (Federal)

M.S., Conservation Biology, University of Minnesota, Minneapolis, 2013

B.A., Environmental Studies, University of St. Thomas, 1996

Seaberg, John – Karst; Groundwater (Draft EIS)

M.S., Geology (hydrogeology emphasis, Civil Engineering minor), University of Minnesota, Minneapolis, 1985

B.S., Geology and Geophysics, University of Wisconsin, Madison, 1980

Sherry, Nicole – GIS Support

B.S., Geography (Professional), History, Minnesota State University, Mankato, 2012

Shields, Mitch – Water Resources (Draft EIS)

Master of Civil Engineering, Environmental Engineering, University of Minnesota, 1989 B.S., Biology, Winona State University, 1985

Solberg, Kyle – GIS Support

B.S., Geography (Resource Management), University of Wisconsin, Eau Claire, 2004

Tewinkel, Leslie – Special Status Species (Federal)

Ph.D., Natural Resources and the Environment, University of Michigan, Ann Arbor, 1998 M.S., Ecology, Evolution, and Behavior, University of Minnesota, St. Paul, 1991 B.S., Biology, Calvin College, 1989

Warner, Casey - Socioeconomics

Masters of Urban and Regional Planning, Virginia Tech 2005 B.A., Urban and Community Studies, University of Connecticut 2003

Merjent, Inc. is a third party contractor assisting the Commission staff in reviewing the environmental aspects of the project application and preparing the environmental documents required by NEPA. Third party contractors are selected by Commission staff and funded by project applicants. Per the procedures in 40 CFR 1506.5(c), third party contractors execute a disclosure statement specifying that they have no financial or other conflicting interest in the outcome of the project. Third party contractors are required to self-report any changes in financial situation and to refresh their disclosure statements annually. The Commission staff solely directs the scope, content, quality, and schedule of the contractor's work. The Commission staff independently evaluates the results of the third-party contractor's work and the Commission, through its staff, bears ultimate responsibility for full compliance with the requirements of NEPA.

APPENDIX AA

SUBJECT INDEX

```
access road; 2-15, 2-18, 2-25, 2-31, 2-48, 2-50, 2-52, 2-54, 3-9, 3-10, 3-23, 4-16, 4-20, 4-27, 4-36, 4-37, 4-42, 4-44,
    4-47, 4-57, 4-66, 4-67, 4-73, 4-75, 4-79, 4-90, 4-98, 4-103, 4-104, 4-106, 4-113, 4-115, 4-125, 4-128, 4-129,
    4-130, 4-131, 4-133, 4-135, 4-147, 4-148, 4-150, 4-153, 4-154, 4-160, 4-161, 4-163, 4-164, 4-165, 4-172,
    4-174, 4-177, 4-186, 4-187, 4-200, 4-204, 4-205, 4-210, 4-212, 4-213, 4-214, 4-215, 4-216, 4-228, 4-230,
    4-231, 4-232, 4-240, 4-242, 4-243, 4-251, 4-252, 4-257, 4-260, 4-267, 4-274, 4-275, 4-278, 4-281, 4-282,
    4-284, 4-285, 4-287, 4-288, 4-289, 4-290, 4-291, 4-292, 4-293, 4-294, 4-300, 4-302, 4-303, 4-305, 4-310,
    4-312, 4-313, 4-320, 4-321, 4-322, 4-323, 4-325, 4-326, 4-330, 4-331, 4-350, 4-351, 4-362, 4-364, 4-370,
    4-371, 4-381, 4-386, 4-387, 4-390, 4-391, 4-393, 4-398, 4-399, 4-403, 4-416, 4-422, 4-423, 4-424, 4-425,
    4-432, 4-433, 4-435, 4-436, 4-437, 4-438, 4-445, 4-451, 4-452, 4-453, 4-456, 4-468, 4-469, 4-472, 4-473,
    4-476, 4-491, 4-503, 4-515, 4-516, 4-517, 4-518, 4-528, 4-529, 4-530, 4-534, 4-535, 4-536, 4-541, 4-542,
    4-544, 4-557, 4-585, 4-586, 4-594, 4-595, 4-604, 4-606, 4-607, 4-609, 4-612, 4-622, 5-3, 5-6, 5-9, 5-10, 5-11,
    5-12, 5-14, 5-15, 5-18, 5-19, 5-25, 5-26, 5-29, 5-31, 5-35, 5-36, 5-38, 5-40, 5-46, 5-48, 5-50
additional temporary workspace (ATWS); 2-15, 2-18, 2-21, 2-29, 2-30, 2-31, 2-38, 2-44, 2-46, 4-37, 4-43, 4-44,
    4-54, 4-60, 4-114, 4-127, 4-131, 4-155, 4-156, 4-160, 4-161, 4-162, 4-164, 4-166, 4-204, 4-206, 4-252, 4-259,
    4-269, 4-270, 4-277, 4-279, 4-295, 4-296, 4-329, 4-330, 4-343, 4-344, 4-345, 4-346, 4-347, 4-348, 4-349,
    4-350, 4-351, 4-358, 4-362, 4-365, 4-386, 4-387, 4-389, 4-390, 4-393, 4-394, 4-396, 4-400, 4-405, 4-406,
    4-409, 4-416, 4-417, 4-420, 4-424, 4-425, 4-426, 4-428, 4-433, 4-435, 4-453, 4-454, 4-457, 4-458, 4-459,
    4-462, 4-467, 4-468, 4-469, 4-470, 4-473, 4-476, 4-478, 4-499, 4-544, 4-595, 4-608, 5-11, 5-23, 5-26, 5-27,
    5-31, 5-36, 5-47, 5-49, 5-50
Advisory Council on Historic Preservation (ACHP); 1-23, 1-26, 4-515, 4-538, 4-544, 4-545, 5-51
air quality control regions (AQCR); 4-546, 4-592, 4-593, 4-616
all-terrain vehicles (ATV)/off-highway vehicles (OHV); 2-31, 4-159, 4-252, 4-300, 4-351, 4-388, 4-432
```

American Community Survey (ACS); 4-482, 4-487

Appalachian National Scenic Trail (ANST); 1-9, 1-18, 1-19, 1-24, 1-25, 1-26, 2-1, 2-4, 2-28, 2-38, 2-41, 2-42, 2-47, 2-48, 2-50, 3-9, 3-10, 3-13, 3-18, 3-21, 3-22, 3-23, 3-28, 3-30, 3-31, 3-33, 3-61, 4-120, 4-126, 4-384, 4-386, 4-388, 4-396, 4-421, 4-424, 4-425, 4-428, 4-435, 4-437, 4-445, 4-447, 4-449, 4-457, 4-458, 4-459, 4-460, 4-461, 4-462, 4-465, 4-466, 4-469, 4-471, 4-472, 4-475, 4-476, 4-478, 4-479, 4-480, 4-481, 4-491, 4-500, 4-520, 4-523, 4-526, 4-537, 4-538, 4-541, 4-542, 4-544, 4-568, 4-569, 4-577, 4-585, 4-594, 4-612, 4-613, 5-9, 5-27, 5-28, 5-33, 5-38, 5-45, 5-50

Appalachian Trail Conservancy (ATC); 1-9, 1-24, 4-461, 4-465, 4-469, 4-612, 4-613, 5-27

aquifer; 1-16, 2-42, 4-19, 4-75, 4-77, 4-78, 4-94, 4-95, 4-97, 4-99, 4-100, 4-177, 4-207, 4-293, 4-298, 4-334, 4-339, 4-604, 4-605, 4-631, 5-9, 5-17

Archaeological Resources Protection Act (ARPA); 4-515, 4-541, 4-543, 4-544, 4-615

area of potential effect (APE); 4-516, 4-517, 4-518, 4-519, 4-520, 4-521, 4-522, 4-526, 4-527, 4-528, 4-529, 4-530, 4-531, 4-534, 4-535, 4-536, 4-537, 4-538, 4-539, 4-541, 4-542, 4-544, 4-592, 4-614, 4-615, 5-31, 5-32, 5-37

Army Compatible Use Buffer (ACUB); 3-37, 3-39, 4-401

Assessment, Cleanup and Redevelopment Exchange System (ACRES); 4-80, 4-91, 4-411, 4-413, 5-26

Atlantic States Marine Fisheries Commission (ASMFC); 4-283

Bald and Golden Eagle Protection Act (BGEPA); 1-10, 1-22, 1-23, 4-178, 4-609

Best Available Control Technology (BACT); 4-548, 4-549, 4-550, 4-555, 5-33

Best in Class Steep Slope Management Program (BIC Team); 4-28, 4-29, 4-30, 4-39, 4-40, 4-42, 4-46, 4-61, 4-154, 4-231, 4-252, 4-442, 4-448, 4-603, 5-4, 5-5, 5-13, 5-44

Biological Assessment (BA); 4-74, 4-158, 4-245, 4-290, 4-321, 4-323, 4-366, 4-611, 5-21, 5-23

Biological Evaluation (BE); 4-128, 4-163, 4-293, 4-313, 4-326, 4-327, 4-328, 4-331, 4-366, 4-440, 4-442, 5-24

Bird Conservation Regions (BCR); 4-179

Birds of Conservation Concern (BCC); 4-178, 4-179, 4-183, 5-15, 5-46

blasting; 1-16, 1-17, 1-18, 2-33, 2-34, 2-35, 2-48, 4-4, 4-5, 4-6, 4-7, 4-12, 4-18, 4-20, 4-36, 4-37, 4-42, 4-43, 4-44, 4-46, 4-55, 4-56, 4-63, 4-94, 4-98, 4-100, 4-113, 4-119, 4-129, 4-172, 4-173, 4-177, 4-178, 4-207, 4-210, 4-213, 4-214, 4-215, 4-216, 4-236, 4-251, 4-253, 4-254, 4-258, 4-260, 4-267, 4-274, 4-281, 4-288, 4-291, 4-298, 4-299, 4-300, 4-301, 4-302, 4-309, 4-334, 4-339, 4-594, 4-603, 4-610, 5-3, 5-17, 5-18, 5-22, 5-35

Blue Ridge Parkway (BRP); 1-18, 1-19, 1-24, 1-25, 2-1, 2-4, 2-28, 2-29, 2-41, 2-42, 2-47, 2-48, 2-50, 3-9, 3-10, 3-21, 3-22, 3-23, 3-28, 3-30, 3-31, 3-33, 3-61, 4-39, 4-99, 4-120, 4-126, 4-127, 4-141, 4-158, 4-160, 4-164, 4-379, 4-384, 4-386, 4-388, 4-397, 4-408, 4-419, 4-420, 4-421, 4-423, 4-425, 4-449, 4-462, 4-463, 4-466, 4-469, 4-471, 4-475, 4-476, 4-477, 4-478, 4-479, 4-481, 4-491, 4-515, 4-516, 4-520, 4-523, 4-526, 4-537, 4-538, 4-541, 4-544, 4-568, 4-569, 4-570, 4-577, 4-585, 4-612, 5-9, 5-12, 5-27, 5-28, 5-31, 5-33, 5-38, 5-45, 5-50, 5-51

Central Virginia Seismic Zone (CVSZ); 4-24, 4-25

Certificate of Public Convenience and Necessity (Certificate); 1-1, 1-6, 1-11, 1-20, 1-25, 1-27, 1-28, 1-29, 1-30, 1-31, 2-53, 2-54, 3-3, 3-28, 4-1, 4-372, 4-377, 4-379, 4-400, 4-403, 4-414, 4-578, 5-43

Clean Air Act (CAA); 1-10, 1-11, 1-22, 1-23, 4-550, 4-551, 4-555, 4-563, 4-616, 4-622

Clean Power Plan (CPP); 4-622

Clean Water Act (CWA); 1-9, 1-10, 1-11, 1-22, 1-25, 1-27, 1-28, 1-30, 1-31, 3-1, 4-109, 4-130, 4-140, 4-366

Climate Change Vulnerability Index (CCVI); 4-332

Coastal Zone Management Act (CZMA); 1-22, 1-23, 4-411, 4-625, 5-26, 5-49

cold water fisheries (CWF); 4-108, 4-109, 4-210, 4-212, 4-213, 4-214, 4-215, 4-241, 5-20

Comprehensive Environmental Response, Compensation, and Liability Information System (CERCLIS); 4-80, 4-91, 4-411, 4-413, 5-26

compressor station; 1-2, 1-8, 1-18, 1-19, 2-1, 2-5, 2-6, 2-7, 2-8, 2-9, 2-11, 2-12, 2-14, 2-16, 2-17, 2-18, 2-26, 2-48, 2-49, 2-50, 2-57, 2-58, 2-59, 3-4, 3-5, 3-6, 3-8, 3-9, 3-10, 3-11, 3-42, 3-44, 3-48, 3-51, 3-54, 3-58, 3-59, 3-60, 3-61, 3-62, 4-31, 4-99, 4-102, 4-105, 4-106, 4-156, 4-187, 4-203, 4-204, 4-210, 4-212, 4-214, 4-215, 4-225, 4-342, 4-344, 4-345, 4-346, 4-347, 4-348, 4-349, 4-370, 4-421, 4-422, 4-423, 4-467, 4-469, 4-488, 4-490, 4-491, 4-500, 4-505, 4-506, 4-512, 4-513, 4-514, 4-516, 4-517, 4-518, 4-520, 4-529, 4-530, 4-534, 4-538, 4-545, 4-546, 4-547, 4-548, 4-549, 4-550, 4-551, 4-553, 4-554, 4-555, 4-556, 4-557, 4-558, 4-559, 4-560, 4-561, 4-562, 4-563, 4-564, 4-565, 4-570, 4-571, 4-572, 4-573, 4-574, 4-575, 4-577, 4-585, 4-586, 4-591, 4-592, 4-593, 4-594, 4-597, 4-598, 4-599, 4-609, 4-612, 4-616, 4-617, 4-630, 5-18, 5-27, 5-29, 5-30, 5-32, 5-33, 5-34, 5-36, 5-38, 5-51, 5-52

conservation easement; 1-18, 3-23, 3-37, 3-39, 3-48, 3-52, 3-55, 3-56, 4-133, 4-202, 4-269, 4-357, 4-394, 4-401, 4-403, 4-406, 4-461, 4-538, 5-39, 5-43

```
Conservation Reserve Enhancement Program (CREP); 4-357, 4-358
```

Conservation Reserve Program (CRP); 4-357, 4-358

```
construction workforce/personnel; 2-15, 2-26, 2-36, 2-48, 2-51, 3-23, 4-20, 4-61, 4-114, 4-119, 4-160, 4-233, 4-269, 4-322, 4-326, 4-371, 4-387, 4-389, 4-392, 4-394, 4-395, 4-396, 4-398, 4-399, 4-400, 4-405, 4-406, 4-409, 4-412, 4-416, 4-417, 4-420, 4-430, 4-432, 4-459, 4-484, 4-487, 4-488, 4-491, 4-492, 4-494, 4-496, 4-497, 4-499, 4-500, 4-507, 4-508, 4-583, 4-584, 4-603, 4-604, 4-614, 5-4, 5-13, 5-25, 5-28, 5-29, 5-39, 5-41, 5-44, 5-49
```

```
Construction, Operations, and Maintenance Plan (COM Plan); 2-28, 2-31, 2-33, 2-38, 2-46, 2-53, 2-54, 4-37, 4-38, 4-55, 4-58, 4-61, 4-66, 4-69, 4-73, 4-74, 4-121, 4-124, 4-125, 4-127, 4-129, 4-140, 4-154, 4-158, 4-162, 4-163, 4-165, 4-166, 4-167, 4-168, 4-169, 4-204, 4-206, 4-207, 4-241, 4-244, 4-259, 4-270, 4-277, 4-293, 4-313, 4-328, 4-331, 4-343, 4-350, 4-367, 4-382, 4-424, 4-427, 4-430, 4-431, 4-432, 4-438, 4-440, 4-441, 4-442, 4-443, 4-444, 4-447, 4-448, 4-449, 4-450, 4-452, 4-453, 4-459, 4-466, 4-467, 4-475, 4-613, 4-622, 5-6, 5-10, 5-11, 5-13, 5-14, 5-20, 5-24, 5-27, 5-28
```

Corridor Closed Depressions/Features (cCDs); 4-10, 4-12, 4-13, 4-15, 4-16

Council on Environmental Quality (CEQ); 1-6, 1-10, 1-20, 1-21, 2-26, 2-53, 4-407, 4-511, 4-591, 4-595, 4-621, 5-37

day-night sound level (Ldn); 4-514, 4-564, 4-565, 4-569, 4-570, 4-571, 4-572, 4-573, 4-574, 4-575, 4-576, 4-617, 5-34, 5-35, 5-51, 5-52

decibels (dB); 4-6, 4-203, 4-462, 4-566, 4-569

decibels on the A-weighted scale (dBA); 4-203, 4-565, 4-567, 4-569, 4-570, 4-571, 4-572, 4-573, 4-574, 4-575, 4-576, 4-617, 4-630, 5-33, 5-34, 5-35, 5-51, 5-52

dust; 1-18, 4-63, 4-121, 4-124, 4-129, 4-237, 4-239, 4-252, 4-321, 4-350, 4-352, 4-382, 4-392, 4-394, 4-395, 4-398, 4-503, 4-513, 4-514, 4-556, 4-557, 4-577, 4-601, 4-615, 4-617, 5-10, 5-20, 5-29, 5-30, 5-32, 5-45

electrical resistivity imaging (ERI); 4-12, 4-18, 4-177, 4-254, 4-257, 4-260, 4-267, 4-276, 4-300, 4-301, 5-2, 5-3, 5-22, 5-44, 5-47, 5-48

emergency response; 1-18, 1-19, 4-98, 4-362, 4-382, 4-457, 4-496, 4-497, 4-578, 4-583, 4-584, 4-585

eminent domain; 1-17, 1-20, 2-19, 4-372, 4-373, 4-379, 5-1, 5-40, 5-43

Endangered Species Act (ESA); 1-10, 1-22, 1-25, 1-26, 4-122, 4-133, 4-157, 4-158, 4-171, 4-177, 4-178, 4-179, 4-185, 4-186, 4-210, 4-215, 4-216, 4-217, 4-218, 4-219, 4-220, 4-221, 4-222, 4-223, 4-224, 4-228, 4-230, 4-231, 4-232, 4-235, 4-236, 4-237, 4-238, 4-244, 4-245, 4-246, 4-247, 4-248, 4-250, 4-251, 4-252, 4-253, 4-269, 4-270, 4-280, 4-282, 4-283, 4-285, 4-286, 4-288, 4-289, 4-290, 4-291, 4-292, 4-293, 4-301, 4-302, 4-303, 4-304, 4-306, 4-307, 4-308, 4-309, 4-310, 4-311, 4-312, 4-313, 4-315, 4-321, 4-322, 4-326, 4-332, 4-333, 4-334, 4-335, 4-338, 4-340, 4-341, 4-342, 4-366, 4-442, 4-594, 4-606, 4-610, 4-611, 4-625, 4-627, 5-1, 5-14, 5-19, 5-20, 5-21, 5-23, 5-24, 5-36, 5-46, 5-47, 5-48

Environmental Conservation Online System (ECOS); 4-250

Environmental Inspector (EI); 2-33, 2-47, 2-51, 2-52, 2-53, 4-20, 4-33, 4-36, 4-42, 4-47, 4-61, 4-73, 4-98, 4-116, 4-136, 4-166, 4-187, 4-250, 4-269, 4-328, 4-330, 4-365, 4-412, 5-39, 5-41, 5-42

environmental justice; 1-6, 1-18, 1-21, 4-511, 4-512, 4-513, 4-514, 4-593, 4-613, 4-625, 5-30, 5-31

equivalent sound level (Leq); 4-564

```
erosion control; 2-33, 2-37, 2-39, 2-45, 2-46, 2-47, 2-48, 2-52, 2-55, 2-56, 3-9, 4-19, 4-57, 4-58, 4-63, 4-65, 4-66, 4-68, 4-72, 4-73, 4-97, 4-99, 4-104, 4-114, 4-115, 4-125, 4-127, 4-129, 4-138, 4-140, 4-154, 4-159, 4-166, 4-210, 4-225, 4-231, 4-232, 4-234, 4-240, 4-242, 4-261, 4-269, 4-282, 4-285, 4-289, 4-293, 4-311, 4-312, 4-313, 4-322, 4-324, 4-329, 4-330, 4-331, 4-342, 4-355, 4-356, 4-367, 4-370, 4-430, 4-431, 4-432, 4-593, 4-603, 4-606, 5-6, 5-7, 5-8, 5-10, 5-11, 5-13, 5-20
```

erosion; 1-16, 1-17, 2-27, 2-33, 2-37, 2-38, 2-39, 2-45, 2-46, 2-47, 2-48, 2-52, 2-55, 2-56, 3-9, 3-18, 4-10, 4-19, 4-30, 4-31, 4-32, 4-35, 4-50, 4-51, 4-52, 4-56, 4-57, 4-58, 4-62, 4-63, 4-64, 4-65, 4-66, 4-68, 4-70, 4-71, 4-72, 4-73, 4-74, 4-75, 4-96, 4-97, 4-99, 4-104, 4-114, 4-115, 4-118, 4-120, 4-124, 4-125, 4-127, 4-128, 4-129, 4-130, 4-136, 4-137, 4-138, 4-140, 4-144, 4-154, 4-159, 4-166, 4-210, 4-225, 4-230, 4-231, 4-232, 4-234, 4-235, 4-237, 4-240, 4-242, 4-251, 4-252, 4-253, 4-259, 4-261, 4-269, 4-282, 4-285, 4-289, 4-293, 4-298, 4-299, 4-301, 4-310, 4-311, 4-312, 4-313, 4-322, 4-323, 4-324, 4-325, 4-329, 4-330, 4-331, 4-342, 4-350, 4-355, 4-356, 4-357, 4-367, 4-370, 4-388, 4-430, 4-431, 4-432, 4-438, 4-442, 4-449, 4-593, 4-601, 4-603, 4-604, 4-606, 4-607, 4-610, 4-620, 5-5, 5-6, 5-7, 5-8, 5-10, 5-11, 5-13, 5-18, 5-19, 5-20

Essential Fish Habitat (EFH); 1-23, 4-215, 4-225, 4-226, 4-227, 4-228, 4-624, 4-627, 5-17

Estuarine intertidal emergent (E2E); 4-132

Farm Service Agency (FSA); 4-357, 4-358, 4-359, 4-628, 5-25

Federal Emergency Management Agency (FEMA); 4-23

Federal Highway Administration (FHA); 3-18, 5-50, 4-389, 4-396, 4-419, 4-420, 4-567

FERC's Upland Erosion Control, Revegetation, and Maintenance Plan (FERC Plan); 2-27, 2-28, 2-33, 2-56, 4-55, 4-65, 4-69, 4-94, 4-97, 4-98, 4-99, 4-115, 4-118, 4-119, 4-120, 4-124, 4-127, 4-130, 4-153, 4-154, 4-182, 4-201, 4-205, 4-228, 4-230, 4-231, 4-234, 4-235, 4-236, 4-237, 4-240, 4-244, 4-282, 4-285, 4-289, 4-292, 4-303, 4-312, 4-313, 4-342, 4-351, 4-358, 4-442, 4-448, 4-467, 4-475, 4-502, 4-593, 4-603, 4-610, 5-6, 5-8, 5-10, 5-14, 5-15, 5-16, 5-20, 5-29, 5-40

FERC's Wetland and Waterbody Construction and Mitigation Procedures (FERC Procedures); 2-27, 2-28, 2-29, 2-30, 2-31, 2-33, 2-34, 2-37, 2-38, 2-39, 2-44, 2-55, 2-56, 2-59, 3-18, 4-69, 4-94, 4-97, 4-98, 4-99, 4-114, 4-115, 4-118, 4-119, 4-120, 4-121, 4-124, 4-125, 4-127, 4-130, 4-136, 4-139, 4-140, 4-154, 4-164, 4-165, 4-182, 4-201, 4-228, 4-230, 4-231, 4-234, 4-235, 4-236, 4-237, 4-240, 4-244, 4-269, 4-282, 4-285, 4-289, 4-292, 4-303, 4-312, 4-313, 4-342, 4-407, 4-418, 4-428, 4-442, 4-448, 4-467, 4-603, 4-606, 4-610, 4-613, 5-2, 5-8, 5-10, 5-14, 5-15, 5-16, 5-20, 5-43

Fire Prevention and Suppression Plan (Fire Plan); 2-28, 2-33, 4-154, 4-160, 4-165, 4-258, 4-268, 4-276, 4-343, 4-352, 4-367, 4-369, 4-382, 4-399, 4-459, 4-557, 5-32

Forest Plan; 3-19, 3-21, 4-72, 4-125, 4-127, 4-128, 4-129, 4-140, 4-169, 4-206, 4-270, 4-277, 4-436, 4-439, 4-444, 4-446, 4-447, 4-466, 5-10, 5-11

Forest Service Manual (FSM); 1-8, 4-66, 4-75, 4-326, 4-327, 4-350, 4-428, 4-452

Forest Service System Trail (FST); 4-471, 4-472, 4-473, 4-474, 4-475

forested wetland; 4-132, 4-137, 4-138, 4-140, 4-141, 4-142, 4-174, 4-316, 4-343, 4-607, 5-10, 5-11

George Washington National Forest (GWNF); 1-8, 1-9, 1-19, 1-26, 1-32, 2-1, 2-16, 2-17, 2-18, 2-28, 2-30, 2-37, 3-9, 3-10, 3-13, 3-18, 3-19, 3-21, 3-33, 3-52, 4-40, 4-42, 4-43, 4-44, 4-45, 4-46, 4-47, 4-50, 4-51, 4-55, 4-56, 4-66, 4-67, 4-69, 4-72, 4-73, 4-74, 4-99, 4-114, 4-121, 4-125, 4-127, 4-128, 4-129, 4-140, 4-141, 4-146, 4-148, 4-149, 4-150, 4-158, 4-159, 4-160, 4-162, 4-163, 4-164, 4-165, 4-167, 4-168, 4-169, 4-204, 4-206, 4-207, 4-220, 4-231, 4-237, 4-240, 4-241, 4-243, 4-246, 4-250, 4-255, 4-259, 4-261, 4-262, 4-270, 4-271, 4-277,

AA-4

```
4-279, 4-283, 4-286, 4-289, 4-292, 4-293, 4-301, 4-303, 4-313, 4-315, 4-316, 4-317, 4-321, 4-323, 4-325, 4-326, 4-327, 4-330, 4-331, 4-335, 4-336, 4-339, 4-351, 4-382, 4-383, 4-386, 4-388, 4-396, 4-402, 4-416, 4-421, 4-423, 4-424, 4-425, 4-426, 4-427, 4-428, 4-429, 4-430, 4-431, 4-432, 4-433, 4-435, 4-436, 4-437, 4-438, 4-439, 4-444, 4-445, 4-446, 4-447, 4-449, 4-450, 4-451, 4-452, 4-453, 4-454, 4-455, 4-456, 4-457, 4-458, 4-459, 4-460, 4-462, 4-463, 4-464, 4-465, 4-466, 4-469, 4-470, 4-471, 4-472, 4-473, 4-474, 4-475, 4-476, 4-478, 4-481, 4-515, 4-516, 4-537, 4-541, 4-542, 4-543, 4-544, 4-577, 4-586, 4-602, 4-611, 4-612, 4-622, 4-626, 4-627, 4-628, 4-629, 4-630, 5-5, 5-7, 5-9, 5-11, 5-12, 5-14, 5-17, 5-18, 5-20, 5-24, 5-25, 5-26, 5-27, 5-28, 5-31, 5-36, 5-38, 5-46, 5-50
```

global warming potential (GWP); 4-547, 4-620

greenhouse gas (GHG); 1-19, 4-547, 4-549, 4-550, 4-553, 4-564, 4-616, 4-617, 4-618, 4-619, 4-620, 4-621, 4-622

Habitat Equivalency Analysis (HEA); 4-201

```
habitat; 1-11, 1-12, 1-17, 1-19, 1-22, 1-23, 2-33, 2-52, 3-13, 3-14, 3-15, 3-19, 3-27, 4-16, 4-19, 4-56, 4-100, 4-105, 4-109, 4-113, 4-114, 4-130, 4-132, 4-133, 4-134, 4-137, 4-138, 4-141, 4-142, 4-143, 4-144, 4-145, 4-146, 4-147, 4-148, 4-149, 4-150, 4-152, 4-154, 4-157, 4-161, 4-162, 4-163, 4-164, 4-165, 4-166, 4-167, 4-170, 4-171, 4-172, 4-173, 4-174, 4-175, 4-176, 4-177, 4-179, 4-180, 4-181, 4-182, 4-183, 4-184, 4-185, 4-186, 4-187, 4-188, 4-189, 4-190, 4-194, 4-200, 4-201, 4-202, 4-204, 4-205, 4-206, 4-207, 4-208, 4-211, 4-212, 4-213, 4-215, 4-216, 4-217, 4-218, 4-219, 4-220, 4-221, 4-222, 4-223, 4-224, 4-225, 4-227, 4-229, 4-231, 4-232, 4-233, 4-234, 4-236, 4-237, 4-241, 4-242, 4-243, 4-244, 4-245, 4-246, 4-247, 4-252, 4-253, 4-254, 4-255, 4-257, 4-258, 4-259, 4-260, 4-261, 4-262, 4-263, 4-264, 4-265, 4-266, 4-267, 4-268, 4-269, 4-271, 4-273, 4-274, 4-275, 4-276, 4-277, 4-278, 4-279, 4-280, 4-281, 4-282, 4-283, 4-284, 4-285, 4-286, 4-287, 4-288, 4-289, 4-290, 4-291, 4-292, 4-293, 4-294, 4-298, 4-300, 4-301, 4-302, 4-303, 4-304, 4-305, 4-306, 4-307, 4-308, 4-312, 4-313, 4-314, 4-315, 4-316, 4-317, 4-318, 4-319, 4-320, 4-321, 4-322, 4-325, 4-326, 4-327, 4-328, 4-332, 4-334, 4-335, 4-336, 4-337, 4-338, 4-339, 4-340, 4-341, 4-342, 4-357, 4-360, 4-363, 4-365, 4-367, 4-369, 4-396, 4-400, 4-401, 4-404, 4-408, 4-424, 4-431, 4-432, 4-434, 4-437, 4-438, 4-443, 4-445, 4-461, 4-499, 4-594, 4-601, 4-602, 4-607, 4-608, 4-609, 4-610, 4-619, 4-623, 5-1, 5-9, 5-12, 5-14, 5-15, 5-16, 5-17, 5-18, 5-20, 5-21, 5-22, 5-23, 5-24, 5-36, 5-37, 5-47, 5-48
```

hazardous air pollutants (HAPs); 4-550, 4-551, 4-555, 4-559, 4-621, 5-32

high consequence area (HCA); 4-579, 4-581

high quality streams (HQS); 4-212, 4-242

High Quality Waters (HQ); 4-108, 4-109, 4-210, 4-212, 4-214, 4-215

```
horizontal directional drill (HDD); 1-17, 1-19, 2-1, 2-4, 2-21, 2-28, 2-29, 2-30, 2-31, 2-41, 2-42, 2-43, 2-45, 2-47, 2-48, 2-50, 3-19, 3-21, 3-23, 3-27, 3-30, 3-31, 3-33, 3-35, 3-52, 3-53, 3-55, 3-57, 4-80, 4-84, 4-86, 4-90, 4-97, 4-104, 4-113, 4-115, 4-116, 4-117, 4-118, 4-120, 4-121, 4-125, 4-126, 4-129, 4-133, 4-138, 4-154, 4-156, 4-160, 4-203, 4-218, 4-219, 4-221, 4-222, 4-223, 4-224, 4-225, 4-232, 4-233, 4-235, 4-237, 4-244, 4-252, 4-258, 4-268, 4-281, 4-282, 4-284, 4-285, 4-288, 4-291, 4-292, 4-302, 4-304, 4-309, 4-310, 4-311, 4-312, 4-326, 4-331, 4-341, 4-342, 4-349, 4-350, 4-379, 4-382, 4-384, 4-385, 4-390, 4-393, 4-394, 4-397, 4-398, 4-399, 4-405, 4-407, 4-417, 4-418, 4-419, 4-420, 4-421, 4-426, 4-428, 4-435, 4-449, 4-457, 4-458, 4-459, 4-460, 4-461, 4-462, 4-463, 4-469, 4-475, 4-476, 4-478, 4-481, 4-491, 4-500, 4-522, 4-523, 4-524, 4-526, 4-538, 4-541, 4-543, 4-544, 4-567, 4-568, 4-569, 4-570, 4-577, 4-585, 4-606, 4-613, 4-615, 5-9, 5-18, 5-19, 5-23, 5-27, 5-28, 5-29, 5-31, 5-33, 5-45, 5-47, 5-48, 5-50, 5-51
```

Horizontal Directional Drill Drilling Fluid Monitoring, Operations, and Contingency Plan (HDD Plan); 2-28, 2-42, 4-116, 4-154, 4-225, 4-233, 4-244, 4-282, 4-285, 4-288, 4-291, 4-302, 4-310, 4-331, 4-342, 4-382, 4-398, 4-459, 5-9, 5-19

AA-5

hydrostatic testing; 1-10, 1-17, 1-19, 2-21, 2-31, 2-37, 2-48, 4-20, 4-94, 4-96, 4-120, 4-121, 4-122, 4-124, 4-127, 4-129, 4-137, 4-212, 4-216, 4-218, 4-225, 4-237, 4-239, 4-253, 4-299, 4-310, 4-399, 4-491, 4-566, 4-567, 4-579, 4-604, 5-10, 5-20, 5-33

Important Bird Areas (IBA); 4-179, 4-180, 4-181, 4-402, 4-627

Information for Planning and Conservation (IPaC); 4-250, 4-255, 4-260, 4-262, 4-271, 4-278, 4-280, 4-287, 4-294, 4-304, 4-305, 4-306, 4-307, 4-308, 4-316, 4-317, 4-318, 4-319, 4-320

Intergovernmental Panel on Climate Change (IPCC); 4-618

Interstate Natural Gas Associate of America (INGAA); 3-9, 4-29, 4-39, 4-428, 4-504, 4-505

Intertidal unconsolidated shore wetlands (E2U); 4-132

Invasive Species Management Plan (ISMP); 4-138, 4-157, 4-158, 4-238, 5-14, 5-20, 5-45

Karst Review Area (KRA); 4-10, 4-11, 4-12, 4-13, 4-16, 4-294

Karst Terrain Assessment, Construction, Monitoring, and Mitigation Plan (Karst Mitigation Plan); 2-28, 2-45, 4-8, 4-18, 4-19, 4-22, 4-96, 4-99, 4-124, 4-177, 4-207, 4-253, 4-257, 4-260, 4-267, 4-276, 4-298, 4-300, 4-301, 4-331, 4-334, 4-339, 4-342, 4-603, 4-605, 5-1, 5-2, 5-8, 5-15, 5-17, 5-22

karst; 1-16, 1-19, 1-21, 2-45, 3-1, 3-9, 3-10, 3-21, 3-48, 3-50, 3-52, 3-53, 4-2, 4-3, 4-4, 4-6, 4-7, 4-8, 4-10, 4-11, 4-12, 4-13, 4-14, 4-15, 4-16, 4-18, 4-19, 4-20, 4-21, 4-22, 4-23, 4-40, 4-42, 4-47, 4-48, 4-77, 4-80, 4-86, 4-90, 4-94, 4-95, 4-96, 4-97, 4-98, 4-99, 4-120, 4-124, 4-143, 4-144, 4-149, 4-158, 4-163, 4-164, 4-176, 4-177, 4-206, 4-207, 4-216, 4-253, 4-254, 4-255, 4-257, 4-260, 4-261, 4-264, 4-267, 4-269, 4-273, 4-276, 4-293, 4-294, 4-298, 4-299, 4-300, 4-301, 4-330, 4-334, 4-336, 4-339, 4-388, 4-402, 4-437, 4-583, 4-592, 4-594, 4-603, 4-605, 4-609, 5-1, 5-2, 5-3, 5-4, 5-7, 5-8, 5-13, 5-15, 5-17, 5-22, 5-36, 5-38, 5-44, 5-45, 5-46, 5-47, 5-48

Key Observation Points (KOP); 4-392, 4-421, 4-465, 4-466, 4-471, 4-472, 4-479, 4-480

Land and Resources Management Plan (LRMP); 1-7, 1-8, 1-9, 1-15, 1-23, 1-26, 4-1, 4-50, 4-51, 4-64, 4-125, 4-325, 4-327, 4-328, 4-430, 4-433, 4-435, 4-438, 4-439, 4-440, 4-441, 4-443, 4-444, 4-445, 4-446, 4-447, 4-450, 4-453, 4-454, 4-456, 4-466, 4-466, 4-467, 4-473, 4-538, 4-622, 5-7, 5-24

Land and Water Conservation Fund (LWCF); 1-12, 4-391, 4-392, 4-396

Land Resource Region (LRR); 4-48, 4-626

leaking underground storage tanks (LUSTs); 4-80, 4-90, 4-92, 4-93, 4-118, 4-412, 5-8

light detecting and ranging data (LiDAR); 2-43, 4-10, 4-12, 4-13, 4-15, 4-16, 4-22, 4-26, 4-27, 4-38, 4-44, 4-96, 5-2, 5-4, 5-44

liquefied natural gas (LNG); 1-5, 3-9, 3-10, 3-61, 4-504, 5-38

livestock water supply (LWS); 4-108

Magnuson-Stevens Fishery Conservation and Management Act (MSA); 1-22, 1-23, 4-225

Major Land Resource Area (MLRA); 4-48, 4-49, 4-626

Management Indicator Species (MIS); 1-17, 4-207, 4-215, 4-327, 4-332, 4-335, 4-455, 4-456, 4-611, 5-24

Marine Mammal Protection Act (MMPA); 1-25, 4-246, 4-325, 4-326, 4-625, 5-23

Maximum Achievable Control Technology (MACT); 4-556

maximum allowable operating pressure (MAOP); 2-5, 2-6, 4-121, 4-579

Memorandum of Agreement (MOA); 1-9, 4-413, 4-462, 4-543, 4-615

metering and regulating station (M&R); 1-2, 1-8, 2-1, 2-6, 2-7, 2-8, 2-9, 2-14, 2-16, 2-17, 2-18, 2-26, 2-48, 2-50, 2-58, 2-59, 3-8, 3-14, 3-17, 3-52, 3-55, 3-60, 4-31, 4-102, 4-105, 4-118, 4-156, 4-187, 4-214, 4-344, 4-345, 4-346, 4-347, 4-349, 4-370, 4-411, 4-421, 4-422, 4-423, 4-467, 4-469, 4-488, 4-490, 4-517, 4-518, 4-520, 4-529, 4-534, 4-551, 4-556, 4-557, 4-558, 4-559, 4-572, 4-575, 4-576, 4-598, 4-599, 4-616, 4-630, 5-27, 5-35

methane (CH₄); 1-16, 4-22, 4-118, 4-462, 4-513, 4-547, 4-551, 4-558, 4-564, 4-577, 4-578, 4-619, 4-620, 5-30

Migratory Bird Treaty Act (MBTA); 1-10, 1-22, 1-23, 4-178, 4-609

Monongahela National Forest (MNF); 1-8, 1-9, 1-11, 1-19, 1-26, 2-1, 2-18, 2-24, 2-28, 2-30, 2-37, 3-9, 3-10, 3-18, 3-19, 3-52, 4-30, 4-36, 4-37, 4-40, 4-41, 4-42, 4-45, 4-46, 4-50, 4-51, 4-55, 4-56, 4-66, 4-67, 4-68, 4-69, 4-73, 4-74, 4-99, 4-114, 4-121, 4-125, 4-127, 4-129, 4-141, 4-143, 4-159, 4-160, 4-161, 4-162, 4-164, 4-165, 4-168, 4-169, 4-175, 4-176, 4-182, 4-202, 4-204, 4-205, 4-206, 4-207, 4-210, 4-215, 4-216, 4-231, 4-240, 4-241, 4-242, 4-246, 4-250, 4-255, 4-259, 4-262, 4-264, 4-269, 4-270, 4-271, 4-277, 4-279, 4-280, 4-283, 4-286, 4-289, 4-292, 4-293, 4-303, 4-313, 4-315, 4-317, 4-320, 4-321, 4-323, 4-324, 4-325, 4-326, 4-327, 4-328, 4-330, 4-331, 4-332, 4-351, 4-382, 4-383, 4-386, 4-388, 4-390, 4-416, 4-423, 4-424, 4-425, 4-426, 4-427, 4-428, 4-429, 4-430, 4-431, 4-432, 4-433, 4-434, 4-435, 4-436, 4-439, 4-440, 4-441, 4-442, 4-443, 4-446, 4-452, 4-453, 4-454, 4-455, 4-456, 4-457, 4-663, 4-644, 4-65, 4-466, 4-467, 4-668, 4-499, 4-515, 4-516, 4-537, 4-541, 4-542, 4-544, 4-577, 4-586, 4-598, 4-602, 4-611, 4-612, 4-622, 4-626, 4-627, 4-628, 4-629, 5-5, 5-7, 5-9, 5-11, 5-17, 5-18, 5-20, 5-23, 5-24, 5-25, 5-26, 5-27, 5-28, 5-31, 5-36, 5-38, 5-50

Mountain Valley Pipeline (MVP); 1-3, 1-19, 3-5, 3-6, 3-7, 3-8, 3-9, 3-10, 3-61, 4-597, 4-600, 4-606, 4-610, 4-613, 4-615, 4-616, 4-617, 4-622, 5-38

Multiple-Use Sustained-Yield Act of 1960 (MUSYA); 4-432

National Ambient Air Quality Standards (NAAQS); 4-546, 4-547, 4-551, 4-552, 4-560, 4-561, 4-562, 4-563, 4-564

National Bald Eagle Management Guidelines (NBEMG); 4-182

National Emission Standard for Hazardous Air Pollutants (NESHAP); 4-551

National Environmental Policy Act (NEPA); 1-1, 1-6, 1-7, 1-10, 1-13, 1-21, 2-53, 3-1, 4-41, 4-246, 4-373, 4-511, 4-591, 4-595, 4-602, 4-621, 5-37

National Forest Management Act of 1976 (NFMA); 1-7, 1-22, 1-23, 4-327, 4-432, 4-439, 5-28

National Forest System (NFS); 1-7, 1-8, 1-9, 1-17, 1-18, 1-21, 1-23, 1-26, 2-4, 2-6, 2-7, 2-8, 2-9, 2-11, 2-12, 2-13, 2-14, 2-15, 2-18, 2-19, 2-20, 2-21, 2-24, 2-25, 2-26, 2-30, 2-31, 2-33, 2-35, 2-36, 2-37, 2-38, 2-42, 2-44, 2-50, 2-52, 2-53, 2-54, 2-55, 2-56, 2-59, 3-19, 3-23, 3-46, 3-51, 3-57, 4-1, 4-3, 4-4, 4-28, 4-37, 4-38, 4-42, 4-44, 4-50, 4-51, 4-52, 4-54, 4-55, 4-56, 4-57, 4-58, 4-61, 4-64, 4-65, 4-66, 4-67, 4-68, 4-69, 4-73, 4-74, 4-75, 4-90, 4-99, 4-125, 4-127, 4-128, 4-140, 4-145, 4-146, 4-149, 4-150, 4-154, 4-160, 4-161, 4-162, 4-163, 4-164, 4-165, 4-168, 4-169, 4-170, 4-175, 4-201, 4-204, 4-205, 4-206, 4-231, 4-232, 4-240, 4-241, 4-242, 4-244, 4-258, 4-259, 4-261, 4-268, 4-270, 4-275, 4-277, 4-279, 4-280, 4-283, 4-286, 4-289, 4-292, 4-293, 4-301, 4-303, 4-313, 4-315, 4-322, 4-323, 4-326, 4-328, 4-329, 4-330, 4-331, 4-343, 4-350, 4-363, 4-364, 4-366, 4-367, 4-371, 4-382, 4-388, 4-390, 4-423, 4-424, 4-426, 4-427, 4-428, 4-429, 4-430, 4-431, 4-432, 4-436, 4-438, 4-442, 4-444, 4-446, 4-447, 4-448, 4-449, 4-454, 4-456, 4-457, 4-460, 4-461, 4-462, 4-463,

```
4-466, 4-467, 4-469, 4-474, 4-515, 4-557, 4-577, 4-585, 4-586, 4-593, 4-596, 4-598, 4-601, 4-615, 4-622, 4-628, 5-5, 5-6, 5-7, 5-11, 5-12, 5-14, 5-17, 5-20, 5-24, 5-27, 5-28, 5-31, 5-36, 5-37, 5-38
```

National Historic Preservation Act (NHPA); 1-22, 1-23, 1-27, 1-29, 1-30, 1-31, 4-409, 4-515, 4-538, 4-544, 4-615, 4-625, 5-32

National Land Cover Database (NLCD); 4-141, 4-142, 4-144, 4-152, 4-155, 4-156, 4-343, 4-354, 4-596, 4-607, 4-627, 5-37

National Pollutant Discharge Elimination System (NPDES); 1-10, 1-22, 1-27, 1-30, 1-31, 4-115, 4-120, 4-121, 4-124, 4-129, 4-232, 4-312, 4-605, 5-10

National Register of Historic Places (NRHP); 1-23, 1-26, 3-25, 3-27, 4-515, 4-516, 4-517, 4-518, 4-519, 4-520, 4-521, 4-522, 4-526, 4-527, 4-528, 4-529, 4-530, 4-531, 4-532, 4-534, 4-535, 4-536, 4-537, 4-538, 4-541, 4-542, 4-543, 4-544, 4-594, 4-614, 4-629, 5-31

National Trails System Act (NTSA); 1-9, 1-22, 4-460

National Wetlands Inventory (NWI); 3-46, 3-47, 3-58, 4-131, 4-343, 4-596, 5-37

National Wildlife Refuge (NWR); 1-1, 1-10, 3-19, 4-382, 4-423, 4-460, 4-481

Nationwide Rivers Inventory (NRI); 4-109, 4-112, 4-211, 4-406, 4-407, 4-408, 4-417, 4-418, 4-628, 5-46

Natural Gas Act (NGA); 1-1, 1-6, 1-20, 1-24, 1-25, 2-6, 2-19, 2-57, 3-3, 4-178, 4-372, 4-373, 5-1, 5-40, 5-43

Natural Heritage Inventory (NHI); 4-181, 4-183, 4-216, 4-255, 4-262, 4-263, 4-271, 4-273, 4-278, 4-281, 4-287, 4-290, 4-293, 4-301, 4-302, 4-304, 4-305, 4-306, 4-307, 4-308, 4-315, 4-316, 4-319, 4-320

natural heritage natural areas (NHNA); 4-148

Natural Heritage Program (NHP); 1-12, 1-27, 1-30, 4-147, 4-148, 4-158, 4-189, 4-194, 4-206, 4-278, 4-332, 4-335, 4-340, 4-342, 5-14, 5-46

Natural Resource Analysis Center (NRAC); 4-189, 4-190, 4-205

Natural Resources Conservation Service (NRCS); 4-4, 4-18, 4-48, 4-50, 4-51, 4-52, 4-56, 4-57, 4-58, 4-64, 4-67, 4-114, 4-135, 4-357, 4-358, 4-359, 4-628, 5-7, 5-25

New Source Performance Standards (NSPS); 1-23, 4-551, 4-556

New Source Review (NSR); 1-26, 1-28, 4-547

nitrogen dioxide (NO2); 4-560, 4-561, 4-562, 4-563

nitrogen oxides (NOx); 3-3, 4-513, 4-548, 4-549, 4-554, 4-558, 5-30, 5-32

nitrous oxide (N2O); 4-513, 4-547, 4-620, 5-30

noise sensitive area (NSA); 3-58, 4-462, 4-565, 4-568, 4-569, 4-570, 4-571, 4-572, 4-574, 4-576, 5-33, 5-34, 5-51

Nonattainment New Source Review (NNSR); 4-547, 4-552

North Carolina Department of Environmental Quality (NCDEQ); 4-78, 4-79, 4-80, 4-90, 4-109, 4-110, 4-111, 4-112, 4-130, 4-134, 4-340, 4-385, 4-406, 4-411, 4-596, 4-611

North Carolina Department of Natural and Cultural Resources (NCDNCR); 1-29, 4-152, 4-340, 4-529, 4-530, 4-536, 4-537, 4-540, 4-611, 5-12, 5-24

North Carolina Department of Transportation (NCDOT); 3-55, 4-386, 4-405

North Carolina Division of Marine Fisheries (NCDMF); 4-214, 4-221

North Carolina Ecosystem Enhancement Program (NCEEP); 4-385, 4-386, 4-406

North Carolina Geological Survey (NCGS); 4-3, 4-35, 4-36

North Carolina Wildlife Resources Commission (NCWRC); 1-30, 4-144, 4-145, 4-171, 4-172, 4-173, 4-179, 4-182, 4-183, 4-189, 4-201, 4-208, 4-209, 4-211, 4-215, 4-221, 4-224, 4-278, 4-279, 4-285, 4-287, 4-290, 4-307, 4-308, 4-340, 4-341, 4-387, 4-388, 4-610, 4-611, 5-15, 5-16, 5-22, 5-24, 5-46, 5-47

Northeast Terrestrial Habitat Classification System (NETHCS); 4-332, 4-340

Notice of Intent to Prepare an Environmental Impact Statement for the Planned Supply Header Project and Atlantic Coast Pipeline Project, Request for Comments on Environmental Issues, and Notice of Public Scoping Meetings (NOI); 1-13, 1-14, 1-15, 1-20, 4-516, 4-539

Office for Coastal Management (OCM); 4-411

Office of Drinking Water (ODW); 4-79, 4-80, 4-110

Office of Energy Projects (OEP); 1-3, 2-37, 2-51, 4-12, 4-16, 4-22, 4-36, 4-102, 4-120, 4-122, 4-124, 4-147, 4-158, 4-163, 4-211, 4-239, 4-245, 4-285, 4-288, 4-356, 4-368, 4-377, 4-413, 4-420, 4-421, 4-460, 4-463, 4-545, 5-2, 5-21, 5-39, 5-40, 5-41, 5-43, 5-44, 5-45, 5-46, 5-47, 5-48, 5-49, 5-50, 5-51

Office of Lands and Streams (OLS); 1-11, 1-12

```
operation and maintenance; 1-1, 1-2, 1-5, 1-6, 1-7, 1-8, 1-11, 1-16, 1-17, 1-18, 1-19, 1-24, 1-26, 2-1, 2-6, 2-9, 2-15,
    2-18, 2-19, 2-20, 2-25, 2-26, 2-30, 2-31, 2-33, 2-36, 2-37, 2-38, 2-39, 2-40, 2-44, 2-45, 2-46, 2-47, 2-52, 2-53,
    2-54, 2-56, 2-57, 3-1, 3-4, 3-8, 3-9, 3-23, 3-27, 3-30, 3-31, 3-37, 3-39, 3-44, 3-53, 3-58, 4-1, 4-4, 4-7, 4-18,
    4-19, 4-21, 4-22, 4-25, 4-27, 4-28, 4-32, 4-34, 4-37, 4-47, 4-48, 4-50, 4-51, 4-62, 4-63, 4-65, 4-66, 4-67, 4-69,
   4-70, 4-73, 4-74, 4-96, 4-97, 4-99, 4-100, 4-104, 4-106, 4-107, 4-108, 4-110, 4-111, 4-115, 4-118, 4-119, 4-128,
    4-130, 4-136, 4-137, 4-138, 4-141, 4-142, 4-144, 4-145, 4-148, 4-150, 4-153, 4-154, 4-156, 4-158, 4-159,
   4-161, 4-163, 4-164, 4-165, 4-166, 4-167, 4-170, 4-172, 4-173, 4-175, 4-181, 4-182, 4-183, 4-184, 4-185,
   4-186, 4-187, 4-188, 4-189, 4-190, 4-194, 4-200, 4-201, 4-202, 4-203, 4-204, 4-205, 4-206, 4-207, 4-213,
   4-214, 4-229, 4-232, 4-233, 4-235, 4-236, 4-237, 4-242, 4-243, 4-251, 4-257, 4-266, 4-275, 4-279, 4-281,
   4-285, 4-288, 4-291, 4-298, 4-302, 4-310, 4-315, 4-317, 4-319, 4-321, 4-323, 4-324, 4-327, 4-328, 4-329,
   4-330, 4-331, 4-342, 4-343, 4-349, 4-350, 4-351, 4-352, 4-355, 4-356, 4-359, 4-360, 4-361, 4-362, 4-364,
    4-367, 4-369, 4-370, 4-371, 4-373, 4-376, 4-380, 4-381, 4-382, 4-387, 4-388, 4-389, 4-391, 4-392, 4-393,
    4-394, 4-395, 4-396, 4-397, 4-398, 4-399, 4-400, 4-401, 4-403, 4-404, 4-405, 4-406, 4-409, 4-410, 4-417,
    4-418, 4-419, 4-420, 4-422, 4-423, 4-424, 4-426, 4-427, 4-428, 4-429, 4-430, 4-432, 4-433, 4-436, 4-438,
    4-439, 4-440, 4-441, 4-442, 4-447, 4-450, 4-451, 4-453, 4-455, 4-457, 4-459, 4-460, 4-461, 4-462, 4-467,
    4-472, 4-473, 4-474, 4-477, 4-481, 4-488, 4-494, 4-499, 4-500, 4-502, 4-506, 4-507, 4-508, 4-510, 4-511,
   4-513, 4-514, 4-515, 4-516, 4-545, 4-546, 4-547, 4-549, 4-550, 4-551, 4-552, 4-553, 4-555, 4-557, 4-558,
   4-561, 4-562, 4-564, 4-565, 4-567, 4-570, 4-571, 4-572, 4-573, 4-574, 4-575, 4-577, 4-578, 4-579, 4-581,
   4-583, 4-584, 4-585, 4-586, 4-587, 4-588, 4-590, 4-591, 4-593, 4-594, 4-597, 4-598, 4-600, 4-604, 4-605,
   5-10, 5-11, 5-14, 5-16, 5-17, 5-18, 5-20, 5-21, 5-24, 5-26, 5-27, 5-28, 5-29, 5-30, 5-32, 5-33, 5-34, 5-35, 5-36,
    5-39, 5-41, 5-46, 5-51, 5-52
```

palustrine emergent wetland (PEM); 4-131, 4-135, 4-139, 4-141, 4-142, 4-153, 4-154, 4-156

palustrine forested wetland (PFO); 4-132, 4-135, 4-139, 4-140, 4-141

palustrine scrub-shrub wetland (PSS); 4-131, 4-135, 4-139, 4-141

particulate matter less than 10 microns (PM_{10}); 4-546, 4-548, 4-549, 4-557, 4-558, 4-559, 4-560, 4-561, 4-562, 4-563, 4-616, 4-617, 5-33

particulate matter less than 2.5 microns (PM_{2.5}); 4-513, 4-546, 4-548, 4-549, 4-550, 4-552, 4-557, 4-558, 4-559, 4-560, 4-561, 4-562, 4-563, 4-616, 4-617, 5-30, 5-33

Pennsylvania Bureau for Historic Preservation (PABHP); 4-530, 4-534, 4-537, 4-541

Pennsylvania Department of Conservation and Natural Resources (PADCNR); 1-31, 4-32, 4-35, 4-36, 4-79, 4-342

Pennsylvania Department of Environmental Protection (PADEP); 1-31, 4-22, 4-35, 4-78, 4-80, 4-90, 4-109, 4-110, 4-130, 4-133, 4-134, 4-214, 4-411, 4-554, 4-564, 4-622

Pennsylvania Fish and Boat Commission (PAFBC); 1-31, 4-108, 4-215, 4-225, 4-342, 4-610

Pennsylvania Game Commission (PAGC); 1-31, 4-342

Pennsylvania Natural Heritage Program (PNHP); 4-342

pig launcher/receiver; 1-2, 2-1, 2-6, 2-9, 2-12, 2-18, 2-26, 2-36, 2-48, 2-56, 4-156, 4-187, 4-349, 4-411, 4-421, 4-467, 4-469, 4-517, 4-518, 4-520, 4-529, 4-530, 4-534, 4-558, 4-564, 4-570, 5-27

pipe/contractor yards and staging areas; 2-21, 2-24, 2-25, 2-35, 2-50, 2-54, 3-9, 3-10, 3-30, 3-56, 3-57, 4-40, 4-65, 4-66, 4-67, 4-79, 4-98, 4-104, 4-105, 4-106, 4-120, 4-131, 4-133, 4-135, 4-153, 4-161, 4-164, 4-187, 4-212, 4-214, 4-216, 4-240, 4-293, 4-329, 4-350, 4-364, 4-370, 4-371, 4-416, 4-418, 4-423, 4-424, 4-435, 4-476, 4-491, 4-500, 4-512, 4-516, 4-517, 4-518, 4-520, 4-529, 4-530, 4-534, 4-544, 4-578, 4-579, 4-595, 5-26, 5-36, 5-38, 5-40, 5-50

Pipeline and Hazardous Materials Safety Administration (PHMSA); 1-8, 2-57, 3-60, 4-21, 4-35, 4-67, 4-424, 4-476, 4-496, 4-578, 4-586, 4-587, 4-589, 4-590, 5-4

Pittman-Robertson Wildlife Restoration Program (PR Wildlife Restoration Program); 4-399

potable water supply (PWS); 4-108

Potential Wilderness Areas (PWA); 4-463

Prevention of Significant Deterioration (PSD); 1-23, 4-547, 4-548, 4-549, 4-550, 4-552, 4-555, 4-630, 5-32, 5-33

prime farmland; 1-16, 4-50, 4-54, 4-57, 4-65, 4-66, 4-351, 4-603, 5-5, 5-6

property values; 1-18, 4-373, 4-503, 4-504, 4-505, 4-506, 4-510, 4-593, 4-613, 5-29

Public Service Company of North Carolina, Inc. (PSCN); 1-1, 1-3, 1-5

Public Utility Realty Act (PURTA); 4-509

Public Water Supply (PWS); 4-108, 4-604

purpose and need; 1-5, 1-21, 3-5, 3-9, 3-11

```
Reasonably Available Control Technology (RACT); 4-554
```

Record of Decision (ROD); 1-8, 1-9, 1-26, 2-53, 4-327, 4-331, 4-451, 4-452, 4-611, 4-615, 5-24

Recreation Opportunity Spectrum (ROS); 4-437, 4-454, 4-455, 4-456, 4-457, 4-467, 4-629

Regional Foresters' Sensitive Species (RFSS); 4-162, 4-165, 4-168, 4-176, 4-204, 4-207, 4-216, 4-220, 4-237, 4-242, 4-243, 4-313, 4-326, 4-331, 4-332, 4-335, 4-336, 4-611, 4-628, 5-20, 5-23, 5-24

residences/residential areas; 1-2, 1-3, 1-5, 1-17, 1-18, 1-19, 2-15, 2-31, 2-33, 2-37, 2-38, 2-46, 2-47, 2-56, 3-1, 3-13, 3-15, 3-17, 3-18, 3-23, 3-25, 3-28, 3-30, 3-31, 3-33, 3-37, 3-39, 3-47, 3-52, 3-53, 3-54, 3-55, 3-58, 4-6, 4-7, 4-39, 4-55, 4-62, 4-63, 4-65, 4-189, 4-200, 4-314, 4-319, 4-349, 4-350, 4-351, 4-360, 4-369, 4-373, 4-374, 4-375, 4-376, 4-377, 4-378, 4-379, 4-380, 4-381, 4-382, 4-389, 4-414, 4-415, 4-416, 4-417, 4-420, 4-421, 4-422, 4-459, 4-463, 4-464, 4-471, 4-474, 4-475, 4-481, 4-503, 4-504, 4-505, 4-506, 4-511, 4-513, 4-528, 4-529, 4-547, 4-565, 4-566, 4-567, 4-569, 4-575, 4-576, 4-585, 4-595, 4-596, 4-601, 4-606, 4-607, 4-610, 4-612, 4-621, 5-4, 5-16, 5-25, 5-26, 5-27, 5-29, 5-30, 5-34, 5-35, 5-36, 5-37, 5-38, 5-49

residential construction plans (RCPs); 2-46, 4-376, 4-377, 5-25, 5-49

restoration; 1-12, 1-17, 2-27, 2-31, 2-33, 2-37, 2-38, 2-39, 2-45, 2-46, 2-50, 2-51, 2-52, 2-53, 2-55, 2-56, 3-27, 4-29, 4-30, 4-38, 4-39, 4-40, 4-42, 4-45, 4-46, 4-47, 4-51, 4-54, 4-55, 4-56, 4-57, 4-58, 4-61, 4-62, 4-63, 4-65, 4-66, 4-67, 4-68, 4-69, 4-73, 4-74, 4-75, 4-94, 4-97, 4-98, 4-99, 4-102, 4-104, 4-105, 4-113, 4-114, 4-118, 4-124, 4-125, 4-127, 4-128, 4-129, 4-136, 4-138, 4-139, 4-140, 4-153, 4-154, 4-159, 4-160, 4-161, 4-165, 4-166, 4-168, 4-170, 4-174, 4-184, 4-186, 4-187, 4-201, 4-205, 4-207, 4-225, 4-229, 4-235, 4-236, 4-241, 4-246, 4-261, 4-269, 4-282, 4-289, 4-292, 4-303, 4-314, 4-315, 4-322, 4-329, 4-331, 4-350, 4-351, 4-355, 4-361, 4-362, 4-365, 4-368, 4-376, 4-377, 4-387, 4-391, 4-393, 4-398, 4-399, 4-400, 4-401, 4-408, 4-416, 4-423, 4-427, 4-431, 4-432, 4-434, 4-441, 4-442, 4-445, 4-448, 4-449, 4-455, 4-457, 4-459, 4-460, 4-471, 4-473, 4-491, 4-499, 4-557, 4-577, 4-583, 4-592, 4-594, 4-603, 4-604, 4-606, 4-608, 4-609, 4-610, 4-613, 5-1, 5-5, 5-6, 5-7, 5-8, 5-9, 5-10, 5-11, 5-13, 5-14, 5-15, 5-17, 5-18, 5-19, 5-21, 5-26, 5-36, 5-39, 5-41, 5-42, 5-43, 5-45

revegetation; 2-38, 2-39, 2-45, 2-55, 2-56, 4-32, 4-50, 4-55, 4-56, 4-57, 4-58, 4-62, 4-64, 4-66, 4-68, 4-70, 4-71, 4-72, 4-73, 4-75, 4-97, 4-114, 4-130, 4-137, 4-138, 4-153, 4-154, 4-164, 4-165, 4-166, 4-229, 4-235, 4-259, 4-270, 4-277, 4-330, 4-331, 4-442, 4-444, 4-447, 4-448, 4-467, 4-471, 4-473, 4-474, 4-499, 4-603, 5-5, 5-6, 5-7, 5-10, 5-11, 5-13

Rivers and Harbors Act (RHA); 1-9, 1-10, 1-22, 1-25, 4-112, 4-130

Safe Drinking Water Act (SDWA); 4-78

Scenery Management System (SMS); 4-463, 4-464, 4-465, 4-467, 4-478

Scenic Integrity Objectives (SIO); 4-431, 4-445, 4-446, 4-450, 4-466, 4-468, 4-469, 4-470, 4-471, 4-472, 4-473, 4-474, 4-475, 4-478, 4-479, 4-480

Secretary of the Commission (Secretary); 2-51, 3-48, 3-50, 4-12, 4-16, 4-20, 4-22, 4-30, 4-36, 4-80, 4-102, 4-120, 4-122, 4-124, 4-134, 4-140, 4-146, 4-158, 4-163, 4-183, 4-211, 4-239, 4-242, 4-254, 4-274, 4-285, 4-288, 4-300, 4-337, 4-339, 4-356, 4-368, 4-376, 4-391, 4-411, 4-413, 4-420, 4-428, 4-460, 4-463, 4-477, 4-544, 4-568, 4-571, 4-573, 4-575, 5-2, 5-19, 5-22, 5-34, 5-39, 5-40, 5-42, 5-43, 5-44, 5-45, 5-46, 5-47, 5-48, 5-49, 5-50, 5-51, 5-52

semi-primitive motorized (SPM); 4-454, 4-455, 4-456, 4-467

semi-primitive non-motorized (SPNM); 4-437, 4-454, 4-456

Shenandoah Valley Battlefields Foundation (SVBF); 4-527

sinkhole; 1-16, 4-7, 4-8, 4-10, 4-11, 4-12, 4-13, 4-14, 4-15, 4-16, 4-18, 4-19, 4-20, 4-21, 4-42, 4-95, 4-96, 4-163, 4-164, 4-256, 4-294, 4-298, 4-299, 4-319, 4-583, 4-603, 5-2, 5-3, 5-4, 5-14

Site Operations Plan (SOP); 4-414, 5-26

Slip Avoidance, Identification, Prevention, and Remediation – Policy and Procedure (SAIPR); 4-29, 4-30, 4-31, 4-40, 4-42, 4-46, 4-61, 4-115, 4-442, 4-448, 4-603, 5-5

slopes; 1-16, 2-21, 2-37, 2-40, 2-45, 2-46, 2-52, 2-56, 3-13, 3-21, 3-28, 3-30, 3-31, 3-35, 3-46, 3-50, 3-52, 3-53, 3-57, 4-19, 4-25, 4-26, 4-27, 4-28, 4-29, 4-30, 4-31, 4-35, 4-37, 4-38, 4-39, 4-40, 4-41, 4-42, 4-43, 4-44, 4-45, 4-46, 4-47, 4-51, 4-52, 4-54, 4-56, 4-58, 4-60, 4-61, 4-63, 4-64, 4-65, 4-69, 4-74, 4-75, 4-96, 4-114, 4-115, 4-127, 4-128, 4-129, 4-154, 4-166, 4-231, 4-232, 4-244, 4-252, 4-312, 4-316, 4-324, 4-330, 4-364, 4-379, 4-380, 4-430, 4-442, 4-448, 4-459, 4-594, 4-603, 4-606, 4-610, 5-1, 5-4, 5-5, 5-6, 5-10, 5-13, 5-21

Soil Survey Geographic (SSURGO); 4-4, 4-5, 4-36, 4-42, 4-50, 4-51, 4-52, 4-54, 4-55, 4-56, 4-58, 4-60, 4-64, 4-131, 5-6

Sole Source Aquifer (SSA); 4-78

Special Biological Areas (SBA); 4-162, 4-163, 4-243, 4-436, 4-451, 5-14, 5-18

Special Flood Hazard Areas (SFHA); 4-105, 4-106

Special Use Permit (SUP); 1-8, 1-9, 1-25, 1-26, 2-30, 2-31, 2-39, 2-53, 2-56, 4-51, 4-74, 4-125, 4-380, 4-438, 4-439, 4-440, 4-441, 4-442, 4-443, 4-444, 4-447, 4-448, 4-466, 5-27, 5-28

Species of Greatest Conservation Need (SGCN); 4-186, 4-215, 4-216, 4-217, 4-220, 4-221, 4-237, 4-332, 4-333, 4-335, 4-336, 4-338, 5-20, 5-23

Spill Prevention, Control, and Countermeasures Plan (SPCC); 2-28, 4-19, 4-94, 4-96, 4-97, 4-98, 4-99, 4-119, 4-120, 4-154, 4-165, 4-225, 4-240, 4-269, 4-282, 4-285, 4-289, 4-292, 4-303, 4-342, 4-382, 4-398, 4-459, 5-8, 5-10

springs; 1-16, 2-35, 2-42, 2-46, 2-47, 3-19, 3-48, 3-53, 4-4, 4-6, 4-7, 4-8, 4-10, 4-11, 4-12, 4-13, 4-14, 4-15, 4-16, 4-18, 4-19, 4-20, 4-27, 4-80, 4-90, 4-94, 4-95, 4-96, 4-97, 4-98, 4-99, 4-100, 4-116, 4-117, 4-120, 4-149, 4-166, 4-171, 4-173, 4-177, 4-208, 4-222, 4-254, 4-261, 4-265, 4-266, 4-273, 4-274, 4-275, 4-279, 4-284, 4-286, 4-287, 4-292, 4-294, 4-298, 4-300, 4-310, 4-314, 4-316, 4-326, 4-330, 4-387, 4-388, 4-403, 4-415, 4-467, 4-497, 4-499, 4-605, 4-619, 5-2, 5-3, 5-7, 5-8, 5-22, 5-44, 5-45

Spruce Creek Resort and Market development and surrounding area; 3-44, 3-45, 3-46, 3-47, 3-48, 3-53, 3-61, 3-62, 4-132, 4-147, 4-149, 4-150, 4-378, 4-380, 4-384, 4-408, 4-421, 4-499, 4-510, 4-527, 5-10, 5-25, 5-29

State Historic Preservation Office (SHPO); 1-23, 1-30, 3-47, 4-517, 4-519, 4-520, 4-521, 4-522, 4-529, 4-530, 4-531, 4-532, 4-535, 4-536, 4-537, 4-538, 4-544, 4-614, 4-615, 4-625, 5-31, 5-50

Stormwater Pollution Prevention Plans (SWPPP); 2-28, 4-99, 4-104, 4-115, 4-232, 4-312

Stream Conservation Unit (SCU); 3-42, 4-218, 4-302, 5-17

subsidence; 4-4, 4-7, 4-8, 4-18, 4-19, 4-21, 4-22, 4-23, 4-25, 4-34, 4-47, 4-58, 4-619, 5-4, 5-44

supervisory control and data acquisition (SCADA); 2-57

taxes; 3-3, 4-359, 4-360, 4-481, 4-498, 4-502, 4-507, 4-508, 4-509, 4-510, 4-593, 4-613, 5-29

third-party compliance monitoring; 2-53, 2-55, 4-250

time of year restriction (TOYR); 2-51, 2-56, 4-102, 4-113, 4-119, 4-127, 4-181, 4-182, 4-186, 4-207, 4-208, 4-210, 4-214, 4-216, 4-217, 4-218, 4-219, 4-220, 4-221, 4-230, 4-231, 4-234, 4-235, 4-236, 4-237, 4-242, 4-243, 4-244, 4-250, 4-253, 4-289, 4-306, 4-311, 4-312, 4-313, 4-337, 4-338, 4-339, 4-368, 4-610, 5-9, 5-15, 5-18, 5-19, 5-20, 5-21, 5-24, 5-25, 5-45, 5-48, 5-49

Trout Stocking Fisheries (TSF); 4-210, 4-215

- U.S. Army Corps of Engineers (USACE); 1-1, 1-9, 1-10, 1-22, 1-25, 3-1, 4-52, 4-112, 4-113, 4-118, 4-120, 4-129, 4-130, 4-131, 4-135, 4-137, 4-138, 4-140, 4-385, 4-404, 4-607, 5-1, 5-9, 5-11, 5-45
- U.S. Department of Commerce, National Oceanic and Atmospheric Administration, National Marine Fisheries Service (NMFS); 1-23, 1-25, 4-215, 4-217, 4-219, 4-221, 4-222, 4-225, 4-228, 4-244, 4-245, 4-246, 4-283, 4-284, 4-285, 4-286, 4-325, 4-326, 5-21
- U.S. Department of the Interior, National Park Service (NPS); 1-9, 1-12, 1-24, 1-25, 3-13, 3-18, 3-21, 3-30, 4-112, 4-372, 4-384, 4-391, 4-392, 4-396, 4-397, 4-406, 4-407, 4-408, 4-409, 4-410, 4-417, 4-423, 4-460, 4-461, 4-462, 4-463, 4-469, 4-475, 4-476, 4-477, 4-478, 4-479, 4-480, 4-481, 4-500, 4-515, 4-537, 4-538, 4-541, 4-544, 4-550, 4-612, 4-613, 5-27, 5-28, 5-31, 5-38, 5-50
- U.S. Department of Transportation (DOT); 1-8, 2-5, 2-9, 2-26, 2-34, 2-37, 2-38, 2-47, 2-56, 3-18, 3-47, 3-55, 4-21, 4-31, 4-47, 4-62, 4-67, 4-74, 4-99, 4-121, 4-204, 4-237, 4-385, 4-389, 4-396, 4-419, 4-420, 4-424, 4-463, 4-476, 4-496, 4-497, 4-578, 4-579, 4-581, 4-583, 4-584, 4-586, 4-591, 4-602, 4-622, 5-35, 5-36, 5-50
- U.S. Environmental Protection Agency (EPA); 1-1, 1-10, 1-20, 1-21, 1-22, 1-23, 3-3, 4-78, 4-80, 4-90, 4-94, 4-109, 4-115, 4-130, 4-170, 4-228, 4-229, 4-240, 4-309, 4-411, 4-413, 4-511, 4-512, 4-546, 4-547, 4-550, 4-551, 4-553, 4-554, 4-555, 4-557, 4-558, 4-560, 4-561, 4-563, 4-564, 4-565, 4-591, 4-592, 4-593, 4-596, 4-607, 4-615, 4-619, 4-620, 4-621, 4-622, 5-1, 5-37
- U.S. Fish and Wildlife Service (FWS); 1-1, 1-10, 1-12, 1-22, 1-26, 2-51, 3-27, 4-19, 4-114, 4-122, 4-128, 4-146, 4-152, 4-178, 4-179, 4-180, 4-182, 4-183, 4-184, 4-189, 4-201, 4-202, 4-207, 4-211, 4-215, 4-216, 4-217, 4-218, 4-219, 4-220, 4-221, 4-222, 4-223, 4-224, 4-225, 4-230, 4-232, 4-235, 4-236, 4-237, 4-242, 4-244, 4-245, 4-246, 4-250, 4-251, 4-252, 4-253, 4-254, 4-255, 4-257, 4-258, 4-259, 4-260, 4-261, 4-262, 4-263, 4-266, 4-267, 4-268, 4-269, 4-271, 4-272, 4-273, 4-274, 4-275, 4-276, 4-277, 4-278, 4-279, 4-280, 4-281, 4-282, 4-283, 4-285, 4-287, 4-288, 4-289, 4-290, 4-292, 4-293, 4-294, 4-298, 4-299, 4-300, 4-301, 4-302, 4-303, 4-304, 4-305, 4-306, 4-307, 4-308, 4-309, 4-310, 4-311, 4-312, 4-313, 4-314, 4-315, 4-316, 4-317, 4-318, 4-319, 4-320, 4-321, 4-322, 4-323, 4-333, 4-336, 4-337, 4-338, 4-341, 4-366, 4-399, 4-400, 4-423, 4-481, 4-596, 4-610, 4-611, 5-1, 5-2, 5-12, 5-16, 5-18, 5-19, 5-20, 5-21, 5-22, 5-23, 5-37, 5-47, 5-48
- U.S. Forest Service (FS); 1-1, 1-7, 1-8, 1-9, 1-11, 1-15, 1-17, 1-21, 1-24, 1-26, 2-9, 2-14, 2-25, 2-30, 2-31, 2-33, 2-35, 2-36, 2-37, 2-38, 2-42, 2-43, 2-44, 2-46, 2-47, 2-50, 2-51, 2-52, 2-53, 2-54, 2-55, 2-56, 3-1, 3-18, 3-19, 3-21, 3-23, 3-31, 4-36, 4-38, 4-39, 4-40, 4-42, 4-45, 4-46, 4-47, 4-50, 4-51, 4-54, 4-55, 4-56, 4-57, 4-58, 4-64, 4-67, 4-68, 4-69, 4-73, 4-74, 4-125, 4-127, 4-129, 4-140, 4-145, 4-148, 4-153, 4-158, 4-160, 4-161, 4-162, 4-163, 4-164, 4-165, 4-166, 4-167, 4-168, 4-169, 4-170, 4-171, 4-174, 4-177, 4-185, 4-186, 4-189, 4-203, 4-204, 4-205, 4-206, 4-207, 4-210, 4-215, 4-217, 4-220, 4-228, 4-230, 4-231, 4-240, 4-241, 4-243, 4-244, 4-246, 4-259, 4-270, 4-277, 4-305, 4-308, 4-313, 4-321, 4-322, 4-323, 4-324, 4-325, 4-327, 4-328, 4-329, 4-330, 4-331, 4-334, 4-336, 4-339, 4-350, 4-363, 4-364, 4-366, 4-367, 4-369, 4-370, 4-371, 4-372, 4-382, 4-383, 4-384, 4-388, 4-390, 4-396, 4-416, 4-424, 4-425, 4-427, 4-428, 4-430, 4-431, 4-432, 4-435, 4-436, 4-437, 4-438, 4-439, 4-440, 4-441, 4-442, 4-444, 4-446, 4-447, 4-448, 4-450, 4-451, 4-452, 4-453, 4-454, 4-455, 4-456, 4-457, 4-458, 4-459, 4-460, 4-462, 4-463, 4-464, 4-465, 4-466, 4-467, 4-469, 4-470, 4-471, 4-472, 4-473, 4-478, 4-502, 4-515, 4-516, 4-537, 4-538, 4-541, 4-542, 4-543, 4-544, 4-550, 4-585, 4-586, 4-594, 4-598, 4-602, 4-603, 4-611, 4-612, 4-613, 4-615, 5-1, 5-2, 5-5, 5-6, 5-7, 5-10, 5-11, 5-12, 5-13, 5-14, 5-16, 5-18, 5-19, 5-20, 5-21, 5-24, 5-27, 5-28, 5-31, 5-33, 5-36, 5-46

AA-13

U.S. Geological Survey (USGS); 2-1, 3-50, 4-2, 4-3, 4-7, 4-10, 4-22, 4-24, 4-26, 4-27, 4-31, 4-36, 4-42, 4-43, 4-47, 4-75, 4-77, 4-78, 4-90, 4-100, 4-102, 4-131, 4-159, 4-600, 5-44

U.S. Global Change Research Program (USGCRP); 4-547, 4-618, 4-619

unique wetlands (UWL); 4-134

Virginia Department of Agriculture and Consumer Services (VDACS); 1-27, 4-202, 4-359, 5-17

Virginia Department of Conservation and Recreation (VDCR); 1-27, 3-42, 3-47, 4-7, 4-15, 4-16, 4-18, 4-19, 4-20, 4-132, 4-147, 4-148, 4-150, 4-157, 4-158, 4-177, 4-183, 4-189, 4-194, 4-202, 4-206, 4-218, 4-220, 4-238, 4-253, 4-254, 4-257, 4-261, 4-267, 4-276, 4-294, 4-299, 4-300, 4-301, 4-302, 4-308, 4-334, 4-335, 4-336, 4-339, 4-396, 4-398, 4-402, 4-404, 4-405, 4-418, 4-419, 4-420, 4-458, 4-611, 5-3, 5-4, 5-12, 5-15, 5-17, 5-20, 5-22, 5-24, 5-44, 5-47, 5-48, 5-50

Virginia Department of Environmental Quality (VDEQ); 1-28, 3-50, 4-64, 4-78, 4-79, 4-90, 4-107, 4-109, 4-110, 4-115, 4-128, 4-130, 4-134, 4-154, 4-189, 4-231, 4-235, 4-312, 4-367, 4-368, 4-378, 4-411, 4-412, 4-413, 4-414, 4-604, 4-605, 5-16, 5-25, 5-26, 5-49

Virginia Department of Environmental Quality's Virginia Erosion and Sediment Control Handbook (VESCH); 4-115

Virginia Department of Forestry (VDOF); 4-115, 4-146, 4-368, 4-402, 4-596

Virginia Department of Game and Inland Fisheries (VDGIF); 1-29, 3-25, 3-27, 3-28, 4-143, 4-144, 4-157, 4-171, 4-176, 4-177, 4-182, 4-183, 4-201, 4-209, 4-213, 4-215, 4-217, 4-218, 4-219, 4-220, 4-238, 4-244, 4-254, 4-260, 4-287, 4-288, 4-289, 4-304, 4-305, 4-308, 4-310, 4-311, 4-334, 4-335, 4-336, 4-337, 4-338, 4-339, 4-351, 4-363, 4-369, 4-384, 4-387, 4-388, 4-397, 4-398, 4-399, 4-400, 4-403, 4-610, 4-611, 5-15, 5-19, 5-20, 5-24, 5-46, 5-48

Virginia Department of Health (VDH); 4-79, 4-80, 4-110

Virginia Department of Historic Resources (VDHR); 3-27, 3-28, 4-520, 4-526, 4-527, 4-528, 4-535, 4-536, 4-537, 4-538, 4-540, 4-542, 4-543, 5-31

Virginia Department of Mines, Minerals, and Energy (VDMME); 4-7, 4-15, 4-32, 4-35, 4-36, 4-600, 5-5

Virginia Department of Transportation (VDOT); 1-29, 3-18, 4-92, 4-383, 4-384, 4-385, 4-386, 4-389, 4-396, 4-400, 4-419, 4-420, 4-502, 4-503, 4-602, 5-50

Virginia Division of Natural Heritage (VDNH); 4-323

Virginia Marine Resource Commission (VMRC); 4-130, 4-134

Virginia National Guard (VA Guard); 3-37, 4-386, 4-401

Virginia Natural Landscape Assessment (VaNLA); 4-189, 4-194, 4-206

Virginia Outdoors Foundation (VOF); 3-37, 3-39, 3-48, 4-383, 4-384, 4-385, 4-401, 4-402, 4-403, 4-404, 4-628

Virginia Speleological Society (VSS); 4-7, 4-13, 4-15, 4-16, 4-257

Visual Impact Assessment (VIA); 4-446, 4-450, 4-466, 4-469, 4-470, 4-479, 4-481, 4-592, 4-613, 5-27

volatile organic compounds (VOCs); 4-513, 4-546, 4-548, 4-549, 4-551, 4-552, 4-554, 4-556, 4-557, 4-558, 4-559, 4-616, 4-617, 5-30, 5-32

Voluntary Remediation Program (VRP); 4-413, 4-414, 5-26

Ward Burton Wildlife Foundation (WBWF); 3-37, 3-39, 4-385, 4-386, 4-400, 4-401, 5-26

warm water fisheries (WWF); 4-108, 4-210, 4-212, 4-213, 4-214

Wellhead Protection Area (WHPA); 4-78, 4-79

West Virginia Code of State Regulations (WVCSR); 4-106, 4-107

West Virginia Department of Environmental Protection (WVDEP); 1-1, 1-11, 1-26, 4-18, 4-19, 4-23, 4-78, 4-90, 4-106, 4-109, 4-115, 4-130, 4-134, 4-154, 4-212, 4-231, 4-235, 4-258, 4-267, 4-312, 4-411, 4-550, 4-600, 4-604, 5-1, 5-33

West Virginia Department of Health and Human Resources (WVDHHR); 4-78, 4-79, 4-80, 4-110, 4-111

West Virginia Department of Transportation (WVDOT); 3-18, 4-383, 4-386, 4-389, 4-420, 4-502, 5-50

West Virginia Division of Culture and History (WVDCH); 1-27, 4-517, 4-518, 4-534, 4-535, 4-537, 4-540, 4-541, 4-542

West Virginia Division of Forestry (WVDOF); 4-146, 4-147, 4-175, 4-176, 4-363, 4-391, 5-13, 5-45

West Virginia Division of Natural Heritage (WVDNH); 4-323

West Virginia Division of Natural Resources (WVDNR); 1-1, 1-11, 1-12, 1-27, 4-30, 4-142, 4-143, 4-146, 4-147, 4-161, 4-162, 4-171, 4-172, 4-173, 4-174, 4-175, 4-177, 4-183, 4-189, 4-201, 4-207, 4-208, 4-209, 4-211, 4-212, 4-215, 4-216, 4-217, 4-255, 4-257, 4-261, 4-263, 4-264, 4-272, 4-279, 4-280, 4-292, 4-293, 4-309, 4-332, 4-333, 4-334, 4-336, 4-363, 4-383, 4-386, 4-387, 4-388, 4-390, 4-391, 4-392, 4-393, 4-395, 4-480, 4-610, 4-611, 4-623, 5-1, 5-15, 5-16, 5-24, 5-37, 5-46

West Virginia Geological and Economic Survey (WVGES); 4-32, 4-33, 4-35, 4-36

West Virginia State Parks and Forests (WV State Parks and Forests); 4-391, 4-393

West Virginia Water Pollution Control Act (WPCA); 4-134

wetland; 1-6, 1-17, 1-22, 2-15, 2-19, 2-20, 2-21, 2-27, 2-29, 2-31, 2-33, 2-38, 2-40, 2-44, 2-45, 2-52, 2-55, 3-1, 3-23, 3-25, 3-27, 3-28, 3-39, 3-42, 3-47, 3-48, 3-51, 3-52, 3-53, 3-54, 3-55, 3-56, 3-57, 4-1, 4-30, 4-32, 4-37, 4-52, 4-63, 4-96, 4-98, 4-104, 4-107, 4-113, 4-115, 4-117, 4-120, 4-130, 4-131, 4-132, 4-133, 4-134, 4-135, 4-136, 4-137, 4-138, 4-139, 4-140, 4-141, 4-142, 4-144, 4-145, 4-148, 4-153, 4-154, 4-156, 4-158, 4-164, 4-166, 4-170, 4-172, 4-173, 4-174, 4-185, 4-208, 4-225, 4-227, 4-228, 4-240, 4-251, 4-262, 4-269, 4-314, 4-316, 4-317, 4-318, 4-319, 4-329, 4-343, 4-349, 4-350, 4-351, 4-366, 4-370, 4-380, 4-393, 4-394, 4-398, 4-406, 4-408, 4-416, 4-419, 4-426, 4-437, 4-438, 4-448, 4-449, 4-481, 4-500, 4-593, 4-596, 4-597, 4-602, 4-605, 4-607, 4-619, 4-623, 5-2, 5-9, 5-10, 5-11, 5-13, 5-14, 5-16, 5-37, 5-38, 5-40, 5-45, 5-46, 5-49

white nose syndrome (WNS); 4-171, 4-255, 4-261, 4-266, 4-271, 4-274, 4-388

Wild and Scenic River (WSR); 4-112, 4-134, 4-406, 4-407, 4-436, 4-452, 4-461

Wildlife Environmental Review Map Service (WERMs); 4-214, 4-217, 4-255, 4-262, 4-263, 4-271, 4-273, 4-287, 4-302, 4-307, 4-308

Wildlife Management Area (WMA); 1-12, 2-28, 3-25, 3-27, 3-28, 3-54, 4-30, 4-145, 4-146, 4-147, 4-162, 4-175, 4-176, 4-181, 4-363, 4-384, 4-386, 4-395, 4-396, 4-398, 4-399, 4-400, 4-403

Wildlife Resources Section (WRS); 1-11, 1-12

Wildlife Resources Section (WRS); 4-30

Wind Erodibility Groups (WEGs); 4-51

Wintergreen Resort area; 3-23, 3-28, 3-30, 3-31, 3-33, 3-35, 3-53, 4-378, 4-379, 4-380, 4-408, 4-421, 4-499, 4-510, 4-524, 4-570, 4-585, 5-29, 5-33, 5-35

Yogaville; 1-18, 3-25, 3-28, 3-58, 4-354, 4-355, 4-500, 4-526, 5-29

FEDERAL ENERGY REGULATORY COMMISSION

Routing Code PJ 11.4 Washington, DC 20426

Official Business Penalty for Private Use