Mountain Valley Project and Equitrans Expansion Project

Comments on the Draft EIS and Responses

INDEX

Document	
<u>Number</u>	Commentor

FEDERAL AGENCIES

FA1	Congress of the United States – House of Representatives – H. Morgan Griffith
FA2	U.S. Department of Agriculture
FA3	U.S. Department of Agriculture – National Forest Service
FA4	U.S. Army Corps of Engineers
FA5	U. S. Army Corps of Engineers
FA6	U.S. Department of Agriculture – National Forest Service
FA7	U.S. Department of Agriculture – Natural Resources Conservation Service
FA8	U.S. Department of the Interior – Bureau of Land Management
FA9	U.S. Department of Agriculture – National Forest Service
FA10	U.S. Bureau of Land Management
FA11	U.S. Department of the Interior
FA12	U.S. Department of Agriculture – National Forest Service
FA13	U.S. Department of Agriculture – National Forest Service
FA14	U.S. Department of the Interior – Bureau of Land Management
FA15	U.S. Environmental Protection Agency
FA16	U.S. Department of Agriculture – National Forest Service
FA17	U.S. Department of Agriculture – National Forest Service
FA18	Advisory Council on Historic Preservation

STATE AGENCIES

SA1	Virginia Department of Conservation and Recreation
SA2	Virginia Department of Historic Resources
SA3	Virginia Department of Environmental Quality
SA4	Virginia State Senate – State Senator Frank M. Ruff, Jr.

LOCAL AGENCIES

LOCAL MO	
LA1	Board of Supervisors of Montgomery County
LA2	Roanoke County
LA3	Franklin County
LA4	County of Giles Board of Supervisors
LA5	Craig County Board of Supervisors
LA6	Board of Supervisors of Montgomery County
LA7	County of Giles Board of Supervisors
LA8	Town of Blacksburg
LA9	Town of Blacksburg
LA10	Craig County Board of Supervisors
LA11	Franklin County Board of Supervisors
LA12	Town of Blacksburg
LA13	Montgomery County Board of Supervisors
LA14	Giles County Board of Supervisors
LA15	Roanoke County
LA16	Roanoke Regional Chamber

COMPANIES AND ORGANIZATIONS

CO1	New River Conservancy
CO2	Friends of Claytor Lake
CO3	Roanoke Appalachian Trail Club
CO4	Roanoke Appalachian Trail Club
CO5	Appalachian Mountain Advocates
CO6	Roanoke Gas Company
CO7	Blue Ridge Land Conservancy
CO8	Virginia Outdoors Foundation
CO9	Greater Newport Rural Historic District Committee
CO10	Cave Conservancy of the Virginias
CO11	Coronado Coal, LLC.
CO12	The Teamsters Pipeline Training Fund
CO13	National Trust for Historic Preservation
CO14	Smith Mountain Lake Association
CO15	Save Monroe and Preserve Craig
CO16	Sierra Club Virginia Chapter
CO17	Appalachian Trail Conservancy
CO18	Preserve Giles County
CO19	Pacific Northwest Trail Association
CO20	Trout Unlimited
CO21	Sierra Club – Virginia Chapter
CO22	Preserve Giles County
CO23	Preserve Greenbrier County
CO24	Trout Unlimited

CO25	Pacific Crest Trail Association
CO26	Wilderness Watch
CO27	Blue Ridge Parkway Foundation
CO28	Friends of the Lower Greenbrier River
CO29	Indian Creek Watershed Association
CO30	Virginia Outdoors Foundation
CO31	Blue Ridge Land Conservancy
CO32	Save Monroe, Inc.
CO33	Save Monroe, Inc.
CO34	Save Monroe, Inc.
CO35	The Nature Conservancy
CO36	Green Mountain Club
CO37	Preserve Bent Mountain
CO38	Blue Ridge Parkway Foundation
CO39	National Parks Conservation Association
CO40	Friends of the Second Creek, Inc.
CO41	American Hiking Society
CO42	Georgia Appalachian Trail Club
CO43	Preserve Giles County
CO44	Lewis and Clark Trail Heritage Foundation
CO45	Pacific Crest Trail Association
CO46	Roanoke Appalachian Trail Club
CO47	Lewis and Clark Trust, Inc.
CO48	Save Monroe, Inc.
CO49	Sierra Club, VA Chapter

CO50	Potomac Appalachian Trail Club
CO51	Susquehanna Appalachian Trail Club
CO52	Preserve Craig
CO53	Preserve Craig
CO54	New River Conservancy
CO55	Preserve Craig
CO56	Preserve Craig
CO57	Preserve Craig
CO58	Greater Newport Rural Historic District Committee
CO59	Cave Conservancy of the Virginias (CCV)
CO60	Preserve Roanoke/Blue Ridge Environmental Defense League
CO61	Indian Creek Watershed Association
CO62	Cave Conservancy of the Virginias (CCV)
CO63	Rex Coal Land Co., Inc.
CO64	Preserve Craig
CO65	Preserve Monroe (on behalf of Dorothy Larew)
CO66	Indian Creek Watershed Association
CO67	Indian Creek Watershed Association
CO68	Preserve Brent Mountain
CO69	Chesapeake Climate Action Network
CO70	Preserve Roanoke/Preserve Brent Mountain/Protect Our Water, Heritage, Rights (POWHR)
CO71	Indian Creek Watershed Association
CO72	Preserve Monroe (on behalf of Paula L. Mann)
CO73	The Student Chapter of the Wildlife Society at Virginia Tech

CO74	Western Montgomery County Landowners Association
CO75	Appalachian Mountain Advocates on behalf of Sweet Springs Valley Water Company
CO76	Appalachian Mountain Club
CO77	Friends of Central Shenandoah
CO78	New River Valley Bicycle Association
CO79	Virginia Petroleum Council
CO80	The Nature Conservancy
CO81	Preserve Roanoke
CO82	Preservation Virginia
CO83	The American Petroleum Institute
CO84	Sierra Club, VA Chapter
CO85	Preserve Craig
CO86	Oil Change International
CO87	Friends of Buckingham, VA
CO88	Wild Virginia
CO89	Blue Ridge Environmental Defense League
CO90	Appalachian Voices
CO91	Norfolk Southern Railway Company
CO92	Preserve Montgomery County Virginia
CO93	Virginia River Healers
CO94	Greenbrier River Watershed Association
CO95	Trout Unlimited
CO96	Indian Creek Watershed Association
CO97	Indian Creek Watershed Association

CO98	Virginia Chapter of the American Fisheries Society
CO99	West Virginia Rivers
CO100	Key-Log Economics LLC
CO101	Preserve Montgomery County Virginia
CO102	Indian Creek Watershed Association
CO103	Save Monroe and Border Conservancy
CO104	Preserve Bent Mountain
CO105	Appalachian Mountain Advocates
CO106	The Wilderness Society
CO107	The Wilderness Society
CO108	Preserve Monroe
CO109	Preserve Giles County
CO110	Four Corners Farm
CO111	Sierra Club

INDIVIDUALS

Nancy Bouldin IND1 Janine Talty IND2 Tambra Pitt IND3 IND4 Natalie Sandell IND5 Loretta Brolsma Peter Montgomery IND6 IND7 David W. Witt Stephen and Anne Bernard IND8 IND9 Jean L. Porterfield

IND10	Sandra
IND11	Natalie Sandell
IND12	Patricia J. Tracy
IND13	Mark Blumen
IND14	Gordon Jones
IND15	Jerolyn K. Deplazes
IND16	Cathy Sizemore
IND17	Caleb Laieski
IND18	Patricia Curran Leonard
IND19	Pat Leonard
IND20	Alden W. Dudley Jr.
IND21	Alden W. Dudley Jr.
IND22	Gretchen Dudley
IND23	Gretchen Link Dudley
IND24	Gretchen Link Dudley
IND25	Mary Ferry
IND26	Gordon Jones
IND27	Pat Leonard
IND28	Mark Blumen
IND29	Robert M. Jones
IND30	Pat Leonard
IND31	Shirley Hall
IND32	Robert and Rosemary Goss
IND33	Pat Curran Leonard
IND34	Gretchen Dudley

IND35	Alden W. Dudley Jr.
IND36	Alden W. Dudley Jr.
IND37	Tim Ligon
IND38	Del Dyer
IND39	Pat Curran Leonard
IND40	Pat Curran Leonard
IND41	Marshall D. and Pamela S. Tessnear
IND42	Louisa Gay
IND43	Barbara Michelsen
IND44	Lynda Majors
IND45	Pat Curran Leonard
IND46	Pat Curran Leonard
IND47	Pat Curran Leonard
IND48	Robert M. Jones
IND49	Donna Jones
IND50	Pat Curran Leonard
IND51	Earle Mitchell
IND52	Pat Curran Leonard
IND53	Pat Curran Leonard
IND54	Pamela L. Ferrante
IND55	Mode A. Johnson
IND56	Pamela L. Ferrante
IND57	Mode A. Johnson

Ian Elliot Reilly

Thomas W. Triplett

IND58

IND60 Pat Curran Leonard

IND61 Sterl B. Morris

IND62 Jerolyn K. Deplazes

IND63 J. Phillip Pickett

IND64 J. Phillip Pickett

IND65 Susan Ryan

IND66 Robert M. Jones

IND67 Elsmere Wayne Wilbourn

IND68 Terri Walker

IND69 Terri Walker

IND70 Michael L. Bentley

IND71 Margaret M. Slayton

IND72 James Walker

IND73 Michael E. Slayton, M.D.

IND74 Pat Curran Leonard

IND75 Pat Curran Leonard

IND76 Pat Curran Leonard

IND77 Pat Curran Leonard

IND78 Zane Lawhorn

IND79 Jerolyn K. Deplazes

IND80 Nancy Bouldin

IND81 Warren H. Cooper

IND82 Pat Curran Leonard

IND83 Mark Blumen

IND84 Guy Buford

IND85 Patricia J. Tracy

IND86 Louisa S. Gay

IND87 Tomas T. Bouldin

IND88 Patricia J. Tracy

IND89 Pat Curran Leonard

IND90 Pat Curran Leonard

IND91 Pat Curran Leonard

IND92 Pat Curran Leonard

IND93 Pat Curran Leonard

IND94 Pat Curran Leonard

IND95 Pat Curran Leonard

IND96 Frank Talbott

IND97 Ruth Talbott

IND98 Dawn E. Cisek

IND99 Jim Steitz

IND100 Mark Blumen

IND101 Kristin Peckman

IND102 Pamela L. Ferrante

IND103 Ruth Sherman

IND104 Jean L. Porterfield

IND105 Judy Sink

IND106 Robert M. Jones (on behalf of Donald Prater)

IND107 Robert M. Jones (on behalf of Donald Prater)

IND108 Robert M. Jones (on behalf of Mr. and Mrs. Rador Vaden)

IND109 Robert M. Jones (on behalf of Peter Montgomery)

IND110	Torsten Sponenberg
IND111	Pat Curran Leonard
IND112	Justin Raines
IND113	Alden W. Dudley Jr.
IND114	Delwyn A. Dyer
IND115	Pat Curran Leonard
IND116	Pat Curran Leonard
IND117	Pat Curran Leonard
IND118	Roger S. Brown
IND119	Thomas Tyler Bouldin
IND120	Linda Parsons Sink
IND121	Roger S. Brown
IND122	Alden Dudley
IND123	Alden W. Dudley, Jr.
IND124	Gretchen Link Dudley
IND125	Gretchen Link Dudley
IND126	Gretchen
IND127	Gretchen Link Dudley
IND128	Gretchen Link Dudley
IND129	Alden W. Dudley Jr.
IND130	Pamela L. Ferrante
IND131	Thomas W. Triplett
IND132	Jerry and Jerolyn Deplazes
IND133	Jerolyn K. Deplazes
IND134	Serina Garst

IND135	Julia Travers
IND136	Thomas Bouldin
IND137	Roger S. Brown
IND138	Patricia Curran Leonard
IND139	Brenda Lynn Williams
IND140	Patricia Curran Leonard
IND141	Patricia Curran Leonard
IND142	Patricia Curran Leonard
IND143	Patricia Curran Leonard
IND144	Patricia Curran Leonard
IND145	Patricia Curran Leonard
IND146	Roger S. Brown
IND147	Howdy Henritz
IND148	Jennifer Fenrich
IND149	Thomas Bouldin
IND150	Tina L. Smusz
IND151	Elizabeth Reeder
IND152	Roger S. Brown
IND153	Bruce Zoecklein
IND154	Suzanne Osborne
IND155	Kaki Comer
IND156	Patricia Curran Leonard
IND157	Patricia Curran Leonard
IND158	Patricia Curran Leonard
IND159	Patricia Curran Leonard

IND160	Patricia Curran Leonard
IND161	Patricia Curran Leonard
IND162	Bruce Zoecklein
IND163	Mark Blumen
IND164	John Snyder
IND165	Lynda Majors
IND166	Tim Ligon
IND167	Alden W. Dudley Jr.
IND168	Cathy Helms
IND169	Maya Bohler
IND170	Maya Bohler
IND171	Maya Bohler
IDN172	Mark Blumen
IND173	Brian Carroll
IND174	Renee D. Godard
IND175	Amber O. Akers
IND176	Jacqueline Lucki
IND177	Justin Raines
IND178	Chris Resa
IND179	Maya Bohler
IND180	Charles W. Maus
IND181	Patricia Curran Leonard
IND182	Patricia Curran Leonard
IND183	Bruce Zoecklein

Timothy L. Dye

IND185	Dwayne Milam
IND186	Bruce Zoecklein
IND187	Ann Devine-King
IND188	Merri Morgan
IND189	Howdy Henritz
IND190	Timothy Detwiler
IND191	Linda L. E. Emrich
IND192	Georgia Haverty
IND193	Georgia Haverty
IND194	Robert S. Emmett
IND195	Bruce W. Zoecklein
IND196	Suzie Henritz
IND197	Mark Blumen
IND198	Dave Miller
IND199	Robert M. Jones (on behalf of Mr. and Mrs. Curtis K. Cook)
IND200	Robert M. Jones (on behalf of Virginia East)
IND201	Robert M. Jones (on behalf of Kandy Davis)
IND202	Robert M. Jones (on behalf of Anna Davis)
IND203	Pamela L. Ferrante
IND204	Barry and Judy Sink
IND205	Thomas P. Epling
IND206	Thomas P. Epling
IND207	Thomas P. Epling
IND208	Thomas P. Epling
IND209	Thomas P. Epling

Louisa S. Gay
Patricia Curran Leonard
Patricia Curran Leonard
Patricia Curran Leonard
Louisa S. Gay
Louisa S. Gay
Patricia Curran Leonard
Warren H. Cooper Jr.
Patricia Curran Leonard
Patricia Curran Leonard
Roberta C. Johnson
RoxAnne Lane Christley
Gerald W. Roller
Bob Johnson
Jean Carlon
Fedessa G. Williams
Peggy Quarles
David C. Schmauss
Frances Dowdy Collins

IND235	Judith Starchild
IND236	Elizabeth Reeder
IND237	Robert L. McCain
IND238	Robert L. McCain
IND239	Robert L. McCain
IND240	Tina Smusz
IND241	Carl E. Zipper
IND242	Carl E. Zipper
IND243	Carl E. Zipper
IND244	Carl E. Zipper
IND245	Orus Ashby Berkely
IND246	Jonathan Hines
IND247	Christopher Corey Allder
IND248	Rebecca Dameron
IND249	Guy W. Buford
IND250	Cynthia Munley
IND251	Shirley Hall
IND252	Patricia Curran Leonard
IND253	Patricia Curran Leonard
IND254	Patricia Curran Leonard
IND255	Patricia Curran Leonard
IND256	Patricia Curran Leonard
IND257	Patricia Curran Leonard
IND258	Richard Ettelson
IND259	Maria Fernanda

Robert M. Jones
Matthew Hall
Rachel Kaminer
Elizabeth Kirk
Guy W. Buford
Elizabeth G. Long
Bruce W. Zoecklein
Carolyn Ford
David and Jeanne Schmauss
Martin Christ
Patricia Curran Leonard
Jerolyn K. Deplazes
Pamela L. Ferrante
Tina Smusz (on behalf of Jacob Hileman)
Tina Smusz
Torsten Sponenberg
Thomas Bouldin
Tina Smusz (on behalf of Chris Swan)
Elaine Fleck
Tina Smusz (on behalf of Emma Hileman)
Sara Kviatkysky
Patricia Curran Leonard
Patricia Curran Leonard
Patricia Curran Leonard
Emily Luhrs

IND285 Patricia Curran Leonard IND286 Kara Jeffries **IND287** Shirley Hall IND288 John Bevans IND289 Carl E. Zipper IND290 Earl and Fern Nichols IND291 Tunis McElwain IND292 Thomas Bouldin IND293 Kim Marche Menier **IND294** Maury W. Johnson IND295 Maury W. Johnson **IND296** Maury W. Johnson IND297 Bill Dooley **IND298** Maury W. Johnson IND299 Maury W. Johnson IND300 Maury W. Johnson **Thomas Bouldin** IND301 IND302 Patricia Curran Leonard **IND303** Devon Johnson IND304 Robert M. Jones (on behalf of Michaela Peta) Robert M. Jones **IND305 IND306** Marc **IND307** Justin Haber Patricia Curran Leonard **IND308**

Patricia Curran Leonard

Guy W. Buford
John Applequist
Patricia Curran Leonard
James Workman
Robert M. Jones (on behalf of Peter Montgomery)
Melissa B. West
Patricia Curran Leonard
Patricia Curran Leonard
David J. Werner
Patricia Curran Leonard
Patricia Curran Leonard
Thomas Bouldin
Judy Sink
Individual
Nan Gray
Nan Gray
Nan Gray
Elizabeth Struthers Malbon
Lillian H. Moore
Louisa Gay
Elisabeth Hauser
William S. and Virginia K. Brink
Alvin E. Wray
Louisa Gay
Anne Lusby-Denham

Kathleen Taylor
Chris Anne Carter
Iris Moye
Alan Daniel O'Hara
Linda Quinn
Shirley and Willis Hall
Tina Smusz (on behalf of Dorothy Domermuth)
Nancu Guile
Elizabeth Reeder
Tina Smusz (on behalf of Mark Hileman)
Robert A. and Louise W. Wey
Teresa Crispin
Joseph C. Pitt
Harold M. "Rocky" Parsons, Jr.
Elizabeth Reeder
Bruce Zoecklein
Bruce Zoecklein
Elizabeth Struthers Malbon
J. Dana McCarron
Ingrid Pankonin
Greg Warren
Robert B. Lineberry
Robert M. Jones (on behalf of Jason Taylor)
Robert M. Jones (on behalf of Jennifer Rathmann)
Tina Smusz (on behalf of Peter and Mary Jane Imhof)

IND360	Robert M. Jones (on behalf of Hersha Evans)
IND361	James Chandler
IND362	James Chandler
IND363	James Chandler
IND364	Tina Smusz (on behalf of Loretta Walker)
IND365	Tina Smusz
IND366	Kathy E. Chandler
IND367	Donna S. Pitt
IND368	James T. Chandler
IND369	Taylor F. Johnson
IND370	Robert M. Johnson (on behalf of Buck Cox and Janet DeGroff)
IND371	Robert M. Johnson (on behalf of Sandra Powell)
IND372	Robert M. Johnson (on behalf of Logan Brooke)
IND373	Robert M. Johnson (on behalf of Kelly Violette)
IND374	David T. MacMillan
IND375	Judith E. Bevans
IND376	Patricia Curran Leonard
IND377	Sandra P. Schlaudecker
IND378	Sandra P. Schlaudecker
IND379	Sandra P. Schlaudecker
IND380	Patricia Curran Leonard
IND381	Patricia Curran Leonard
IND382	Richard Ettleson
IND383	Jim Steitz
IND384	James R. Thomas

IND385 Ashley L. Johnson IND386 Tim Dye **IND387** Patricia Curran Leonard IND388 Elizabeth Thomas IND389 Christine Kane IND390 John Festa IND391 Lauren C. Malhotra **IND392** Stephen D. Trail **IND393** Ryan Wedsock **IND394** Robert M. Jones (on behalf of Bruce and Nora Fugate) IND395 Robert M. Jones (on behalf of Les and Patty Fuller) IND396 Robert M. Jones (on behalf of Donald and Joanna Sunshine) **IND397** Elizabeth Struthers Malbon Patricia Ann "Cookie" Cole **IND398** Carol Yopp IND399 **IND400** Lisa Hyatt IND401 Robert Shippee IND402 Tina Smusz (on behalf of Curtis A. Laub) IND403 Rachael Rose IND404 Carl E. Zipper Mode A. Johnson **IND405** IND406 Dia Broussard IND407 Thomas and Judith Pospichal **IND408** Dwayne Milam

Tina Smusz (on behalf of Mark A. Hileman)

Pamela L. Ferrante
Guy W. Buford
David Seriff
Stephen and Anne Bernard
Mode A. Johnson
David Arthur
Molly Carole Diane Crutchfield
Jack W. Finney
Guy W. Buford
Eleanor Anne Marsh
Louisa Gay
Wil Overman
Elisabeth Tobey
Elizabeth C. Fine
Patricia Curran Leonard
Bob Peckman
Robert Head
Darlene Fife
Sydney Rubin

IND435	Cosmo A. Catalano, Jr.
IND436	Kara Jeffries
IND437	Georgia Haverty
IND438	Elizabeth Struthers Malbon (on behalf of Don Barber)
IND439	Elizabeth Struthers Malbon
IND440	Larissa Bowman
IND441	Michael J. McGee
IND442	Robert Browning
IND443	Luke A. Rostocki
IND444	Elizabeth Reeder
IND445	Bruce W. Zoecklein
IND446	Bill Seale
IND447	Mary Wildfire
IND448	Philip Queen
IND449	Elizabeth Welch
IND450	R. M. Greene
IND451	Doris L. Link
IND452	Jaime Todaro
IND453	Tom Hoffman
IND454	Richard Ettleson
IND455	Diane Wray
IND456	Becky Crabtree
IND457	Elizabeth Struthers Malbon
IND458	Tina Smusz (on behalf of Meriel Russell)
IND459	June Ponder

Nan Gray IND460 IND461 Nan Gray IND462 Ken Goldsmith IND463 Bob Peckman **IND464** Kristin Peckman **IND465** Vic Hasler IND466 **Thomas Bouldin IND467** Reinhard Bouman IND468 Matthew Bergman IND469 Patricia Gundrum Individual IND470 Nan Gray IND471 IND472 Nan Gray Craig B. Humphrey **IND473** Jordan Shenefield IND474 **IND475** Deborah Way Raymond M. Gonda **IND476** IND477 Bruce M. Coffey **IND478** Alison Roxby Corey Grant IND479 Christine Mullon IND480 Michael Levitt IND481 IND482 Sienna Cittadino Richard Chamberlain IND483

Rebecca True

IND485 Guy W. Buford Nicholas F. Polys IND486 Anthony Gonzalez IND487 **IND488** Marianne J. Skeen Pamela Burkhardt IND489 IND490 Mary LaLone IND491 Dianne Broussard IND492 Brian Wooton IND493 Nancy LaPlaca **IND494** Alan Vance Jerolyn K. Deplazes IND495 Jim Workman IND496 IND497 Linda Black Mode A. Johnson **IND498** IND499 Stephen Campbell Andrew D. Hinz IND500 IND501 Corrine Baker IND502 Corrine Baker IND503 Robin Scully Boucher IND504 Bruce W. Zoecklein Tim Ligon IND505 Donald Wayne Jones IND506 Rose Hirschy IND507

Clifford A. Shaffer

Susan McPartland

IND508

IND510	Jennifer Janney
IND511	Elizabeth Reeder
IND512	Bruce M. Coffey
IND513	Thomas Bouldin
IND514	Isaac Witmer
IND515	Andrew Williams
IND516	Lee Ann Williams
IND517	Daniel Miller
IND518	Eve B. Jenkins
IND519	Tina Smusz
IND520	Robin Austin
IND521	Georgia Lynn Banklow
IND522	Owen Ingram
IND523	Audrey Ingram
IND524	Kristin Peckman
IND525	Christine Ingram
IND526	Chris Selmer
IND527	Amanda Page
IND528	Debra Staples
IND529	Ischa Vingle
IND530	S. Fisher
IND531	Mandy Campbell
IND532	Jamie J. Virostko
IND533	Emily Pfeiffer
IND534	Rebecca Tisherman

IND535	Deborah Kushner
IND536	Kristina Webster
IND537	Lynn Cameron
IND538	Shari Farrar
IND539	Amar Kakirde
IND540	Molly Naffke
IND541	Sharon Bouge
IND542	Mary Scott
IND543	Mark Reilly
IND544	Maury W. Johnson
IND545	Maury W. Johnson
IND546	Louisa Gay
IND547	Wilbur and Irene Larew
IND548	Claudia Neely
IND549	Tina Smusz (on behalf of Mark A. Hileman)
IND550	Thomas Bouldin
IND551	Tina Smusz (on behalf of Vicki Tolbert)
IND552	Chris Hazynski
IND553	Pat Chlepas (on behalf of Constantine Chlepas)
IND554	Tina Smusz (on behalf of Debora Warren)
IND555	Tina Smusz (on behalf of Therese B. Lundberg)
IND556	Barbara Coe
IND557	Lauren Krouse
IND558	Jacqueline Lucki
IND559	Susan Thames

Rosemary Goss IND560 Nan Gray IND561 **IND562 Steven Powers IND563** Kevin Klesenski IND564 Regina Lorenzen Susan Cleaver IND565 IND566 **Pris Sears IND567** John Strong IND568 Nicola Tilley Benjamin Upton IND569 Tara Dunderdale IND570 IND571 Josh Moore **IND572** Alyssa Fowers **IND573** Kevin Goth Joseph Roberts IND574 Gorden P. Engelbrecht IND575 Matt Kearns **IND576 IND577** Logan Bockrath **IND578** Lawrence M. Beyer IND579 Bob Peckman H. Randell Grumpelt, Ph.D **IND580** Jennifer S. Baker IND581 **IND582** Randall L. Thomas Marcia Rucker IND583

Individual

IND585 Margaret Roston

IND586 Robert M. Jarrell

IND587 Margaret Roston

IND588 Elise Keaton

IND589 Dollie Wright and Tonya Shackelford

IND590 Charlotte Thomas

IND591 Simone Poirier-Bures and Allen Bures

IND592 Darlene Cunningham

IND593 Margaret Roston

IND594 Robert Stanley

IND595 Elise Keaton

IND596 Individual

IND597 Willa Izzo

IND598 Pat Curran Leonard

IND599 Willa Izzo

IND600 Daniel Angle

IND601 Allyn M. Moss

IND602 Christine Smith

IND603 Pamela Humphrey

IND604 Nan Gray

IND605 Pat Churchman

IND606 Linda Emrich

IND607 Christina Lewencruk

IND608 Individual

IND609 Pat Curran Leonard

Nan Gray IND610 IND611 Lauren Wadsworth JBF IND612 **IND613** Robert J. Gronan IND614 Lorin Salem IND615 David and Teresa Ehrlich Margaret A. Roston IND616 Dianne Broussard IND617 **IND618** Andrew Schenker IND619 Robert Pierson Robert Pierson IND620 IND621 Pat Curran Leonard IND622 Pat Curran Leonard **Raymond Groves** IND623 Elizabeth F. Thomas IND624 IND625 Lauren Cooper Keith Wilson **IND626 IND627** Elise Keaton IND628 Dr. Elizabeth C. Fine IND629 Georgia Haverty Wendell W. Flora IND630 Sam Kessler IND631 Lynn Davis **IND632** James R. Thomas IND633

Pat Curran Leonard

IND635	Robert Pierson
IND636	Pat Curran Leonard
IND637	Roberta Toney
IND638	Laura Dent
IND639	Sarah Waldrop
IND640	Victor Escobar
IND641	Katie Jackson
IND642	Paula Bittinger
IND643	Kenneth J. Srpan
IND644	Michelle Williams
IND645	Tobie Baldwin
IND646	Henry Trease
IND647	Marjorie Lewter
IND648	Pamela L. Ferrante
IND649	Linda Parsons Sink
IND650	Jobyl A. Boone
IND651	Gordon Plocher
IND652	Bob Peckman
IND653	Andrew Ianni
IND654	Amy Dellinger
IND655	Judith Smallwood
IND656	Daniel R. Averill
IND657	Patrick Gabbert
IND658	Tatyana Romanyukha

IND659

Grace M. Terry

IND660 Thomas Bouldin

IND661 James McGrady

IND662 Lynda Majors

IND663 Robert Goss

IND664 Elizabeth Hoffman

IND665 Victoria Hudsperth

IND666 Gene Rose

IND667 Jillian Pramas

IND668 Douglas D. Martin

IND669 Erica Rupp

IND670 Robin Scully Boucher

IND671 Nelson Bailey

IND672 Anthony Mietus

IND673 Anthony Mietus

IND674 Heather Becker

IND675 Marika Svolos

IND676 Larry Thompson

IND677 Christina McIntyre

IND678 Edgar Martin

IND679 Teri Pettipiece

IND680 Eleanor A. Lasky

IND681 Dana Dickson

IND682 John D. Wellman

IND683 Anne W. Nielsen

IND684 Biran Dickman

IND685 January Handl

IND686 Rachel Rugh

IND687 Dainez

IND688 Martin Russell

IND689 Traci York

IND690 Lesley

IND691 Peggy Buhdardt

IND692 Peggy Buhdardt

IND693 Peggy Buhdardt

IND694 Dean Woodall

IND695 Anne L. Henley

IND696 Josh Lipton

IND697 Debbie Naeter

IND698 Debbie Naeter

IND699 Carol Brighton

IND700 Debbie Naeter

IND701 Debbie Naeter

IND702 Maury W. Johnson

IND703 Debbie Naeter

IND704 Lauren Wadsworth

IND705 Debbie Naeter

IND706 Jennifer McGuire

IND707 Betty Jane Cline

IND708 John Rubel

IND709 Pamela Humphrey

John Rubel
Pamela Humphrey
Maury Johnson
Ellen Zinder
Thomas Queen
Pamela Humphrey
Gin Jackson
Pamela Humphrey
Pamela Humphrey
Evan Nicely
John Rubel
John Rubel
Richard Ettelson
Keara Axelrod
Josh Lipton
John Rubel
Jacob Zehnder
Susan and Thomas Bouldin
John Rubel
Jeff Kessler
Aaron McGuire
Kate Sirota
Vicki Pierson
David Yolton
Josh Lipton

IND735	Vicki Pierson		
IND736	Ruth Murphy		
IND737	Anne Canterbury		
IND738	Dale Angle		
IND739	Betty Schwimmer		
IND740	Laura Robinson		
IND741	Jeff Kessler		
IND742	Betty Schwimmer		
IND743	Ruth Murphy		
IND744	Betty Schwimmer		
IND745	Betty Schwimmer		
IND746	Betty Schwimmer		
IND747	Betty Schwimmer		
IND748	Barbara Duerk		
IND749	Mathew Shattuck		
IND750	Susan Molesky		
IND751	Sean Bishop		
IND752	Stephen Legge		
IND753	Perry Martin		
IND754	Guy Werner		
IND755	Chris Loomis		
IND756	Michael Bittinger		
IND757	Karen Kovick		
IND758	Anita Bevins		
IND759	Laura Neale		

IND760 Sandi Webster IND761 Susan Swing IND762 Kristin Peckman **Kurt Bodling IND763** Susan Robertson **IND764** Kristin Peckman **IND765** Emily Susko IND766 IND767 Gwynn Hamilton **IND768** Julia Moore Robert Dellinger IND769 Pat Levy-Lavelle IND770 IND771 Carli Mareneck IND772 Glen Besa Joseph Fagan **IND773** Robert Fener IND774 IND775 Pat Leonard IND776 David Kern IND777 Individual IND778 Theodore Mills-Kelly IND779 Danielle Greene IND780 Megan Motts **Edward Anderson** IND781 **IND782** Meredith Simmons

T. Hatfield

Marilyn Amerson

IND783

IND784

IND785 Christopher Lish

IND786 Suzanne Vance

IND787 Bruce Mahin

IND788 Kara Vaneck

IND789 Deborah Rosen

IND790 David Flores

IND791 Freeda Cathcart

IND792 Thomas Headley

IND793 Lydia Barker

IND794 J. Kark

IND795 Amanda Wilson

IND796 Savannah Neal

IND797 Martha Bergsten

IND798 Donald Jones

IND799 Erin Noakes

IND800 Papi Crabtree

IND801 Robert Peckman

IND802 Sherman Bamford

IND803 Glen Besa

IND804 Patrick Shea

IND805 Carol Geller

IND806 Carl Zipper

IND807 Donald Jones

IND808 Donald Jones

IND809 V. Stone

IND810 Robert Del Vecchio

IND811 Allen Johnson

IND812 Jessica Alley

IND813 Liz Tuchler

IND814 David Ansley

IND815 Arnold Lafon

IND816 Stephen Smith

IND817 Sarah Brunner

IND818 Alyssia Valentin

IND819 Sharlyn Thacker

IND820 K. Casper

IND821 K. Kirkbride

IND822 Kim Kirkbride

IND823 H. Teekell

IND824 Paige Holt

IND825 Caroline Terlecki

IND826 Thomas Bouldin

IND827 Susan Crenshaw

IND828 Lois Martin

IND829 S. Provo

IND830 Thomas and Betty Gilkerson

IND831 Betsy Hughes

IND832 V. Stone

IND833 Robert Miller

IND834 V. Stone

IND835 Lynda Curtis

IND836 William Queen

IND837 Steven Hodges

IND838 Tina Smusz

IND839 Nan Gray

IND840 Linda Sutton

IND841 Lauren Bradford

IND842 William Sydor

IND843 Paul Washburn

IND844 Beth Covington and Michael Martin

IND845 Erin Bicknese

IND846 Anne Petrie Dobbs Brown

IND847 Mode Johnson

IND848 Individual

IND849 Tyler Williams

IND850 Mary Johnson

IND851 Thomas Bouldin

IND852 Robert Massengale

IND853 S. Gordon

IND854 Jessica Scott

IND855 William Limpert

IND856 Sharon Smith

IND857 William Limpert

IND858 David Splitt

IND859 Russell Chisholm

IND860 Jesse Paris

IND861 Anita Puckett

IND862 Anita Puckett

IND863 Cynthia Cook

IND864 Rory Mullennex

IND865 Nick Lasky

IND866 Michelle McAlpin

IND867 Robin Morris

IND868 George Jones

IND869 Kimberley Homer

IND870 Dianne Broussard

IND871 Leigh Anne Weitzenfeld

IND872 Maury Johnson

IND873 Carl Zipper

IND874 Kristin Peckman

IND875 Allison Del Vecchio

IND876 Nancy Evey

IND877 Georgianne Stinnett

IND878 Mark Jennings

IND879 Abigail Benjamin

IND880 Kristin Peckman

IND881 Adrianne Zofchak

IND882 Ryan Hoke

IND883 Millie Smith

IND884 Paul Washburn

IND885 Anna R. Ziegler

IND886 Andrew Klein

IND887 Jonathan Lee

IND888 William Sidebottom

IND889 Irene E. Leech

IND890 Marianne Hughes

IND891 Elisabeth Struthers Malbon (on behalf of Hersha Evans)

IND892 Tina Smusz (on behalf of Jacob Tileman)

IND893 Tina Smusz

IND894 E. Scott Geller

IND895 Judy Vanek

IND896 April Keating (on behalf of Arthur and Judy Roberts)

IND897 Steven Hodges

IND898 Thomas E. Adams, III

IND899 Lynda Majors

IND900 Adrianne Zofchak

IND901 Carrie S. Jubb

IND902 Robin S. Boucher (on behalf of Winema and Wilson Lanoue)

IND903 Erin McElvy

IND904 April Keating

IND905 Thomas E. Adams, III

IND906 Robert M. Jones (on behalf of Andrew and Elisabeth Alden)

IND907 Brian R. Murphy

IND908 Lynda Majors

IND909 Holly L. Scoggins

IND910 Roseanna Sacco IND911 Linda Parsons Sink **Grace Terry IND912 IND913** Katie and Russ Barksdale IND914 **Charles Chong** Joyce Waugh **IND915** IND916 Susie Vance **IND917 Catherine Grant** IND918 James Kocton IND919 **Justin Raines** Natalie Thiele IND920 IND921 Tom Bond Morgan Miller **IND922** Maury Johnson **IND923** James Walker IND924 Joe Chasnoff **IND925** Judith Vanek IND926 **IND927** Loretta Brolsma **IND928** Suzie Henritz IND929 Scott Womack Frances Dowdy Williams Collins **IND930** Suzanne Clewell IND931 Autumn Leah Bryson Crowe **IND932** IND933 Becky Crabtree

Shirley Hall

IND934

IND935 Thomas Johnson

IND936 Amy South

IND937 Bob Liebman

IND938 Richard A. Lynch

IND939 Carli Mareneck

IND940 Dana Olson

IND941 Willis Hall

IND942 Cookie Cole

IND943 Stephen Miller

IND944 Jim Gore

IND945 Roseanne Sacco

IND946 Ann Brown

IND947 Alyssa VonZurich

IND948 Ashby Berkley

IND949 Beth Covington

IND950 Carley Knapp

IND951 Carly Ann Braun

IND952 David Muhly

IND953 Demi Elliott and Ruth Murphy

IND954 Dorothy Larew

IND955 Dale Leshaw

IND956 Robin Skillern

IND957 Dorothy Larew

IND958 Vivian Pranulis

IND959 Scott Miller

IND960 Anne M. Brown

IND961 Suzanne Kidwell

IND962 Lucy Ann Price

IND963 Dana Olson

IND964 Patricia Curran Leonard

IND965 Individual

IND966 Clifford A. Shaffer

IND967 Patricia Curran Leonard

IND968 Bridget Simmerman

IND969 Tom Hoffman

IND970 Allan and Pan Tsang

IND971 Karolyn W. Givens

IND972 Tom Melko

IND973 Don W. Rain

IND974 Lauren Wadsworth

IND975 Lauren Wadsworth

IND976 Carli Mareneck

IND977 Clifford P. Burdette

IND978 Carli Mareneck

IND979 Carli Mareneck

IND980 Alex and Daisy Ermoloff

IND981 Dianna Richardson

IND982 James O. Gore

IND983 Megan Raddant

IND984 Kenneth J. Srpan

IND985 David G. Yolton

IND986 Individual

IND987 Patty Clevis

IND988 Jim and Mareia Leitch

IND989 Virginia D. McWhorter

IND990 Mike Willams

IND991 Timothy J. Lawless

IND992 Lauren Wadsworth

IND993 Ann Soukup

IND994 John J. Walkup III

IND995 Lauren Wadsworth

IND996 Individual

IND997 Deborah Dix

IND998 Individual

IND999 Sandy Arthur

IND1000 Bill Woodrum

IND1001 Anne Bernard

IND1002 Stephen Williamson Bernard

IND1003 Mark W. Dooley

IND1004 J. Wendell Brooks

IND1005 Michael Steven Carter

IND1006 Jacklin Clark

IND1007 Bill Clarke

IND1008 Bridget Kelley-Dearing

IND1009 Patricia Curran Leonard

IND1010	Gretchen Link Dudley
IND1011	Alden W. Dudley Jr.
IND1012	Caroline A. Evans
IND1013	Joan Fanning
IND1014	Samantha Evans
IND1015	Patricia Curran Leonard
IND1016	Robert Leonard
IND1017	William Lattea
IND1018	Glenn W. Loveless
IND1019	Janice Murray
IND1020	Paul F. Crawford
IND1021	Emilie Owen
IND1022	John and Mary Rueckert
IND1023	Joseph and Belinda Webb
IND1024	Constance Abraham
IND1025	Thomas J. Berlin
IND1026	Dianne L. Broussard
IND1027	Anne M. Brown
IND1028	Carly Ann Braun
IND1029	Anne Chopnak
IND1030	James Clewell
IND1031	Patricia Ann "Cookie" Cole
IND1032	Shirley Hall
IND1033	Maury Johnson
IND1034	Carley Knapp

IND1035	Beth Krause
IND1036	Charles and Dorothy Larew
IND1037	Perry Martin
IND1038	Iryene McNeil
IND1039	Virginia D. McWhorter
IND1040	Dana Olson
IND1041	Ronkeith Adkins
IND1042	Ajmal Alami
IND1043	Individual
IND1044	D. Michael Bailey
IND1045	Pamela Barger
IND1046	Liz Belcher
IND1047	CJ Boothe
IND1048	M. Rupert Cutler
IND1049	Susan Crenshaw
IND1050	Elisabeth Daystar
IND1051	Molly A. Dearing
IND1052	Barbara Duerk
IND1053	Pamela L. Ferrante
IND1054	Samuel Gittelman
IND1055	Clarence B. Givens
IND1056	Karolyn W. Givens
IND1057	Nan Gray
IND1058	Georgia Haverty

Meredith Hickman

IND1059

IND1060 Tom Hoffman

IND1061 Pamela P. Humphrey

IND1062 Carolyn Jake

IND1063 Roberta C. Johnson

IND1064 Mode Johnson

IND1065 Samuel L. Lionberger, Jr.

IND1066 Maura Lydon

IND1067 Lauren Malhotra

IND1068 Andrea A. Midkiff

IND1069 JB Mixon

IND1070 Marilyn Moody

IND1071 Cynthia Munley

IND1072 Gena Palmer

IND1073 Kristin Peckman

IND1074 Joel and Ann Rader

IND1075 Michael D. Reynolds

IND1076 Sandra P. Schlaudecker

IND1077 Karen B. Scott

IND1078 Michael T. Scott

IND1079 Mildred H. Scott

PUBLIC COMMENT SESSIONS

PS1A – Room 1 Chatham High School - November 1, 2016 – Chatham, VA

PS1A – Room 2 Chatham High School - November 1, 2016 – Chatham, VA

PS1B – Room 1 Lewis County High School – November 1, 2016 – Weston, WV

PS1B – Room 2	Lewis County High School – November 1, 2016 – Weston, WV
PS2A – Room 1	Franklin County High School – November 2, 2016 – Rocky Mount, VA
PS2A – Room 2	Franklin County High School – November 2, 2016 – Rocky Mount, VA
PS2B – Room 1	Nicholas County High School – November 2, 2016 – Summersville, WV
PS2B – Room 2	Nicholas County High School – November 2, 2016 – Summersville, WV
PS3A – Room 1	Sheraton Hotel – Roanoke – November 3, 2016 – Roanoke, VA
PS3A – Room 2	Sheraton Hotel – Roanoke – November 3, 2016 – Roanoke, VA
PS3B – Room 1	Peterstown Elementary School – November 3, 2016 – Peterstown, WV
PS3B – Room 2	Peterstown Elementary School – November 3, 2016 – Peterstown, WV
PS4A – Room 1	California Area High School – November 9, 2016 – Coal Center, PA
PS4A – Room 2	California Area High School – November 9, 2016 – Coal Center, PA

FA1 – U.S. House of Representatives – Congressman H. Morgan Griffith

20160921-0011 FERC PDF (Unoff 7 3) \ 09/20/2010 H. MOROAN GRIFFITH 9TH DISTRICT, VIRGINIA

COMMITTEE ON **ENERGY AND COMMERCE** SUBCOMMITTEES:

ENERGY AND POWER OVERSIGHT AND INVESTIGATIONS DINGWORTH HOUSE OFFICE BUILDING WASHINGTON, DC 20515 (202) 225-3861 PHONE

323 WEST MAIN STREET ABINGDON, VA 24210 (276) 525-1405 PHONE

Congress of the United Statesfice of (276) 625-1444 fax

Pouse of Representatives

(540) 381-5675 fax

Washington, DC 20515-46092016 SEP 20 P 12: 58

September 9, 2016 FEDERAL ENERGY REGULATORY COMMISSION

The Honorable Norman C. Bay Chairman Federal Energy Regulatory Commission 888 First Street, NE Washington, D.C. 20426

Chairman Bay:

FA1-1

Rick Sizemore of Giles County, Virginia, recently contacted my office with concerns regarding the proposed re-route of the Mountain Valley Pipeline along the New River Conservancy Easement. Per Mr. Sizemore's request, I am passing these concerns along to you.

It is my understanding that the route as initially proposed would have cut through the New River Conservancy Easement as well as through the site of a retreat center and campground for a local church. While a New River Conservancy Variation route has been proposed, which would avoid the Conservancy Easement, Mr. Sizemore has noted that the alternative would now place the pipeline path directly through a nearby sub-division.

Please find enclosed a copy of Mr. Sizemore's correspondence. I appreciate your consideration of these concerns. Please contact Bobby Hamill in my office at bobby.hamill@mail.house.gov or 202-225-3861 with any questions.

2016 - 00158

Section 3.5 of the Environmental Impact Statement (EIS) has been FA1-1 revised with new information regarding the New River Conservancy Route Variation.

FA2 - U.S. Department of Agriculture-Natural Resources Conservation Service

20161011-0035 FERC PDF (Unofficial) 10/11/2016



United States Department of Agriculture

October 3, 2016

ORIGINAL

FILED SECRETARY OF THE COMMISSION

Kimberly D. Bose, Secretary Federal Energy Regulatory Commission 888 First Street NE, Room 1A Washington, DC 20426

ZOIL OCT | | P ≥ 00 FEDERAL SHERGY REGULATORY COMMISSION

Re: Equitrans Expansion Project, CP16-13-000

FA2-1

Based on the information provided, the Natural Resources Conservation Service (NRCS) is unable to make a definitive determination regarding potential impacts of the proposed Equitrans Expansion Project on Pennsylvania NRCS easement holdings. However, it appears that two NRCS easement holdings Greene and Allegheny Counties may be impacted. Please respond with the GIS shapefiles for the project so NRCS can evaluate the potential for impacts on NRCS acquired easement holdings. If we receive no response from you, we will assume you have verified that the Equitrans Expansion Project will not impact any NRCS acquired easement holdings.

Finally, in accordance with the Council on Environmental Quality regulations implementing the National Environmental Policy Act (NEPA) at 40 CFR Section 1508.5, if it is determined that any NRCS acquired easement holdings will be impacted, NRCS formally requests that NRCS be granted cooperating agency status in the completion of the environmental assessment or environmental impact statement for the Equitrans Expansion Project to ensure that the impact of project on NRCS acquired easement holdings is fully and adequately considered.

Thank you for your timely assistance and cooperation with this request. If you have any questions or comments, please contact Gwendolyn Crews on my staff at Gwendolyn.crews@pa.usda.gov or by phone at 717-237-2218.

Sincerely,

Denise Coleman State Conservationist

Cc: Andree DuVarney, National Environmental Coordinator, USDA-NRCS

Wayne Van Rooyen, Realty Specialist, USDA-NRCS
Don Riley, Ecologist USDA-NRCS

David Steele, Acting Assistant State Conservationist for Operations, USDA-NRCS Hathaway Jones, Easement Management Analyst, USDA-NRCS

Natural Resources Conservation Service East Park Drive, Suite 2 Harrisburg PA 17111 Voice: 717-237-2100 | Fax: 717-237-2238

Helping People Help the Land

USDA is an equal opportunity provider and employer

FA2-1 Equitrans provided the NRCS with GIS shapefiles in October 2016. See also comment FA7-1, which states that NRCS did not identify any NRCS easements.

FA3 – U.S. Department of Agriculture – Forest Service

20161025-5044 FERC PDF (Unofficial) 10/25/2016 12:01:21 PM



Forest Service George Washington and Jefferson

National Forests

5162 Valleypointe Parkway Roanoke, VA 24019 540-265-5100

File Code: 1900; 2720 **Date:** October 24, 2016

Kimberly D. Bose, Secretary Federal Energy Regulatory Commission 888 First St., N.E., Room 1A Washington, DC 20426

Dear Ms. Bose:

FA3-1

Subject: Request for Site-Specific Design of Stabilization Measures in Selected High-

Hazard Portions of the Route of the proposed Mountain Valley Pipeline Project in

the Jefferson National Forest

OEP/DG2E/Gas 3

Mountain Valley Pipeline, LLC Docket No. CP16-10-000

The Forest Service submits an information request to Mountain Valley Pipeline, LLC to support the Forest Service's review of MVP's special use proposal for the proposed Mountain Valley Pipeline Project (MVP Project). The proposed project would affect 3.4 miles of National Forest System lands on the Jefferson National Forest.

In the attached document, we discuss the objectives of our request for the site-specific design of stabilization measures in selected high-hazard locations along the proposed MVP Project route. We also discuss the methods we followed and the criteria we used to select the representative sites.

For questions, please contact Jennifer Adams, Special Project Coordinator, at (540) 265-5114 or by email at jenniferpadams@fs.fed.us.

Sincerely,

JOBY P. TIMM Forest Supervisor

cc: Mountain Valley Pipeline, LLC



Caring for the Land and Serving People

4



FA3-1 The FS's data request to Mountain Valley is noted. The final EIS has been updated to reflect information provided by Mountain Valley in relation to this data request.

FA4 – U.S. Army Corps of Engineers

20161027-0011 FERC PDF (Unofficial) 10/27/2016

PF15-3



DEPARTMENT OF THE ARMY US ARMY CORPS OF ENGINEERS NORFOLK DISTRICT FORT NORFOLK

FORT NORFOLK 803 FRONT STREET NORFOLK VA 23510-1011

FILED SECRETARY OF THE

October 20, 2016

2016 OCT 27 P 4: 24

Western Virginia Regulatory Section NAO-2015-00898

FEDERAL CHERRY REGULATORY COLUMNSSION

Kimberly D. Bose, Secretary Federal Energy Regulatory Commission 888 First Street, NE Room 1A Washington, DC 20426

ORIGINAL

Dear Ms. Bose:

FA4-1

Many projects proposed by the Federal Energy Regulatory Commission (FERC) require permits from the Corps of Engineers. These projects are subject to compliance with Section 106 of the National Historic Preservation Act of 1966.

According to 36 CFR 800.2(a)(2):

"...If more than one Federal agency is involved in an undertaking, some or all [of] the agencies may designate a lead Federal agency, which shall identify the appropriate official to serve as the agency official who shall act on their behalf, fulfilling their collective responsibilities under section 106. Those Federal agencies that do not designate a lead Federal agency remain individually responsible for their compliance with this part."

Pursuant to the above provision, FERC is hereby designated as the lead federal agency to fulfill the collective Federal responsibilities under Section 106 for the following undertaking, which FERC has determined will have an adverse effect on historic resources:

Mountain Valley Pipeline Project (OEP/DG2E/Gas 3, Mountain Valley Pipeline LLC, Docket No. PF15-3-000) (MVP)

The Corps authorizes FERC to conduct Section 106 coordination on its behalf. Any Memorandum of Agreement prepared by FERC under 36 CFR 800.6 should include the following clause in the introductory text:

"WHEREAS, pursuant to Section 10 and/or Section 404 of the Clean Water Act, a Department of the Army permit will likely be required from the Corps of Engineers for this project, and the Corps has designated FERC as the lead federal agency to fulfill federal responsibilities under Section 106; and"

FA4-1

The FERC's designation as the lead federal agency for consultations under Section 106 of the NHPA and Section 7 of the ESA is noted. The FERC's roles as lead federal agency is required by EPAct and the 2002 Interagency Agreement, as discussed in section 1.3.1 of the draft EIS.

FA4 – U.S. Army Corps of Engineers

20161027-0011 FERC PDF (Unofficial) 10/27/2016

-2-

FA4-1 cont'd In accordance with 50 CFR 401.07, FERC is also designated as the lead Federal agency for consultation with the U. S. Fish and Wildlife Service and the National Marine Fisheries Service (NMFS) concerning potential effects to Federally-listed threatened and endangered species.

In addition, FERC is designated as the lead Federal agency for consultation with NMFS for Essential Fish Habitat, as required under Section 305(b)(2) of the Magnuson Stevens Fishery Conservation and Management Act.

Should you have any questions, you may contact Mr. Todd Miller at 804-323-3782 or todd.m.miller@usace.army.mil.

Sincerely,

Digitally signed by FRFUEINNIFERS. 1261 387898 DN: c=US, o=US. Government, ou=Dot), ou=PKI, ou=USA, cn=FRFUEINNIFES. 1261 387898 Date: 2016.10.20 16:1406-04'00'

Jennifer S. Frye Chief, Western Virginia Regulatory Section

Copies Furnished:

Virginia Department of Historic Resources, Richmond Cindy Schulz, U.S. Fish and Wildlife Service, Virginia Field Office

2

FA5 – U.S. Army Corps of Engineers

20161107-0096 FERC PDF (Unofficial) 11/07/2016 **DEPARTMENT OF THE ARMY** HUNTINGTON DISTRICT, CORPS OF ENGINEERS **502 EIGHTH STREET HUNTINGTON, WEST VIRGINIA 25701-2070** REPLYTO ATTENTION OF November 1, 2016 ORIGINAL Real Estate Division Acquisition and Management Branch SUBJECT: Burnsville Lake, Braxton County, Mountain Valley Pipeline, LLC Easement Request, Docket No. CP16-10-000 Kimberly D. Bose, Secretary Federal Energy Regulatory Commission 888 First S. N.E., Room 1A Washington, DC 20426 Dear Ms. Bose: This letter is to provide our comments to FERC regarding the Mountain Valley Pipeline, LLC (MVP) request for a 42 inch natural gas pipeline that will cross the Huntington District, Burnsville Lake Project fee land and flowage easement. FA5-1 Mountain Valley Pipeline, LLC should post key Burnsville Dam elevation data (Top of Flood Control Pool: 825.00 feet; Probable Maximum Flood; 833.70 feet) on all design and as-built drawings and take these elevations into consideration when designing the pipeline installation. FA5-2 The proposed pipeline installation must not result in a net decrease in the flood control storage of Burnsville Dam. MVP should evaluate the proposed pipeline installation alignment for potential FA5-3 aggressive subsurface conditions with regard to designing/implementing corrosion protection measures on the pipeline. MVP should perform geotechnical subsurface explorations along the proposed pipeline installation alignment to better define subsurface conditions and design FA5-4 requirements, particularly regarding the feasibility of completing the proposed conventional bore beneath the Weston Gauley Bridge Turnpike Trail. Drill spoil and excess excavated material, soil and rock, from pipeline installation. FA5-5 maintenance, repairs, and/or abandonment should be disposed of at an

As requested by the FERC, Mountain Valley filed a response to the COE's letter on February 17, 2017 (Attachment General 3a Accession number 20170217-5199). In that response Mountain Valley stated elevation data would be added to pre-construction alignment sheets. In flood prone areas, Mountain Valley would use aggregate filled sacks to weigh down the pipeline.

FA5-1

FA5-3

FA5-2 According to Mountain Valley, following construction existing contours would be restored as close as possible. Mountain Valley would maintain existing flow patters and surface hydrology. Therefore, impacts to the flood control storage of the Burnsville Dam is not expected.

As discussed in section 2 of the EIS, the pipeline would be coated with a protective coating of fusion-bonded epoxy or other approved coating that would inhibit corrosion by preventing moisture from coming into direct contact with the steel. In addition, a cathodic protection system, which helps prevent corrosion of underground facilities, would be installed. Periodic inspections in accordance with DOT/PHMSA regulations 49 CFR 192.465 would be conducted.

FA5-4 Mountain Valley would complete subsurface investigations of the Weston and Gauley Bridge Turnpike Trail prior to the start of construction. Desktop and field surveys indicate that the proposed conventional bore installation has a low risk of failure.

FA5-5 Mountain Valley would spread excess spoil along the existing private right-of-way on either side of COE property.

FA5 – U.S. Army Corps of Engineers

	2
FA5-5 cont'd	 approved landfill site located outside the project operations defined flowage easement and fee land. Maintenance debris, cleanout, and purging fluids must be contained and disposed of offsite at an approved facility by MVP.
FA5-6	MVP to include Huntington District on the emergency notification/management list.
FA5-7	It is requested that MVP bore under the property in it's entirely and not disturb any Government property on the surface.
FA5-8	Adequate screening should be left on each side of the bore so users of the trail do not see the unsightly right-of-way with no trees.
FA5-9	The surface of the turnpike shall not be crossed at any point with any motorized vehicles except by using County Route 46 near Mt. Hope Church.
FA5-10	Access shall not be obtained by using any part of the Weston Gauley Bridge Turnpike that is located on Government property.
FA5-11	The right-of-way fence that delineates the turnpike shall not be disturbed in any way.
FA5-12	Due to the pipeline crossing Government Flowage Easement the following paragraph needs to be added to the Easement.
	CONSENT TO EASEMENT STRUCTURES
	Subject to all the conditions herein, consent of the United States is hereby granted for the installation, operation, maintenance, and removal of a 42-inch diameter natural gas pipeline on Tract No. 723E in which the United States owns a perpetual flowage easement; provided, however, that this consent is granted pursuant to the provisions of and subordinate to the rights granted to the United States in said land. The area over which consent herein is granted is shown in green on Exhibit (?), attached hereto and made a part hereof. This consent does not wave the necessity for the grantee to obtain appropriate rights from the owners of the fee title to the property.

FA5-7	Mountain Valley has agreed to the COE's request to avoid surface disturbance of COE property. Mountain Valley would install the pipeline using an approximately 130 foot conventional bore beneath COE property.
FA5-8	Mountain Valley would leave approximately 20 feet of trees on either side of the Weston and Gauley Bridge Turnpike Trail.
FA5-9	Mountain Valley would adhere to the COE's request that the surface of the turnpike should not be crossed at any point with any motorized vehicles except by using County Route 46 near Mt. Hope Church.
FA5-10	Mountain Valley would adhere to the COE's request that access would not be obtained by using any part of the Weston and Gauley Bridge Turnpike Trail within government property.
FA5-11	Mountain Valley would adhere to the COE's request that the COE's right-of-way fence not be disturbed.
FA5-12	Mountain Valley agrees to include the COE's Government

Flowage Easement Language to the crossing agreement.

included on the emergency notification list.

Mountain Valley stated the Huntington District would be

FA5-6

FA5 – U.S. Army Corps of Engineers

20161107-0096	FERC PDF	(Unofficial)	11/07/2016
---------------	----------	--------------	------------

3

FA5-12 cont'd Ms. Anita Bradburn, Realty Specialist for the Burnsville Lake Project, is our point of contact and is available to assist and answer any questions you may have regarding this issue. You may contact her at (304) 399-5890 or anita.s.bradburn@usace.army.mil.

Sincerely

Kenneth R. Bumgardner Chief, Real Estate Division

CF:

Ms. Victoria Craft DOI, Bureau of Land Management 273 Market Street Flowood, MS 39232

FA6 – U.S. Department of Agriculture – Forest Service

20161115-5013 FERC PDF (Unofficial) 11/14/2016 5:52:43 PM



Forest Service George Washington and Jefferson

National Forests

5162 Valleypointe Parkway Roanoke, VA 24019 540-265-5100

File Code: Date: 1900; 2720 November 14, 2016

Kimberly D. Bose, Secretary Federal Energy Regulatory Commission 888 First St., N.E., Room 1A Washington, DC 20426

Dear Ms. Bose:

Subject:

Comments on the Plan of Development for the Proposed Mountain Valley

Pipeline Project OEP/DG2E/Gas

Mountain Valley Pipeline, LLC Docket No. CP16-10-000

FA6-1

The Forest Service submits comments on the Plan of Development (POD) for the Mountain Valley Pipeline Project (MVP Project) proposed by Mountain Valley Pipeline, LLC (MVP). The proposed MVP Project would affect 3.4 miles of National Forest System lands in the Jefferson National Forest.

Our comments are contained in the attached table. We acknowledge that the POD will require several iterations to incorporate the required details, accommodate any changes that may be necessary due to route variations, and afford time for additional discussions. Therefore, we recommend that MVP incorporate our comments and resubmit a subsequent version for our review. We appreciate the opportunity to review the POD.

For questions, please contact Jennifer Adams, Special Project Coordinator, by phone at (540) 265-5114 or by email at jenniferpadams@fs.fed.us.

Sincerely,

JOBY P. TIMM Forest Supervisor

cc: Mountain Valley Pipeline, LLC

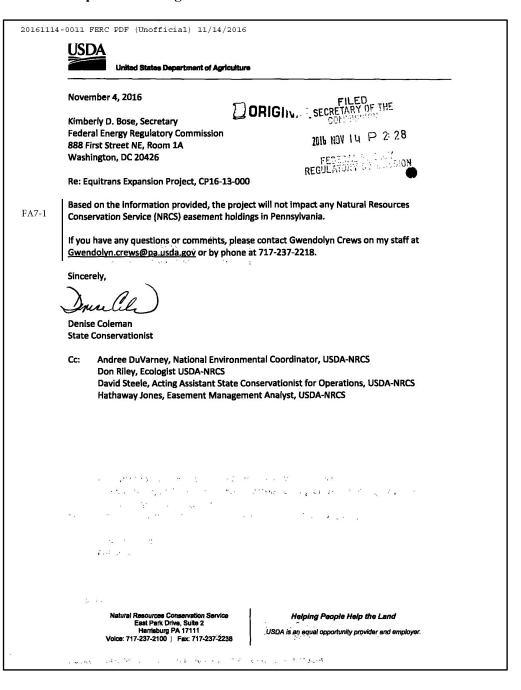


Caring for the Land and Serving People

yeled Paper

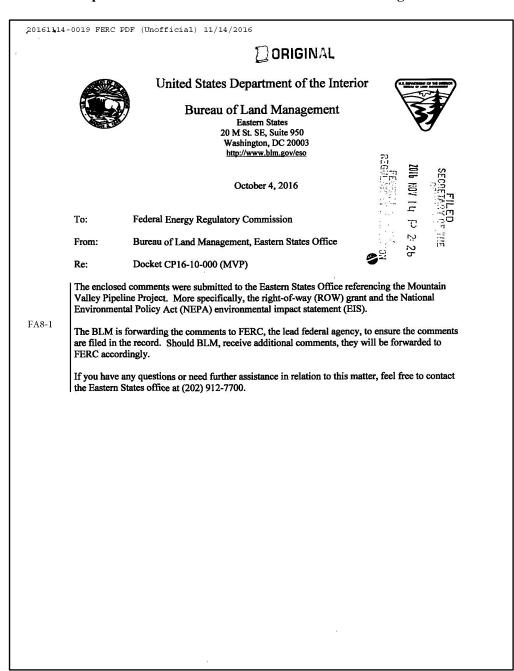
FA6-1 The FS's comments on Mountain Valley's Plan of Development (POD) are noted. Sections of the final EIS have been updated to reflect Mountain Valley's revised POD as appropriate.

FA7 - U.S. Department of Agriculture - Natural Resources Conservation Service



FA7-1 The NRCS's comment that the EEP would not impact any NRCS easements in Pennsylvania is noted.

FA8 - U.S. Department of the Interior - Bureau of Land Management



FA8-1

As stated in section 2 of the EIS, the MVP would consist of a 125-foot construction nominal right-of-way and a 50-foot-wide permanent right-of-way. In the draft EIS, the FS had proposed a 500-foot-wide right-of-way to reallocate to Rx 5C-Designated Utility Corridors for potential future collocation opportunities. In the final EIS the FS no longer proposes to reallocate any lands to the Rx 5C-Designated Utility Corridor and there would not be a 500-foot wide corridor identified for future collocation opportunities. The FS has reconsidered the Forest Plan amendment in the draft EIS that proposed to allocate a 500-foot corridor along the pipeline to the management prescription Rx 5C-Designated Utility Corridors. The primary intent of the Forest Plan standard (FW-248) requiring this change in management emphasis for any new utility corridor was to reduce fragmentation and minimize visual impacts by encouraging the collocation of any future linear corridors. Although the Forest Plan did not specify a certain width for the Rx change, a width of 500 feet had been proposed in the draft EIS to allow for the operation and maintenance of an existing utility (approximately 50 feet) and the construction, operation and maintenance of an additional linear utility.

The MVP is the first time a new linear utility corridor has been proposed on the Forest since the Forest Plan was revised in 2004. Almost all of the existing utility corridors, both transmission and natural gas, on the Forest were constructed either before the lands were acquired by the FS or several decades ago. The FS acknowledges the concerns raised in numerous public comments received on this proposed amendment. In particular, the boundaries of NFS lands in the Forest are considerably interspersed among adjacent lands. A reallocation to the Rx 5C on NFS lands could encourage future collocation that could result in impacts to landowners outside Forest management. The FS also acknowledges how difficult it can be to collocate in the Forest's mountainous terrain where locations may not be logistically feasible, or environmentally preferable, to accommodate an additional use. Although existing utility corridors may offer some advantages for collocation, any future proposals would still be required to undergo extensive on-site evaluation, NEPA, and public involvement.

For all of these reasons, the FS no longer proposes to reallocate the MVP corridor to the Rx 5C-Designated Utility Corridors. Instead, the FS proposes to exempt the MVP from Forest Plan standard (FW-248) that requires a reallocation of new utility corridors to the Rx 5C and keep the operational MVP corridor in the existing management prescriptions. See section 4.8.2.6 for further discussion.

FA9 – U.S. Department of Agriculture – Forest Service



Forest Service

George Washington and Jefferson

National Forests

5162 Valleypointe Parkway Roanoke, VA 24019 540-265-5100

File Code:

1900: 2720

Date:

November 15, 2016

Kimberly D. Bose, Secretary Federal Energy Regulatory Commission 888 First St., N.E., Room 1A Washington, DC 20426

Dear Ms. Bose:

Subject:

Forest Service's Information Request for the Proposed Mountain Valley Pipeline

Project

OEP/DG2E/Gas

Mountain Valley Pipeline, LLC Docket No. CP16-10-000

The Forest Service submits a request for additional information for the Mountain Valley Pipeline Project proposed by Mountain Valley Pipeline, LLC (MVP). The proposed MVP Project would affect 3.4 miles of National Forest System (NFS) lands in the Jefferson National Forest.

FA9-1

Our requests for additional information are contained in the attachment. We request this information to ensure all potential project effects on NFS lands are identified, disclosed, and analyzed as early in the process as possible. We appreciate MVP's responses to the Forest Service's previous and current information requests.

For questions, please contact Jennifer Adams, Special Project Coordinator, by phone at (540) 265-5114 or by email at jenniferpadams@fs.fed.us.

Sincerely,

JOBY P. TIMM Forest Supervisor

cc: Mountain Valley Pipeline, LLC



Caring for the Land and Serving People

FA9-1

The FS's data request to Mountain Valley is noted. The final EIS has been updated to reflect information provided by Mountain Valley in relation to this data request.

FA10 – U.S. Department of the Interior – Bureau of Land Management

20161206-0011 FERC PDF (Unofficial) 12/05/2016



United States Department of the Interior

Bureau of Land Management

Eastern States 20 M St. SE, Suite 950 Washington, DC 20003 http://www.blm.gov/eso



November 30, 2016

To:

Federal Energy Regulatory Commission

From:

Bureau of Land Management, Eastern States Office

Docket CP16-10-000 (MVP)

FA10-1

The enclosed comments were submitted to the Bureau of Land Management (BLM) Eastern States Office referencing the Mountain Valley Pipeline Project. More specifically, the right-ofway (ROW) grant and the National Environmental Policy Act (NEPA) environmental impact statement (EIS).

The BLM is forwarding the comments to FERC, the lead federal agency, to ensure the comments are filed in the record. Should BLM, receive additional comments, they will be forwarded to FERC accordingly.

If you have any questions or need further assistance in relation to this matter, feel free to contact the BLM Mountain Valley Pipeline Project Manager, Vicki Craft, Southeastern States District office at (601) 919-4650.

Frankie Morgan

Acting Supervisory Land Law Examiner Division of Geospatial Services

FA10-1

The experiences with the previous pipeline construction on Peters Mountain have been valuable in identifying potential impacts, mitigation measures, and monitoring procedures that have been incorporated into the analysis for the MVP.

The FS has worked extensively with Mountain Valley for an inventory, analysis, and evaluation of the geologic, soil, and hydrologic resources that could be affected by this project. The FS has also consulted with a third party consultant for the technical review of this information. The Plan of Development (POD) is a document developed between the FS, BLM, and Mountain Valley that contains the design features, mitigation measures, roles and responsibilities, monitoring, and procedures for the construction and operation of the pipeline on NFS lands. The POD would be incorporated into BLM's Right-of-Way Grant if the project is authorized.

The applicable mitigation measures designed to minimize the potential for soil movement and to ensure adequate restoration and revegetation are identified in the Erosion and Sediment Control Plan (POD, Appendix C), Landslide Mitigation Plan (POD, Appendix F), the Site Specific Design of Stabilization Measures in High Hazard Portions of the Route (POD, Appendix G), the Restoration Plan (POD, Appendix H), and the Winter Construction Plan (POD, Appendix L). Mountain Valley would also follow the FERC Plan and the BMPs for the states of West Virginia and Virginia. Mountain Valley would have geotechnical inspectors for daily inspections during construction in areas of potential subsistence or landslide concern.

The applicable mitigation measures in the POD to protect wetlands and minimize compaction include: limiting the construction right-of-way width to 75 feet through wetlands (unless approved by the FERC); placing equipment on mats; using low-pressure ground equipment; limiting equipment operation and construction traffic along the right-of-way; locating ATWS more than 50 feet away from wetland boundaries (unless approved by the FS); cutting vegetation at ground level; limiting stump removal to the trench; segregating the top 12 inches of soil, or to the depth of the topsoil horizon; using "push-pull" techniques in saturated wetlands; limiting the amount of time that the trench would be open by not trenching until the pipe is assembled and ready for installation; not using imported rock and soils for backfill; and not using fertilizer, lime, or mulch during restoration in wetlands. Mountain Valley would also follow the FERC Procedures.

FA10 – U.S. Department of the Interior – Bureau of Land Management

FA10-1 (cont'd) It is also noted that Mountain Valley adopted a minor route variation (FS 71) that modified the crossing of Craig Creek, reducing the number of crossings and later incorporated another variation to minimize impacts to a 100-foot riparian area where the pipeline would parallel Craig Creek. In addition, Mountain Valley has committed to limit construction (including waterbody crossings) in the Craig Creek area to times of dry weather or low water flow. Mountain Valley would also continue to work with the FS and VADEQ during the development and implementation of high quality and multiple tiered erosion control measures at the proposed Craig Creek crossing to minimize potential erosion and subsequent water quality impacts.

Additionally, oversight responsibilities for MVP, FERC, FS, and BLM are described in the POD (Environmental Compliance Management Plan, Appendix M) that would apply to the construction, operation, and maintenance of the project on NFS lands. The FS Authorized Officer would be responsible for administering and enforcing Right-of-Way Grant provisions and would have stop work authority. The FS Authorized Officer's designated representatives would be responsible to ensure stipulations and mitigation measures included in the POD are adhered to during project construction, operation, and maintenance. BLM would also have an Authorized Officer who would work with the FS to ensure the work is being conducted in accordance with the Right-of-Way Grant and agreed upon conditions. BLM would also have stop work authority. Field variance requests would be coordinated with the Authorized Officers.

Old growth inventories were conducted by Mountain Valley and by the FS that found 13.2 acres of the Dry-Mesic Oak Forest and 1.7 acres of the Dry and Dry-Mesic Oak-Pine Forest old growth community types would be harvested during project construction. Dry-Mesic Oak Forest is the most represented old growth community type (44 percent) of identified existing old growth on the Forest whereas Dry and Dry-Mesic Oak-Pine Forest represents 18 percent of identified existing old growth. Existing Dry-Mesic Oak Forest old growth represents approximately 8 percent of the estimated total acres of this community type across the Forest. Existing Dry and Dry-Mesic Oak-Pine old growth represents approximately 6 percent of the estimated total acres of this community type across the Forest. The FS acknowledges that while old growth is not replaceable and the harvest of old growth cannot be mitigated, the acres impacted by the MVP Project would not change the ability of these two old growth communities to be represented across the forest landscape.

FA10 – U.S. Department of the Interior – Bureau of Land Management

FA10-1 (cont'd)

Mountain Valley evaluated several crossing locations of the ANST as described in section 3. The location of the pipeline crossing the ANST at Peters Mountain occurs where no other major impacts already exist. The project design specifies that the pipeline would use a conventional auger bore machine underneath the ANST. Should the conventional bore under the ANST fail, MVP would utilize the methods described in the Contingency Plan for the Proposed Crossing of the Appalachian National Scenic Trail (POD, Appendix E) that does not include an open trench crossing of the ANST. The contingency methods include reattempting the bore, using a microtunnel boring machine, or using the direct pipe method (trenchless). Since the draft EIS release, the FS has worked with Mountain Valley on the location of the bore entry and exit points to go under the ANST such that there is now an approximate 300-foot buffer from the ANST footpath. With mitigation measures for supplemental plantings, those points should not be visible from the ANST within this Rx 4A area and as such, there is no longer a need to lower the Scenic Integrity Objective at this crossing from High to Moderate.

The FS is working with Mountain Valley to incorporate additional mitigation measures, such as reducing the permanent operational right-of-way that is converted to herbaceous cover from 50 feet wide to 10 feet wide for its length on the Jefferson National Forest. This would significantly reduce the visibility of the pipeline, especially when viewed in the far middleground and background distance zones, and it would reduce or eliminate its visibility when viewed on an angle. Along the edge of this linear corridor a variety of FS approved shrubs, small trees and shallow rooted trees should be planted and maintained along a slightly undulating line in order to break up the straight edge and offer a variety of plant heights to reduce a hard shadow line. Reducing the herbaceous right-of-way width and allowing more of a vegetative transition within the operational corridor (i.e., grasses over the pipeline then shrubs between the grasses and treeline) would help mitigate the effects of the change to the scenic character of the area. This would also lessen the visual impacts of the pipeline as seen from the ANST from other viewsheds, including KOPs that were identified in public comments.

Hybrid Alternative 1A is described in section 3.4.2 of the EIS.

FA11 – U.S. Department of the Interior – OEPC

20161223-5049 FERC PDF (Unofficial) 12/22/2016 5:05:47 PM



United States Department of the Interior

OFFICE OF THE SECRETARY
Office of Environmental Policy and Compliance
Custom House, Room 244
200 Chestnut Street
Philadelphia, Pennsylvania 19106-2904

December 22, 2016

9043.1 ER 16/0527

Honorable Kimberly D. Bose, Secretary Federal Energy Regulatory Commission 888 First Street NE Washington, D.C. 20426

Re: Comments on the Federal Energy Regulatory Commission (FERC)
Draft Environmental Impact Statement (DEIS) for the Proposed Mountain Valley
Project (MVP) by the Mountain Valley Pipeline Company, LLC and proposed
Equitrans Expansion Project by the Equitrans LP; FERC No. CP16-10-000, CP1613-000; Pennsylvania, West Virginia and Virginia

FA11-1

The Department of the Interior (DOI) - the National Park Service (NPS), Bureau of Land Management (BLM) and United States Geological Survey (USGS) have reviewed the Draft Environmental Impact Statement (DEIS) for the proposed Mountain Valley Pipeline Project (MVP) and Equitrans Expansion Project (EEP). The US Fish and Wildlife Service (FWS) is also consulting with FERC on this project under the requirements of Section 7 of the Endangered Species Act.

The Mountain Valley Pipeline LLC (Mountain Valley) has requested authorization to construct and operate the MVP in West Virginia and Virginia for the purpose of providing approximately 2 billion cubic feet per day (Bcf/d) of natural gas transportation service from the Appalachian Basin to markets in the Mid-Atlantic and Southeastern United States. Equitrans, LP has requested authorization to construct and operate natural gas facilities in Pennsylvania and West Virginia to transport about 0.4 Bcf/d of natural gas north-south on its system to serve markets in the Northeast, Mid-Atlantic, and Southeast, through interconnections with other interstate systems, including the proposed MVP.

In general, DOI bureau review has resulted in the conclusion that the current DEIS lacks sufficient information to perform adequate analysis of impacts to DOI resources. The DOI has appended the comments of the US Forest Service, which state similar concerns. The following comments provide detailed issues and concerns regarding each DOI bureau.

1

FA11-1 The ANST is discussed in sections 3, 4.8, and 4.10 of the EIS.

FA11 – U.S. Department of the Interior – OEPC

20161223-5049 FERC PDF (Unofficial) 12/22/2016 5:05:47 PM

The National Park Service

FA11-1 cont'd NPS previously filed scoping comments on the MVP Project in June, 2015. NPS has concerns regarding potential impacts to the Appalachian National Scenic Trail (ANST or Trail), and the Blue Ridge Parkway (BLRI), both units of the National Park System. Overall NPS concerns include inadequacies of the DEIS, the lack of alternatives analysis for the ANST, lack of visual impact analysis and the Forest Plan amendments, and lack of consultation under Section 106 of the National Historic Preservation Act (NHPA). We also provide a short note about compliance activities on the BLRI. Each is discussed below.

FA11-2

I. <u>Inadequacy of the DEIS</u>

Analyzing the DEIS for the MVP Project was challenging for NPS due to the DEIS missing critical information. Supplemental information was added without adequate public notice over the course of the comment period, also creating confusion. Some of the information FERC has ordered to be provided is still missing at this late date. Contradictory, incomplete or incorrect information appears in the DEIS, and major categories for analysis are either missing or incomplete. More information is provided on these problems below.

DEIS Comment Period and Process Problems

NPS believes the DEIS was released for public comment prematurely and without the information necessary to complete a meaningful analysis of impacts. NPS noted numerous instances throughout the DEIS describing additional important information that FERC ordered the applicant to provide before the DEIS comment period ended. This information was critical to analyzing the impacts of the proposed MVP pipeline. Three large supplemental filings were made on October, 14, 21, and 28, 2016. We believe some of the FERC ordered information is still outstanding. This late provision of critical information in effect significantly shortened the comment period and made commenting on this project a significant challenge. Information submissions to the FERC docket without additional public notification require an exceptional level of diligence to ensure that all materials are found and included in one's analysis. NPS is not sure to this day that all such submissions were obtained.

There are several instances in the DEIS where FERC recommends adoption of route alternatives and subsequent filing of alignment sheets, maps, and updated environmental information associated with the route change. The NPS has reviewed three draft EIS's released by FERC within the last eight months for proposed pipelines with routes crossing the ANST. All of them were released with incomplete information to adequately assess and comment on potential impacts to NPS administered resources. NPS would prefer to see complete DEISs released so that adequate comments can be prepared.

The schedules set for EIS development and public comment should align with CEQ regulations stating that, "The draft EIS must fulfill and satisfy to the fullest extent possible the requirements

2

FA11-2

We disagree. The issuance of the draft EIS was not premature; the FERC staff spent about two years on its analysis. We were assisted in the preparation of the draft EIS by agencies within the USDOI, including the BLM, who is a cooperating agency. While some information was still pending at the time of issuance of the draft EIS, the lack of this final information does not deprive the public of a meaningful opportunity to comment on the projects potential impacts on a range of environmental resources, and measures that would avoid, reduce, or mitigate those impacts. The courts have held that final plans are not required at the NEPA stage (Robertson v Methow Valley Citizens Council 490 U.S. 332 [1989]). The draft EIS was based on environmental surveys of almost 90 percent of the MVP pipeline route, so data are nearly complete. The EIS includes sufficient detail to enable the reader to understand the environmental issues raised by the proposed projects and consider a reasonable range of alternatives. See the February 3, 2017 answer to comments filed by Mountain Valley that addressed the adequacy of the draft EIS (Accession number 20170203-5263). The courts have ruled that a draft EIS is not an agency's final findings, is just a draft, and is intended under the NEPA to be a "springboard for public comment" and to "elicit suggestions for change" (National Commission for the New River v FERC 374 F3rd 1323 [DC Circuit 2004]). The Applicants must file information requested in the draft EIS on our e-Library system which is available to the public. Therefore, the public can comment on that information at the time of its filing. In addition, the draft EIS meets the requirements of the CEQ implementing regulations for complying with the NEPA. All comments received on the draft EIS were considered by FERC staff in preparing the final EIS. Those received during the comment period, which ended on December 22, 2016, received direct responses by FERC staff in appendix AA of the final EIS. The final EIS has also been updated with new information where it is available.

FA11 – U.S. Department of the Interior – OEPC

20161223-5049 FERC PDF (Unofficial) 12/22/2016 5:05:47 PM

FA11-2 cont'd established for final statements in section 102(2)(C) of the Act. If a draft statement is so inadequate as to preclude meaningful analysis, the agency shall prepare and circulate a revised draft of the appropriate portion." The DEIS should include all updates from the applicant that are necessary for a meaningful analysis prior to opening up the comment period. The approach of this project has not allowed for adequate public input as it circumvents the timeframes to review information provided and makes it extremely challenging to understand what is proposed, what the potential impacts are, and how the various alternatives compare against each other.

This lack of information also precludes a meaningful analysis of cumulative impacts. NPS discusses this below in considering the impacts of the Jefferson National Forest Plan Amendments.

In accordance with 40 CFR Part 1502.9(a), the NPS requests preparation and circulation of a supplemental draft EIS that adequately analyzes ANST impacts and alternatives. Our conclusion is that a revised or supplemental DEIS should be provided along with an appropriate comment period so that the first DEIS, all subsequently released, and yet to be created and released information can be gathered and analyzed in one document. Only then will the extent of environmental impacts be known and disclosed, and alternatives that might avoid, minimize or mitigate these impacts be fully analyzed. This is certainly the case when trying to assess impacts to the ANST. Absent a supplemental DEIS, NPS requests the information found lacking or inadequate in the DEIS as detailed below be disclosed and an extension of the comment period be provided.

Programmatic EIS

FA11-3

During scoping, some commenters requested preparation of a single, regional EIS to consider proposed interstate pipelines in the region. A supplemental DEIS would provide an opportunity to look at the MVP Project and connected projects in greater detail. A second idea would be preparation of a programmatic EIS to more holistically identify opportunities to reduce cumulative impacts from multiple projects across the board.

FA11-4

The Appalachian National Scenic Trail

Unit of the National Park Service

A description of the unique cooperative management system for the ANST is provided on pages 1-14 and 1-15 in the DEIS. Recognizing that this partnership system is complex, we however note that the statement that, "Forest Service acquired lands, even those acquired specifically for the protection of the ANST, are not considered to be a part of the ANST as a unit of the National Park System," is not accurate. The ANST is one of three national trails administered by the NPS that are considered to be units of the National Park System. The 250,000 acres of the ANST's protected corridor (a swath of land averaging about 1,000 feet in width around the 2,189-milelong Trail treadway) makes it one of the largest units of the National Park System in the eastern

3

FA11-3 The reasons the FERC did not prepare a programmatic NEPA document is explained in section 1.3 of the EIS.

FA11-4 NPS de

Text included in this section was provided by the FS since the NPS declined the FERC's request to be a cooperating agency. Section 1.3 has been revised to clarify the NPS role in relation to the ANST.

Maps of the MVP crossing of the ANST were correct in the draft EIS; see figure 1.3. Just one proposed crossing location was illustrated; except for alternatives. Page 3-51 of the draft EIS clearly stated that the length of the bore under the ANST would be 600 feet total. Page 3-46 of the draft EIS clearly stated that Mountain Valley intends to cross the ANST with a conventional bore; however, both an open cut crossing and an HDD were investigated as alternatives. We recommended that Mountain Valley provide additional visual simulations (both leaf-on and leaf-off) of the ANST crossing.

FA11 – U.S. Department of the Interior – OEPC

20161223-5049 FERC PDF (Unofficial) 12/22/2016 5:05:47 PM

FA11-4 cont'd United States. This protected corridor is the direct result of the 30-plus-year land acquisition and protection program of the NPS, USDA Forest Service (FS), Appalachian Trail Conservancy (ATC), and a number of states, supported primarily by federal Land and Water Conservation Fund (LWCF) appropriations.

The NPS is charged under the National Trails System Act (NTSA) with administration of the entire ANST and utilizes authorities applicable to both the national park system and national trails system in carrying out our administrative and management responsibilities. The Trail is managed by the NPS, FS, ATC, numerous state agencies, 31 trail clubs, and thousands of volunteers. This cooperative management approach of the ANST recognizes the varied land rights and jurisdictions across the 2,189 mile long trail corridor and works in partnership with other agencies and landowners. The NPS and ATC have entered into agreements with our federal ANST management partners, including the FS that outline responsibilities for management of the ANST. In the Project vicinity, the ANST crosses private land, land owned by the FS, and land administratively transferred by NPS to the FS. Administratively transferred lands are lands acquired by the NPS for the ANST wherein NPS has delegated certain management responsibilities on those lands to the FS. The NPS also retained certain authorities on these transfer lands including retaining Congressional authority over any future authorization of oil or gas pipeline crossings. These transferred Trail segments are subject to the NTSA and laws, rules, and regulations pertaining to the National Forest System.

Inadequate Analysis of ANST Impacts

Overall, the NPS finds the impact analysis in the DEIS inadequate as it relates to the ANST. There is contradictory information in the DEIS and significant conclusions drawn regarding impacts on the ANST are based on inaccurate and incomplete information.

- > ANST route: maps of the ANST in the DEIS don't show the correct Trail centerline route
- > ANST crossing location: there are two different ANST crossing locations for the proposed route in the DEIS¹.
- ➤ Length of bore under ANST: Is listed as both 200 feet total and 600 feet total².
- Crossing method for ANST: Proposed as conventional bore, but an open cut trench is mentioned as a secondary option for crossing the ANST. The likelihood of using the secondary option is undisclosed and unclear.
- Visual impact analysis on the ANST: is wholly deficient and essentially absent. See later discussion in these comments.
- Conclusion regarding visual impacts to the ANST: Listed in table on page 4-230 as 'None', yet there is a proposed amendment of the Jefferson National Forest Land and

4

¹ This appears to be related to the incorporation of a new route variation [Alternative FS78] into the proposed route on July 18, 2016. Failure to incorporate this change into the associated texts and maps in the DEIS prior to its release in September 2016 has led to substantial confusion regarding what is proposed for the ANST. This should be corrected.

² Ibid.

FA11 – U.S. Department of the Interior – OEPC

20161223-5049 FERC PDF (Unofficial) 12/22/2016 5:05:47 PM

FA11-4 cont'd

Resource Management Plan to downgrade the Scenic Integrity Objective for the ANST from High to Moderate to allow the pipeline to cross the national forest. If is it true that there is no impact, there would not be a corresponding need to amend the Forest Plan. This should be corrected.

FA11-5

II. Alternatives Analysis

Proposed Route and Variations in the Vicinity of the ANST

As proposed, the pipeline route would cross the Trail on FS land within the Jefferson National Forest along the border of Monroe County, West Virginia and Giles County, Virginia. As stated above, there is confusing and conflicting information in the DEIS that needs to be corrected regarding the proposed route. On page 3-47, it states that the proposed route will be accomplished using an underground horizontal bore beginning and ending approximately 100 feet on either side of the trail. On pages 3-50 to 3-51 it states that Mountain Valley adopted a change in the route on July 18, 2016 that is not reflected in the preceding pages. This FS proposed variation increases the length of the bore under the trail to a total of 600 feet.

The NPS has serious concerns about potential significant adverse impacts on the ANST from the proposed route. We note on page 3-51 that FERC instructs MVP to file "continued coordination with the FS and other ANST stakeholders regarding the newly adopted pipeline crossing of the ANST." The NPS, ATC, and local Trail clubs have not been consulted on the change that was adopted in July 2016, prior to release of the DEIS. This plan was just recently submitted to the NPS and we will need more time to review this information beyond the DEIS comment period and review process.

Three alternative crossing locations of the ANST are discussed in the DEIS: the Columbia Gas of Virginia (CVG) Peters Mountain Variation, State Route 635-ANST Variation, and the AEP-ANST Variation. Each is addressed below.

Columbia Gas of Virginia (CVG) Peters Mountain Variation

The CVG Peters Mountain Variation would cross the Trail in Craig County, VA. This alternative was proposed as an alternative crossing of the Jefferson National Forest and the ANST to increase the amount of collocation along an existing pipeline right-of-way. The conclusion drawn in the DEIS that this alternative does not offer a significant environmental advantage compared to the proposed route. The NPS identified substantive issues with the analysis and recommends this alternative be re-evaluated.

The route of the ANST on the maps showing the proposed and alternative crossing of the ANST is inaccurate. Figure 3.5.1-6 on page 3-44 of the DEIS shows the proposed pipeline route across the ANST and the CVG Peters Mountain Variation. The ANST route shown on these maps is inaccurate, which is a fundamental flaw that has serious implications for the comparison of

5

FA11-5

The FS, ATC, and local trail clubs were consulted about the proposed ANST trail crossing. FERC representatives held an onsite meeting with those parties on July 22, 2016 (with notes of the meeting placed into the public file for the docket), as stated on page 3-51 of the draft EIS. The NPS has declined to cooperate with the FERC staff, despite our notices, letters, and a face-to-face meeting with NPS staff.

Section 3 of the final EIS has been revised to clarify that Mountain Valley's initial proposal was for a 100-foot buffer. However, Mountain Valley has increased the buffer to 300 feet on either side. Figures for the CVG Peters Mountain Variation, SR-635-ANST Variation, and AEP-ANST Variation have been updated as appropriate to insure an accurate depiction of the ANST. The number and characteristics of ANST crossings is one of many parameters used to compare and evaluate the CGV and the AEP-ANST Variations. The FERC must balance consideration of numerous comparison parameters (such as total length, which can serve as a proxy for overall environmental disturbance, forests, karst, etc.) in addition to the ANST when evaluating route alternatives. After further review, we conclude that the CGV and the AEP-ANST Variations do not offer significant environmental advantages over the proposed route.

FA11 – U.S. Department of the Interior – OEPC

20161223-5049 FERC PDF (Unofficial) 12/22/2016 5:05:47 PM

FA11-5 cont'd impacts on the ANST between this alternative and the proposed route. In addition, to further the confusion, Table 3.5.1-5 indicates that both alternatives cross the ANST one time. This is not what is shown on the map, which has the incorrect Trail route. Based on this, it is unclear what Trail route was used to analyze impacts to the ANST from the CGV Peters Mountain Variation. Please contact the NPS to obtain accurate data of the current Trail footpath in the proposed Project vicinity and re-assess potential impacts. We also note that the comparison of impacts to the ANST between the proposed route and the CGV Variation only considers the number of times the pipeline would cross the ANST, which is insufficient. A comparison of visual impacts on the ANST between these two routes is needed to inform impacts to the Trail as part of the alternative comparison. Also, Table 3.5.1-5 doesn't include any cultural resources to inform the comparison of impacts, which should be a significant component of any route comparison.

Two additional route variations (State Route 635-ANST and the AEP-ANST) were considered to minimize impacts on users of the ANST. The map provided on page 3-48 of these two alternatives [Figure 3.5.1-7] does not accurately reflect the current ANST route. These two alternative pipeline routes are not as proximate to the portion of the Trail route with the discrepancy as the CVG Peters Mountain Variation is, but the figure should be corrected to show the correct Trail route. In addition, it would be helpful if the figures or a separate map showed the utilities and roads considered for collocation and to reduce impacts to the ANST.

State Route 635-ANST Variation

This route variation would cross the ANST east of the proposed crossing at State Route 635 (Big Stony Creek Road). This route would cross more forest land and is considered to not offer a significant environmental advantage over the proposed route. We noted that the written description of this analysis on page 3-50 needs correction to accurately reflect the environmental factors that would be impacted less by this alternative.

AEP-ANST Variation

This route variation would cross the ANST west of the proposed crossing and at an existing AEP electrical line right-of-way and on land the NPS administratively transferred to the FS. As mentioned in our scoping comments, NPS and the FS have no authority to permit or issue rights-of-way for petroleum product pipelines across lands NPS administratively transferred to the FS. However, if there is substantial public interest and environmental benefits associated with this alternative, authorization can be sought from Congress. It should be analyzed further to determine the extent of these environmental benefits.

FA11-6

AT Crossing Methods

MVP proposes to cross the ANST using a conventional bore. MVP determined horizontal directional drilling (HDD) is not feasible at the proposed ANST crossing due to topography. FERC concurs with MVP that use of a conventional bore is preferable at the proposed ANST

6

FA11-6

Section 3.5.1.6 of the final EIS has been revised to provide an updated discussion of geotechnical analysis for the ANST crossing. An HDD analysis of the alternative ANST crossings is not necessary, as these alternatives have been eliminated from further consideration, and an HDD at the proposed ANST crossing was found to be geotechnically infeasible, as disclosed in section 3 of the EIS

FA11 – U.S. Department of the Interior – OEPC

20161223-5049 FERC PDF (Unofficial) 12/22/2016 5:05:47 PM

FA11-6 cont'd crossing location pending the results of geotechnical and/or geophysical analyses being prepared by Mountain Valley. (emphasis added) This information should have been obtained and disclosed in the DEIS as it is critical in informing analysis of the impacts of the crossing. The NPS requests to be notified when these analyses are available and to be consulted on options for ANST crossing methods.

As stated earlier, there is conflicting information in the DEIS regarding the distance between bore pits at the ANST crossing that needs to be corrected. While the adopted new proposal increases the distance between the bores from 200 to 600 feet, it is still unclear whether or not this distance provides an adequate buffer for the Trail. With the bore pits located roughly 300 feet out from the footpath, construction activities will be audible to hikers and possibly visible as well. Page 3-51 explains that the FS indicated they thought the south side of the ANST could meet its High Scenery Integrity Objective (SIO), but are uncertain if the bore pit location on the north side of the ANST could meet High SIO. The FS said a visual simulation modeling a leaf-off scenario would be needed to further assess this point. Absent additional information and consultation, the NPS is unable to provide substantive comments on the proposed crossing method at this time. This information should also have been included in the DEIS.

The NPS is very concerned that open cut trench construction is discussed as a secondary option for crossing the ANST with little to no context given on how viable a conventional bore is at the proposed location. On page 3-46, it is stated that this method, "will involve substantial surface disruption of the ANST and surrounding area during days to weeks of construction, with likely permanent effects to the landscape during operations. Open cut trenching is not considered as a primary option for construction for the ANST for these reasons, but could be a secondary option if sub-surface, trenchless crossing options were to fail." This is not an acceptable option for crossing the Appalachian Scenic Trail. The NPS requests additional information regarding the degree of confidence in a conventional bore at the potential ANST crossing location and how failure would be determined. The geotechnical analyses needed to determine whether or not conventional bore is likely to succeed at the proposed ANST crossing should have been available and reviewed prior to releasing the DEIS.

We did not find information on the potential to use HDD at the alternative ANST crossings and request this be provided to help gauge relative impacts on the ANST from each alternative.

FA11-7

III. Visual Impact Analysis and Forest Plan Amendments

Missing Visual Impact Analysis

The NPS submitted scoping comments on June 16, 2015 stating our concerns about impacts on views from key Trail vistas and offered assistance in conducting a visual analysis including determination of key observation point locations. Many other commenters also called for analysis of visual impacts to the Trail. In their response to scoping comments, FERC states that, "MVP will conduct further visual analysis at highly sensitive visual areas such as the

7

FA11-7 As noted, the draft EIS included a recommendation for Mountain Valley to file documentation of continued coordination with the FS and other ANST stakeholders regarding "leaf-on" and "leaf-off" visual simulations for the ANST crossing. Mountain Valley's leaf-off simulations were filed on February 17, 2017. Sections 3.5.1 and 4.8 of the final EIS have been revised to discuss the updated visual assessment.

FA11 – U.S. Department of the Interior – OEPC

20161223-5049 FERC PDF (Unofficial) 12/22/2016 5:05:47 PM

FA11-7 cont'd Appalachian Trail and Blue Ridge Parkway crossings. These analyses will be conducted in coordination with the appropriate land managing agency and will be provided in MVP's application with FERC."

The assessment of visual impacts on the ANST in the DEIS released this past September is insufficient. It consists of one Key Observation Point (KOP) on the ANST at the location proposed for crossing at that time and a statement on page 4-230 that the visual impacts to the ANST would be, "None-the ANST crossing would be bored and views screened by a buffer of vegetation." No KOPs or visual simulations are provided to analyze impacts at significant vistas along the Trail.

A robust evaluation of visual impacts of the proposed Project on the ANST is critical to determining potential impacts on the ANST as a nationally significant recreational and cultural resource. It is also needed to assist in determining ways to avoid, minimize, and mitigate impacts. The NPS, ATC, and Roanoke Trail Club (our management partners) should be consulted on development of the visual analysis of impacts to the ANST. A viewhed map prepared by the NPS (which appears at the end of these comments) shows areas of the AT where the proposed pipeline may be visible. There are numerous scenic vistas within the viewshed of the proposed pipeline ROW and associated access roads, facilities, yards, etc. that may be impacted. At a minimum, the following vistas should be analyzed as Key Observation Points and simulations prepared showing both leaf-on and leaf-off conditions: Kelly's Knob, Angel's Rest, Symm's Gap, Peter's Mountain Overlooks, Sugar Run Mountain View 2, Sinking Creek Mountain 2, and Audie Murphy.

Given the fact that requests for analysis of visual impacts on the ANST from multiple viewpoints were made as far back as 2015, we are surprised that the DEIS was released absent this critical information. The NPS feels strongly that this information should have been provided in the DEIS at the time of release in order to provide adequate time for public review. FERC requested that an analysis be done before close of the comment period. At the time of writing these comments, NPS is not aware that this request has been met. The NPS cannot provide complete, meaningful comment on the proposed route or alternatives and their potential impacts to the ANST until an adequate visual analysis is received and another draft EIS review period is provided.

We also did not find a viewshed map showing areas where the Project might be visible or an overview map showing the locations of the KOPs that were analyzed along the proposed route. These maps should be provided to help reviewers understand the analysis that was done and provide input.

FA11-8

Proposed Amendments to the LRMP for the Jefferson National Forest

Management Prescription (Rx) 4A-Appalachian National Scenic Trail Corridor in the Jefferson National Forest Land and Resource Management Plan (LRMP) states lands are managed to protect the experience of users of the ANST. Roads, utility transmission corridors,

8

FA11-8

See response to comment FA8-1 regarding Amendment 1. See response to comment FA10-1 regarding Amendment 4.

FA11 – U.S. Department of the Interior – OEPC

20161223-5049 FERC PDF (Unofficial) 12/22/2016 5:05:47 PM

FA11-8 cont'd communication facilities, or signs of mineral development activity exist or may be seen within the Rx area, although the goal is to avoid these types of facilities and land uses to the greatest extent possible and blend facilities which cannot be avoided into the landscape so that they remain visually subordinate.

The objective to avoid these types of facilities to the greatest extent possible does not seem to have been followed, in large part at this stage due to the lack of analysis presented, particularly in the absence of visual analysis.

Four Forest Plan amendments are proposed. Of particular concern is the creation of the new Rx 5C—Designated Utility Corridors. As the DEIS states at page 4-262, "The primary effect of designating a new utility corridor would be the potential for future development within that corridor since the Forest Plan encourages collocation of new special use rights-of-way (i.e., additional linear utility lines or communication sites) in these types of corridors. An additional effect would be that the SIO for Rx 5C areas would replace the SIOs for the original Rxs." While this would not be true for the exact location where the new utility corridor crosses the Trail (which would remain Rx 4A), the viewshed for the Trail would be significantly altered, and then be subjected to additional potential significant impacts such as high voltage power lines due to the goal for collocation.

In addition, in order to accommodate this proposed route, another Forest Service Amendment is proposed to downgrade the Scenery Integrity Objective (SOI) that is in place to protect the ANST from "High" to "Moderate." The NPS is opposed to this. Modifying the SIO to accommodate a proposed project is counter to our long-standing approach to protecting the ANST. A lowering of the SIO for the ANST in any of the eight National Forests through which it traverses would be precedent setting.

That this would be compounded by the new Rx 5C focus on collocation adds to the initial impact of the single pipeline. All of this is proposed in a DEIS that lacks any meaningful assessment of visual impacts. This should be corrected so that alternatives to avoid these significant impacts can be explored.

FA11-9

IV. Cultural Resources and Consultation Under Section 106

In our June 16, 2015 scoping comments on MVP, we informed FERC that the NPS has found the ANST eligible for listing on the National Register of Historic Places (NRHP) and has prepared documentation to formally list the Trail on the NRHP. The applicant and Virginian Department of Historic Resources (VDHR) determined as part of this project review, that the ANST (21-512) is eligible for listing. See Table 4.10.9-1, on page 4-379.

The NPS has prepared a draft Multiple Property Documentation Form (MPDF). The MPDF will guide nominations for trail segment listings by state. Contributing resources include the Trail footpath, ANST side trails, ANST bridges, viewpoints and vistas, and overnight use areas.

9

FA11-9

On pages 4-221 and 4-352 of the draft EIS it is clearly stated that the ANST was previously found eligible for listing on the NRHP. The draft EIS stated that by boring under the ANST, Mountain Valley would avoid significant adverse impacts on the trail and its users. We disagree that we did not consider impacts of the project on the "indirect APE" (see page 4-334 of the draft EIS). The final EIS has been revised to include additional visual simulations of locations where the pipeline right-of-way may be visible to hikers along the ANST. The ACHP's regulations for implementing Section 106 at 36 CFR 800.4(a) states that the agency determines the APE in consultation with the SHPO. The SHPOs agreed with our definition of the APE.

On multiple occasions, the FERC attempted to consult with the NPS regarding potential impacts on the ANST. On February 27, 2016, the FERC sent a letter to the NPS requesting its participation as a cooperating agency in the preparation of the draft EIS (as stated on page 1-6); but the NPS never replied to that letter. The FERC had a meeting with Wendy Janssen, NPS Superintendent of the ANST, on April 8, 2015; and notes of the meeting were posted on the public record for this proceeding (as stated on page 1-25 of the draft EIS). Our April 15, 2015 NOI for the MVP, sent to the NPS and other stakeholders, included a paragraph about Section 106 that stated that the NOI initiated consultations with parties concerning potential project-related impacts on historic properties. The FERC sent copies of the draft EIS issued September 16, 2016 to the NPS. However, the NPS' June 16, 2016 letter (mentioned on page 4-324 of the draft EIS) and December 22, 2016 letter were the only written responses to our consultation requests. Until this letter, the NPS did not previously request to be a consulting party. Consulting party status is now granted to the NPS.

The FERC's MVP team is unable to comment on the NPS' request for consulting party status on the Atlantic Sunrise Pipeline and PennEast Pipeline Projects. Those are separate, unrelated projects.

FA11 – U.S. Department of the Interior – OEPC

20161223-5049 FERC PDF (Unofficial) 12/22/2016 5:05:47 PM

FA11-9 cont'd

Cultural landscapes the Trail passes through and the Trail setting are vital elements of its national significance as a recreational resource, and to its NRHP eligibility.

This undertaking may result in adverse effects on the ANST. However, NPS has not been consulted under Section 106 on potential impacts to the ANST. Given our responsibility as administrator of the ANST, the NPS has a demonstrated interest in undertakings that may impact the ANST. The NPS formally requests consulting party status on the MVP project. The ANST NPS office, and Superintendent Wendy Janssen, should be the primary contact for this consulting party role. We also request that FERC invite the NPS to consult on future proposed undertakings that may impact the ANST so NPS can have early input on avoiding impacts to the Trail and its setting.

On page 4-352 of the DEIS, the ANST is listed as the only previously recorded historic site identified in the Jefferson National Forest (site number 21-512), in Giles County, Virginia. The ANST is also briefly mentioned on page 4-361. The ANST is located within the direct Area of Potential Effect (APE) and Mountain Valley proposes to avoid adverse effects on the Trail by boring under it. Based on this statement and others in the DEIS, it appears that assessments of impacts to the ANST under both the National Historic Preservation Act (NHPA) and NEPA have focused almost exclusively on the immediate proposed trail crossing vicinity, omitting consideration of indirect impacts at other locations on the Trail where the pipeline ROW will likely be visible. For NHPA considerations, we find the current definition of the APE is too small and does not encompass some areas where there is a likelihood of potential significant visual impacts to the ANST.

Definitions of the Direct APE and Indirect APE in West Virginia and Virginia are given on page 4-344 of the DEIS. Having different definitions for the indirect APE apply to each state presents challenges for assessing impacts to the ANST since the proposed undertaking would cross the Trail along the border between these two states. In West Virginia, the indirect APE is defined as 0.25-mile on each side of the pipeline centerline and 0.5 mile radius around compressor stations. In Virginia, the Indirect APE is defined as 150 feet from the pipeline centerline at elevations below 1,889 feet, 0.5 mile at elevations between 1,889 and 2,551 feet, and 1.0 mile at elevations above 2,551 feet. It also is not clear if the West Virginia Division of Culture and History (WVDCH) has agreed with the West Virginia APEs.

The indirect APEs as currently defined are not sufficient for considering potential impacts to the ANST. The elevation at the potential ANST crossing location is approximately 3,477 feet and Trail vistas in the area are at similar elevations or higher. As shown on our viewshed map (see attached), the cleared right of way for the pipeline would be potentially visible from locations on the Trail at a distance greater than 1.0 mile. Views provided from many of the scenic vistas along the Trail in the Project vicinity are expansive and look out across the landscape toward the proposed pipeline route. A thorough analysis of potential impacts to significant viewpoints along the Trail has not yet been completed by the applicant. The Appalachian Trail Conservancy (ATC), our management partner, included a visual simulation of the proposed pipeline route

10

FA11 – U.S. Department of the Interior – OEPC

20161223-5049 FERC PDF (Unofficial) 12/22/2016 5:05:47 PM

FA11-9 cont'd from Kelly's Knob in their recently filed comments on the DEIS. This simulation shows a significant adverse impact to the view from this location on the ANST. Kelly's Knob is located approximately 2 miles from MVP's proposed pipeline route. As mentioned above, the NPS requests to be consulted on a determination of effect to the ANST under Section 106 for this undertaking.

The NPS and ATC requested consulting party status on two other proposed pipeline projects that would cross the ANST: Atlantic Sunrise Pipeline in July and PennEast Pipeline in September of this year. The NPS and ATC have not received any response from FERC on these requests. In the MVP DEIS, FERC explains that it has denied some requests for consulting party status, "because our existing procedures allow for comments on cultural resources information without consulting party status." If FERC concludes that the NPS will not be granted consulting party status for MVP, or has concluded the NPS will not be granted consulting party status on either of the two pipelines listed above in Pennsylvania, please inform us of this decision in writing with an explanation for our exclusion.

FA11-10

V. The Blue Ridge Parkway

NPS is not a cooperating agency to the FERC DEIS, and will be completing required compliance activities separately to meet the FERC schedule. As noted above, the BLRI is also NR eligible and will be nominated for National Historic Landmark status. NPS looks forward to continued discussion of required Section 106 compliance.

NPS Contacts

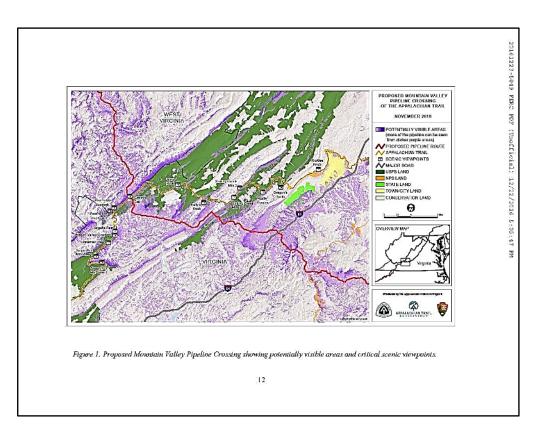
If you have any questions or need additional information, please contact Mary Krueger, Energy Specialist for the Northeast Region at Mary C Krueger@nps.gov or 617-223-5066.

When submitting material regarding MVP for our information and/or review, please submit copies to Mary Krueger and the Superintendent of the Blue Ridge Parkway, Mark Woods, and/or Appalachian National Scenic Trail, Wendy Janssen, as applicable.

11

FA11-10 The BRP is discussed in sections 4.8 and 4.10 of the EIS. The draft EIS (page 4-348) stated that the BRP Historic District is already listed on the NRHP and the HAER. To date, Mountain Valley submitted to the NPS three cultural resources survey reports that cover the proposed pipeline route and potential route alternatives that would cross the BRP, to which the NPS has not

yet responded.



FA11 – U.S. Department of the Interior – OEPC

20161223-5049 FERC PDF (Unofficial) 12/22/2016 5:05:47 PM

FA11-11

The Bureau of Land Management

This memo respectfully submits BLM comments on the DEIS for the MVP proposed by Mountain Valley and gives consideration for a request for a Revised Draft of portions of the DEIS. The BLM looks forward to meeting with FERC to share our concerns. We presently have an in-person meeting scheduled with the FERC federal coordinator on January 9, 2017. Our hope and expectation is that FERC will address these concerns in a revised or supplemental DEIS, and provide the public a sufficient opportunity to review and comment on the additional materials.

Currently, the DEIS for MVP lacks the information and analysis necessary under the National Environmental Policy Act for BLM to adequately consider the project's effects. Because the DEIS lacks information, it precludes meaningful analysis of the potential impacts discussed herein. As explained in the attached comments, the analyses of alternatives, cumulative effects, and cultural, visual, aquatic, geological, and biological resources are deficient because information has not been provided, was provided after the release of the DEIS, or was not incorporated in the DEIS.

The proposed MVP would affect 3.4 miles of the National Forest System lands on the Jefferson National Forest and approximately 125 feet of United States Army Corps of Engineers lands on the Weston Gauley Bridge Turnpike Trail. Pursuant to the Mineral Leasing Act of 1920 and in accordance with 43 CFR 2880, the BLM is the federal agency responsible for issuing Right-of-Way (ROW) grants for natural gas pipelines across federal lands under the jurisdiction of the BLM or of two or more federal agencies. The BLM does not directly manage any land involved in the MVP.

Our full detailed comments are contained in the attached table that follows these general comments. We have identified several concerns regarding the data and analysis, including insufficiencies, which provide cause for concern about the completeness and accuracy of the document. These concerns and insufficiencies are summarized below.

FA11-12

General Concerns:

- The purpose and need for the MVP, adequately explained in the DEIS and based on the agency's purpose and need rather than the applicant's purpose and need.
- Analyses, reports, and mitigation plans referenced in the DEIS (i.e. draft blasting report) are still in draft form or not yet available. BLM is concerned this precludes a thorough analysis and public review and comment on project materials.
- Adequate explanations of why alternatives are dismissed or not carried forward for detailed analysis.
- A final route with updated maps of the final route. The route is not finalized because
 the applicant has filed multiple changes or variations to the route since the DEIS was
 published.³ This poses a challenge to the BLM and the general public in reviewing
 project documents.
- Clear disclosure of the full Right-of-Way grant width and disturbance area. Clear

13

FA11-11 See the response to comment FA11-2 regarding preparation of the draft EIS.

FA11-12

According to 40 CFR 1502.13, an EIS should only "briefly" discuss the purpose and need explained by the Applicants in their proposals to which the FERC is responding. This brief summary can be found in section 1.2 of the EIS. The EIS is not a decision document. We anticipate that the Commission Order will include further consideration of project need.

Each alternative eliminated from section 3 of the EIS clearly states why it was eliminated. Alternatives eliminated are not carried forward in the EIS.

Alignment changes following the draft EIS mostly concerned minor route variations to address landowner concerns and alternatives recommended in the draft EIS. Any route changes are disclosed and evaluated in the final EIS.

³ Of note, the applicant has not filed an updated SF-299 right of way application with BLM that includes the changes to the proposed route through federal lands.

FA11 - U.S. Department of the Interior - OEPC

20161223-5049 FERC PDF (Unofficial) 12/22/2016 5:05:47 PM

FA11-12 cont'd

assessment of impacts to resources, particularly in regard to context, timing, duration, and intensity.

FA11-13

Feasibility and Contingency Plans

- The results of geotechnical and/or geophysical analysis demonstrating that it is feasible
 to bore under the Appalachian National Scenic Trail and the Weston Gauley Bridge
 Turnpike Trail.⁴
- Contingency plans for potential failure of the direct bore method under the Appalachian National Scenic Trail or the Weston Gauley Bridge Turnpike Trail.
- Analysis of project-induced landslides and specific data on steep slope cuts and fills including analysis of catastrophic hazards related to steep slope construction.
- The results of feasibility studies for water body crossings on federal lands.

FA11-14

Visual Impacts:

- Visual Resource Survey methodology is either incorrect or improperly explained.
- A clear description of how the visual impact assessment was conducted. Visual impacts disclosed in detail, not simply listed.
- A narrative description discussing how the form, line, color, and texture of the landscape are visually impacted.
- Additional analysis and consideration given to the Appalachian National Scenic Trail, including visual simulations to adequately determine impacts to its congressionally recognized scenic value, off-leaf scenarios from Key Observation Points selected in coordination with stakeholders including NPS, BLM, U.S. Forest Service, and ANST management partners including the ATC and local clubs.⁵
- Meaningful analysis and a visual impact assessment of the stated alternative of open cut
 trenching the Appalachian National Scenic Trail. Include a detailed analysis of the
 potential "substantial surface disruption of the ANST and surrounding area during days
 to weeks of construction, with likely permanent effects to the landscape during
 operations." DEIS at 3-46. Provide proof of consultation with the National Park Service
 regarding this alternative.
- A contingency plan for crossing the Appalachian National Scenic Trail if the current crossing plan fails.
- Additional analysis and consideration needs to include visual impact assessments showing effects to the Jefferson National Forest and a detailed discussion of the relationship of these effects to the scenic integrity objectives of the Jefferson National Forest. Use Key Observation Points identified in coordination with the U.S. Forest Service.
- Visual impact assessments showing that adequate screening can be left on each side of the bore for users of the Weston Gauley Bridge Turnpike Trail and proof of

14

FA11-13 See the response to comment FA11-6 regarding geotechnical analysis of the ANST crossing. Landslides are addressed in section 4.1 of the EIS. Waterbody crossings are discussed in section 4.3 of the EIS.

FA11-14 The visual assessment has been revised in this final EIS.

⁴ See DEIS at 3-46 (noting that the information was unavailable at the time of the DEIS for ANST); U.S. Army Corps of Engineers November 1, 2016 Letter (requesting boring); DEIS at 4-248 (noting that Mountain Valley had not documented communications with the Corps of Engineers about impacts on the trail).

⁵ Visual impact information has been requested for close to two years. For example, in March 2016, the U.S. Forest Service reproached the applicant that leaf-off scenarios are the standard procedure for such simulations. Given the multiple requests over a long period of time from stakeholders and land management agencies, it is perplexing that the DEIS contains one visual simulation from the Appalachian National Seenic Trail taken during a leaf-on scenario.

FA11 – U.S. Department of the Interior – OEPC

20161223-5049 FERC PDF (Unofficial) 12/22/2016 5:05:47 PM

FA11-14 cont'd

coordination with the U.S. Army Corps of Engineers.

- · Updated seen-area analysis and complete surveys.
- The Key Observation Points and existing environment require more description.
- · Cumulative impacts to visual resource degradation need to be discussed
- Quantifiable acreage of disturbance for visual impacts.

FA11-15

Need and Alternatives

- Meaningful analysis of the need for the project starting from consumption by end users to capacity usage of existing natural gas pipelines.
- Meaningful analysis of the alternatives of expanding existing systems, using existing utility corridors, and pipeline collocation.
- Meaningful analysis of the alternatives to crossing waterbodies with a dry open-cut method.

FA11-16

Effects Analysis

- Meaningful analysis of the cumulative effects of multiple proposed pipelines on the Appalachian National Scenic Trail, including impacts on the Park and visitors.
- A discussion of impacts to public safety from emissions (especially dust/particulate matter) from the construction of the pipeline, with special focus on sensitive groups

FA11-17

Biological Resources:

- The results of formal consultation with the United States Fish and Wildlife Service (USFWS). Consultation with the USFWS is inadequately characterized, incomplete, and insufficient with respect to several species, including Threatened and Endangered Species and Migratory Birds. Address the several outstanding surveys that preclude effects determinations and impacts analysis.
- The results of surveys for locally rare plant species within the Jefferson National Forest, conducted in August 2016, but not included in the DEIS.
- Analysis of measures and procedures that will minimize or avoid impacts on Tier III and Wild Natural Trout streams.
- Documentation of consultation with NHP and a list of vegetation communities of special concern within the project area.
- Meaningful analysis of the relationship between adverse effects on forests and adverse
 effects on threatened and endangered species and birds of conservation concern.
- MVP's Mountain Valley's plan describing long term and permanent impacts on migratory birds and documenting consultations with FWS, FS, WVDNR, and VDGIF.

FA11-18

Cultural Resources

 The results of final cultural resource surveys and documentation of consultation with agencies regarding sites potentially eligible for listing in the National Register of Historic Places.

Other

FA11-19

- Soil and erosion plans and mitigation measures on federal lands are needed.
- Analysis of any additional disturbance surrounding the right of way on federal lands, including access to the right of way is required.

15

FA11-15

See the response to comment FA11-12 regarding need. The use of existing systems and utility corridors as alternatives are discussed in section 3 of the EIS. The feasibility of crossing the Elk, Gauley, and Greenbrier Rivers using trenchless crossing methods was discussed in section 4.3 of the EIS. Since issuance of the draft EIS, Mountain Valley has changed the crossing method for these three waterbodies from open-cut wet to dry open-cut methods. As stated in section 4.6.2 of the EIS, based on a literature assessment of magnitude and timing of suspended sediment produced from open-cut dry crossing methods (Reid et. al., 2004), the duration of increased sedimentation would be mostly short-term (i.e., less than 1-4 days) and remain near the crossing location (i.e., an approximate downstream distance of a few hundred feet). We conclude that the revised analysis in the final EIS is sufficient to characterize the impacts.

FA11-16

Dust emissions are discussed in section 4.11.1 of the EIS. As stated in section 4.13 of the EIS, of the projects identified, only the ACP and the MVP would both impact the ANST. However, the MVP and ACP crossings of the ANST would be about 100 miles apart.

FA11-17

As stated in section 4.7 of the draft EIS, we are currently preparing a BA which will be submitted separately to the FWS and will include our detailed assessment regarding the projects effects on federally listed species. The BA will outline the life history information of all federally listed with the potential to occur in the project area. Potential effects of the projects and conservation measures to avoid and/or minimize such effects will also be included in the BA. Section 4.7 of the EIS essentially summarizes our BA, and presents our findings of effects for each federally listed species that may be affected by the projects. Section 4.7 of the final EIS has been revised to provide updated consultation with the FWS.

Plant surveys conducted in August 2016 were not provided to the FERC prior to issuance of the draft EIS. Section 4.7 of the final EIS has been revised to include these surveys.

As stated in section 4.3.2 of the EIS, although the MVP pipeline route would cross Bottom Creek, it would not cross the impaired segment or the Tier III segment (the Tier III segment is over 3 miles downstream of the proposed crossing location).

Section 4.5.2 of the final EIS has been revised to include updated information about potential impacts on migratory birds.

FA11-18

It is standard practice for cultural resources investigations to be completed after the Commission authorizes a project, so that access may be obtained using eminent domain where landowners had previously denied access. We account for this in our recommended condition as stated in section 4.10 and section 5.2 of the EIS.

FA11 – U.S. Department of the Interior – OEPC

20161223-5049 FERC PDF (Unofficial) 12/22/2016 5:05:47 PM

FA11-19 cont'd

- · A final blasting plan is needed.
- · A mine pool mitigation plan is needed.
- Additional consideration is required to address any outstanding requests for information from the U.S. Forest Service, Bureau of Land Management, U.S. Army Corps of Engineers, and National Park Service.
- Information responsive to each of the concerns addressed in the attached chart must be provided.

FA11-20

A DEIS "must fulfill and satisfy to the fullest extent possible the requirements established for final statements in section 102(2)(C) of the Act (NEPA)". When "a draft statement is so inadequate as to preclude meaningful analysis, the agency shall prepare and circulate a revised draft of the appropriate portion. The agency shall make every effort to disclose and discuss at appropriate points in the draft statement all major points of view on the environmental impacts of the alternatives including the proposed action." 40 CFR 1502.9(a).

The DEIS fails to analyze much of the information listed above because the applicant did not provide it despite multiple requests, the applicant provided the information after the close of the comment period, or the process had not been completed before the release of the DEIS. As noted above, in some cases, the applicant had been advised of the need for this information over a year before FERC released the DEIS. In order to give cooperating agencies and the public an opportunity to meaningfully consider and comment on such new information, we are considering submitting a formal request to FERC to complete a Revised Supplemental Draft Environmental Impact Statement. We look forward to discussing these concerns with the FERC.

BLM Contacts

If you have any questions or concerns please contact Vicki Craft, Project Manager, by email at vcraft@blm.gov or at (601) 919-4650.

16

FA11-19

As requested by the FERC, Mountain Valley filed a response to the BLM's letter on February 23, 2017 (Attachment General 3b2 accession number 20170224-5038). In that response Mountain Valley stated updated erosion and sedimentation control plans and restoration plans for NFS lands were submitted on December 22, 2016 to the FERC docket (accession number 20161222-5442). As noted in table 2.4-2, Mountain Valley filed a General Blasting Plan on February 9, 2017 (Attachment DR4 Geology 13 accession number 20170209-5249) and Mine Pool Mitigation Plan on February 17, 2017 (Attachment DR4 Geology 12 accession number 20170217-5199). Mountain Valley also submitted a General Blasting Plan for the Jefferson National Forest (Appendix J) as part of their POD (Attachment General 2b Accession number 20170303).

FA11-20

See the response to comment FA11-2 regarding the adequacy of the draft EIS.

FA11 – U.S. Department of the Interior – OEPC

20161223-5049 FERC PDF (Unofficial) 12/22/2016 5:05:47 PM

The US Geological Survey

FA11-21

The USGS provides the following comments regarding water quality and quantity data collection, monitoring and evaluation.

USGS streamgages

The USGS operates streamgages along streams throughout the US to collect water quantity and quality data for a variety of purposes. Continuous operation of USGS streamgages is essential for our stakeholders. These streamgages have permanent infrastructure and are vulnerable to disruption when nearby construction or dredging occurs in the vicinity of these stations. Four active USGS streamgages fall in or near the project area. These are station numbers 02054500, 02056900, 03151400 and 03187000 in Virginia and West Virginia.

The draft EIS should list USGS structures as sites to be safeguarded. The USGS Virginia-West Virginia Water Science Center (WSC) should be contacted and given sufficient advance notice before project activities occur near active USGS streamgages. Efforts should be made to both preserve the streamgages and minimize impacts to the data integrity at those sites.

FA11-22

Sediment-related water quality considerations

Water quality impacts from sediment mobilization due to open cut construction in waterbodies is addressed within the DEIS on pages 4-87 and 4-108. In 2006-2008, the USGS monitored the effects of construction of the Jewell Ridge Lateral natural gas pipeline on turbidity conditions below pipeline crossings of Indian Creek in Tazewell County, Virginia (Moyer and Hyer, 2009). Water-quality conditions were assessed using continuous water-quality monitors deployed upstream and downstream from the pipeline crossings. Adding data collection to the project by employing this successful and relatively simple technique would allow for a rapid response to a major turbidity event. The use of this technique could be especially important at crossings directly upstream of water supply intakes.

The DEIS discusses a review of impaired waters databases and the National Sediment Quality Survey on page 4-94. Transport of particle-associated contaminants, such as bacteria, nutrients, and metals, may accompany elevated sediment concentrations. USGS stream bed sediment samples collected in West Virginia near the proposed MVP route show some sites with arsenic concentrations approaching and exceeding EPA Ecological Screening Value of 9.8 mg/kg (EPA, 2006). An analysis of sediment contaminant data from sites near the project should be completed as part of this EIS.

FA11-23

Groundwater sampling and quality criteria

The DEIS discusses pre-construction water quality evaluations to be conducted on water wells on page 4-80. Post-construction water quality evaluations are discussed on page 4-81 as to be provided only after owner complaint. Post-construction water quality sampling of all pre-construction sampled water wells should be considered. It is known that many serious contaminants in water are colorless, odorless, and tasteless (examples: arsenic, chromium, lead,

17

FA11-21

As requested by the FERC, Mountain Valley filed a response to the USGS's letter on February 17, 2017 (Attachment General 3b1 accession number 20170217-5199). As stated in Mountain Valley's response, these stream gauges would be about 4,000 to 6,000 feet from the proposed pipeline. Mountain Valley has agreed to document the condition of each stream gauge prior to the start of construction for comparison following construction. Mountain Valley would also consult with the USGS Virginia-West Virginia Water Science Center to develop additional safeguards as necessary. Two weeks prior to construction, Mountain Valley would notify the USGS Virginia-West Virginia Water Science Center of pending construction activities.

FA11-22

See the response to comment FA11-15 regarding sedimentation and turbidity modeling and wet open-cut crossings.

FA11-23

Our assessment of wells following disturbance is based on our project experience with similar projects in similar regions. Mountain Valley offered to conduct pre-construction and post-construction testing of subject wells and perform mitigation if needed as discussed in section 4.3.1 of the EIS.

FA11 – U.S. Department of the Interior – OEPC

20161223-5049 FERC PDF (Unofficial) 12/22/2016 5:05:47 PM

FA11-23 cont'd nitrate, coliform bacteria). Collection and analysis of both pre and post-construction samples is essential to establish impacts and for the protection of human health.

Water quality criteria is needed to define impacts to groundwater and should be included in the DEIS. Without established criteria, it will not be possible to determine elevated levels or to discuss water quality with well owners. Clear criteria for what constitutes an impact to water quality should be established prior to pre-construction sampling and provided to well owners.

We strongly encourage the documentation of the USGS streamgage infrastructure near the project area and description of the protection and coordination to occur during project activities. We recommend that more research be conducted on water quality impacts with expanded discussion within the EIS. We recommend that groundwater quality criteria be established and discussed within the EIS.

USGS Contacts

If you have any questions concerning our comments, please contact J. Michael Norris, USGS Coordinator for Environmental Assessment Reviews, at (603) 226-7847 or at mnorris@usgs.gov

REFERENCES

Moyer, D.L., and Hyer, K.E., 2009, Continuous turbidity monitoring in the Indian Creek watershed, Tazewell County, Virginia, 2006–08: U.S. Geological Survey Scientific Investigations Report 2009–5085, 42 p.

U.S. Environmental Protection Agency, 2011, Environmental Management System Glossary, Terms and Acronyms: accessed November 29, 2016 at https://ofmpub.epa.gov/sor_internet/registry/termreg/searchandretrieve/glossariesandkeywordlists/search.do?details=&glossaryName=EMS%20Glossary.

U.S. Environmental Protection Agency, 2002a, Drinking water from household wells: Washington, D.C., U.S. Environmental Protection Agency, Office of Water, EPA 816-K-02-003, 19 p., accessed September 28, 2006, at http://www.epa.gov/safewater/privatewells/household_wells.pdf.

U.S. Environmental Protection Agency, August 2006, EPA Region 3 BTAG, Freshwater Sediment Screening Benchmarks: Washington, D.C., U.S. Environmental Protection Agency, accessed December 2, 2016, at https://www.epa.gov/risk/freshwater-sediment-screening-benchmarks

18

FA11 – U.S. Department of the Interior – OEPC

20161223-5049 FERC PDF (Unofficial) 12/22/2016 5:05:47 PM We appreciate the opportunity to review and provide comments. We look forward to continued coordination in considering and addressing these DOI comments on the MVP DEIS. FA11-23 cont'd Sincerely, Lindy Nelson Regional Environmental Officer cc: NPS, Mary Krueger BLM, Vicki Craft USGS, J. Michael Norris SOL, John Henson and J. Nicklas Holt 19

FA11 – U.S. Department of the Interior – OEPC

20161223-5049 FERC PDF (Unofficial) 12/22/2016 5:05:47 PM
FA11-23 cont'd Attached: Appalachian National Scenic Trail Segment 492 Map Jefferson National Forest Tract 1426 Transfer Documentation US Forest Service MVP DEIS Comments US Forest Service MVP DEIS Information Request EPA MVP DEIS Comments
20

FA12 – U.S. Department of Agriculture – Forest Service



Forest Service George Washington and Jefferson

National Forests

5162 Valleypointe Parkway Roanoke, VA 24019 540-265-5100

File Code: 1900; 2720

Date: December 12, 2016

Kimberly D. Bose, Secretary Federal Energy Regulatory Commission 888 First St., N.E., Room 1A Washington, DC 20426

Dear Ms. Bose:

Subject:

Forest Service's Response to the Request from Mountain Valley Pipeline, LLC

for Clarification or Additional Key Observation Points for Visual Analysis

OEP/DG2E/Gas

Mountain Valley Pipeline, LLC Docket No. CP16-10-000

FA12-1

The Forest Service submits a response to a request from Mountain Valley Pipeline, LLC (MVP) for clarification or additional Key Observation Points (KOPs) for Visual Analysis of the proposed Mountain Valley Pipeline Project (MVP Project). The proposed MVP Project would affect 3.4 miles of National Forest System (NFS) lands in the Jefferson National Forest.

During a meeting held at the Forest Supervisors Office of the George Washington and Jefferson National Forests on October 19, 2016, the Forest Service and MVP discussed the need for subsequent conversations about additional KOPs to complete the visual impact analysis. We appreciate MVP's request for the upcoming meeting to discuss the visual impact analysis and we provide information in this letter to be considered prior to the meeting.

There have been several route variations to the proposed pipeline on NFS lands. Additionally, the construction right-of -way width may be increased by 25 feet to accommodate topsoil segregation, pending MVP's response to the Forest Service's information request dated November 15, 2016. Due to these significant changes the Forest Service recommends the "seen area" analysis be conducted again with the latest proposed pipeline locations. The existing KOPs, roads and trails can be overlaid to determine if additional visual simulations should be made and if new KOPs need to be considered.

MVP should also field verify existing KOPs during leaf-off. Areas not previously surveyed or inventoried due to the route variations should be field verified to identify additional KOPs. MVP should field verify travelways including roads and trails, documenting in a narrative and photographing the locations and lengths along those travelways, the duration of view, and angle and aspect of view where the proposed pipeline would be visible. The photographs will demonstrate the current level of landscape integrity so that it can be determined if simulations are needed.



Caring for the Land and Serving People

Printed on Recycled Paper



FA12-1 Section 4.8 of the final EIS has been revised to provide an updated analysis of visual impacts to the Jefferson National Forest.

FA12 – U.S. Department of Agriculture – Forest Service

	Kimberly D. Bose, Secretary			2	ž
FA12-1 cont'd	For questions, please contact Je (540) 265-5114 or by email at Sincerely, JOBY P. TIMM Forest Supervisor	ennifer Adams, Special Pr jenniferpadams@fs.fed.us	roject Coordinator, by	phone at	
	cc: Mountain Valley Pipeline, l	LLC			

FA13 – U.S. Department of Agriculture – Forest Service



Forest Service George Washington and Jefferson National Forests 5162 Valleypointe Parkway Roanoke, VA 24019 540-265-5100

File Code:

1900; 2700

Date:

December 15, 2016

Kimberly D. Bose, Secretary Federal Energy Regulatory Commission 888 First St., N.E., Room 1A Washington, DC 20426

Dear Ms. Bose:

Subject:

Forest Service's Recommendations for Seed Mixes and Seeding Techniques

OEP/DG2E/Gas3

Mountain Valley Pipeline, LLC Docket No. CP16-10-000

FA13-1

The Forest Service submits recommendations for seed mixes and seeding techniques for the proposed Mountain Valley Pipeline Project. The recommendations are detailed in the attached documents and provide guidance on the rehabilitation of the right-of-way on National Forest System lands, should the project be approved. Please incorporate this information into the Plan of Development. We appreciate the opportunity to review and provide input on the Plan of Development.

Sincerely,

JOBY P. TIMM Forest Supervisor

cc: Mountain Valley Pipeline, LLC



Caring for the Land and Serving People

Printed on Recycled Paper



FA13-1

As requested by the FERC, Mountain Valley filed a response to the FS's letter on February 23, 2017 (Attachment General 3b3 accession number 20170224-5038). In that response Mountain Valley committed to incorporate the FS's December 15, 2016 seed mix and seeding techniques into the Project.

FA14 – U.S. Department of the Interior – Bureau of Land Management

20161207-0057 FERC PDF (Unofficial) 12/07/2016



United States Department of the Interior

Bureau of Land Management

Eastern States Southeastern States District Office 273 Market Street Flowood, Mississippi 39232 http://www.es.blm.gov



IN REPLY REFER TO: 2880 (020) VC VA-ES-058142 WV-ES-058143

December 1, 2016

Kimberly D. Bose, Secretary Federal Energy Regulatory Commission 888 First Street, N.E. Room 1A Washington, District of Columbia 20426

Dear Ms. Bose:

Subject: Comments on the Federal Energy Regulatory Commission (FERC) Coordinated Project Plan and Permitting Timetable for the Mountain Valley Pipeline Project

Docket No. CP16-10-000



FA14-1

The Bureau of Land Management (BLM) appreciates the opportunity to review and provide comments to FERC's request for feedback on the Coordinated Project Plan and Permitting Timetable for the Mountain Valley Pipeline (MVP) Project in accordance with the FAST-41 coordination process for existing covered projects that have pending Federal environmental review. The comments are detailed in the attached document and were submitted to FERC on November 16, 2016.

We request that these comments be entered into FERC's record for Docket No. CP16-10-000.



FA14-1 The statements about the FAST-41 dashboard are noted.

$FA14-U.S.\ Department\ of\ the\ Interior-Bureau\ of\ Land\ Management$

20161207-0057 FERC PDF (Unofficial) 12/07/2016
•
2
FA 14-1 If you have any questions are concerns, please feel free to contact Vicki Craft, Project
FA14-1 If you have any questions are concerns, please feel free to contact Vicki Craft, Project cont'd
Manager at (601) 919-4650.
0'1
Sincerely,
Sanute Ne Brew
Assistant Field Manager, Business Resources
(Assiss Ford Dayman
(Acting for) Bruce Dawson Southeastern States District Manager
)
cc: Paul Friedman, FERC
Jennifer Adams, JNF Anita Bradburn, ACOE
Anita Bradourn, ACOE
Enclosures (2)
BLM Comment Submission (11-16-2016)
Revised Permitting Timetable for MVP
WILD HORSES & BURROS • CADASTRAL SURVEY • GENERAL LAND OFFICE RECORDS • MINERALS • RENEWABLE RESOURCES
, , ,

FA15 - U.S. Environmental Protection Agency

20161221-5087 FERC PDF (Unofficial) 12/21/2016 9:06:41 AM



UNITED STATES ENVIRONMENTAL PROTECTION AGENCY REGION III 1650 Arch Street Philadelphia, Pennsylvania 19103-2029

DEC 2 0 2016

Nathaniel J. Davis, Sr., Deputy Secretary Federal Energy Regulatory Commission 888 First Street NE, Room 1A Washington, DC 20426

Re: Mountain Valley Project and Equitrans Expansion Project Draft Environmental Impact Statement; Pennsylvania, West Virginia, and Virginia; September 2016 (FERC Docket Nos. CP16-10-000 and CP16-13-000; CEQ# 2016-0212)

Dear Deputy Secretary Davis:

In accordance with the National Environmental Policy Act (NEPA) of 1969, Section 309 of the Clean Air Act and the Council on Environmental Quality (CEQ) regulations implementing NEPA (40 CFR 1500-1508), the U.S. Environmental Protection Agency (EPA) has reviewed the Draft Environmental Impact Statement (DEIS) for Mountain Valley Pipeline, LLC and Equitrans, LP's (Mountain Valley and EEP respectively, or the applicants) Mountain Valley Project and the Equitrans Expansion Project (MVP and EEP respectively). The Federal Energy Regulatory Commission (FERC) is the lead Federal agency in the NEPA study and has prepared the DEIS. The applicants propose to construct and operate MVP, which includes about 301 miles of 42" pipeline and three new compressor stations in West Virginia and Virginia, and EEP, which includes about eight total miles of various diameter pipeline and one new compressor station in Pennsylvania and West Virginia. The proposed projects will transport a combined 2.4 Bcf/d. EPA is a cooperating agency for this DEIS.

EPA has concerns regarding the purpose and need, alternatives analysis, and a number of important topics for which information is incomplete. EPA concerns focus on the direct, indirect and cumulative impacts of the proposed action on the environment and public health, including impacts to terrestrial resources such as interior forests, aquatic resources, geology and geohazards, and rare, threatened and endangered species. This letter contains a brief summary of the principal issues; a more detailed discussion of the project, impacts and issues, and our recommendations to improve the analysis, is presented in the enclosure.

Purpose and Need, Alternatives and Incomplete Information

FA15-2

FA15-1

The stated purpose of the proposed projects is to transport natural gas produced in the Appalachian Basin to markets in the Northeast, Mid-Atlantic, and Southeast. Additionally, the DEIS states (later in the document) that the purpose of the MVP pipeline is to extend an

Printed on 100% recycled/recyclable paper with 100% post-consumer fiber and process chlorine free.

Customer Service Hotline: 1-800-438-2474

FA15-1 See the response to comment FA11-12 regarding need. Cumulative impacts are discussed in section 4.13 of the EIS. The EIS provides a discussion of forests (section 4.4), aquatic resources (section 4.6), geology (section 4.1), and threatened and endangered species (section 4.7).

FA15-2 See the response to comment FA11-12 regarding need.

FA15 - U.S. Environmental Protection Agency

20161221-5087 FERC PDF (Unofficial) 12/21/2016 9:06:41 AM

FA15-2 cont'd interconnect to the Transco system from the natural gas production areas in West Virginia. The EIS articulates that it does not address in detail the need or public benefits of either MVP or EEP. The Commission will more fully explain its opinions on the project benefits and need in its Orders for the proposed projects. The Commission bases its decisions on technical competence, financing, rates, market demand, gas supply, environmental impact, long-term feasibility, and other issues concerning a proposed project. As the purpose of NEPA is to inform decision-making, using relevant information and public engagement, EPA is concerned that deferring evaluation of need may compromise the NEPA process. EPA recommends that the EIS include a more thorough discussion of the purpose and need or public benefits of the project. Including this information in the EIS goes toward transparency and disclosure to the public, to afford the public the opportunity to provide comment; and to assess and compare alternatives' ability to meet project need.

FA15-3

The DEIS does not analyze alternatives beyond the applicant's preferred alternative in detail. EPA recommends that FERC provide detailed analysis on system and route alternatives, and further consider collocation opportunities and develop alternatives which further avoid and minimize impacts to important project area resources. Without additional analysis of alternatives, it is not clear that the preferred alternative is the only one that can meet the stated purpose and need. Additional recommendations on specific system and route alternatives are provided in the enclosures to this letter. An expanded discussion would help the decision maker and the public understand and explore viable alternatives which may have less impacts than the preferred.

FA15-4

EPA is aware that Mountain Valley has filed additional documentation to the FERC docket (number referenced above). Revised materials include updated EIS tables, figures and appendices, as well as additional route modifications, surveys and reports. EPA understands that FERC has requested the applicants file materials at various points after the release of the DEIS. Although this information has been or will be posted to the docket which is publicly accessible, EPA is concerned that without official notification, the public may not have had an opportunity to fully comment on this material. It is not apparent within the EIS how FERC intends to include public participation and comment on these subsequent filings. We urge FERC to make clear what materials the public will have an opportunity to comment on, how/if FERC intends to provide responses to those comments, and clarify the timeframes during which FERC will accept comments. Without this process clearly articulated, it appears that the EIS is a 'rolling' document providing just a snapshot in time. This creates a considerable challenge for stakeholders and members of the public to follow the documentation provided, or know which material is most current in order to provide the most relevant comments. It may be appropriate for FERC to consider fully incorporating revised and new materials into the EIS and provide it for public comment in the form of a supplemental EIS or revised EIS. EPA is interested in discussing this with FERC at your convenience.

Impacts to the Environment and Public Health

FA15-5

EPA is concerned that the preferred alternative may result in significant adverse environmental impacts. The DEIS concludes that impacts to forests would be significant. The DEIS finds that construction of the MVP and the EEP would affect about 4,856 acres of upland forest. Additionally, the DEIS finds that MVP would impact about 2,485 acres of contiguous

FA15-3 See the response to comment FA15-15 regarding alternatives.

FA15-4

Section 1.4 of the final EIS has been revised to address additional filings provided by the Applicants and public review. While we did not respond individually in this Response to Comments (RTC) to letters received after December 22, 2016, all comments filed on the docket are part of the FERC's administrative public record (in eLibrary). Letters received after the close of the comment period, up until staff began production of this final EIS, were considered and addressed generically by resource topic and issues in this final EIS.

FA15-5

As stated in the EIS, in considering the total acres of forest affected, the quality and use of forest for wildlife habitat, and the time required for full restoration in temporary workspaces, we conclude that the projects would have significant impacts on forest.

201612	21-5087 FERC PDF (Unofficial) 12/21/2016 9:06:41 AM
FA15-5 cont'd	interior forest in West Virginia, and 938 acres of High to Outstanding quality contiguous interior forest in Virginia.
FA15-6	Construction of the MVP and the EEP results in impacts to aquatic resources totaling 39.3 acres of wetlands and 1,021 waterbody crossings. These systems provide habitat and valuable ecological services for the region. Mountain Valley is proposing to use the wet opencut method to cross three major waterbodies. EPA recommends that the potential for on-site and downstream effects of these flow perturbations be quantified and assessed, and that the information be shared in the NEPA process. It is not clear in the study that aquatic impacts have been fully avoided to the greatest extent possible or if appropriate mitigation has been proposed.
FA15-7	Other potential impacts of the proposed pipeline construction are associated with geological and hydrogeologic hazards, which have not been fully assessed in the DEIS. EPA recommends that FERC evaluate potential construction impacts relative to landslides, karst landscape, subsidence, flash flooding and potential blasting impacts to water wells, springs, and wetlands.
FA15-8	Much of the data and analysis remain incomplete; including endangered species surveys, wetland and stream resources, landslide vulnerabilities, karst topography. EPA recommends that FERC fully assess project impacts to natural resources with more complete information. The DEIS references and relies heavily on construction, management, restoration, and mitigation plans (plans listed in Table 2.4-1) many of which are not included in the EIS. It is not clear if the plans have been completed. We recommend that the plans be included as Appendices to the document or clear links to these documents should be provided. Without having access to these and other information, EPA finds the information provided insufficient to determine if impacts, particularly to surface water and aquatic life, are temporary and minimal. In addition to completing and providing survey data, EPA recommends that FERC consider ecosystem services and conduct an aquatic resource functional analysis. This information could improve FERC and stakeholders' an understanding of the potential impacts of the project, indicate areas where reducing environmental impacts is critical and better inform selection of appropriate compensatory mitigation for adverse impacts to natural resources.
FA15-10	The DEIS contains estimates of GHG emissions from construction and the operation of the proposed compressor stations. Although the estimated total annual emissions of GHG based on the total project capacity of 2.4 Bcf/d was included in the DEIS, it is not clear how this calculation was made. Of concern is the comparison of project construction and operation emissions to global emissions, which minimizes the potential significance of impacts. EPA continues to recommend that FERC estimate the GHG emissions from the development and production of natural gas being transported through the propose pipeline as well as from product end use, due to the reasonably close causal relationship of this activity to the project. We recommend that the DEIS also consider mitigation opportunities, especially approaches to reducing leakage of methane along the proposed pipeline; please see the following website for more information: https://www.epa.gov/natural-gas-star-program .
A15-11	Cumulative Impacts The cumulative impact assessment narrowly identifies past, present and reasonably foreseeable actions as well as uses a narrow geographic and temporal scope to assess impacts.

FA15-6

See the response to comment FA11-15 regarding sedimentation and turbidity modeling and wet open-cut crossings.

FA15-7

The EIS provides a discussion of karst and landslides (section 4.1). A revised discussion of flash flooding is provided in section 4.3.2 of the final EIS. As stated in sections 2, 4.1, and 4.2 of the EIS, Mountain Valley would first attempt to rip bedrock. Any required blasting would be conducted in accordance with all federal, state, and local regulations. Charges would be kept to the minimum needed to break up and dislodge the rock. Mountain Valley would conduct pre- and post-blast surveys for wells and structures within 150 feet of blasting activities.

FA15-8

See the response to comment FA11-2 regarding pending information contained in the EIS. As stated by the commentor, table 2.4-2 in the EIS provides a footnote for each of the plans prepared by the Applicants. Draft plans are noted. Copies of these are not included as appendices to the EIS but can be found in the docket for this proceeding available to the public through our E-library system. In accordance with CEQ guidance for compliance with NEPA, an EIS is only supposed to contain summaries of plans; not necessarily copies of every plan filed in its entirety.

FA15-9

Water resources are discussed in section 4.3 of the EIS

FA15-10

Section 4.13.2.7 of the final EIS was revised to clarify the total GHG calculations. As stated in section 4.13.1, the Commission's practice is to conduct an environmental review for each proposed project or a number of projects that are interrelated or connected. Actions are 'connected' if they: trigger other actions that may require EISs, will not proceed unless other actions are taken, or are interdependent parts of a larger action (depending on the larger action for their justification)[40 CFR 1508.25(a)(1)]. Therefore, upstream/downstream and lifecycle emissions do not meet the definition of indirect impacts and are not mandated as part of the Commission's NEPA review.

However, to provide the public additional information and to inform decision makers, we have estimated the downstream GHG emissions from the Project in section 4.13.2, assuming all of the gas to be transported is eventually combusted. We note that this CO₂₀ estimate represents a conservative estimate for the amount of end-use combustion that could result from the gas transported by this project. This is because some of the gas may displace fuels (i.e., fuel oil and coal) which could result in lower total CO_{2e} emissions. It may also displace gas that otherwise would be transported via different means, resulting in no change in CO₂₀ emissions. This estimate also assumes the maximum capacity is transported 365 days per year, which is rarely the case because many projects are designed for peak use.

FA15 – U.S. Environmental Protection Agency 20161221-5087 FERC PDF (Unofficial) 12/21/2016 9:06:41 AM EPA's detailed recommendation on the scope of the analysis, provided in the enclosure to this FA15-11 letter, emphasizes the need to improve public understanding of cumulative impacts. EPA cont'd recommends that FERC describe the inter-related network of existing and proposed pipelines and associated impacts. We recommend that the cumulative impact analysis be expanded to provide a more comprehensive consideration of impacts from natural gas production, transmission and For the reasons stated here and in the attached technical comments, EPA has concerns regarding the potential impact of the proposed project on water quality, air quality, and terrestrial resources. EPA has rated the DEIS preferred alternative as EC-2 (Environmental Concerns, FA15-12 Insufficient Information). A description of our rating system can be found at: www.epa.gov/nepa/environmental-impact-statement-rating-system-criteria We would appreciate the opportunity to discuss the comments provided in this letter and the enclosure and answer any questions you may have, at your convenience. Please contact Ms. Barbara Rudnick, NEPA Team Leader at (215) 814-3322 or Rudnick.barbara@epa.gov, or the staff contact for this project Ms. Alaina McCurdy at (215) 814-2741 or mccurdy.alaina@epa.gov. Office of Environmental Programs Enclosure (1) Technical Comments

FA15-11 See the response to comment FA15-10 regarding the lifecycle of gas.

The commentor's statement regarding the draft EIS is noted. FA15-12

FA16 – U.S. Department of Agriculture – Forest Service

20161221-5281 FERC PDF (Unofficial) 12/21/2016 1:44:22 PM



Forest Service George Washington and Jefferson National Forests 5162 Valleypointe Parkway Roanoke, VA 24019 540-265-5100

File Code: 1900; 2720

Date: December 20, 2016

Kimberly D. Bose, Secretary Federal Energy Regulatory Commission 888 First St., N.E., Room 1A Washington, DC 20426

Dear Ms. Bose:

Subject:

Forest Service Comments on the Draft Environmental Impact Statement

OEP/DG2E/Gas3

Mountain Valley Pipeline, LLC Docket No. CP16-10-000

The Forest Service submits comments on the Draft Environmental Impact Statement (EIS) for the Mountain Valley Pipeline Project (MVP Project) proposed by Mountain Valley Pipeline, LLC (MVP). The proposed MVP Project would affect 3.4 miles of National Forest System (NFS) lands in the Jefferson National Forest.

FA16-1

Our comments are listed in the attached document. We provide these comments to assist the Federal Energy Regulatory Commission with developing the EIS for the proposed MVP Project and to assist MVP with identifying information necessary for the analysis of project effects on NFS lands. We appreciate the opportunity to review and comment on the Draft EIS.

For questions, please contact Jennifer Adams, Special Project Coordinator, by phone at (540) 265-5114 or by email at jenniferpadams@fs.fed.us.

Sincerely,

Acting

JOBY P. TIMM Forest Supervisor

cc: Mountain Valley Pipeline, LLC



Caring for the Land and Serving People

Printed on Recycled Pap



FA16-1

The final EIS has been revised to address the FS comments as appropriate.

FA17 – U.S. Department of Agriculture – Forest Service

20161221-5287 FERC PDF (Unofficial) 12/21/2016 1:48:11 PM



Forest Service George Washington and Jefferson National Forests 5162 Valleypointe Parkway Roanoke, VA 24019 540-265-5100

ile Code:

File Code: 1900; 2720

Date: D

December 20, 2016

Kimberly D. Bose, Secretary Federal Energy Regulatory Commission 888 First St., N.E., Room 1A Washington, DC 20426

Dear Ms. Bose:

Subject:

Forest Service Request for Additional Information

OEP/DG2E/Gas3

Mountain Valley Pipeline, LLC Docket No. CP16-10-000

The Forest Service submits a request for additional information for the Mountain Valley Pipeline Project (MVP Project) proposed by Mountain Valley Pipeline, LLC (MVP). The proposed MVP Project would affect 3.4 miles of National Forest System (NFS) lands in the Jefferson National Forest.

FA 17-1 Our requests for additional information are contained in the attachment. We request this information to ensure all potential project effects are identified, disclosed, and analyzed as early in the process as possible. We also identify previously requested information which remains outstanding and is essential to the analysis of effects of the proposed MVP Project on NFS lands. We appreciate MVP's responses to the Forest Service's previous and current information requests.

For questions, please contact Jennifer Adams, Special Project Coordinator, by phone at (540) 265-5114 or by email at jenniferpadams@fs.fed.us.

Sincerely,

JOBY P. TIMM Forest Supervisor

cc: Mountain Valley Pipeline, LLC



Caring for the Land and Serving People

Printed on Recycled Pape



FA17-1 The final EIS has been updated to reflect information provided by Mountain Valley in relation to this data request.

FA18 - Advisory Council on Historic Preservation

Milford Wayne Donaldson, FAIA

Teresa Leger de Fernandez Vice Chairman

John M. Fowler



December 14, 2016

The Honorable Norman C. Bay Chairman Federal Energy Regulatory Commission 888 First Street, NE Washington, DC 20426

Ref: Proposed Mountain Valley Pipeline Project West Virginia and Virginia

Dear Mr. Chairman:

FA18-1

In response to expressions of concern from numerous stakeholders located in communities along the proposed Right-of-Way for the Mountain Valley Pipeline Project in West Virginia and Virginia, the Advisory Council on Historic Preservation (ACHP) will formally participate in the Section 106 consultation being carried out by the Federal Energy Regulatory Commission (FERC). FERC must comply with Section 106 of the National Historic Preservation Act (NHPA) (54 U.S.C. § 300101 et seq.) and its implementing regulations, "Protection of Historic Properties" (36 C.F.R. part 800), for this undertaking. Our decision to participate in this consultation is based on the *Criteria for Council Involvement in Reviewing Individual Section 106 Cases*, contained within our regulations. The criteria are met for this proposed undertaking because of questions of policy and interpretation of the Section 106 regulations and because of the potential for procedural problems in the Section 106 review that the ACHP's involvement could help resolve.

Section 800.6(a)(1)(iii) of the Section 106 regulations requires that we notify you, as the head of the agency, of our decision to participate in consultation. By copy of this letter, we are also notifying Ms. Ann Miles, Director of the Office of Energy Programs, of this decision.

Our participation in this consultation will be handled by John T. Eddins, PhD, who can be reached at 202-517-0211 or via e-mail at jeddins@achp.gov. We look forward to working with FERC and other consulting parties to consider alternatives to avoid, minimize, or mitigate potential adverse effects on historic properties and to develop a Section 106 agreement document.

Sincerely

John M. Fowler
Executive Director

ADVISORY COUNCIL ON HISTORIC PRESERVATION

401 F Street NW, Suite 308 • Washington, DC 20001-2637 Phone: 202-517-0200 • Fax: 202-517-6381 • achp@achp.gov • www.achp.gov FA18-1 The ACHP's intent to participate in the Section 106 process is noted. As indicated in section 4.10 of the final EIS, FERC staff would include the ACHP in the resolution of adverse effects.

SA1 - Virginia Department of Conservation and Recreation

20161221-5285 FERC PDF (Unofficial) 12/21/2016 1:50:14 PM

Molly Joseph Ward Secretary of Natural Resources

Clyde E. Cristman



Deputy Director of Administration and Finance

David C. Dowling Deputy Director of Soil and Water Conservation and Dam Safety

Rochelle Altholz

Thomas L. Smith Deputy Director of Operations

COMMONWEALTH of VIRGINIA
DEPARTMENT OF CONSERVATION AND RECREATION

December 21, 2016

Ms. Kimberly D. Bose, Secretary Federal Energy Regulatory Commission 888 First Street NE, Room 1A Washington, DC 20426

RE: Mountain Valley Pipeline, LLC Docket No. CP16-10-000

Dear Ms. Bose:

SA1-1

I am writing today to transmit the attached December 20, 2016 letter from the Virginia Cave Board to you regarding comments and recommendations on the proposed Mountain Valley Pipeline. The information presented was that of the Virginia Cave Board, an Advisory Board of the Commonwealth of Virginia under *Code of Virginia* § 10.1-1000 – 1008, and not that of my agency or this administration.

The Cave Board letter includes important karst features along the proposed pipeline route, recommendations on management of surface water and runoff in karst areas and general information on construction of pipelines through karst regions.

Sincerely,

Clycle E. Cristman

Director

600 East Main Street, 24th Floor | Richmond, Virginia 23219 | 804-786-6124

State Parks • Soil and Water Conservation • Outdoor Recreation Planning Natural Heritage • Dam Safety and Floodplain Management • Land Conservation SA1-1

Section 4.8 of the EIS has been revised to address the karst conservation sites detailed in the commentor's letter. Section 4.1 of the EIS has been revised to address methods used to identify karst in the Project area. While the FERC did not conduct a full independent hydrogeologic study, we asked a number of questions (and reviewed the responses) that would be normally included in such a report, including Mountain Valley's submittal of the fracture trace analysis. Additional information and analyses has been included in the final EIS. Section 4.3.1 of the EIS discusses monitoring and testing of water wells within 150 feet of the proposed workspaces as well as testing of wells and springs within 500 feet of karst areas. Impacts to water wells located outside these distances is not expected. See the response to comment CO7-1 regarding the Mount Tabor Variation and the VADCR alternative.

State Comments

SA2 - Virginia Department of Historic Resources

20161221-5348 FERC PDF (Unofficial) 12/21/2016 3:05:25 PM



COMMONWEALTH of VIRGINIA

Molly Joseph Ward Secretary of Natural Resources

Department of Historic Resources

2801 Kensington Avenue, Richmond, Virginia 23221

Julie V. Langan Director

Tel: (804) 367-2323 Fax: (804) 367-2391 www.dhr.virginia.gov

December 21, 2016

Ms. Kimberly D. Bose, Secretary Federal Energy Regulatory Commission 888 First Street NE, Room 1A Washington, DC 20426

SA2-1

:: Mountain Valley Pipeline LLC – Draft Environmental Impact Statement (Docket No. CP16-10-000) DHR File No. 2014-1194

Dear Secretary Bose:

The Department of Historic Resources (DHR), which serves as the Virginia State Historic Preservation Office (SHPO), has received the Draft Environmental Impact Statement (DEIS) prepared in support of the application by Mountain Valley Pipeline, LLC (MVP) and Equitrans, LP to construct and operate interstate natural gas facilities in Pennsylvania, West Virginia and Virginia. DHR provides the following comments as assistance to the Federal Energy Regulatory Commission (FERC) in meeting its responsibilities pursuant to the National Environmental Policy Act (NEPA) and National Historic Preservation Act (NHPA).

Consulting Parties

Under Section 106 of the NHPA. FERC has a responsibility to identify and meaningfully engage with consulting parties, including representatives of local governments (36 CFR 800.2(c)(3)) and "individuals and organizations with a demonstrated interest in the undertaking...due to the nature of their legal or economic relation to the undertaking or affected properties, or their concern with the undertaking's effects on historic properties" (36 CFR 800.2(c)(5)), throughout the compliance process. We understand that FERC has denied numerous requests from stakeholder groups to participate in the Section 106 process as consulting parties stating that existing procedures allow for comments on cultural resources without granting consulting party status (DEIS, Section 4.10.2.1). DHR has concerns about this approach and questions whether the public comment process within NEPA sufficiently satisfies FERC's responsibilities under Section 106. Specifically, FERC has denied access by potential consulting parties to the cultural resource studies that pertain directly to the resources of concern to those parties. Although we recognize the potential sensitivity of these studies and thank FERC for its careful handling of these reports, DHR has voluntarily offered to provide the studies to potential consulting parties so that they may be fully informed on FERC's efforts to identify historic properties. It is our opinion that FERC should reconsider its decisions regarding the inclusion of consulting parties so that the Section 106 process may proceed with the benefit of input from those who best understand the affected historic properties.

Western Region Office 962 Kime Lane Salem, VA 24153 Tel: (540) 387-5443 Fax: (540) 387-5446 Northern Region Office 5357 Main Street PO Box 519 Stephens City, VA 22655 Tel: (540) 868-7029 Fax: (540) 868-7033 Eastern Region Office 2801 Kensington Avenue Richmond, VA 23221 Tel: (804) 367-2323 Fax: (804) 367-2391 SA2-1

As explained in the EIS, the FERC accepted all requests for consulting party status from representatives of local governments (Roanoke County, Giles County, and Montgomery County) in accordance with the ACHP's regulations for implementing Section 106 of the NHPA at 36 CFR Part 800.2(c)(3). We denied consulting party status to those individuals and entities that failed to demonstrate a legal or economic relationship to the undertaking, as required under Part 800.2(c)(5). The FERC's public comment process satisfies Part 800.2(d). FERC has not denied access to cultural resources studies to any party that requested them. In fact, any party that signed a confidentiality agreement with Mountain Valley were provided copies of archaeological survey reports that pertained to their area of interest.

SA2 - Virginia Department of Historic Resources

20161221-5348 FERC PDF (Unofficial) 12/21/2016 3:05:25 PM

Page 2 December 21, 2016 DHR File No. 2014-1194

SA2-2

Project Authorization and Section 106 Compliance

DHR is also concerned about the proposed timing of the project's authorization and FERC's completion of the Section 106 compliance process. We understand that due to phased project design and inadequate property access, FERC cannot complete the identification of historic properties (36 CFR 800.4), assessment of adverse effects (36 CFR 800.5), nor the resolution of adverse effects (36 CFR 800.6) prior to project authorization and intends to satisfy its Section 106 responsibilities through environmental conditions in its final order (DEIS, Section 5.2, Recommendation 42). It is DHR's opinion that this approach limits FERC's ability to make an informed decision regarding potential effects to historic properties prior to authorization and limits the role of consulting parties in the resolution of any identified adverse effects. More appropriately, FERC should consider the execution of a Programmatic Agreement, which, as noted in 36 CFR 800.14(b)(1)(ii), may be used "when effects on historic properties cannot be fully determined prior to approval of an undertaking."

SA2-3

Identification of Historic Properties

As correctly stated in the DEIS, the identification of historic properties has not been fully completed by MVP nor has DHR provided comments on all of the cultural resource surveys submitted for our review. FERC and DHR have received comments from the Greater Newport Rural Historic District Committee (GNRHDC) regarding the sufficiency of the architectural survey within the Greater Newport Rural Historic District and DHR has discussed these concerns with MVP's cultural resources consultant. We understand that MVP is preparing a response to the most recent comments from the GNRHDC so that we may reach agreement on the specific contributing resources to the historic district that fall within the Area of Potential Effects (APE) before we proceed to assess the potential effects of the project on those resources. Furthermore, MVP's consultant has provided to DHR a master list of potentially affected historic properties and, pending the results of additional survey and the review of contributing resources within the Greater Newport Rural Historic District, DHR is prepared to accept this list as the inventory of historic properties within the APE.

SA2-4

Effects to Historic Properties

We cannot, however, agree with the conclusions made in the DEIS regarding effects to identified resources. DHR and MVP met on November 15, 2016 to discuss our expectations and methodology for assessing indirect/visual effects to historic properties within the APE. The analysis of effects to those historic properties identified within the APE has yet to be completed. As such, we cannot agree with FERC's conclusion that the Greater Newport Rural Historic District, Newport Historic District, North Fork Valley Rural Historic District, and Coles-Terry Rural Historic District will not be adversely affected. Furthermore, we are concerned about the potential effects to the Blue Ridge Parkway and Appalachian Trail, both of which are considered historic properties by our office. We understand that the National Park Service is not a cooperating agency in the undertaking and will consult independently and directly with our office regarding these potential impacts. In general, FERC should acknowledge that, although few above-ground facilities are proposed, effects to the setting of historic properties, especially those defined, in part, by their intact rural landscape, are possible, if not likely.

We will continue to work with your applicant on the necessary studies and provide comments when available. Should any adverse effects to historic properties be identified, we fully expect that FERC will pursue a Memorandum of Agreement with DHR and other consulting parties, including the Advisory

Western Region Office 962 Kime Lane Salem, VA 24153 Tel: (540) 387-5443 Fax: (540) 387-5446 Northern Region Office 5357 Main Street PO Box 519 Stephens City, VA 22655 Tel: (540) 868-7029 Fax: (540) 868-7033 Eastern Region Office 2801 Kensington Avenue Richmond, VA 23221 Tel: (804) 367-2323 Fax: (804) 367-2391 SA2-2

It is standard FERC practice to complete the Section 106 process after the issuance of a Certificate. The reason for this is practical. In some cases, landowners deny access. Only after the FERC issues a Certificate can the Applicant use the power of eminent domain to obtain access and complete cultural resources investigations. We do not believe that this approach limits our ability to make informed decisions about the treatment of historic properties; and the courts have supported this approach. The FERC staff would consider a Programmatic Agreement to resolve adverse effects, which takes our phased approach into consideration.

SA2-3

Section 4.10 details our identification of historic properties in the APE, and addresses the comments of the Greater Newport Rural Historic District Committee. We are still waiting for the VADHR to provide us its opinions on project effects to Historic Districts.

SA2-4

Section 4.10 of the EIS clearly stated that the FERC staff cannot make final determination of effects on Historic Districts until after we receive the opinions of the VADHR. We have revised our discussion of Historic Districts in the final EIS to address their potential to be rural historic landscapes.

SA2 - Virginia Department of Historic Resources

20161221-5348 FERC PDF (Unofficial) 12/21/2016 3:05:25 PM

Page 3
December 21, 2016

SA2-4 cont'd Council on Historic Preservation, to memorialize its intention to minimize or otherwise mitigate the effect. Should you have any questions concerning these comments or our review of this project, please do not hesitate to contact me at roger.kirchen@dhr.virginia.gov.

Sincerely,

DHR File No. 2014-1194

Roger W. Kirchen, Director Review and Compliance Division

c. Mr. John Eddins, ACHP Mr. David Brady, GNRHDC

> Western Region Office 962 Kime Lane Salem, VA 24153 Tel: (540) 387-5443 Fax: (540) 387-5446

Northern Region Office 5357 Main Street PO Box 519 Stephens City, VA 22655 Tel: (540) 868-7029 Fax: (540) 868-7033 Eastern Region Office 2801 Kensington Avenue Richmond, VA 23221 Tel: (804) 367-2323 Fax: (804) 367-2391

SA3 - Virginia Department of Environmental Quality

20161222-5394 FERC PDF (Unofficial) 12/22/2016 2:35:57 PM



COMMONWEALTH of VIRGINIA

Molly Joseph Ward Secretary of Natural Resources DEPARTMENT OF ENVIRONMENTAL QUALITY
Street address: 629 East Main Street, Richmond, Virginia 23219
Mailing address: P.O. Box 1105, Richmond, Virginia 23218
Fax: 304-698-4019 - TDD (304) 698-4021
www.deq.virginia.gov

David K. Paylor Director

(8 04) 698-4020 1-800-592-5482

December 22, 2016

SA3-1

Kimberly D. Bose, Secretary Federal Energy Regulatory Commission 888 First Street NE, Room 1A Washington, DC 20426

RE: Federal Energy Regulatory Commission Draft Environmental Impact Statement for the Mountain Valley Project (FERC/DEIS-D0272; FERC Docket Number CP16-10-000; DEQ 16-194F).

Dear Secretary Bose:

The Commonwealth of Virginia has completed its review of the draft environmental impact statement (DEIS) for the portions of the Mountain Valley Project (MVP) in Virginia. The Virginia Department of Environmental Quality (DEQ) is responsible for coordinating Virginia's review of federal environmental documents prepared pursuant to the National Environmental Policy Act (NEPA) and responding to appropriate federal officials on behalf of the Commonwealth. This letter, including attachments, is the Commonwealth of Virginia's response to the September 16, 2016 public notice, issued by the Federal Energy Regulatory Commission (FERC or Commission) for the MVP DEIS.

Comments from reviewers primarily focus on recommending measures to mitigate potential environmental impacts. In general, participants in the Commonwealth's review support the recommendations in the DEIS to coordinate with government agencies, adhere to protective construction measures, and mitigate for unavoidable impacts. State agencies are also supportive of some route variations that protect resources under their jurisdiction. These statements are discussed in the detailed comments from reviewers in Attachment B. However, the Commonwealth has reached two significant conclusions:

 A supplemental DEIS is needed to address adequate analysis of newly submitted route changes. SA3-1 See the response to comment FA11-2 and LA5-1 regarding preparation of the draft EIS.

SA3 - Virginia Department of Environmental Quality

20161222-5394 FERC PDF (Unofficial) 12/22/2016 2:35:57 PM

FERC MVP DEIS DEQ 16-194F Page 2

SA3-1 con't A comprehensive forest mitigation plan addressing direct and indirect forest loss is needed.

Supplemental DEIS

There were a number of route changes to the MVP in Virginia that were submitted to the FERC docket in October 2016. Some route changes were at FERC's request while others appeared to be corrections to the route as described in the DEIS. In addition, Mountain Valley Pipeline, LLC (MVP, LLC) submitted limited analysis for the route variations and changes to plans, surveys and assessments during October and changes to their plans and procedures (directly to DEQ) in November. Based on a review of this information, it appears that impacts from some proposed route variations or the viability of construction procedures in some locations are uncertain. The Commonwealth appreciates the flexibility that is necessary and inherent in any planning project. However, the DEIS lacks a thorough and accurate environmental analysis of the substantial changes that were made during the public comment period. For these reasons, the Commonwealth strongly recommends that FERC prepare a supplemental DEIS pursuant to 40 Code of Federal Regulations (CFR) 1502.9. The Commonwealth also recommends that the supplemental DEIS include analysis, especially in sensitive environmental areas, of the October 2016 proposed route changes and any additional variations, address applicable comments that are detailed in the attachments, and provide the opportunity for sufficient public comment.

SA3-2

Forest Mitigation Plan

The Commonwealth agrees with FERC that implementation of the MVP will create adverse and significant impacts on forests and supports the recommendation for MVP, LLC to develop a mitigation plan in coordination with federal and state agencies for upland forest impacts (DEIS, Section 4.4.3). However, the Commonwealth's natural resource agencies indicate that indirect impacts and associated mitigation were not adequately addressed in the DEIS (see Attachment B). The regulations implementing NEPA (40 CFR 1500 et seq.) clearly state that federal agencies must discuss means to mitigate adverse environmental impacts, including indirect effects and their significance. The Commonwealth is recommending that FERC include a recommendation in Section 5.2 of the Final Environmental Impact Statement (EIS) that requires coordination with the Commonwealth's natural resource agencies and applicable federal agencies to mitigate direct and indirect impacts to upland forests in Virginia, specifically forested cores, and that if the Commission approves the construction and operation of the MVP, it condition the order on adherence to this recommendation.

SA3-2 See the response to comment FA15-5 regarding forest impacts.

SA3 - Virginia Department of Environmental Quality

20161222-5394 FERC PDF (Unofficial) 12/22/2016 2:35:57 PM

FERC MVP DEIS DEQ 16-194F Page 3

SA3-3

Coordinated Review

As part of the Commonwealth's review, DEQ requested comments from state agencies, localities and planning district commissions. DEQ notified reviewers of the availability of the DEIS and additional information submitted to the FERC docket by MVP, LLC on October 14, 20 and 27, 2016. Reviewers also had an opportunity to review files suitable for use in Geographic Information System software of the route that were provided by MVP, LLC. The comments that were submitted as part of this review are attached and organized as follows:

- Attachment A: Recommendations for the Supplemental or Final EIS, Plans and Procedures
- Attachment B: Detailed comments from reviewers

Attachment A includes more than 70 recommendations that are based on a summation of comments from participating agencies, localities and planning district commissions. This summary highlights priorities derived from submitted comments and is not meant to substitute the totality of the individual comments in Attachment B. The Commonwealth recommends that FERC consider every comment, correction or recommendation detailed in Attachment B that FERC did not already address during the consideration of Attachment A.

Thank you for the opportunity to comment. If you have questions, please do not hesitate to contact me at <u>bettina.sullivan@deq.virginia.gov</u> or (804) 698-4204.

Sincerely

Bettina Sullivan, Manager

Environmental Impact Review and Long Range

Priorities Program

Enclosures

ec:

Paul Friedman, FERC Ernie Aschenbach, DGIF Keith Tignor, VDACS Robbie Rhur, DCR Jason Bulluck, DCR Drew Hammond, VDH Susan Douglas, VDH Roger Kirchen, DHR SA3-3 The Commonwealth of Virginia's comments on the draft EIS are noted. The final EIS has been revised as appropriate.

State Comments

SA3 – Virginia Department of Environmental Quality

20161222-5394 FERC PDF (Unofficial) 12/22/2016 2:35:57 PM FERC MVP DEIS DEQ 16-194F Page 4 SA3-3 David Spears, DMME cont'd Greg Evans, DOF Tony Watkinson, VMRC Randy Owen, VMRC Elizabeth Jordan, VDOT Rusty Harrington, DOAV Susan Simmers, DOAV Martha Little, VOF Bruce Sterling, VDEM
Colonel W. Steven Flaherty, VSP Jennifer Mitchell, DRPT Chris McKlarney, Giles County Clay Goodman, Craig County Craig Meadows, Montgomery County Marc Verniel, Town of Blacksburg Thomas C. Gates, Roanoke County Terri W. Morris, Floyd County Brent Robertson, Franklin County C. James Ervin, Town of Rocky Mount Matt Lawless, Town of Boones Mill Clarence Monday, Pittsylvania County Richard G. Cocke, Town of Chatham

20161229-0014 FERC PDF (Unofficial) 12/27/2016

SENATE OF VIRGINIA

FRANK M. RUFF, JR.

FRANK M. RUFF, JR.

15th SENTORIAL DISTRICT
OF CHARLOTTE, LUNENBURG, MECKLENBURG,
ID NOTTOWAY COUNTIES, PART OF SRUNSWICK,
MPBELL, DINWIDDIE, HALIFAX, PITTAYLAHIA,
AND PRINCE GEORGE COUNTIES;
AND PART OF THE CITY OF DANVILLE
POST OF FICE BOX 332
CLARRSVILLE, VIRGINIA 23927



December 15, 2016

Ms. Kimberly D. Bose, Secretary Federal Energy Regulatory Commission 888 First Street NE Washington, D.C. 20426

Subject: Mountain Valley Pipeline (Docket No. CP16-10-000)

SA4-1

Dear Ms. Bose:

As a member of the Virginia State Senate, I have spent considerable time and energy working with other legislators to create conditions that are favorable for economic development across Virginia. The proposed Mountain Valley Pipeline would complement those efforts, and it is my hope that the commission will approve the project.

The MVP is supported by companies and business groups across Virginia. The project also has earned the support of Republicans and Democrats, including Gov. Terry McAuliffe, because it is a private investor-backed infrastructure project that will greatly benefit the public. Furthermore, natural gas is the cleanest burning fossil fuel, and the U.S. is blessed with an abundant supply of it. By bringing more domestically-produced natural gas to the market through a project like MVP, we can increase our nation's energy independence while improving consumers' access to an affordable and cleaner fuel source.

The MVP project has been in various stages of planning and development for more than two years, and the FERC's recent Draft Environmental Impact Statement reflects the substantial work done by MVP and state and federal agencies to identify a reasonable route. This project meets a very real need in Virginia, as well as in the Mid-Atlantic and Southeast regions. In fact, fully 100 percent of the pipeline's capacity has been reserved through long-term shipping contracts.

Roanoke Gas Company is one of the local distribution companies that will benefit from this project. The company has been engaged in active discussions with local governments about SA4-1 The statements regarding the MVP are noted.

STATE

SA4 – Senate of Virginia – Senator Frank M. Ruff, Jr.

 $20161229 \hbox{--}0014 \ \hbox{FERC PDF (Unofficial)} \ 12/27/2016$

Ms. Kimberly D. Bose, Secretary December 15, 2016 Page Two

potential tap locations on the MVP line. To date, Roanoke Gas Company has announced plans to tap the MVP in Montgomery and Franklin counties. The planned tap in Franklin County is located at a new business park, which offers tremendous opportunity to improve the county's ability to attract new employers and create jobs in the region. Manufacturers and other major employers frequently cite access to natural gas as an important factor in the calculation of whether to relocate.

SA4-1 cont'd The MVP's approval and construction would provide our region with significant shortand long-term economic advantages. During peak construction in 2018, the project is expected to
support an estimated 4,400 jobs along its route in Virginia. During operation, it will generate
millions in new annual property tax revenue for the six Virginia counties where it will be buried.
The increased supply of clean-burning, reliable natural gas throughout the greater region will
provide a competitive advantage in the fight to recruit and retain major employers.

The MVP project will make a positive impact in our community and commonwealth, and I look forward to its construction and operation. Again, I respectfully request the commission approve the Mountain Valley Pipeline.

Fral May

Frank M. Ruff Jr. 15th District Senate of Virginia

LA1 – Board of Supervisors of Montgomery County

20160927-5110 FERC PDF (Unofficial) 9/27/2016 2:58:58 PM

AT AN ADJOURNED MEETING OF THE BOARD OF SUPERVISORS OF THE COUNTY OF MONTGOMERY, VIRGINIA HELD ON THE 26th DAY OF SEPTEMBER, 2016 AT 6:30 P.M. IN THE BOARD CHAMBERS, MONTGOMERY COUNTY GOVERNMENT CENTER, 755 ROANOKE STREET, CHRISTIANSBURG, VIRGINIA:

R-FY-17-41 A RESOLUTION OF THE BOARD OF SUPERVISORS OF THE COUNTY OF MONTGOMERY, VIRGINIA RESTATING THE BOARD'S CONTINUED OPPOSITION TO THE MOUNTAIN VALLEY PIPELINE

On a motion by Mary W. Biggs, seconded by Annette S. Perkins and carried,

LA1-1

WHEREAS, Mountain Valley Pipeline, LLC, ("Mountain Valley Pipeline") proposes to construct and operate a three hundred one (301) mile long, forty –two (42) inch diameter natural gas pipeline and associated facilities between Wetzel, West Virginia and Pittsylvania County, Virginia, traversing approximately nineteen (19) miles through Montgomery County; and

WHEREAS, Mountain Valley Pipeline initiated the Federal regulatory approval process to construct and operate the pipeline with FERC by electing to go through the pre-file process under Docket Number PF-15-3-00; and

LA1-2

WHEREAS, The Board of Supervisors of the County of Montgomery, Virginia (the "Board of Supervisors") on November 12, 2014, unanimously adopted a resolution (R-FY-15-43) opposing the Mountain Valley Pipeline as proposed through Montgomery County because of the proposed route's adverse impacts on developed residences in the Brush Mountain Estates and Preston Forest subdivisions and on the scenic, recreational and sensitive environmental areas in Montgomery County and emphasizing that these adverse impacts far outweigh any economic benefits the County might receive from the construction of the pipeline; and

LA1-3

WHEREAS, Following the pre-file process, Mountain Valley Pipeline filed with FERC its application under Section 7 of the Natural Gas Act containing Mountain Valley Pipeline's preferred pipeline corridor route (including all variations of the preferred route being considered) as Docket Number CP 16-10-000; and

WHEREAS, The proposed pipeline corridor route, including all variations (the "pipeline corridor route") chosen by Mountain Valley Pipeline in its filing under Docket Number CP16-10-000 moved the proposed route out of the Brush Mountain Estates and Preston Forest subdivisions, but the route still has direct adverse impacts on residential dwellings located on or in the vicinity of Mt. Tabor Road, Bishop Road, Catawba Road, Paris Mountain, Mill Creek Road, Flatwoods Road, Bradshaw Road and the Communities of Lafayette and Elliston; and

Restating Continued Opposition to MVP

LA1-1 The statements regarding Mountain Valley and the FERC's prefiling process are noted.

LA1-2 It seems premature for the Montgomery County Board of Supervisors to oppose the MVP before the FERC issued its draft EIS on September 16, 2016. This appears to be a political statement, rather than a rational decision based on the facts revealed in the EIS about potential impacts on the resources and citizens of Montgomery County.

LA1-3 The statements regarding the FERC's pre-filing process, route changes, karst, steep slopes, seismicity, and groundwater are noted..

LA1 – Board of Supervisors of Montgomery County

201609	27-5110 FERC PDF (Unofficial) 9/27/2016 2:58:58 PM	
•		
LA1-3 cont'd	WHEREAS, The proposed pipeline corridor crosses through karst and steep slope terrain, natural area preserves and cave conservation areas in the County, including the Mt. Tabor Karst Sinkhole Plain which contains the most intensive karst terrain along the entire pipeline corridor route; and	я,
	WHEREAS, The geological and hydrogeological constraints imposed by karst, steep slope, soil instability, seismicity and ground water within the proposed pipeline corridor causes serious environmental concerns; and	
LA1-4	WHEREAS, Reports filed with FERC by renowned karst experts conclude that the Mountain Valley Pipeline cannot be safely built or operated in the areas of Montgomery County that are characterized by karst and steep slopes because these geological and hydrological hazards cannot be adequately mitigated with engineering or construction practices; and	
LA1-5	WHEREAS, Constructing and maintaining a pipeline within the geological and hydrogeological constraints found in karst and steep slope terrain of Montgomery County impacts both the quality of private well water sources and the continued availability of water; and	No.
LA1-6	WHEREAS, There are several federal and/or state endangered species with habitats located in the vicinity of the pipeline corridor route which would be harmed during construction and maintenance of the pipeline and should any incident occur with the pipeline; and	
LA1-7	WHEREAS, There are three Agricultural Forrestal Districts ("AFD"), AFD #2 located in Catawba, AFD#9 in Elliston/Pedlar Hills and AFD#10 in Mt Tabor that would be impacted by the proposed pipeline. The construction and ongoing maintenance of the pipeline and the use of herbicides and pesticides to keep the right of way clear will have a negative impact on the forestal and agricultural uses in the three AFDs. The location of the pipeline within or nearby the AFD lands conflicts with the stated purpose of AFDs, namely to conserve and protect lands that are valued as natural and ecological resources which provide clean air sheds, watershed protection, wildlife habitat, aesthetic quality and other environmental purposes; and	a a
LA1-8	WHEREAS, The pipeline corridor route impacts the North Fork of the Roanoke River, the Roanoke River before it branches south and north, Mill Creek, Flatwoods Branch, and Bradshaw Creek. The construction and ongoing maintenance of the pipeline and the use of herbicides and pesticides will likely lead to the contamination/pollution of these waterways further degrading these waters and the species living in these waters; and	
LA1-9	WHEREAS, The construction of the proposed pipeline and the resulting permanent clearance of right of way located through much of the most scenic, mountainous, steep slope and rugged terrain in the County of Montgomery creates an adverse impact on one of the County's most valued resources, its beautiful view-shed; and	3
	Restating Continued Opposition to MVP Page 2 of 3	

- We disagree. Pipelines can be safely installed through karst terrain. There are existing 42-inch-diameter natural gas pipelines in the United States. There are also existing pipelines that cross mountainous terrain, including the Rockies, Sierra, and Cascades. An example includes the Ruby Pipeline (a 680-mile 42-inch-diameter natural gas pipeline which extends from Wyoming to Oregon).
- LA1-5 The EIS addresses karst terrain and building on steep slopes in section 4.1, and impacts on water resources in section 4.3.

LA1-4

- LA1-6 The EIS discusses impacts on federally listed species in section 4.7.
- As stated in section 4.4.2 of the EIS, Mountain Valley does not propose the wide-scale use of pesticides and/or herbicides, but would consider them for localized use, only after a request from a landowner or land management agency. The final EIS has been updated to reflect that the FS may require herbicide use on NFS lands.
- LA1-8 Section 4.3.2 of the EIS addresses potential project impacts on surface waterbodies. Those impacts do not include contamination from herbicides or pesticides (see above response to LA1-7). As stated in section 4.1 of the EIS, fertilizers, herbicides, and pesticides would not be applied within 100 feet of a waterbody or karst feature.
- LA1-9

 Section 4.8 of the EIS includes an analysis of visual impacts. It should be pointed out that viewsheds in Montgomery County currently contain existing infrastructure, including roads, powerlines, pipelines, housing tracts, commercial buildings, churches, schools, and farmsteads.

LA1 – Board of Supervisors of Montgomery County

20160927-5110 FERC PDF (Unofficial) 9/27/2016 2:58:58 PM

LA1-10

WHEREAS, FERC staff has prepared and issued a draft environmental impact statement (the "Draft EIS") for the Mountain Valley Pipeline which the Board of Supervisors will be reviewing and providing comments to FERC within the ninety day review period: and

LA1-11

WHEREAS, FERC has announced FERC sponsored public sessions within the project area to take comments on the Draft EIS which do not include a location within Montgomery County despite the Board of Supervisors' prior filed request for FERC to hold a public session within Montgomery County.

NOW THEREFORE, BE IT RESOLVED, By the Board of Supervisors of the County of Montgomery, Virginia, that the Board of Supervisors hereby opposes the proposed Mountain Valley Pipeline Project filed under Docket Number CP 16-10-000 with FERC because of the adverse impacts listed above on both the citizens who reside in Montgomery County and on the environment, which said adverse impacts cannot be adequately mitigated to permit the pipeline to go forward; and

BE FURTHER RESOLVED, By the Board of Supervisors of the County of Montgomery, Virginia that the Board of Supervisors respectfully requests FERC to reconsider its proposed scheduled sponsored public sessions within the Project Area to take comment on the Draft EIS by adding an additional public session to be held in Montgomery County; and

BE IT FURTHER RESOLVED, By the Board of Supervisors of the County of Montgomery, Virginia that the Board of Supervisors hereby directs staff to transmit this Resolution to FERC for inclusion in Docket Number CP 16-10-000.

The vote on the following resolution was as follows:

Gary D. Creed

<u>AYE</u>

M. Todd King Annette S. Perkins

Mary W. Biggs

April N. DeMotts Darrell O. Sheppard

Christopher A. Tuck

Restating Continued Opposition to MVP

LA1-10

We look forward to receiving the Board's comments on the draft EIS

LA1-11

We selected session locations convenient for the greatest number of people who might be interested in the project, spaced according to reasonable driving distances, as well as logistical requirements, including finding suitable and available venues along the proposed pipeline route, and staff constraints. Christiansburg is only 35 miles from Roanoke.

LA2 - Roanoke county

20161011-5308 FERC PDF (Unofficial) 10/11/2016 4:27:46 PM



2140 SHATTUCK AVENUE, STE. 8 BERKELEY, CA 94704-1229 (510) 296-5588 (866) 407-8073 (E-FAX)

October 11, 2016

Via eFiling

Secretary Kimberly D. Bose Federal Energy Regulatory Commission 888 First Street, NE Washington, D.C. 29426-0002

Re: Notice of Availability of the Draft Environmental Impact Statement for the Proposed Mountain Valley Project (CP16-10-000)

Dear Secretary Bose:

LA2-1

Roanoke County, Virginia writes to request that the Commission's Office of Energy Projects Staff (OEP) modify the proposed format of the public meeting scheduled for November 3, 2016 in Roanoke, Virginia regarding the Draft Environmental Impact Statement (DEIS) for the Mountain Valley Project (Project). The County requests that OEP Staff allocate a substantial portion of the proposed five hours to an open meeting, rather than relying exclusively on private sessions with a stenographer. The public meetings should facilitate information sharing and discussion so that interested members of the public can increase their understanding of the Project and its potential impacts. The proposed meeting format would frustrate those purposes.

This request is consistent with the one made by Representatives Bob Goodlatte, H. Morgan Griffith, and Robert Hurt that the DEIS for the Project "be discussed in an open, public forum that ... allows free discussion of all facets of the project." The County agrees with the Representatives that a format that includes an open meeting "is the fairest method by which FERC can ensure full and transparent comments from the public about the project."

LA2-1

we anticipated considerable interest from concerned citizens, the format for the sessions (including the 3-minute time limit) to take comments on our draft EIS was designed to receive the maximum amount of verbal comments, in a convenient way during the timeframe allotted. At these sessions, comments were received on a one-on-one basis with FERC staff and with a stenographer to transcribe comments. Transcripts from the meetings were placed into the docket, which is accessible for public viewing on the FERC's internet web site (at www.ferc.gov) through our eLibrary system, ensuring transparency. In addition, FERC staff was available in the waiting area to answer administrative questions about our environmental review process. This draft EIS comment session format was recently used successfully for several major pipeline projects in other states. While public comment sessions are a valuable tool, they are only one of several ways for interested parties to bring their concerns to the Commission's attention. Stakeholders could also file electronic or written comments on the draft EIS that received the same consideration as oral comments given at public sessions. All comments received during the comment period were addressed by FERC staff in the final EIS.

As discussed in revisions to section 1.4 of the final EIS, because

See "Notice of Availability of the Draft Environmental Impact Statement for the Proposed Mountain Valley Project and Equitrans Expansion Project," eLibrary no. 20160916-3014 (Sept. 16, 2016), p. 6 ("Individual verbal comments will be taken on a one-on-one basis with a stenographer").

Letter from Representatives Bob Goodlatte, H. Morgan Griffith, and Robert Hurt to Chair Norman C. Bay, eLibrary no. 20160909-0033 (Sept. 8, 2016) (Representatives' Letter), see also letter from Senator Mark Warner to Chair Norman C. Bay, eLibrary no. 20160818-0006 (Aug. 12, 2016) ("in-person public meetings allow for an important dialogue between concerned citizens and FERC staff").

Representatives' Letter.

LA2 - Roanoke county

20161011-5308 FERC PDF (Unofficial) 10/11/2016 4:27:46 PM Secretary Bose October 11, 2016 Page 2 Thank you for your consideration of this request. LA2-1 cont'd Respectfully submitted, Richard Roos-Collins Julie Gantenbein WATER AND POWER LAW GROUP PC 2140 Shattuck Ave., Suite 801 Berkeley, CA 94704 rrcollins@waterpowerlaw.com jgantenbein@waterpowerlaw.com Attorneys for ROANOKE COUNTY, VIRGINIA

LA3 - Franklin County



October 19, 2016

Kimberly D. Bose, Secretary Federal Energy Regulatory Commission 888 First St. NE., Room 1A Washington, D.C. 20426

RE: Docket No. CP16-10-000 Mountain Valley Pipeline, LLC

Dear Secretary Bose:

LA3-1

Franklin County has received notification of FERC's intent to hold a public input session on November 2, 2016 at Franklin County High School. On October 14, 2016, Franklin County received notice through the Federal Energy Regulatory Commission (FERC) e-library website that Mountain Valley Pipeline (MVP) filed supplemental materials entitled "October 2016 Proposed Route under CP16-10". This supplemental filing consists of 162 files and hundreds of pages of new information concerning the project including changes to the previously submitted route.

Franklin County citizens have requested that the Board of Supervisors contact FERC and request that the advertised public input sessions scheduled for November be delayed to allow additional time for interested parties to review the large volume of new information prior to these meetings.

At their meeting on October 18, 2016, the Franklin County Board of Supervisors directed me to send official correspondence to FERC on their behalf, and on behalf of the citizens of Franklin County, Virginia, requesting that the scheduled public input session scheduled for November 2, 2016 at Franklin County High School be rescheduled to a later date to allow additional time for review of the supplemental information submitted by MVP on October 14, 2016.

Thank you for your consideration of this request.

Sincerely

W. Brent Robertson County Administrator W. Brent Robertson COUNTY ADMINISTRATOR 1255 FRANKLIN STREET, SUITE 112 ROCKY MOUNT, VIRGINIA 24151 (540) 483-3030 brent.robertson@franklincountyva.gov www.franklincountyva.gov LA3-1

The request to reschedule the public session held on November 2, 2016 at Franklin County High School in Rocky Mount, Virginia to take comments on the draft EIS is denied. The draft EIS addressed the vast majority of environmental impacts that could occur if the project is authorized and constructed. The supplemental filings by Mountain Valley in October 2016 mostly concerned minor route variations to address landowner concerns and alternatives recommended in the draft EIS. While public comment sessions are a valuable tool, they were only one of several ways for interested parties to bring their concerns to the Commission's attention. Stakeholders could also file electronic or written comments on the draft EIS that received the same consideration as oral comments given at public sessions. The citizens of Franklin County had until December 22, 2016 to provide the FERC with their comments on the draft EIS and the supplemental filings by Mountain Valley. All comments received during the comment period were addressed by FERC staff in the final EIS.

LA4 - County of Giles Board of Supervisors

Jeffery Morris Central District Supervisor

Larry "Jay" Williams Eastern District Supervisor

Gary Eaton

This comment has been submitted twice by the Count of Giles Board of Supervisors. See eLibrary 20161114-0042.

County of Giles



Paul "Chappy" Baker

Richard McCoy

Board of Supervisors

315 NORTH MAIN STREET PEARISBURG, VIRGINIA 24134

RESOLUTION OF THE BOARD OF SUPERVISORS OF GILES COUNTY, VIRGINIA

WHEREAS, Mountain Valley Pipeline, LLC, (MVP) proposes to construct and operate a three hundred one (301) mile long, forty-two (42) inch diameter natural gas pipeline and associated facilities between Wetzel, West Virginia and Pittsylvania County, Virginia, traversing approximately Twenty (20) miles through Giles County; and

LA4-1

WHEREAS, the Bureau of Land Management (BLM) in the US Department of the Interior, has requested comments on the issuance of a Right-of Way (ROW) Grant that would permit the pipeline to be constructed on Federal lands managed by the United States Forest Service (USFS) and the United States Army Corps of Engineers (USACE), crossing the Jefferson National Forest on Peters Mountain immediately adjacent to the Peters Mountain Wilderness area and bisecting the Appalachian National Scenic Trail (ANST).

WHEREAS, the BLM's purpose and need for the proposed amendments are a ROW application grant submitted by MVP on April 5, 2016, to cross federal lands under the jurisdiction of the USFS and the USACE. Before issuing the ROW Grant, the BLM must receive written concurrence from each agency, as well as any specific stipulations applicable to "lands, facilities, waterbodies, and easements for inclusion in the ROW Grant."

WHEREAS, the "USFS's purpose and need for the proposed action is to evaluate the following amendments to the [Land and Resource Management Plan (LRMP)] for the Jefferson National Forest and to consider issuing a concurrence to the BLM for the right-of-way grant."²

Proposed Amendment 1—The LRMP would be amended to reallocate 186 acres to the Management Prescription 5C—Designated Utility Corridors from these Rxs: 4J—Urban/Suburban Interface (56 acres); 6C—Old Growth Forest Communities-Disturbance Associated (19 ac); and 8A1—Mix of Successional Habitats in Forested Landscapes (111 acres). Rx 5C—Designated Utility Corridors contain special uses which serve a public benefit by providing a reliable supply of electricity, natural gas, or water essential to local, regional, and national economies. The new Rx 5C land allocation would be 500 feet wide (250 feet wide on each side of the pipeline), with two exceptions: (1) The area where the pipeline crosses Rx 4A—ANST Corridor would remain in Rx 4A; and (2) the new 5C area would not cross into Peters

Telephone: (540) 921-2525

Fax: (540) 921-1329

LA4-1 The comment is reiteration of draft EIS language.

¹ "Notice of Availability of the Mountain Valley Pipeline Project and Equitrans Expansion Project Draft Environmental Impact Statement and the USFS Draft Associated Land and Resource Management Plan Amendments," 81 Fed. Reg. 71,041 (Oct. 14, 2016).

² Id. t 71,042.

LA4 - County of Giles Board of Supervisors

LA4-1 cont'd Mountain Wilderness so the Rx 5C area would be less than 500 feet wide along the boundary of the Wilderness.

Proposed Amendment 2 – The LRMP would be amended to allow construction of the MVP pipeline to exceed restrictions on soil conditions and riparian corridor conditions as described in LRMP standards FW-5, FW-9, FW-13, FW-14 and 11-017, subject to MVP's implementation of unspecified mitigation measures agreed upon by the USFS as needed.

Proposed Amendment 3 - The LRMP would be amended to allow the removal of old growth trees within the construction corridor of the MVP pipeline (reference LRMP Standard FW-77).

Proposed Amendment 4 – The LRMP would be amended to allow the MVP pipeline to cross the ANST on Peters Mountain. The Scenic Integrity Objective (SIO) for the Rx 4A area and the ANST would be changed from High to Moderate. This amendment would not require the SIO of Moderate to be achieved until five to ten years after project (reference LRMP Standards 4A-021 and 4A-028).³

LA4-2

WHEREAS, Proposed Amendment 1 would allow a 500 foot utility corridor through the forest, allowing for multiple disruptions of steep slopes for each new pipeline, and creating a visual scar through the forest, as well as causing erosion and sedimentation impacts on the mountain slopes within the forest and on adjacent private property.

LA4-3

WHEREAS, Proposed Amendment 2 would allow construction to exceed restrictions on soil conditions and riparian corridors. Presently, USFS Standard FW-5 for construction requires that "on all soils dedicated to growing vegetation, the organic layers, topsoil, and root mat be left in place over at least 85% of the activity area and revegetation accomplished in 5 years." Standard FW-9 requires that "heavy equipment is operated so that soil indentations, ruts, or furrows are aligned on the contour and the slope of such indentations is 5% or less." Standard 11-017 allows for tree removal from the riparian corridor only to enhance the recovery of diversity of vegetation native to the site, or to rehabilitate natural and human caused disturbances, or to provide habitat improvements for aquatic or riparian species. Eliminating or easing these restrictions would contribute to significant adverse impacts on forested lands.⁴

LA4-4

WHEREAS, Proposed Amendment 3 would allow the removal of old growth forest, resulting in a

LA4-2

As stated in section 2.0 of the EIS, the MVP would consist of a 125-foot construction nominal right-of-way and a 50-foot-wide permanent right-of-way. In the draft EIS, the FS had proposed a 500-foot-wide right-of-way to reallocate to Rx 5C-Designated Utility Corridors for potential future collocation opportunities. In the final EIS, the FS no longer proposes to reallocate any lands to the Rx 5C-Designated Utility Corridor. There would not be a 500-foot wide corridor identified for future collocation opportunities. See response to comment FA8-1.

LA4-3

See response to comment FA10-1 regarding Amendment 2.

LA4-4

See response to comment FA10-1 regarding Amendment 3.

Id.
 Federal Energy Regulatory Commission, "Mountain Valley Project and Equitrans Expansion Project Draft Environmental Impact Statement" (Sept. 2016), p. 5-1

LA4 – County of Giles Board of Supervisors

LA4-4 cont'd	permanent im	pact to foreste	d lands.					
LA4-5	Mountain. Pr to locate new would change	esently the LRM public utilities a the SIO for this	1P requires all m and rights-of-wa	nanagement acti ny in areas when no Moderate, a	ivities to meet o e impacts alread	ne ANST on Peter'r exceed a SIO of ly exist. This ame 10 years after pro	High and ndment	
LA4-6	Board of Supe establish a 50 removal of old the ANST on F BE IT FURTHEI Supervisors he inclusion in Do	ervisors hereby s O' utility corrido d growth forest, Peters Mountain R RESOLVED, By ereby directs sta ocket Number C	strongly oppose or, to exceed res and to reduce to h. The Board of St aff to transmit to P 16-10-000.	es the proposed trictions on soil the scenic integr upervisors of the his Resolution to	amendments to and riparian cor ity objective for County of Giles Federal Energy	y of Giles, Virginia the USFS's LRMP ridors, to permit the proposed cro , Virginia, that the Regulatory Comi	to the ossing of e Board of mission for	
	7 2016.	voting for	voting against	abstain	absent			
	McCoy Eaton Baker Morris Williams		D. McKlarney, Ch	=	aosent			
	•		€ €					

LA4-5

LA4-6

See response to comment FA10-1 regarding Amendment 4.

The opposition to the proposed FS LRMP amendments by the Giles County Board of Supervisors is noted.

LA5 - Craig County Board of Supervisors

20161108-5111 FERC PDF (Unofficial) 11/8/2016 3:18:04 PM This comment has been submitted twice by the County of Craig. See eLibrary (20161114-0042) CRAIG COUNTY BOARD OF SUPERVISORS, NEW CASTLE, VA. MARTHA MURPHY, CHAIR JESSE SPENCE, VICE CHAIR SIMMONSVILLE DISTRICT NEW CASTLE DISTRICT RUSTY ZIMMERMAN, MEMBER CARL BAILEY, MEMBER CRAIG CITY DISTRICT POTTS MOUNTAIN DISTRICT B CLAYTON CASEY MCKENZIE, MEMBER "CLAY" GOODMAN III CRAIG CREEK DISTRICT COUNTY ADMINISTRATOR COUNTY OF CRAIG P.O. Box 308 New Castle, Virginia 24127 540-864-5010 Phone 540-864-5590 Fax R16-76 RESOLUTION REQUESTING USFS ASSISTANCE WITH MOUNTAIN VALLEY PIPELINE PROJECT | WHEREAS Mountain Valley Pipeline LLC (MVP) has submitted obviously incomplete, inaccurate, and unprofessional environmental analyses to support their application for their proposed project, which fail to meet LA5-1 reasonable and expected criteria for best available science; and WHEREAS the Federal Energy Regulatory Commission (FERC) has failed to demand complete and accurate analyses from MVP that meet reasonable and expected scientific criteria, and has themselves failed to fully analyze alternative routes as stipulated by law; and WHEREAS the FERC has failed to perform an unbiased evaluation of MVP's application materials, and has ignored or summarily dismissed stakeholder comments; and WHEREAS the FERC has failed to even wait until all of the application materials have been submitted and evaluated (including the final routing for the project) before announcing in a Draft Environmental Impact LA5-2 Statement (DEIS) that they conclude that the proposed project "would result in limited adverse environmental impacts," and that "the majority of these impacts would be reduced to less-than-significant levels;" and WHEREAS the proposed Project-Specific Amendments to the Land and Resource LA5-3 Management Plan for the Jefferson National Forest would violate the duty

LA5-1	We disagree with the statements regarding the draft EIS. The draft EIS was written by a team of professional scientists, over a two-year period, using the best available data. The draft EIS was accurate. It offered an objective evaluation of the proposed projects impacts on environmental resources. See the response to comment FA11-2. Section 1.4 of the EIS highlights input from stakeholders.
1450	See the response to comment LA3-1 regarding Mountain

The opposition to the proposed FS LRMP amendments and

additional comments by the Craig County Board of Supervisors

Valley's October 2016 filings.

are noted.

LA5-2

LA5-3

LA5 - County of Giles Board of Supervisors

20161108-5111 FERC PDF (Unofficial) 11/8/2016 3:18:04 PM

LA5-3 cont'd of the US Forest Service to conserve and protect biotic, ecologic, and geologic integrity of public resources of the Jefferson National Forest, and degrade a multitude of ecosystems and ecosystem services on which people in the region rely for their health and well-being; and

WHEREAS the proposed Plan-Level Amendment to the Land and Resource Management Plan would create a 500-foot-wide Rx 50-Designated Utility Corridor that will further degrade the integrity of biotic, ecologic, and geologic resources of the Jefferson National Forest, will severely infringe on the property rights of private landowners adjacent to the National Forest, and will destroy critical social and physical characteristics of human communities in the region; and

WHEREAS THE Forest Service has many issues to address in the coming weeks for the FERC Draft DEIS for the MVP Pipeline Project, it is respectfully requested that if any public hearings are required by the Forest Service to complete their comments to the DEIS that a public hearing be conducted in Craig County:

THERFORE BE IT RESOLVED that, based on the serious shortcomings of the Draft Environmental Impact Statement for the Mountain Valley Pipeline Project and the potentially severe local and regional impacts of both the Mountain Valley Pipeline project and the proposed amendments to the Land and Resource Management Plan for the Jefferson National Forest, we respectfully and sincerely request that the US Forest Service, and in particular Jefferson National Forest Supervisor Joby Timm,

- Reject the proposed amendments to the Land and Resource Management Plan for the Jefferson National Forest.
- Decline to concur with any decision by the Bureau of Land Management to issue a Right-of-Way Grant to the Mountain Valley Pipeline for crossing the Jefferson National Forest.
- Protest the Federal Energy Regulatory Commission's efforts to use the sorely inadequate Draft Environmental Impact Statement to fast-track their approval of the Mountain Valley Pipeline project.
- Suggest strongly that the Federal Energy Regulatory Commission should withdraw the current Draft Environmental Impact Statement for said project as incomplete, inadequate, biased, and a violation of the public's trust in a government agency.

The Board of Supervisors of Craig County, in a regular meeting on 3rd day of November, 2016 adopted this Resolution.

LA6 - Board of Supervisors of Montgomery County

20161122-5122 FERC PDF (Unofficial) 11/22/2016 12:19:55 PM

AT A REGULAR MEETING OF THE BOARD OF SUPERVISORS OF THE COUNTY OF MONTGOMERY, VIRGINIA HELD ON THE 21st DAY OF NOVEMBER, 2016 AT 6:00 P.M. IN THE BOARD CHAMBERS, MONTGOMERY COUNTY GOVERNMENT CENTER, 755 ROANOKE STREET, CHRISTIANSBURG, VIRGINIA:

R-FY-17-58

RESOLUTION SUPPORTING THE VIRGINIA DEPARTMENT OF CONSERVATION AND RECREATION (VDCR) PROPOSED MODIFICATION TO THE MVP PIPELINE CORRIDOR TO REDUCE IMPACTS TO SLUSSERS CHAPEL CONSERVATION SITE AND REQUEST OF THE UNITED STATES FOREST SERVICE TO LIMIT ANY RIGHT OF WAY GRANT THROUGH THE NATIONAL FOREST TO FIFTY FEET

On a motion by Mary W. Biggs, seconded by April N. DeMotts and carried unanimously,

LA6-1

WHEREAS, Mountain Valley Pipeline, LLC, ("Mountain Valley Pipeline") proposes to construct and operate a three hundred one (301) mile long, forty-two (42) inch diameter natural gas pipeline and associated facilities between Wetzel, West Virginia and Pittsylvania County, Virginia, traversing approximately nineteen (19) miles through Montgomery County; and

WHEREAS, The Virginia Department of Conservation and Recreation (VDCR) has proposed a modification to both the proposed corridor (MVP-REV4) and the Mount Tabor Alternative in a submittal dated September 9, 2016. "As proposed, both the proposed corridor and the Mount Tabor Alternative cross the center of the Slussers Chapel Conservation Site, including several tributaries to the sinking stream that enters Slussers Chapel Cave and/or Mill Creek, which sinks into the system as well. These tributaries are first and second order streams that are extremely flood prone, lying along the lower, southeastern slopes of Brush Mountain. Such slope areas will be difficult to revegetate and will be subject to high erosion both during and subsequent to construction."

WHEREAS, The VDCR determined that the area previously thought to be a Wilderness Area, was confined to the north slope of the National Forest and not the south slope, they "recommend avoidance of the Slussers Chapel Conservation Site. Routing the pipeline north along or near these topographic divides could avoid or minimize the disturbance of channels, and by removing the pipeline from areas of concentrated water flow significantly reduce the potential for erosion and sedimentation to affect the underground streams and caves of the Slussers Chapel Conservation Site. This, or a similar modification could greatly reduce the potential impact to the Slussers Chapel Conservation Site, cave and karst hydrology and associated lands in conservation management."2

Support VDCR Proposed Modification to the MVP Pipeline Corridor Page 1 of 2 LA6-1

Alternative routes that would avoid or reduce impacts on the Slussers Chapel Conservation Site are analyzed in section 3 of the final EIS.

¹ Submittal # 20160909-5315 (31679600); VDCR p. 1

² Ibid.

LA6 - Board of Supervisors of Montgomery County

20161122-5122 FERC PDF (Unofficial) 11/22/2016 12:19:55 PM NOW, THEREFORE, BE IT RESOLVED, By the Board of Supervisors of the County of LA6-1 Montgomery, Virginia, that should the United States Forest Service provide written concurrence cont'd to the BLM in accordance with Title 43 Code of Federal Regulations (CR) Part 2882.3(i), and a ROW Grant is issued, then: i. the 500-foot ROW in the "new Rx 5C land allocation," should be limited to 50 feet, and the USFS Land Resource Management Plan (LRMP) prescription should also be limited to 50 feet, which would discourage future collocation opportunities for utility corridors, and ii. the modification as discussed by the VDCR in their letter to FERC, dated September 9, 2016, to minimize negative impacts to the Slussers Chapel Conservation Site should be adopted. -BE IT FURTHER RESOLVED, By the Board of Supervisors of the County of Montgomery, Virginia, that the Board of Supervisors hereby directs staff to transmit this Resolution to FERC for inclusion in Docket Number CP 16-10-000. The vote on the foregoing resolution was as follows: AYE NAY Annette S. Perkins None Gary D. Creed M. Todd King Mary W. Biggs April N. DeMotts Darrell O. Sheppard Christopher A. Tuck Support VDCR Proposed Modification to the MVP Pipeline Corridor

Local	Comments

LA7 - County of Giles Board of Directors

County of Giles Jeffery Morris Central District Supe Paul "Chappy" Baker Richard McCoy Larry "Jay" Williams Gary Eaton Board of Supervisors 315 NORTH MAIN STREET PEARISBURG, VIRGINIA 24134 December 9, 2016 **US Forest Service** Supervisor Joby Timm 5162 Valleypoint Parkway Roanoke, VA 24019 Mr. Timm, The Giles County Board of Supervisors respectfully asks that if the requested 125' right of way is granted for the proposed Mountain Valley Pipeline that it be issued with the condition that the 75' temporary LA7-1 construction component of this be reforested. Giles County is blessed with abundant natural beauty and our tourism economy makes up a large part of the industry in our county. If this project must happen, we feel that the reforestation of the portion of this proposed project that would allow it will help to minimize the impact to our viewshed. Thank you for your consideration of this request, Chris McKlarney County Administrator Telephone: (540) 921-2525 Fax: (540) 921-1329

LA7-1

Mountain Valley would follow the Restoration Plan (POD, appendix H) and the FERC Plan. The FS has worked with Mountain Valley to identify seed mixes appropriate for this area and revegetation procedures and mitigation measures (such as requesting Mountain Valley reduce the permanent operational right-of-way that is converted to herbaceous cover from 50 feet wide to 10 feet wide for its length on the Jefferson National Forest). These measures would significantly reduce the visibility of the pipeline. The FS has requested Mountain Valley plant and maintain FS approved shrubs small trees and shallow rooted trees along a slightly undulating line in order to break up the straight edge and offer a variety of plant heights to reduce a hard shadow line within the Jefferson National Forest. Reducing the herbaceous right-of-way width and allowing more of a vegetative transition within the operational corridor (i.e., grasses over the pipeline then shrubs between the grasses and treeline) would help mitigate the effects of the change to the scenic character of the area.

LA8 - Town of Blacksburg

20161212-5033 FERC PDF (Unofficial) 12/10/2016 6:52:31 PM



RESOLUTION 11-E-16

A RESOLUTION EXPRESSING THE TOWN OF BLACKSBURG'S OPPOSITION TO PROPOSED AMENDMENTS TO THE UNITED STATES FOREST SERVICE LAND RESOURCE MANAGEMENT PLAN

LA8-1

WHEREAS, Mountain Valley Pipeline, LLC, ("Mountain Valley Pipeline") proposes to construct and operate a three hundred one (301) mile long, forty-two (42) inch diameter natural gas pipeline and associated facilities between Wetzel, West Virginia and Pittsylvania County, Virginia, traversing approximately nineteen (19) miles through Montgomery County;

WHEREAS, the Bureau of Land Management (BLM) in the US Department of the Interior has requested comments on the issuance of a Right-of Way (ROW) Grant that would permit the pipeline to be constructed on Federal lands managed by the United States Forest Service (USFS) and the United States Army Corps of Engineers (USACE), specifically crossing the Jefferson National Forest on Brush Mountain in Montgomery County, Virginia, the headwaters to Mill Creek and Slussers Chapel Cave, and bisecting the state designated Slussers Chapel Conservation Site;

WHEREAS, the BLM's purpose and need for the proposed amendments are a ROW application grant submitted by Mountain Valley Pipeline on April 5, 2016, to cross federal lands under the jurisdiction of the USFS and the USACE. Before issuing the ROW Grant, the BLM must receive written concurrence from both agencies, or any specific stipulations applicable to "their lands, facilities, waterbodies, and easements for inclusion in the ROW Grant."

WHEREAS, the purpose and need for the amendments to the USFS Land Resource Management Plan (LRMP) would be a "plan-level amendment that would change future management direction for the lands reallocated to a new management prescription (Rx) and is required by LRMP Standard FW-248;"2 and those amendments are as follows:

Proposed Amendment 1 - The LRMP would be amended to reallocate 186 acres to the Management Prescription 5C—Designated Utility Corridors from these Rxs: 4J-Urban/Suburban Interface (56 acres); 6C-Old Growth Forest Communities-Disturbance Associated (19 ac); and 8A1-Mix of Successional Habitats in Forested Landscapes (111 acres).

² Ibid.

LA8-1 The opposition to the proposed FS LRMP amendments by the Town of Blacksburg is noted. See response to comment FA8-1 regarding Amendment 1. See the response to comment FA10-1 regarding Amendments 2, 3, and 4.

¹ CFR; Notice on September 27, 2016: 81 FR66268, pp. 66268-66271; document # 2016-23237

LA8 - Town of Blacksburg

20161212-5033 FERC PDF (Unofficial) 12/10/2016 6:52:31 PM

LA8-1 cont'd Rx 5C—Designated Utility Corridors contain special uses which serve a public benefit by providing a reliable supply of electricity, natural gas, or water essential to local, regional, and national economies. The new Rx 5C land allocation would be 500 feet wide (250 feet wide on each side of the pipeline), with two exceptions: (1) The area where the pipeline crosses Rx 4A—Appalachian National Scenic Trail Corridor would remain in Rx 4A; and (2) the new 5C area would not cross into Peters Mountain Wilderness so the Rx 5C area would be less than 500 feet wide along the boundary of the Wilderness.

The second type of amendment would be a "project-specific amendment" that would apply only to the construction and operation of this pipeline. The following amendments would grant a temporary waiver to allow the project to proceed. These amendments would not change LRMP requirements for other projects or authorize any other actions.

Proposed Amendment 2 – The LRMP would be amended to allow construction of the MVP pipeline to exceed restrictions on soil conditions and riparian corridor conditions as described in LRMP standards FW-5, FW-9, FW-13, FW-14 and 11-017, provided that mitigation measures or project requirements agreed upon by the Forest Service are implemented as needed.

Proposed Amendment 3 - The LRMP would be amended to allow the removal of old growth trees within the construction corridor of the MVP pipeline. (LRMP Standard FW-77)

Proposed Amendment 4 – The LRMP would be amended to allow the MVP pipeline to cross the Appalachian National Scenic Trail (ANST) on Peters Mountain. The Scenic Integrity Objective (SIO) for the Rx 4A area and the ANST will be changed from High to Moderate. This amendment also requires the SIO of Moderate to be achieved within five to ten years following completion of the project to allow for vegetation growth. (LRMP Standards 4A-021 and 4A-028).³

WHEREAS, Proposed Amendment 1 would allow a 500 foot utility corridor through the forest, allowing multiple disruptions of steep slopes for each new pipeline and make a huge visual scar through the forest, as well as causing severe erosion and sedimentation impacts on the mountain slopes and on private property as it exits;

WHEREAS, Proposed Amendment 2 would allow construction to exceed restrictions on soil conditions and riparian corridors, creating the following specific issues:

Presently the Forest Service requires Standards for construction. Standard FW-5 requires that "on all soils dedicated to growing vegetation, the organic layers, topsoil, and root mat be left in place over at least 85% of the activity area and revegetation accomplished in 5 years." Standard FW-9 requires that "Heavy

2

³ CFR; Notice on September 27, 2016: 81 FR66268, pp. 66268-66271; document # 2016-23237

LA8 - Town of Blacksburg

20161212-5033 FERC PDF (Unofficial) 12/10/2016 6:52:31 PM

LA8-1 cont'd equipment is operated so that soil indentations, ruts, or furrows are aligned on the contour and the slope of such indentations is 5% or less." Standard 11-017 allows for tree removal from the riparian corridor only to enhance the recovery of diversity of vegetation native to the site, or to rehabilitate natural and human caused disturbances, or to provide habitat improvements for aquatic or riparian species. Relaxing these standards would allow National Forest destruction for the benefit of a private for-profit corporation to the detriment of the public and future generations;

WHEREAS, Proposed Amendment 3 would allow the removal of old growth forest, apparently based on the MVP's unilateral decision that:

"For purposes of MVP planning, the following forest types are considered well represented in the current inventory of existing old growth for the Jefferson National Forest...and may be cut through resource management activities." This proposal by MVP indicates that a private for-profit company assumes that their knowledge and interests supersede the plans and recommendations of the professional planners of the Forest Service; and

WHEREAS, Proposed Amendment 4 would amend the Forest Plan to allow the MVP to cross the Appalachian National Scenic Trail (ANST) on Peter's Mountain, and this creates the following concerns:

Presently the Forest plan requires all management activities to meet or exceed a Scenic Index Observation (SIO) of High and to locate new public utilities and rights-of-way in areas where impacts already exist. MVP would amend the Forest Plan to change the SIO for this area from High to Moderate with an additional requirement that would allow the SIO to finally achieve Moderate status in 5-10 years. This would be an unacceptable concession for the ANST, one of our national treasures especially since the Forest Service Plan already requires that new public utilities and Rights-of-way be located where major impacts already exist. MVP Hybrid Alternative 1A does cross the Appalachian Trail at an existing electric line Right-of-Way.

NOW, THEREFORE, BE IT RESOLVED by the Council of the Town of Blacksburg that the Council **strongly opposes** the proposed amendments to the USFS's LRMP to provide a ROW Grant permitting the crossing of federal lands, owned by all Americans, for the purposes of constructing the Mountain Valley Pipeline; and

BE IT FURTHER RESOLVED that the Council hereby expresses its opposition to the proposed Mountain Valley Pipeline Project filed under Docket Number CP16-10-000 with FERC because of the numerous adverse impacts to the land, be it state, federal or privately owned; and

3

LA8 – Town of Blacksburg

20161212-5033 FERC PDF (Unofficial) 12/10/2016 6:52:31 PM BE IT FURTHER RESOLVED that the Council directs staff to transmit this Resolution to FERC for inclusion in Docket Number CP 16-10-000. LA8-1 cont'd

LA9 - Town of Blacksburg

20161212-5057 FERC PDF (Unofficial) 12/10/2016 4:06:34 PM



RESOLUTION 11-C-16

A RESOLUTION EXPRESSING THE TOWN OF BLACKSBURG'S OPPOSITION TO THE PROPOSED MOUNTAIN VALLEY PIPELINE

LA9-1

WHEREAS, Mountain Valley Pipeline, LLC, ("Mountain Valley Pipeline") proposes to construct and operate a three hundred one (301) mile long, forty-two (42) inch diameter natural gas pipeline and associated facilities between Wetzel, West Virginia and Pittsylvania County, Virginia, traversing approximately nineteen (19) miles through Montgomery County;

WHEREAS, the Virginia Department of Conservation and Recreation (DCR) has proposed a modification to both the proposed corridor (MVP-REV4) and the Mount Tabor Alternative in a submittal dated September 9, 2016;

WHEREAS, this proposal provided as follows: "As proposed, both the proposed corridor and the Mount Tabor Alternative cross the center of the Slussers Chapel Conservation Site, including several tributaries to the sinking stream that enters Slussers Chapel Cave and/or Mill Creek, which sinks into the system as well. These tributaries are first and second order streams that are extremely flood prone, lying along the lower, southeastern slopes of Brush Mountain. Such slope areas will be difficult to revegetate and will be subject to high erosion both during and subsequent to construction"; 1

WHEREAS, the DCR determined that the area previously thought to be a Wilderness Area was confined to the north slope of the National Forest and not the south slope;

WHEREAS, the DCR recommended avoiding the Slussers Chapel Conservation Site, noting the following: "Routing the pipeline north along or near these topographic divides could avoid or minimize the disturbance of channels, and by removing the pipeline from areas of concentrated water flow significantly reduce the potential for erosion and sedimentation to affect the underground streams and caves of the Slussers Chapel Conservation Site. This, or a similar modification could greatly reduce the potential impact to the Slussers Chapel Conservation Site, cave and karst hydrology and associated lands in conservation management."²

WHEREAS, this action would also help protect the water resources for county residents who rely on well water as well as the globally rare species in Slussers Chapel Cave system.

LA9-1 Alternative routes that would avoid or reduce impacts on the Slussers Chapel Conservation Site are analyzed in section 3 of the final EIS.

See the response to comment FA8-1 regarding the 500-foot-wide utility corridor in the Jefferson National Forest.

¹ Submittal # 20160909-5315 (31679600); VDCR p. 1

² Ibid.

LA9 - Town of Blacksburg

20161212-5057 FERC PDF (Unofficial) 12/10/2016 4:06:34 PM

LA9-1 cont'd

NOW, THEREFORE, BE IT RESOLVED by the Council of the Town of Blacksburg, that the Council hereby reaffirms its earlier resolution on this subject, Resolution 12-D-14, which called on the appropriate agencies "to deny the request to build the Mount Valley Pipeline," and makes the following additional requests:

- a. the 500-foot ROW in the "new Rx 5C land allocation," should be limited to 50 feet, and the USFS Land Resource Management Plan (LRMP) prescription should also be limited to 50 feet, which would discourage future co-location opportunities for utility corridors; and
- b. the modification as discussed by the DCR in its letter to FERC, dated September 9, 2016, to minimize negative impacts to the Slussers Chapel Conservation Site should be adopted.

BE IT FURTHER RESOLVED that the Council hereby directs staff to transmit this Resolution to FERC for inclusion in Docket Number CP 16-10-000.

Date of Adoption: Mountle 8, 20/6

LA10 - Craig County Board of Supervisors

20161219-5327 FERC PDF (Unofficial) 12/19/2016 3:29:50 PM

MARTHA MURPHY, CHAIR SIMMONSVILLE DISTRICT

RUSTY ZIMMERMAN, MEMBER CRAIG CITY DISTRICT

CASEY MCKENZIE, MEMBER CRAIG CREEK DISTRICT



COUNTY OF CRAIG P.O. Box 308 New Castle, Virginia 24127 540-864-5010 Phone 540-864-5590 Fax JESSE SPENCE, VICE CHAIR NEW CASTLE DISTRICT

CARL BAILEY, MEMBER
POTTS MOUNTAIN DISTRICT

B CLAYTON "CLAY" GOODMAN III COUNTY ADMINISTRATOR

R16-83

RESOLUTION OF THE BOARD OF SUPERVISORS OF THE COUNTY OF CRAIG, VIRGINIA PROVIDING COMMENT REGARDING THE FERC DRAFT ENVIRONMENTAL IMPACT STATEMENT (DEIS) REGARDING THE MOUNTAIN VALLEY PIPELINE PROJECT

10-

WHEREAS, the proposed Mountain Valley Pipeline (MVP) project is a natural gas pipeline system that spans approximately 300 miles from north-western West Virginia to southern Virginia – and, as an interstate pipeline, must be regulated and permitted by the Federal Energy Regulatory Commission (FERC). The MVP project, if permitted, would be constructed and owned by Mountain Valley Pipeline, LLC,. The MVP project would impact six Virginia Counties, including Craig County and;

WHEREAS, the Craig County Board of Supervisors (CCBoS) has repeatedly questioned the transparency, and accuracy of the process conducted by FERC for the MVP DEIS and the MVP permit application in general, and:

WHEREAS, a project with the complexity and scope of construction work to install necessary proposed construction elements will have significant impact on the environment and restriction on many types of activities near the proposed route, and:

WHEREAS, many miles of the proposed MVP project would traverse highly erodible soils with very steep slopes in Craig County and the surrounding region, and sedimentation caused by accelerated erosion from lands disturbed during construction and operation of such a project will be a significant contributor to pollution of the surface waters of Virginia and the United States; and

WHEREAS, the required amount of land-disturbance associated with the MVP excavation is significantly larger than the total area of all land disturbing activities in a typical year for Craig County and has the potential to cause severe erosion in the County's steep mountainous terrain; and

WHEREAS, the citizens of Craig County rely on untreated groundwater from wells or springs for 100% of their domestic water supplies; and

1

LA10-1 See the response to comment LA2-1 regarding the draft EIS comment sessions. See the response to comments LA5-1, FA11-2, and IND196-5 regarding preparation of the EIS. Alternatives are discussed in section 3 of the EIS.

LA10 - Craig County Board of Supervisors

20161219-5327 FERC PDF (Unofficial) 12/19/2016 3:29:50 PM

LA 10-1 cont'd

WHEREAS, due to its karst topography, sinkholes and underground channels capable of carrying sediment and other pollutants are widespread in some portions of the County where the pipeline's construction has been proposed to occur; and

WHEREAS, even with careful engineering and construction oversight, erosion and sediment from the construction of the proposed Mountain Valley Pipeline is likely to have severe negative consequences for the County's natural waterways as well as its domestic, agricultural, and business water supplies; and

WHEREAS, neither MVP nor the FERC has offered any credible proof that planned erosion-control measures for MVP construction have EVER successfully prevented erosion problems and sedimentation damage to waterways in such steep terrain; and

WHEREAS, the Virginia Department of Environmental Quality (DEQ), is charged with protecting our state's water quality, to diligently oversee MVP permitting and construction to prevent degradation of our public resources and due to limited resources may be challenged to successfully inspect and monitor MVP's very large scope project; and

WHEREAS, the outdoor beauty and unspoiled nature of our mountain streams and rivers is integral to the County's and the region's ability to attract tourism to the Virginia's Mountain Region, and

WHEREAS, the United States Forest Service (USFS) has proposed many amendments to the Land and Resource Management Plan (LRMP) for the Jefferson National Forest (JNF) to exempt MVP construction from widely accepted construction standards designed to protect environmental quality in the JNF and surrounding private lands; and

WHEREAS, USFS has also proposed reclassification of some JNF lands to create a 500-foot-wide Designated Utility Corridor, which would further degrade environmental quality of our area and environmental services on which our Citizens rely, and would make the JNF a logical target for even further utility-project development that will severely degrade the quality of life in our county and the surrounding region; and

WHEREAS, the Appalachian Trail Conservancy strongly opposes the construction of the MVP Pipeline project and urge their members, the Appalachian Trail hiking community, outdoor lovers and the citizens of Virginia and West Virginia to support the Conservancy's opposition;

NOW THEREFORE, BE IT RESOLVED, the Craig County Board of Supervisors does hereby provide the following comments regarding the MVP DEIS for Project CP-16-10-000.

Comment 1 - Process

The entire process for review and comment on the MVP proposal has been a disappointment designed to meet the letter of the law regarding public participation without offering the public any significant chance to have their opinions truly considered. FERC has taken every step possible to devalue public notification, information, and comment. Before the DEIS was released, FERC conducted public hearings which were scheduled and held in very small facilities in only a few scattered and sometimes remote locations to discourage citizen involvement. Comment periods were unreasonably limited and the FERC staff threatened throughout one public hearing to stop the hearing. At the recent FERC DEIS "comment meeting" in Roanoke, Virginia, citizens wishing to provide comment were required to meet individually with stenographers in secluded spaces overseen

2

LA10 - Craig County Board of Supervisors

20161219-5327 FERC PDF (Unofficial) 12/19/2016 3:29:50 PM

LA 10-1 cont'd

by FERC representatives. The closed format public comment session did not provide joint, open, and free exchange of comments before the public.

The DEIS Findings and Conclusions Regarding Certain Impacts of the Proposed Project are not based on substantial evidence in the Record. FERC has declared that there will be no significant impacts BEFORE the route for the pipeline is even finalized, much less before all of the required surveys and studies are complete. This action has completely destroyed any public faith that this process is impartial, and that the results have not been predetermined before the process even plays out.

The DEIS fails to properly study the Applicant's submittals. FERC has provided virtually no meaningful analysis of the materials submitted by the applicant, they have simply repackaged the submission as their own DEIS. They have accepted at face value almost all "statements of fact" made by the applicant, most of which are supported by no credible scientific evidence. FERC's "assessment" of the applicant's submittals, and the issuance of the FERC DEIS based on these baseless and unsupported submissions, amounts to nothing more than a rubber stamp for FERC to facilitate the rapid approval of the application while trying to create an aura of "official review."

The FERC DEIS does not rise to the level of "reason or basis" for FERC's findings. Any substantial and credible evidence is lacking throughout the DEIS, which does not comply with the Natural Gas Act section 19(b).

The DEIS does not adequately consider alternative routes or alternative mitigation measures that would better mitigate or avoid the environmental impacts of the Projects.

NEPA states that when an agency is preparing an EIS, it must include evaluation of alternative routes and mitigation measures (not already included in the proposed action or alternatives) among the alternatives compared in the EIS. Each EIS must contain a section analyzing the environmental consequences of the proposed action and its alternatives, including means to mitigate the environmental impacts of the project.

The CCBoS is requesting that the DEIS follow the United States Administrative Procurement Act, Code § Section 706. – Scope of review

To the extent necessary to decision and when presented, the reviewing court shall decide all relevant questions of law, interpret constitutional and statutory provisions, and determine the meaning or applicability of the terms of an agency action. The reviewing court shall –

- (1) compel agency action unlawfully withheld or unreasonably delayed; and
- (2) hold unlawful and set aside agency action, findings, and conclusions found to be -
- (A) arbitrary, capricious, an abuse of discretion, or otherwise not in accordance with law;

The CCBoS also requests a revised DEIS pursuant to 40 C.F.R. section 1502.9(a) which provides:

(a) <u>Draft environmental impact statements shall be prepared in accordance with the scope decided upon in the scoping process. The lead agency shall work with the cooperating agencies and shall obtain comments as required in part 1503 of this chapter. The draft statement must fulfill and satisfy to the fullest extent possible the requirements established for</u>

3

LA10 - Craig County Board of Supervisors

20161219-5327 FERC PDF (Unofficial) 12/19/2016 3:29:50 PM

LA 10-1 cont'd final statements in section 102(2)(C) of the Act. If a draft statement is so inadequate as to preclude meaningful analysis, the agency shall prepare and circulate a revised draft of the appropriate portion. The agency shall make every effort to disclose and discuss at appropriate points in the draft statement all major points of view on the environmental impacts of the alternatives including the proposed action.

LA 10-2

Comment 2 - A Comprehensive, Indexed Project Application is Needed

Craig County is on record asking FERC to instruct MVP to produce a comprehensive amended MVP EIS application to no avail or response. MVP's responses and filings are disjointed and blatantly dismissive of any questions or changes to their filings. MVP's attorney has continued to file documents updating and adding to the DEIS. Whereas these documents are reported by FERC, MVP's continued data updates are difficult to review and comprehend by the general public.

The original application has been amended and revised so many times that it is impossible for a concerned citizen to understand the interactions between all of the scattered and inconsistent parts of the application. Many parts are unlabeled or mislabeled. FERC has done a major disservice to the public by allowing this situation to develop, and again this makes the public suspect that FERC feels that they have no obligation to keep the public sufficiently and clearly informed.

LA 10-3

Comment 3 - Water Quality Issues Remain Unanswered

As this project has developed, the County has repeatedly voiced its concerns regarding inadequate consideration of water quality protection. The FERC DEIS claims that the only significant environmental impact will be to forests. This is a contention that illustrates the total inadequacy of the DEIS document that was prepared by the FERC. One of our County's (and the region's) main concern is permitting any construction in steep mountain terrain which will result in significant erosion and then sedimentation to local waterways.

Craig County is a rural County with an estimated population of 5,200 citizens. It consists of 330 square miles. All County citizens rely on surface waters or groundwater as their sole source of potable and non-potable water. The County is at the headwaters of two major river tributaries – the New River and the James Rivers. Negative impacts to these headwaters will not only impact Craig County, but impact these two major river tributaries.

An independent hydrology analysis has shown that MVP construction on steep slopes will result in many tons of sediment finding their way into local streams and then into hydroelectric and flood-control structures downstream, thereby damaging their function. Some of this sediment will even find its way out to the Chesapeake Bay, a nationally treasured and protected resource. In clear violation of NEPA requirements, FERC not only fails to evaluate these effects, but it egregiously fails to even acknowledge their existence.

MVP has proposed to monitor the quality of private water supplies within 150 feet of the construction workspace, and 500-feet in karst areas, with the supposed intention of mitigating any construction-related damage noted. In truth, FERC has allowed landowners to go completely unprotected on this issue, as it will be up to MVP to both determine if they caused the damage and, if so, what is an 'acceptable settlement." What would constitute acceptable "repair or replacement" of a landowner's damaged water supply? Drilling a well is not necessarily a suitable replacement for what had been a reliable spring and will entail landowner operational costs in perpetuity. In karst areas, damage could bertainly be evident at distances much larger than 500-feet. And landowners elsewhere have been

4

LA10-2 The final EIS reorganized and summarized data provided by Mountain Valley in supplemental filings.

LA10-3 See the response to comment IND70-1 regarding erosion.

Drinking water resources are discussed in section 4.3 of the EIS.

LA10 - Craig County Board of Supervisors

20161219-5327 FERC PDF (Unofficial) 12/19/2016 3:29:50 PM

10-3

Idenied damages when they cannot "prove" that an energy project undeniably caused such damage. IFERC's "protection" of landowners' critical water supplies are totally inadequate, and by this cont'd document we file our strongest objections to FERC allowing this danger to landowners to remain unresolved.

LA

Comment 4 - Jefferson Forest as an Economic Asset to Craig County

Craig County has repeatedly filed comments regarding potential MVP impacts to the Jefferson National Forest (JNF), which is a highly critical piece of economic infrastructure for our County, Both letters clearly show the County's concerns for the JNF. The USFS owns approximately 54% of all acres in Craig County. The County relies heavily on Ecotourism and the JNF as our economic development opportunities. The pristine JNF is the most critical piece of our economic infrastructure. Any negative impacts to the JNF in Craig County or the surrounding region can and do seriously impact the County's Ecotourism efforts.

In its 2013 Comprehensive Plan, the Craig County Board of Supervisors determined that Ecotourism possessed "significant economic development potential for the County." Therefore, environmentallysound tourism is a priority area for near-term and long-term economic growth for the County. It fits directly into the current ecological and cultural strengths of the County, and it provides a tangible path for sustainable future economic enhancement. Marketing efforts have been launched to highlight Craig's ecotourism potential, and the County is building brand-awareness as a regional ecotourism

The MVP project threatens to damage the County's current and future ecotourism efforts. Craig's investments in this area are both local (in the County) and as part of larger regional branding efforts Jobs in the County and visitors to the County are of obvious importance; of equal importance are regional jobs that offer employment for our County residents, as there are few job opportunities within Craig County. FERC was specifically asked to evaluate the following:

Specific Evaluation Requests

- The adverse impact of the MVP project on future ecotourism job creation in the County and the
- The adverse impact of the MVP project on future creation of secondary (corollary)/supporting jobs tied to eco-tourists visiting the County and the region.
- The potential loss of local and regional jobs in current businesses ventures that cater to ecotourists in the region.
- The loss of jobs in currently existing businesses that provides secondary/supporting service to eco-tourists
- The negative impact on net worth of current businesses that cater to eco-tourists.
- The negative impact upon Craig County's market position as the "Gateway to Virginia's Western Highlands", which is the Virginia Tourism Commission's assignation of Craig as integral part of Virginia Mountains district, etc.

LA10-4 Socioeconomic impacts on Craig County are addressed in section 4.9 of the EIS. Tourism is also discussed in section 4.9.

LA10 - Craig County Board of Supervisors

20161219-5327 FERC PDF (Unofficial) 12/19/2016 3:29:50 PM

LA 10-4 cont'd

- The County's loss of potential tax revenue generated through ecotourism (both primary and secondary/supporting retail businesses).
- The deleterious impact on quality of life to those who visit Craig based on a damaged reputation as an environmentally-sound tourist destination.
- · Adverse environmental impact on hunting ecosystem.
- · Adverse environmental impact on fishing streams.
- Impact of revenue-loss generated by reduced sales of hunting licenses and associated activities.
- Impact of lost revenue owing to reduced sales of fishing licenses and associated activities.
- Loss of jobs and revenue in businesses that cater to hunters and fisherman who visit Craig County

The DEIS does not adequately respond to these concerns and further study must be conducted before the DEIS process can proceed. The CCBoS is asking for quantitative, not just qualitative, evaluation of the various socioeconomic impacts listed above.

LA 10.5

|Comment 5 - Proposed Amendments to the JNF Plan

The Bureau of Land Management (BLM) has requested comments on the right of way (ROW) grant that would permit the pipeline to be constructed on federal lands managed by the United States Forest Service (USFS) and the United States Army Corps of Engineers (USACE). USFS has proposed five amendments to their Forest Management Plan for the JNF, and the CCBoS wishes to go on record opposing all five amendments.

Proposed Amendment 1- This would create a Designated Utility Corridor to accommodate special uses which serve a public benefit by providing a reliable supply of utilities to local, regional and national economies. This proposed amendment will create a 500 foot wide utility corridor, likely attracting other utilities to this region (e.g., other future FERC-licensed pipelines and other utility improvements). Creating such a corridor will place environmental and economic burdens on a region of Virginia that will gain very little benefit. Craig County will not be able to connect to the MVP or other pipelines due to connection cost and inadequate service demand. A multitude of environmental impacts will fall on this region, when the burden to provide regional and national utility corridors should be shared with the entire Country and not just this region.

Proposed Amendment 2 - The LRMP (Forest Management Plan) would be amended to allow construction of the MVP pipeline to violate standard restrictions on soil conditions and riparian corridor conditions as described in LRMP standards FW-5, FE-9, FW-13, FW-14 and 111-017, subject to MVP's implementation of unspecified mitigation measures agreed upon by the USFS as needed.

Due to the steep slopes and potential for severe erosion along such slopes during construction, proposed "restoration" efforts involving the planting of grasses are pure folly. MVP claims to be following guidelines promulgated by the Wildlife Habitat Council, but planting grasses on such steep slopes is not within their standard recommendations. MVP has not offered, and FERC has not

3

LA10-5 The opposition to the proposed FS LRMP amendments and additional comments by the Craig County Board of Supervisors are noted. See the response to comments FA8-1 and FA10-1 regarding Amendments 1, 2, 3, and 4.

LA10 - Craig County Board of Supervisors

20161219-5327 FERC PDF (Unofficial) 12/19/2016 3:29:50 PM

LA 10-5 cont'd

demanded, any credible evidence that MVP's habitat restoration plans will be successful (or even appropriate). Their claim that disturbed lands will be restored to their previous condition is either mistaken or greatly exaggerated. The result of their feeble restoration attempts will be only severe erosion and sedimentation impacts, and these deleterious conditions will remain for the life of the pipeline and beyond.

Proposed Amendment 3 - The LRMP would be amended to allow the removal of old growth trees within the construction corridor of the MVP pipeline. Removal of the tree canopy, especially old growth trees should be prohibited. These trees constitute a rare and dwindling ecosystem in the JNF. Their removal for the MVP project should not be allowed.

Proposed Amendment 4 - The LRMP would be amended to allow the MVP pipeline to cross the Appalachian National Scenic Trail (ANST). This trail is one of the ecotourism gems that make our region truly unique in the entire country. To damage the scenic value of the ANST is to damage both a national treasure and a critical economic resource for our region.

The CCBoS opposes these four amendments in total due to the current and potential future impact to the JNF in Craig County and the surrounding JNF in the region. The 500-foot utility corridor is a very bad idea because it will allow for multiple disruptions of steep slopes for each new pipeline, and multiple severe negative impacts on view-shed for Craig County and the region.

Comment 6 – Appalachian Trail Conservancy

The Appalachian Trail Conservancy stated publicly their opposition to the MVP Pipeline project because they believe the project will detract significantly from the scenic landscape of the Appalachian Trail (AT), produce irreversible damage to local ecosystems and potentially lead to millions of dollars in lost revenue for communities that rely on outdoor recreation-based tourism.

The CCBoS shares these same concerns and wants to go on record with FERC and the Forest Service supporting the Appalachian Trail Conservancy concerns as follows:

- The location of the proposed crossing is a scenic and unbroken forested landscape with an
 immediately adjacent federally designated Wilderness area. The proposed project would
 significantly degrade the views visible from up to 100 miles of the Appalachian Trail, including
 some of Virginia's most iconic vistas Angels Rest, Rice Fields and potentially McAfee Knob.
- The pipeline will travel through a designated seismic zone and over terrain that is considered
 extremely unstable. As the pipeline will run over multiple fragile natural resources including
 multiple fresh water sources and protected forest areas and near several communities, this
 presents a completely unnecessary and avoidable safety risk to people and the environment.
- In order to accommodate the visual and environmental damage that would be caused by the Mountain Valley Pipeline, the US Forest Service agreed to lower the Jefferson National Forest Management Plan standards for water quality, visual impacts, the removal of old-growth forest, and the number of simultaneous projects passing through the borders of federally protected land. This unprecedented change is extremely reckless, as it would open the gates for future infrastructure projects to cause similar destruction.
- This project could have significant economic impacts on nearby communities, decreasing property values and depriving businesses of tourism dollars generated by Appalachian Trail

LA10-6

Impacts on the ANST are analyzed in section 4.8 of the EIS, including a discussion of visual impacts.

LA10 - Craig County Board of Supervisors

20161219-5327 FERC PDF (Unofficial) 12/19/2016 3:29:50 PM

LA 10-6 cont'd

hikers and visitors, who seek sections of the Trail unmarred by the impacts of energy infrastructure and other signs of construction. This is a major concern to CCBoS as stated in **Comment 4** - Jefferson Forest as an Economic Asset to Craig County. The AT Conservancy's concerns and opposition to the MVP Pipeline project further supports the County's concerns.

BE IT FURTHER RESOLVED, the CCBoS adopts these comments as presented and authorizes the County Administrator to add/delete to the Resolution as needed to insure that the County's opposition to the DEIS is properly recorded. The County Administrator is authorized to continue to edit in the spirit of the CCBoS prior actions on this matter to insure that all appropriate and applicable information is submitted to FERC in time before the DEIS comment closing period.

BE IT FURTHERMORE RESOLVED, that the Board of Supervisors of the County of Craig, Virginia hereby directs the County Administrator to transmit this resolution to the Federal Energy Regulatory Commission (FERC) for inclusion in Docket Number CP-16-10-000, and the County's federal and state elected delegations, and to the Forest Supervisor for the George Washington and Jefferson National Forests.

The Board of Supervisors of Craig County passed and adopted this resolution on the 1st day of December, 2016.

8

LA11 - Franklin County Board of Supervisors



December 21, 2016

Kimberly D. Bose, Secretary Federal Energy Regulatory Commission 888 First St. NE., Room 1A Washington, D.C. 20426

RE: Draft Environmental Impact Statement (DEIS) Comments Docket No. CP16-10-000, Mountain Valley Pipeline, LLC

Dear Secretary Bose:

LA11-1

Franklin County filed as an intervener in Docket No. CP16-10-000 because of the County's interest in protection of the County's natural and cultural resources as well as promotion of economic and community development within the County and region. The County also has an interest in how the project may affect its citizens and the County's regulatory obligations, particularly those related to erosion and sediment control and limitations on storm water discharges.

Numerous concerns have been raised to the Federal Energy Regulatory Commission (FERC) about this project and the Draft Environmental Impact Statement (DEIS) through the thousands of written comments and hundreds of speakers at FERC public meetings. Franklin County citizens have also been attending local board of supervisor meetings to express their concerns over the impact of the proposed pipeline project here in Franklin County. Based on the nature and extent of comments received from citizens, private organizations, local governments and other state and Federal agencies, it appears that significant information is still missing from the Draft Environmental Impact Statement (DEIS) making it incomplete and that more analysis and information is needed with regard to the impacts of this project on our community and region.

In an effort to protect the citizens of Franklin County and the County's natural and cultural

W. BRENT ROBERTSON
COUNTY ADMINISTRATOR
1255 FRANKLIN STREET, SUITE 112
ROCKY MOUNT, VIRGINIA 24151
(540) 483-3030
brent.robertson@franklincountyva.gov
www.franklincountyva.gov

LA11-1 See the response to comments LA5-1 and FA11-2 regarding pending information in the draft EIS. See the response to comment CO14-3 regarding spills.

LA11 – Franklin County Board of Supervisors

	esources, the Franklin County Board of Supervisors, at their meeting on December 20, 2016,
th	irected me to send official correspondence to FERC on their behalf requesting that FERC delay ne release of the Final Environmental Impact Statement (FEIS) until sufficient information has
Т	een received to address the impacts of this project. he following impact areas were noted as areas of particular concern to the Franklin County oard of Supervisors:
	Need for a Containment Plan for Accidental Discharge of Pollutants
1-2	Protection of Cultural Resources and Historic Structures
11-3	Protection and Maintenance of State and local Roads
11-4	Impacts on the Smith Mountain Lake Water Levels
11-5	Management of Storm water & Erosion and Sediment Control (including steep slopes) Particles of Visual Programs
1-6	 Protection of Visual Resources Protection of Water Supply Wells (public and private)
11-7	Stream Degradation from Water body Crossings (open cut trenching)
1-8	Introduction of Zebra Mussel and other Aquatic Invasion Species (AIS) to Surface
11-9	Waters
ap	ranklin County feels that it is vital for FERC to have all the necessary information from the oplicant regarding the environmental impacts associated with the Mountain Valley Pipeline roject before issuing a Final Environmental Impact Statement or making a decision on this
, n	
-	roject. Thank you for your attention and consideration of this request. Feel free to contact me at 440) 483-3030 if you should have any questions or comments.
(5	roject. Thank you for your attention and consideration of this request. Feel free to contact me at
(5	roject. Thank you for your attention and consideration of this request. Feel free to contact me at 640) 483-3030 if you should have any questions or comments.
Si Si U	roject. Thank you for your attention and consideration of this request. Feel free to contact me at 340) 483-3030 if you should have any questions or comments.
Si Si U	roject. Thank you for your attention and consideration of this request. Feel free to contact me at 640) 483-3030 if you should have any questions or comments. Sincerely, Feel free to contact me at 640 483-3030 if you should have any questions or comments.
Si Si U	roject. Thank you for your attention and consideration of this request. Feel free to contact me at 640) 483-3030 if you should have any questions or comments. Sincerely, Feel free to contact me at 640 483-3030 if you should have any questions or comments.
Si Si U	roject. Thank you for your attention and consideration of this request. Feel free to contact me at 640) 483-3030 if you should have any questions or comments. Sincerely, Feel free to contact me at 640 483-3030 if you should have any questions or comments.
Si Si U	roject. Thank you for your attention and consideration of this request. Feel free to contact me at 640) 483-3030 if you should have any questions or comments. Sincerely, Feel free to contact me at 640 483-3030 if you should have any questions or comments.

LA11-2	Cultural resources are addressed in section 4.10 of the EIS.
LA11-3	See the response to comment IND288-3 regarding road repairs.
LA11-4	See the responses to letter CO14 regarding Smith Mountain Lake.
LA11-5	See the response to comment IND70-1 regarding erosion.
LA11-6	Visual resources are addressed in section 4.8 of the EIS.
LA11-7	Water resources, including drinking water, are addressed in section 4.3 of the EIS.
LA11-8	See the response to comment FA11-15 regarding open-cut wet waterbody crossings (there are none).
LA11-9	Invasive species are addressed in section 4.4 of the EIS.

LA12 - Town of Blacksburg

20161222-5168 FERC PDF (Unofficial) 12/21/2016 8:59:06 PM



RESOLUTION 12-E-16

A RESOLUTION ON THE IMPACT OF THE MOUNTAIN VALLEY PIPELINE ON BRUSH MOUNTAIN

LA12-1

WHEREAS, the preservation of forest land and the protection of scenic viewsheds is important to the residents of the Town of Blacksburg;

WHEREAS, the Mountain Valley Pipeline would create a 500 foot corridor significantly fragmenting Brush Mountain;

WHEREAS, the protection of the Craig Creek watershed is important to the residents of the Town:

WHEREAS, construction of the Mountain Valley Pipeline on the crest of Brush Mountain would have a negative impact on Slussers Chapel Conservation Area due to sedimentation and runoff;

WHEREAS, construction of the Mountain Valley Pipeline through the Brush Mountain Inventoried Roadless Area is inconsistent with the management direction in an Inventoried Roadless Area; and

WHEREAS, a Wilderness Study Area is consistent with an Inventoried Roadless Area.

NOW, THEREFORE, BE IT RESOLVED by the Council of the Town of Blacksburg that the Council requests the Forest Service to undertake a study to determine if the Brush Mountain Inventoried Roadless Area can be designated a Wilderness Study Area through a Forest Service Plan Amendment.

BE IT FURTHER RESOLVED that the Council supports inclusion of this Resolution in Docket Number CP 16-10-000, and the Council hereby directs staff to send copies to Joby Timm, the Supervisor for the George Washington-Jefferson National Forest, Clyde Thompson, the Supervisor of the Monongahela National Forest, and Tony Tooke, Regional Forester.

Mayor

TTEST:

Town Clerk

Date of Adoption Delmber 13, 2016

LA12-1 See the response to comment FA8-1 regarding a 500-foot-wide utility corridor in the Jefferson National Forest. Visual resources are addressed in section 4.8 of the EIS. See the response to comment IND70-1 regarding erosion.

LA13 - Montgomery County Board of Supervisors

20161222-5457 FERC PDF (Unofficial) 12/22/2016 12:54:24 PM



2200 Pennsylvania Avenue N.W. 4th Flr. E. Washington D.C. 20037 | 202-297-6100 7315 Wisconsin Avenue, Suite 400, Washington D.C. 20814 Carolyn@carolynelefant.com | LawOfficesofCarolynElefant.com | licensed in MD, DC, NY

Kimberly Bose, Secretary Federal Energy Regulatory Commission 888 First Street NE Washington D.C. 20426

December 22, 2016

Re: ERRATA FILING Mountain Valley Pipeline CP16-10 **DEIS Comments of Montgomery County, Virginia**

Dear Secretary Bose,

Earlier today, my firm filed a set of comments on behalf of Montgomery County, Virginia on the Draft Environmental Impact Statement (DEIS) issued in the above-captioned proceeding. The earlier filing inadvertently omitted the cover sheet to the filing. Accordingly, I am submitting a version of the comments with the cover sheet, and ask that you replace the earlier version. There are no other changes.

Please contact me at 202-297-6100 if you have any questions about this matter.

Carolyn Elefant

Carour Elefant

LA13 – Montgomery County Board of Supervisors

		•		
201612	22-5457 FERC PDF (Unofficial) 12	/22/2016 12:5	4:24 PM	
	ВЕ	FORE THE UNIT	ED STATES	
	FEDERAL EN	NERGY REGULA	TORY COMMISSION	
	Mountain Valley Project)	Docket CP16-10	
	Equitrans Expansion Project)	Docket CP16-13	
			IRGINIA ON DRAFT ENVIRONME NTAIN VALLEY PROJECT/EQUITR	
			L AND FACTUAL SUFFICIENCY OF	
			PACTS, REQUESTING RESCISSIO	
			MOUNTAIN VALLEY PROJECT BY	
	COMMISSION, THE FOREST SE	RVICE AND I	HE BUREAU OF LAND MANAGEN	MENI
		December 22	, 2016	
	Prepared by: Carolyn Elefant			
	LAW OFFICES OF CAROLYN ELEFANT PLI			
	2200 Pennsylvania Avenue, NW 4th Flr. Washington D.C. 20037 202-297-6100			
	carolyn@carolynelefant.com	•		
	FERC Counsel to Montgomery County, \	Virginia		

LA13 - Montgomery County Board of Supervisors

20161222-5457 FERC PDF (Unofficial) 12/22/2016 12:54:24 PM

Table of Contents

	1.00.00.00.00.00.00.00.00.00.00.00.00.00
. BACKG	GROUND
A. Over	view of Montgomery County, Virginia's Interest in Proceeding
B. Desc	ription of Project and Sponsor
C. Proc	edure Leading Up to and Following Issuance of DEIS
D. Co	oncurrent Review by Forest Service and BLM
REQUIREMI	EDURAL DEFICIENCIES IN THE COMMISSION'S IMPLEMENTATION OF NEPA ENTS PREPARATION OF A SUPPLEMENTAL DEIS OR EXTENSION OF THE PERIOD TO ENSURE MEANINGFUL PUBLIC PARTICIPATION
	DEIS Contains Substantial Information Gaps That Preclude Meaningful Public tion in Violation of NEPA.
	DEIS Does Not Discuss Impacts That Arise Out of a Grant of a Blanket te1
C. The I	DEIS Does Not Address Expert Scientific Opinions Submitted by Intervenors.
	EIS FAILS TO CONSIDER THE LACK OF NEED FOR THE PROJECT OR ANALYZE AND BENEFITS
A. Sour	ces of Authority for Evaluation of Need14
1.	NEPA
2.	Natural Gas Act14
3.	Forest Service Manual10
4.	BLM Project Review10
B. Ther	e Is No Public Need for the Pipeline1
	DEIS Does Not Evaluate the Cost of Allowing a 14 Percent Return on Equity ipeline
500 0 0 0 0 TH	DEIS FINDINGS OF NO SIGNIFICANT IMPACT ARE ERRONEOUS AND ITED BY SUBSTANTIAL EVIDENCE20
	MVP Project Will Have Significant Impacts on Forests Yet Neither Attempts to ese Impacts or Provide Any Mitigation20
1.	Description of Impacts to Forest
	Given impacts to forest, the DEIS finding of no significant impact is ported by evidence
3.	The DEIS does not provide any mitigation for impacts to forests
	DEIS Does Not Adequately Assess Project Impacts to Visual and Aesthetic

LA13 – Montgomery County Board of Supervisors

20161222-5457 FERC PDF (Unofficial) 12/22/2016 12:54	1.24	DM

C. Pin	The DEIS Erroneously Minimizes or Ignores All of the Impacts of Constructing a peline Through Karst Terrain and Other Geological Hazards	29
	1. Description of Karst Hazards 2	
	2. The DEIS does not adequately address the dangers of karst	30
12	3. Other geological hazards 3	12
D.	The DEIS Fails to Evaluate Impacts to Water Wells	13
Ε.	Lack of Protection for Property Owners	15
	1. Property Devaluation 3	15
	2. Impacts resulting from abandonment 3	37
	3. Impacts are exacerbated by grant of a blanket certificate 3	37
:4	4. Impacts on Property Insurance 3	8
	5. Mitigation 3	19
	6. The DEIS Does Not Address Climate Change Impacts as is Required by CEQ Guidance4	ļ1
F.	Commission's treatment of climate change impacts	1
	IF THE PIPELINE IS TO BE APPROVED, THE DEIS SHOULD RECOMMEND THE SERS CHAPEL CONSERVATION SITE AVOIDANCE CONCEPT ALTERNATIVE	12
A.	Description of the Slussers Chapel Conservation Site Avoidance Alternative 4	12
B. Alt	Rationale for Adoption of the Slussers Chapel Conservation Site Avoidance ernative	13
	Applying NEPA and the Commission's Siting Guidelines, The Slussers Chapel nservation Site Avoidance Alternative Route Is The Only Acceptable Alternative To oid Impacts to Karst and Slussers Chapel	
	THE DEIS LACKS SUFFICIENT INFORMATION TO SUPPORT EITHER THE LMRP NDMENTS OR A GRANT OF A BLM RIGHT-OF-WAY4	‡ 5
A.	Insufficient evidence for Forest Service decisions	15
B.	The DEIS lacks sufficient information for BLM to grant an ROW4	17
VII.	CONCLUSION4	١7

Ш

LA13 - Montgomery County Board of Supervisors

	Table 1 September 1	700 221 1 21		/	202 2 2 2 2 2	
20161222-5457	FERC PDF	Unofficial	1 12/22	/2U16	12:54:24	PM

BEFORE THE UNITED STATES FEDERAL ENERGY REGULATORY COMMISSION

Mountain Valley Pipeline, LLC) Docket No. CP16-10 Equitrans LP) Docket No. CP16-13

COMMENTS OF MONTGOMERY COUNTY, VIRGINIA ON DRAFT ENVIRONMENTAL IMPACT STATEMENT (DEIS) FOR THE MOUNTAIN VALLEY PROJECT/EQUITRANS EXPANSION PROJECT, CHALLENGING LEGAL AND FACTUAL SUFFICIENCY OF THE DEIS AND FINDING OF LIMITED ADVERSE IMPACTS AND OPPOSING APPROVAL OF THE MVP PIPELINE BY THE COMMISSION, THE FOREST SERVICE AND THE BUREAU OF LAND MANAGEMENT

LA13-1

On September 16, 2016, the Federal Energy Regulatory Commission (Commission) released for public comment a combined draft environmental impact statement (DEIS) for two related projects -- the Mountain Valley Pipeline (MVP) Project Docket CP16-10 and the Equitrans Expansion Project (EEP) Docket CP16-13. Extending 301 miles from Wetzel County, West Virginia to Pittsylvania County Virginia, the 42-inch diameter, greenfield MVP crosses through Montgomery County, Virginia ("County") for nineteen miles -- razing 191.3 acres of forest - 68.4 acres permanently -- and irreparably scarring the viewshed, destabilizing (through blasting of shallow bedrock, among other things) treacherous karst-ridden terrain already susceptible to landslides and seismic activity and forever encumbering numerous parcels of private property with unnecessary infrastructure that that will be abandoned in twenty years.

Notwithstanding the extensive, permanent damage that the MVP will bring to Montgomery County and presumably, dozens of other counties along its path, the Draft Environmental Impact Statement (DEIS) found that most impacts (with the exception of impacts to forest resources) would not be significant. See DEIS at 4-475. The DEIS acknowledged that the project would have "some adverse environmental impacts" - but these would be reduced with the implementation Mountain Valley's and Equitrans' proposed mitigation measures, and the additional measures recommended by the FERC staff in this EIS. See DEIS at 1.

Montgomery County, an intervenor in these proceedings, objects to the DEIS findings in these comments. Further, as it did in a November 2014 Resolution, ¹ the County continues to oppose routing the MVP through both the County and Jefferson National Forest, given the substantial environmental, economic and safety harm to the County's

LA13-1

We disagree with your unsupported ascertains. As supported by facts in the EIS, the MVP would not result in significant permanent damage to resources in Montgomery County; with the exception of clearing of forest. The MVP would not cause substantial environmental, economic or safety harm to the citizens in the county. Socioeconomic impacts are discussed in section 4.9 of the EIS; safety in section 4.12. Route variations to avoid or reduce impacts on the VADCR-designated Slussers Chapel Conservation Site are provided in section 3 of the final EIS. The draft EIS was neither inadequate or inaccurate; see responses to comments FA11-2 and LA5-1. The document complies with the CEQ regulations implementing NEPA, at 40 CFR 1500-1508. The draft EIS was not legally deficient because it summarized project purpose and need in section 1.2; see response to comment FA11-12. An assessment of karst terrain can be found in section 4.1; and property values are discussed in section 4.9. This final EIS addresses comments on the draft.

¹ Resolution of Montgomery County Board of Supervisors Opposing the MVP Pipeline (November 2014), online at http://www.montva.com/filestorage/16277/16895/16995/Resolution.pdf.